



# **Geophysical Research Letters®**



#### RESEARCH LETTER

10.1029/2021GL094733

#### **Key Points:**

- Stalagmite Ko-1 record of effectivemoisture from SW Turkey stresses spatial and temporal heterogeneity of Turkish climate
- Climate changes share more similarities with other Eastern Mediterranean coastal regions, than central or northern Turkey
- Heterogeneity of modern climate and proxy records highlight the complexity of historical comparisons

#### **Supporting Information:**

Supporting Information may be found in the online version of this article.

#### Correspondence to:

M. J. Jacobson and D. Fleitmann, m.j.jacobson2@pgr.reading.ac.uk; dominik.fleitmann@unibas.ch

#### Citation:

Jacobson, M. J., Flohr, P., Gascoigne, A., Leng, M. J., Sadekov, A., Cheng, H., et al. (2021). Heterogenous late Holocene climate in the Eastern Mediterranean—The Kocain Cave record from SW Turkey. *Geophysical Research Letters*, 48, e2021GL094733. https://doi.org/10.1029/2021GL094733

Received 14 JUN 2021 Accepted 14 SEP 2021

# © 2021. The Authors. This is an open access article under the terms of the Creative Commons Attribution License, which permits use, distribution and reproduction in any

medium, provided the original work is

properly cited.

# Heterogenous Late Holocene Climate in the Eastern Mediterranean—The Kocain Cave Record From SW Turkey

Matthew J. Jacobson<sup>1</sup>, Pascal Flohr<sup>1,2</sup>, Alison Gascoigne<sup>3</sup>, Melanie J. Leng<sup>4,5</sup>, Aleksey Sadekov<sup>6</sup>, Hai Cheng<sup>7,8</sup>, R. Lawrence Edwards<sup>9</sup>, Okan Tüysüz<sup>10</sup>, and Dominik Fleitmann<sup>1,11</sup>

<sup>1</sup>School of Archaeology, Geography and Environmental Science, University of Reading, Reading, UK, <sup>2</sup>Cluster of Excellence ROOTS & Institute for Pre- and Protohistory, University of Kiel, Kiel, Germany, <sup>3</sup>Archaeology, University of Southampton, Southampton, UK, <sup>4</sup>National Environmental Isotope Facility, British Geological Survey, Nottingham, UK, <sup>5</sup>School of Biosciences, University of Nottingham, Loughborough, UK, <sup>6</sup>Oceans Graduate School, Faculty of Engineering and Mathematical Sciences, University of Western Australia, Perth, WA, Australia, <sup>7</sup>Institute of Global Environmental Change, Xi'an Jiaotong University, Xi'an, China, <sup>8</sup>Key Laboratory of Karst Dynamics, MLR, Institute of Karst Geology, CAGS, Guilin, China, <sup>9</sup>Department of Earth and Environmental Sciences, University of Minnesota, Minneapolis, MN, USA, <sup>10</sup>Eurasia Institute of Earth Sciences and Department of Geological Engineering, Istanbul Technical University, Istanbul, Turkey, <sup>11</sup>Department of Environmental Sciences, University of Basel, Basel, Switzerland

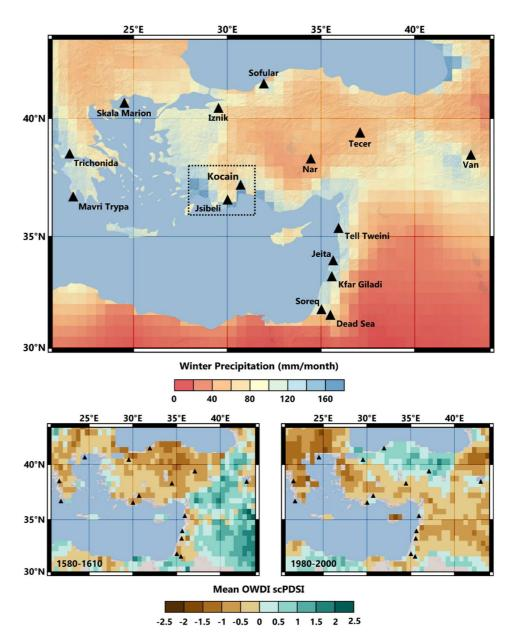
**Abstract** Palaeoclimate variability must be constrained to predict the nature and impacts of future climate change in the Eastern Mediterranean. Here, we present a late Holocene high-resolution multiproxy data set from Kocain Cave, the first of its kind from SW Turkey. Regional fluctuations in effective-moisture are recorded by variations in magnesium, strontium, phosphorous and carbon isotopes, with oxygen isotopes reacting to changes in precipitation and effective-moisture. The new record shows a double-peak of arid conditions at 1150 and 800 BCE, a wet period 330–460 CE followed by a rapid shift to dry conditions 460–830 CE, and a dry/wet Medieval Climate Anomaly/Little Ice Age pattern. Large discrepancies exist between Turkish records and the Kocain record, which shares more similarities with other Eastern Mediterranean coastal records. Heterogeneity of regional climate and palaeoclimate proxy records are emphasized.

Plain Language Summary Records of past climate are essential in the Eastern Mediterranean to understand regional impacts of modern climate change. In combination with archeology, these allow us to examine climatic impacts on people in the past to help us prepare for the future. Here, we examine a stalagmite (Ko-1) from Kocain Cave, southwest Turkey, which contains information about past climate change in its chemistry. Measurements of trace-metals and carbon isotope ratios record the amount of water entering the cave, oxygen isotope ratios record rainfall amount. Measurements of uranium are used to date the climate changes. Earthquakes that damaged nearby cities and caused tsunamis changed the angle of the stalagmite, providing more evidence for dating the sample. The Kocain Cave record shows climatic conditions changed frequently in southwest Turkey. Important are dry conditions 1150 and 800 BCE, wet conditions 330–460 CE followed by a rapid shift to dry conditions 460–830 CE, and a dry/wet Medieval Climate Anomaly/Little Ice Age pattern. These climate changes were different to records from elsewhere in Turkey and matched better with coastal records from Greece and Lebanon/Israel. The complex nature of past climate is emphasized due to varied climatic regions in Turkey and the many impacts on each record.

# 1. Introduction

To predict the nature and impacts of future climate change in the Eastern Mediterranean (EM), a "hot-spot" which will experience severe impacts (Giorgi, 2006), past climatic variability must be constrained (Masson-Delmotte et al., 2013). Paucity of meteorological data (<100 years) renders palaeoclimate records vital for understanding spatio-temporal variance. Likewise, an abundance of archeological data facilitates analysis of human-climate-environment interactions and resilience of past societies to climatic fluctuations (Luterbacher et al., 2012).

JACOBSON ET AL. 1 of 13



**Figure 1.** Late Holocene palaeoclimate archives (triangles) compared with CRU TS4.04 (University of East Anglia Climatic Research Unit et al., 2020) winter (November–March) precipitation and OWDA-derived PDSI (Cook et al., 2015) during agricultural drought periods (1580–1610 CE and 1980–2000 CE). Dotted square highlights Figure 2c. Data generated in the KNMI Climate Explorer (van Oldenborgh, 2020).

The climate of the EM is heterogenous over short distances (Ulbrich et al., 2012). Figure 1 shows spatial variations in winter precipitation and Old World Drought Atlas (OWDA)-derived Palmer Drought Severity Index (PDSI) for two agricultural drought periods (Cook et al., 2015; University of East Anglia Climatic Research Unit et al., 2020), which are largely determined by effective-moisture. Agricultural droughts in (semi-)arid regions have a greater societal impact than individual climatic variables (Dalezios et al., 2017; Jones et al., 2019; Mannocchi et al., 2004). Confidently reconstructing this variability requires a dense network of precisely dated and highly resolved palaeoclimate records. Past spatio-temporal climate variability in the EM is, however, poorly documented due to unevenly distributed records (Burstyn et al., 2019; Luterbacher et al., 2012).

JACOBSON ET AL. 2 of 13



Extensive archeological and pollen investigations (e.g., Vandam et al., 2019; Woodbridge et al., 2019) make SW Turkey a suitable testbed for examining human-climate-environment interactions. However, high-resolution palaeoclimate datasets from the region only extend back ~1,000 (tree-rings) and ~1,400 (Lake Salda) years (Danladi & Akçer-Ön, 2018; Heinrich et al., 2013), or do not cover the late Holocene (Dim Cave; Rowe et al., 2020; Ünal-İmer et al., 2015, 2016). Stable-isotopes from Lake Gölhisar (Eastwood et al., 2007) reveal low-resolution (~80 years) changes in lake water balance (LWB) throughout the Holocene, albeit with significant dating uncertainties of ±165 years. This record and tree-rings are seasonally biased towards spring/summer, whereas precipitation mainly occurs in winter (Peterson & Vose, 1997). High-resolution palaeoclimate archives are available from other regions of Turkey (Lake Nar, Sofular Cave; Dean et al., 2018; Göktürk et al., 2011); however, these are not local and experience wholly different climatic conditions (Section 5.1). Here, we provide a new speleothem record (Ko-1) from Kocain Cave, SW Turkey, to fill the late Holocene gap. We present highly resolved trace-element (T-E) data starting ~950 BCE, and a stable-isotope record that extends from the present to ~1350 BCE. An age-model is constructed from uranium-series dates (230Th), with supporting evidence from the impact of historically attested earthquakes on Ko-1. This enables us to establish high-resolution climate variability in SW Turkey for >3,000 years during the late Holocene.

# 2. Cave Setting

Kocain Cave (37°13′57″ N, 30°42′42″ E; 730 m asl), western Taurus Mountains, formed within dolomitic Jurassic-Cenomanian shallow-marine limestones (Text S1, Figure S1 in Supporting Information S1; Demer et al., 2019) and is exceptionally large (opening width: 75 m; gallery size: 36,000 m²). Kocain has been utilized by humans since the Neolithic and contains a Roman spring-fed cistern, dated by early Christian inscriptions (Talloen, 2015). Terrain above the cave is sparsely covered by typical C3-type Mediterranean vegetation, mainly evergreen shrubs (Koç et al., 2020).

Precipitation (1929–2018; Peterson & Vose, 1997) at Antalya exhibits a marked winter-peak, 90% occurring November–March, and high inter-annual variability, ranging from 207 mm (2008) to 1,914 mm (1969). Alike the entire EM (Lionello, 2012; Xoplaki et al., 2018), SW Turkey experiences spatial heterogeneity of climate across short distances (Figure S2 in Supporting Information S1). Moisture is brought by westerly storm tracks (Ulbrich et al., 2012) and mountains promote orographic precipitation caused by rising moist air and associated rainout effects (Evans et al., 2004). Weather station data (Figure 2b) reveals that despite similar seasonal patterns, coastal stations (e.g., Antalya) are significantly warmer and wetter than inland stations (e.g., Isparta). Precipitation and temperature are enhanced during negative phases of the North-Sea Caspian Pattern (NCP), Arctic Oscillation (AO), and North Atlantic Oscillation (NAO), likely linked to increased cyclonic activity and circulation over the warm Mediterranean; however, these patterns are not the same across Turkey (Sariş et al., 2010; Unal et al., 2012; Section 5.1).

# 3. Materials, Methodology and Chronology

The actively growing stalagmite (Ko-1) from Kocain Cave, was collected ~450 m from the cave entrance in August 2005. Bedrock thickness above Ko-1 is ~80 m. A total of 31,503 measurements of T-Es (Ca, Mg, Sr, and P) were performed on the top 156 mm at a resolution of ~5  $\mu m$  using Laser Ablation-Inductively Coupled Plasma-Mass Spectrometry (Tanner et al., 2002). For oxygen ( $\delta^{18}O$ ) and carbon ( $\delta^{13}C$ ) isotope measurements, the first 174.5 mm was sampled at intervals of 0.5 mm or less, providing a total of 370 measurements. Further methodological description and sample extraction locations can be found in Text S2 and Figure S3 in Supporting Information S1.

For the chronology of Ko-1, 25  $^{230}$ Th ages were produced (following the analytical protocol of Cheng et al., 2013) ranging from 61  $\pm$  51 to 3387  $\pm$  80 BP (years before 1950 CE). Eight ages affected by significant detrital contamination ( $^{230}$ Th/ $^{232}$ Th ratios <30) were not included in the age model (Figure 3b). The 17 remaining  $^{230}$ Th ages have uncertainties varying from  $\pm$ 38–133 years ( $M=\pm$ 67) and only one, at 43 mm

JACOBSON ET AL. 3 of 13



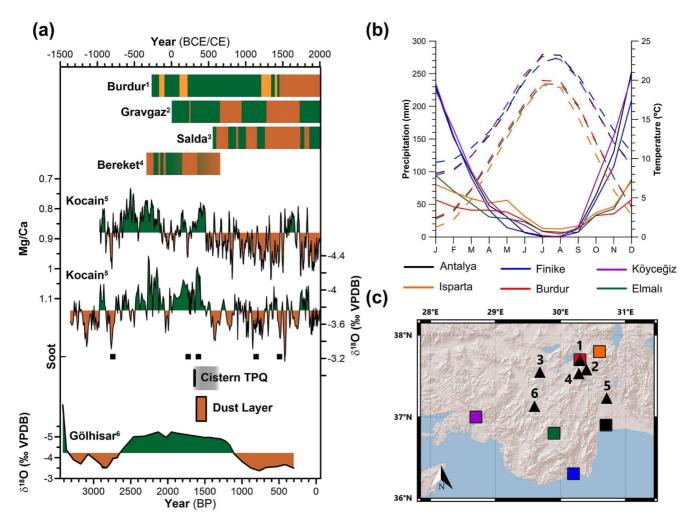


Figure 2. Conditions in the region surrounding Kocain cave. (a) Late Holocene palaeohydrological data with periods of high/low effective-moisture (green/brown shading), as indicated by original authors (Burdur, Gravgaz, Salda, Bereket) or deviations from the mean (Kocain, Gölhisar). The cistern terminus post quem (312 CE), soot layers (Koç et al., 2020), and dust-layer (335–485 CE) are displayed. (b) Average monthly precipitation (solid lines) and temperature (dashed lines) from weather stations in SW Turkey (Peterson & Vose, 1997). (c) Map of SW Turkey with late Holocene palaeoenvironmental archives (triangles) and weather stations (squares); colors correspond to stations in panel (b).

depth, is not in stratigraphic order. Using these dates and the known collection date (August 2005), a *Stal-Age* age-model (Scholz & Hoffmann, 2011) was calculated.

Lateral shifts in the growth-axis at  $457 \pm 100$  CE (87.8 mm) and 176 + 30/-139 CE (110.3 mm) associated with historically attested regional earthquakes provide additional evidence for the reliability of the constructed age-model. Tectonic activity altering the cave floor tilt is often a cause for speleothem growth-axis changes (Becker et al., 2006; Cadorin et al., 2001; Forti & Postpischl, 1984; Gilli, 2004, 2005). For the  $\sim$ 457 CE displacement, earthquakes in 500, 518, and 528 CE were responsible for destruction of buildings in SW Turkey (Ergin et al., 1967; Gates, 1997; Malalas, 2017; Pirazzoli et al., 1996; Similox-Tohon et al., 2006; Stiros, 2001; Waelkens et al., 2000). The  $\sim$ 176 CE deviation is closely linked to an earthquake in 142 CE which caused extensive damage locally and a tsunami (Altinok et al., 2011; Ambraseys, 2009; Erel & Adatepe, 2007; Kokkinia, 2000; Papadopoulos et al., 2007; Tan et al., 2008). Further details of growth-axis deviations and speleoseismology can be found in Text S3 and Figure S5 in Supporting Information S1.

JACOBSON ET AL. 4 of 13



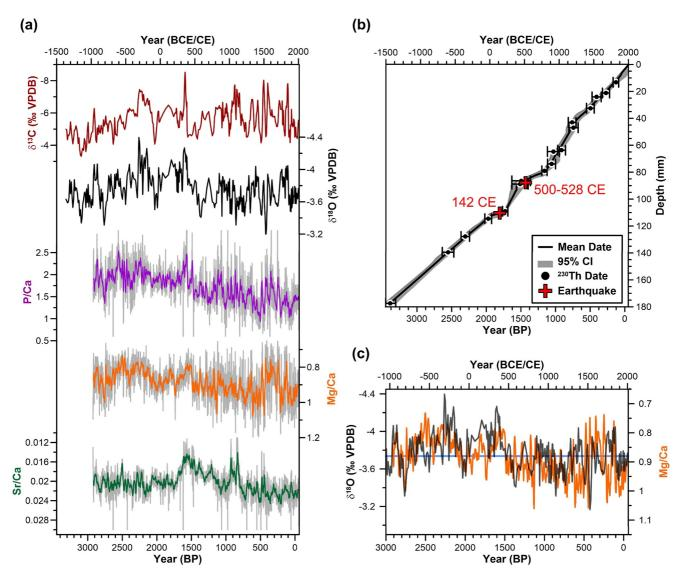


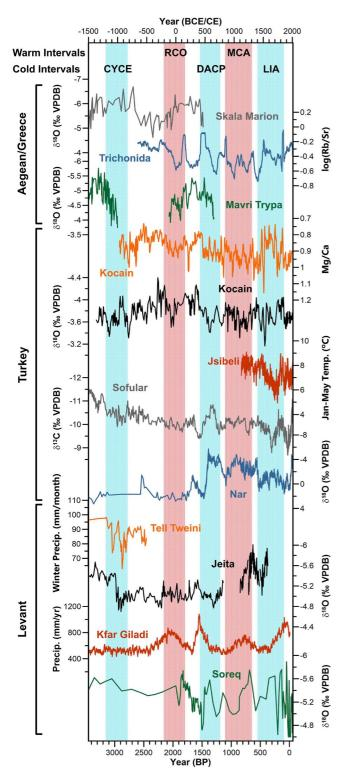
Figure 3. Stable-isotope (%) and trace-element (mmol/mol<sup>-1</sup>) palaeoclimate proxy records from Kocain Cave. (a) Ko-1 proxies aligned so peaks represent wetter conditions. Trace-elements are displayed as annual (gray) and 15-year (colors) averages. (b) StalAge model for Ko-1. Earthquakes were not input to the model. (c) Comparison between Mg/Ca and  $\delta$ <sup>18</sup>O ratios. Blue line represents the mean value of both records (0.88 mmol/mol<sup>-1</sup> and -3.76%).

# 4. Interpretation of the Ko-1 Multi-Proxy Record

 $\delta^{13}C$  and  $\delta^{18}O$  values from Ko-1 were previously interpreted as reflecting changes in winter temperature and associated snow melt (Göktürk, 2011). New T-E measurements (Figure 3) disprove this interpretation, indicating variations in the multi-proxy record can be used to characterize regional fluctuations in effective-moisture (Mg/Ca, Sr/Ca), effective-moisture/biological activity (P/Ca,  $\delta^{13}C$ ), and effective-moisture/precipitation amount ( $\delta^{18}O$ ).

All Ko-1 proxy records correlate and are visually similar as all are influenced, to various extents, by changes in effective-moisture (Figure 3a and Figure S6 in Supporting Information S1). Prior calcite precipitation (PCP) occurs when cave drip-waters reach a gas phase above the cave with lower partial pressure of carbon dioxide ( $pCO_2$ ) than the soil gas  $CO_2$  with which they were previously in equilibrium (McDonald et al., 2004). This enhances Mg/Ca, Sr/Ca, and  $\delta^{13}$ C ratios, as  $Ca^{2+}$  and  $^{12}$ C are preferentially deposited (Fohlmeister et al., 2020; McDermott et al., 2006). Additional PCP occurs in periods of low effective-moisture as there are more aerated spaces above the cave and longer aquifer interaction times (Fairchild & Treble, 2009; Treble et al., 2003; Tremaine & Froelich, 2013). A positive correlation between Mg/Ca and

JACOBSON ET AL. 5 of 13



**Figure 4.** Late Holocene Eastern Mediterranean palaeoclimate data compared with Ko-1 Mg/Ca (15-year averages) and  $\delta^{18}$ O (‰VPDB). Peaks in all records (excl. Jsibeli) indicate wetter conditions. Warm/cold intervals are: Crisis Years Cold Event (CYCE), Roman Climatic Optimum (RCO), Dark Ages Cold Period (DACP), Medieval Climate Anomaly (MCA), and Little Ice Age (LIA). For references, see text.

Sr/Ca (r = 0.57, p < 0.0001) provides evidence for PCP (Wassenburg et al., 2020). During drier intervals, longer groundwater residence times will enhance Mg/Ca further, but not Sr/Ca, due to dissolution of the overlying dolomitic limestones (Fairchild & Treble, 2009).

Increased effective-moisture enhances vegetation cover, soil microbial activity and drip-rates, and causes the ratio between C<sub>2</sub> and C<sub>4</sub> plants to increase (Cheng et al., 2015; Genty et al., 2001). C<sub>4</sub> plants are adapted to warm and (semi-)arid climates and have  ${\sim}14\%$  less negative  ${\delta}^{13}C$  than C<sub>3</sub> plants (Farquhar, 1983; Farquhar et al., 1989; Henderson et al., 1992). Increased biological activity depletes stalagmite  $\delta^{13}$ C values and releases bio-available P that is transported during intense soil infiltration (Fairchild et al., 2001, 2007; Treble et al., 2003). The influence of effective-moisture on P/Ca ratios is supported by strong negative correlations with Mg/ Ca (r = -0.60, p < 0.0001) and Sr/Ca (r = -0.87, p < 0.0001). A positive correlation between  $\delta^{18}O$  and  $\delta^{13}C$  (r=0.47, p<0.0001) provides evidence for kinetic fractionation, likely related to fluctuations in drip-rate (Hendy, 1971). However, the interpretation of  $\delta^{18}$ O in Ko-1 is complicated, as with other Turkish speleothems (see Fleitmann et al., 2009; Göktürk, 2011). Global Network of Isotopes in Precipitation (GNIP) data from Antalya (Figure S8 in Supporting Information S1; IAEA/WMO, 2021) show a negative correlation between  $\delta^{18}$ O and precipitation (r = -0.30, p < 0.0001; "the amount effect"; Dansgaard, 1964), and a stronger correlation with temperature (r = 0.44, p < 0.0001). Precipitation seasonality will also alter  $\delta^{18}$ O, with isotopically lighter  $\delta^{18}$ O precipitated in winter (November–March; M = -5.6 %, SD = 2.1) compared to summer (June– August; M = -3.4 %, SD = 2.6). In Ko-1, more negative  $\delta^{18}$ O coincides with lower Mg/Ca (Figure 3), this relationship can be explained by the importance of precipitation (and temperature) in determining effective-moisture (Sinha et al., 2019).

Furthermore, agreement between high magnitude changes in the Ko-1 proxies, and other regional proxies, suggest they reflect effective-moisture (Figures 2 and 4; Section 6). Most notable is a distinct phase of high effective-moisture (330-460 CE), near-contemporaneous with a distinct brown/orange dust-layer on Ko-1 (87.3-98 mm; 335-485 CE), containing a soot layer (Koç et al., 2020), and cistern construction in Kocain Cave (Figure 2). A prominent labarum/*Chi-Rho* symbol (ℜ) gives this cistern (~250 m³ capacity) a 312 CE terminus post quem (earliest possible construction date), as that is when the symbol was incorporated as a shield emblem by Emperor Constantine (Cameron & Hall, 1999), its use remained extensive until the sixth century CE (Hörandner & Carr, 2005). During numerous visits to the cave by the authors between August 2005 and April 2019, this cistern was 0%-10% full (0-25 m<sup>3</sup>) and spring flow was occurring but minimal. We suggest it was built during a period of greater spring flow and this, combined with the caves large opening width, made it suitable for use by herders. This assumption is further supported by a regional increase in grazing during the Late Roman Period (300-450 CE), specifically a shift towards goat herding in "marginal" mountainside areas (De Cupere et al., 2017; Fuller et al., 2012; Izdebski, 2012; Poblome, 2015). Animal herds' use of the cistern would have mobilized fine dust from the cave floor, which was then incorporated into the stalagmite. High Fe/Ca ratios are detected in this layer, suggesting dust particles were trapped as it was precipitated (Fairchild & Treble, 2009; Figure S4 in Supporting Information S1). This mechanism

JACOBSON ET AL. 6 of 13



could explain the dust-layer; which would usually suggest drier conditions if corresponding to increases in Mg/Ca (see Carolin et al., 2019).

High effective-moisture in the fourth and early fifth centuries CE is also evidenced by wild weeds that require high moisture availability growing in the territory of Sagalassos (Bakker et al., 2012; Kaniewski et al., 2007); wetland conditions and spring reactivation in the Bereket Valley and Gravgaz Marsh (Bakker et al., 2013; Kaptijn et al., 2013; Van Geel et al., 1989; Vermoere et al., 2002); and deep-water conditions at Lake Burdur (Tudryn et al., 2013). Similar changes are evidenced in EM proxies, suggesting this wet phase was a regional phenomenon (see below). The above interpretations, and corroborating evidence, strengthen our claim that decreases in Ko-1 Mg/Ca, Sr/Ca,  $\delta^{13}$ C and  $\delta^{18}$ O, with increases in P/Ca, are indicative of wetter climatic conditions in SW Turkey.

#### 5. Ko-1 Record and EM Palaeoclimate

Key palaeohydrological changes for SW Turkey are reflected in geochemical proxies in Ko-1 (Figure 3, Figure S7 in Supporting Information S1). First, distinct phases of low effective-moisture are centered at  $\sim$ 1150 and  $\sim$ 800 BCE, with intervening wetter conditions between  $\sim$ 1000 and 900 BCE. Second, high effective-moisture occurred between  $\sim$ 330 and 460 CE, followed by a rapid shift to drier conditions that lasted until  $\sim$ 830 CE. Finally, there was a dry/wet Medieval Climate Anomaly (MCA; 850–1300 CE)/Little Ice Age (LIA; 1400–1700 CE) pattern, with high variability during 1450–1550 CE.

Marked palaeohydrological changes between 1200 and 750 BCE are widespread and often associated with cold phases, such as the 3.2 and 2.8 ka events and Crisis Years Cooling Event (CYCE), and reductions in solar irradiance (Kaniewski et al., 2019; Mayewski et al., 2004; Steinhilber et al., 2009; Wanner et al., 2015). Links between these changes and socio-political change remain controversial (Drake, 2012; Finné et al., 2017; Kaniewski et al., 2013; Knapp & Manning, 2016; Manning et al., 2020). While similar palaeohydrological changes to those revealed by Ko-1 are observed in records such as Gölhisar, Skala Marion, and Tell Tweini (Eastwood et al., 2007; Kaniewski et al., 2019; Psomiadis et al., 2018), others are dissimilar (Figure 4). No aridification is observed at Sofular, Nar, or Tecer (Dean et al., 2018; Fleitmann et al., 2009; Göktürk et al., 2011; Jones et al., 2006; Kuzucuoğlu et al., 2011), whereas a single shift to more arid conditions is evidenced at Iznik, Van, Mavri Trypa, Jeita, Soreq, and in the Middle East in general (Bar-Matthews et al., 2003; Barlas Şimşek & Çağatay, 2018; Cheng et al., 2015; Finné et al., 2017; Sinha et al., 2019; Ülgen et al., 2012).

Wet conditions between  $\sim$ 330 and 460 CE rapidly shift to an arid phase between  $\sim$ 460 and 830 CE in the Ko-1 record, roughly coincident with the Dark Ages Cold Period (450–800 CE; Helama et al., 2017; Figure 4). An effective-moisture peak in SW Turkey is supported by local palaeoenvironmental evidence and archeological evidence in Kocain Cave (see above). Similar wet peaks are observed across the EM at  $\sim$ 300–500 CE. Speleothem  $\delta^{18}$ O data from Mavri Trypa and Skala Marion caves demonstrate wet conditions at  $\sim$ 300–350 CE (Finné et al., 2017; Psomiadis et al., 2018). Effective-moisture proxies from Lake Trichonida show an apparently delayed response, with the records wettest phase between  $\sim$ 420 and 500 CE (Seguin et al., 2020). Reconstructed precipitation based on Dead Sea data suggests  $\sim$ 350–490 CE may be the wettest interval in the late Holocene for the southern Levant, whereas a depletion of isotopes from Jeita Cave suggests a break from arid conditions between  $\sim$ 320 and 400 CE (Cheng et al., 2015; Morin et al., 2019).

Generally, these wet phases are followed by a rapid shift to drier conditions in the fifth century (Figure 4). This pre-dates the Late Antique Little Ice Age (LALIA)/"536–550 CE climate downturn" (Büntgen et al., 2016; Newfield, 2018), a phasing that is also observed in records from the Middle East (e.g., Sharifi et al., 2015). However, other Turkish records show very different palaeohydrological changes. Locally, wet conditions prevailed longer: high detrital and low carbonate content at the start of the Lake Salda record ( $\sim$ 550–600 CE) indicate wet conditions, cluster analysis of pollen and non-pollen palynomorphs from Gravgaz Marsh reveal wet conditions until 640 CE, and  $\delta^{18}$ O data from Gölhisar remains depleted until  $\sim$ 800 CE (Bakker et al., 2011; Danladi & Akçer-Ön, 2018; Eastwood et al., 2007). Records from northern (Sofular), central (Nar, Tecer) and eastern (Van) Turkey show the inverse to Ko-1, with a marked dry phase starting  $\sim$ 300–350 CE, followed by a shift to humid conditions at  $\sim$ 500–550 CE that endured for centuries (Barlas Şimşek & Çağatay, 2018; Dean et al., 2018; Fleitmann et al., 2009; Kuzucuoğlu et al., 2011).

JACOBSON ET AL. 7 of 13



Enhanced variation in effective-moisture is evidenced in the Ko-1 record from ~800 until 1850 CE (Figures 3 and 4). From ~900 CE until ~1460 CE, drier conditions prevailed, with more-humid intervals every ~120–150 years (~1030, ~1180, ~1300 CE), encompassing the MCA. Hydroclimate was highly variable between ~1450 and 1550 CE, experiencing an extreme dry-wet-dry-wet pattern. The driest conditions in the entire Ko-1 record occur between 1510-1530 CE, indicated by the highest  $\delta^{18}$ O value and 15-year Mg/Ca and P/Ca averages. Subsequently, effective-moisture was still highly variable but elevated until ~1840 CE, a period roughly coincident with the LIA (1400–1850 CE). Reconstructed winter-spring temperatures from tree-rings in Jsibeli suggest cooling after ~1500 CE, with the coldest conditions at ~1750 CE (Heinrich et al., 2013), when there was a break from high effective-moisture at Kocain (Figure 4).

The dry/wet MCA/LIA pattern observed at Kocain Cave contrasts with other records from Turkey (Burdur, Salda, Nar, Sofular, Iznik), which show the inverse pattern (Danladi & Akçer-Ön, 2018; Dean et al., 2015; Fleitmann et al., 2009; Tudryn et al., 2013; Ülgen et al., 2012), and from the Fertile Crescent (Jeita, Kfar Giladi, Soreq, Gejkar, Neor), which show no pattern (Bar-Matthews et al., 2003; Cheng et al., 2015; Flohr et al., 2017; Luterbacher et al., 2012; Morin et al., 2019; Sharifi et al., 2015; Figure 4 and Figure S9 in Supporting Information S1). Most high-resolution Greek/Aegean records do not cover this more recent time interval. However, Trichonida  $\log(Rb/Sr)$  exhibits strong similarities to Ko-1 (Figure 4). Dry conditions ~900–1450 CE follow a wetter phase ~850 CE, with breaks at 1050 and 1300 CE. Increased effective-moisture is then demonstrated until 1650 CE, before another peak in the early 19th century CE, also evidenced in Nar diatom  $\delta^{18}O$  (Dean et al., 2018; Seguin et al., 2020).

#### 5.1. Heterogeneity of Eastern Mediterranean Climate and Proxies

Large discrepancies exist between the Ko-1 record of effective-moisture and other hydrological proxies from the EM, most likely caused by: (a) spatial climate variations and challenges in palaeoclimate analysis, related to (b) interpretation of different types of proxies with varied sensitivity to hydroclimatic change, and (c) chronological uncertainties. The greatest differences between records discussed here are observed between Ko-1 and other records from Turkey. Climatic heterogeneity in SW Turkey is more extreme across the large country (780,000 km²), which has complex and diverse topography, and numerous moisture sources (Lionello, 2012; Xoplaki et al., 2018). These factors lead to varied temperatures (Aydın et al., 2019), seasonal patterns (Saris et al., 2010), and impacts from teleconnections (Ünal-İmer et al., 2015; Unal et al., 2012).

The two other high-resolution Turkish records that contrast with Ko-1, Lake Nar (central Anatolian plateau: CAP) and Sofular Cave (NW Turkey; Black Sea coast), are in completely different climatic regions. The high elevation CAP region experiences low precipitation ( $m = 455 \text{ mm/yr}^{-1}$ ), with two peaks (April–May/ October-December), and cold semi-arid and dry continental climates (Öztürk et al., 2017; Peel et al., 2007). The Black Sea coast is temperate, with precipitation of a similar magnitude to SW Turkey (m = 915 mm/ yr<sup>-1</sup>), but there is no dry season and precipitation is high throughout the year (Göktürk et al., 2008, 2011; Karaca et al., 2000). The impact of large-scale atmospheric teleconnections (NCP, AO, NAO) also differs in these regions, compared to SW Turkey which has enhanced precipitation and temperature during negative phases (Kutiel et al., 2002; Sezen & Partal, 2019). Negative phases cause higher temperatures across Turkey, particularly in winter. However, the CAP experiences significantly greater increases (Kutiel & Türkes, 2005; Türkeş & Erlat, 2009). Impacts on precipitation are more varied. The Black Sea weakens the impacts of teleconnections on precipitation in NW Turkey (Göktürk et al., 2011; Türkeş & Erlat, 2003). AO- and NCPphases cause their most significant impact on precipitation in SW Turkey (Kutiel & Benaroch, 2002), with CAP only impacted by AO- phases in winter (Sezen & Partal, 2019) and the transition between enhancements/reductions in precipitation from NCP- phases located <50 km from Nar (Kutiel et al., 2002; Kutiel & Türkeş, 2005). NAO influence is weaker and focused on the western and central regions (Unal et al., 2012). These differences lead to spatial variations in droughts, which impact each record differently (Figure 1 and Figure S10 in Supporting Information S1; Vicente-Serrano et al., 2010). Lake Nar records LWB, with higher  $\delta^{18}$ O corresponding to hydrological droughts (lake-water deficits) (Jones et al., 2019). Speleothems record fluctuations in effective-moisture, which are more akin to agricultural droughts (soil-moisture availability) (Fleitmann et al., 2009; Göktürk et al., 2011). However, none of these records are simple, being influenced by multiple climatic and geological/geographical factors, the importance of which changes over time. Additionally, proxies represent different seasons. The carbonate  $\delta^{18}O$  record from Lake Nar is primarily

JACOBSON ET AL. 8 of 13



deposited in early summer in response to evaporation and aridity (Dean et al., 2015). Speleothem records are winter-season biased due to the lighter-isotopic signature of winter precipitation and seasonality of precipitation (e.g., in SW Turkey).

The impact of temperature change on precipitation and proxy records is also poorly understood and variable. Antalya GNIP data shows a negative correlation between precipitation and temperature (r = -0.53, p < 0.0001; Figure S8 in Supporting Information S1). However, proxy records show both increases and decreases in effective-moisture during periods with lower temperatures: during the CYCE effective-moisture is low, but during the LIA effective-moisture is high at Kocain Cave (Figure 4).

Comparison between records is further complicated by chronological uncertainties of decadal-centurial length in lake and speleothem records. Multiple and varied lags are present between climatic changes in different regions, and between climatic shifts and their signal in records. Different resolutions hinder comparison and the specifics of resolutions, that is, whether a sample is an average across a large period or a specific point in time, are rarely addressed.

#### 6. Conclusion

Stalagmite Ko-1, from Kocain Cave, provides the first highly resolved, well-dated palaeohydrological proxy record covering the late Holocene for SW Turkey. Key periods of palaeoclimatic change are revealed, notably: (a) a double-peak of arid conditions (1150 and 800 BCE), (b) a distinct period of high effective-moisture in the fourth and fifth centuries CE (~330–460 CE), followed by (c) a rapid shift to low effective-moisture (460 CE) that persisted until ~830 CE, and finally (d) a dry/wet MCA/LIA pattern. Changes were often in contrast to palaeoclimate records from northern and central Turkey, and sometimes locally, more frequently correlating with changes in coastal records from the Aegean and Levant regions. Considering the heterogeneity of climate and the multitude of impacts on records, palaeoclimatic interpretations are complex and care must be taken, especially when they are utilized for discussions of societal impacts.

# **Data Availability Statement**

The new Kocain speleothem (Ko-1) uranium-series, trace-element and stable-isotope data used in this study are available from the NOAA palaeoclimate archive via <a href="https://www.ncdc.noaa.gov/paleo/study/33854">https://www.ncdc.noaa.gov/paleo/study/33854</a> and in the Supporting Information S1. The isotope and trace-element data were provided by the National Environmental Isotope Facility and the Department of Earth Science, University of Cambridge, respectively.

### References

Altinok, Y., Alpar, B., Özer, N., & Aykurt, H. (2011). Revision of the tsunami catalogue affecting Turkish coasts and surrounding regions. Natural Hazards and Earth System Sciences, 11, 273–291. https://doi.org/10.5194/nhess-11-273-2011

Ambraseys, N. (2009). Earthquakes in the eastern Mediterranean and the Middle East: A multidisciplinary study of 2000 years of seismicity. Cambridge: Cambridge University Press.

Aydın, S., Şimşek, M., Çetinkaya, G., & Öztürk, M. Z. (2019). Erinç Yağış Etkinlik indisi'ne göre belirlenen Türkiye İklim bölgelerinin rejim karakteristikleri (Regime characteristiscs of Turkey's climatic regions determined using the Erinç precipitation efficiency index). In 1st Istanbul international geography congress proceedings books (pp. 752–760). Istanbul: Istanbul University Press. https://doi.org/10.26650/PB/PS12.2019.002.074

Bakker, J., Kaniewski, D., Verstraeten, G., De Laet, V., & Waelkens, M. (2011). Numerically derived evidence for late-Holocene climate change and its impact on human presence in the southwest Taurus Mountains, Turkey. *The Holocene*, 22, 425–438. https://doi.org/10.1177/0959683611425546

Bakker, J., Paulissen, E., Kaniewski, D., de Laet, V., Verstraeten, G., & Waelkens, M. (2012). Man, vegetation and climate during the Holocene in the territory of Sagalassos, Western Taurus Mountains, SW Turkey. *Vegetation History and Archaeobotany*, 21, 249–266. https://doi.org/10.1007/s00334-011-0312-4

Bakker, J., Paulissen, E., Kaniewski, D., Poblome, J., De Laet, V., Verstraeten, G., & Waelkens, M. (2013). Climate, people, fire and vegetation: New insights into vegetation dynamics in the Eastern Mediterranean since the 1st century AD. *Climate of the Past*, 9, 57–87. https://doi.org/10.5194/cp-9-57-2013

Barlas Şimşek, F., & Çağatay, M. N. (2018). Late Holocene high resolution multi-proxy climate and environmental records from Lake Van, eastern Turkey. Quaternary International, 486, 57–72. https://doi.org/10.1016/j.quaint.2017.12.043

Bar-Matthews, M., Ayalon, A., Gilmour, M., Matthews, A., & Hawkesworth, C. J. (2003). Sea-land oxygen isotopic relationships from planktonic foraminifera and speleothems in the Eastern Mediterranean region and their implication for paleorainfall during interglacial intervals. *Geochimica et Cosmochimica Acta*, 67, 3181–3199. https://doi.org/10.1016/s0016-7037(02)01031-1

Becker, A., Davenport, C. A., Eichenberger, U., Gilli, E., Jeannin, P. Y., & Lacave, C. (2006). Speleoseismology: A critical perspective. *Journal of Seismology*, 10, 371–388. https://doi.org/10.1007/s10950-006-9017-z

### Acknowledgments

This work was supported by the AHRC South, West and Wales Doctoral Training Partnership (Grant AH/ L503939/1 to M. J. Jacobson), the Swiss National Science Foundation (Grant PP002-110554/1 to D. Fleitmann), the U.S. National Science Foundation (Grant 1702816 to R. L. Edwards), the ERC Advanced Grant (2010 NEWLOG ADG-267931 to A. Sadekov, awarded to Prof. H. Elderfield) and the National Natural Science Foundation of China (Grant NSFC 41888101 to H. Cheng). We would also like to thank Dr. Mark Lütscher for his support during the 2005 field trip when the Ko-1 sample was collected. Final thanks go to the anonymous reviewers and editor working on behalf of GRL, whose comments helped to improve this manuscript significantly.

JACOBSON ET AL. 9 of 13



- Büntgen, U., Myglan, V. S., Ljungqvist, F. C., McCormick, M., Di Cosmo, N., Sigl, M., et al. (2016). Cooling and societal change during the Late Antique Little Ice Age from 536 to around 660 AD. *Nature Geoscience*, 9, 231–236. https://doi.org/10.1038/ngeo2652
- Burstyn, Y., Martrat, B., Lopez, J. F., Iriarte, E., Jacobson, M. J., Lone, M. A., & Deininger, M. (2019). Speleothems from the Middle East: An example of water limited environments in the SISAL database. *Quaternary*, 2, 16. https://doi.org/10.3390/quat2020016
- Cadorin, J. F., Jongmans, D., Plumier, A., Camelbeeck, T., Delaby, S., & Quinif, Y. (2001). Modelling of speleothems failure in the Hotton cave (Belgium). Is the failure earthquake induced? *Netherlands Journal of Geosciences*, 80, 315–321. https://doi.org/10.1017/S001677460002391X
- Cameron, A., & Hall, S. (1999). Eusebius of Caesarea: Vita Constantini (life of Constantine). Oxford University Press.
- Carolin, S. A., Walker, R. T., Day, C. C., Ersek, V., Alastair Sloan, R., Dee, M. W., et al. (2019). Precise timing of abrupt increase in dust activity in the Middle East coincident with 4.2 ka social change. Proceedings of the National Academy of Sciences of the United States of America, 116, 67–72. https://doi.org/10.1073/pnas.1808103115
- Cheng, H., Lawrence Edwards, R., Shen, C. C., Polyak, V. J., Asmerom, Y., Woodhead, J., et al. (2013). Improvements in 230 Th dating, 230 Th and 234 U half-life values, and U-Th isotopic measurements by multi-collector inductively coupled plasma mass spectrometry. *Earth and Planetary Science Letters*, 371–372, 82–91. https://doi.org/10.1016/j.epsl.2013.04.006
- Cheng, H., Sinha, A., Verheyden, S., Nader, F. H., Li, X. L., Zhang, P. Z., et al. (2015). The climate variability in northern Levant over the past 20,000 years. *Geophysical Research Letters*, 42, 8641–8650. https://doi.org/10.1002/2015GL065397
- Cook, E. R., Seager, R., Kushnir, Y., Briffa, K. R., Büntgen, U., Frank, D., et al. (2015). Old World megadroughts and pluvials during the Common Era. Science Advances, 1, e1500561. https://doi.org/10.1126/sciadv.1500561
- Dalezios, N. R., Gobin, A., Tarquis Alfonso, A. M., & Eslamian, S. (2017). Agricultural drought indices: Combining crop, climate, and soil factors. In S. Eslamian, & F. Eslamian (Eds.), Handbook of drought and water scarcity: Environmental impacts and analysis of drought and water scarcity (pp. 73–89). CRC Press. https://doi.org/10.1201/9781315404219-5
- Danladi, I. B., & Akçer-Ön, S. (2018). Solar forcing and climate variability during the past millennium as recorded in a high altitude lake: Lake Salda (SW Anatolia). *Quaternary International*, 486, 185–198. https://doi.org/10.1016/j.quaint.2017.08.068
- Dansgaard, W. (1964). Stable isotopes in precipitation. Tellus, 16, 436-468. https://doi.org/10.3402/tellusa.v16i4.8993
- De Cupere, B., Frémondeau, D., Kaptijn, E., Marinova, E., Poblome, J., Vandam, R., & Van Neer, W. (2017). Subsistence economy and land use strategies in the Burdur province (SW Anatolia) from prehistory to the Byzantine period. *Quaternary International*, 436, 4–17. https://doi.org/10.1016/j.quaint.2015.11.097
- Dean, J. R., Jones, M. D., Leng, M. J., Metcalfe, S. E., Sloane, H. J., Eastwood, W. J., & Roberts, C. N. (2018). Seasonality of Holocene hydroclimate in the Eastern Mediterranean reconstructed using the oxygen isotope composition of carbonates and diatoms from Lake Nar, central Turkey. *The Holocene*, 28, 267–276. https://doi.org/10.1177/0959683617721326
- Dean, J. R., Jones, M. D., Leng, M. J., Noble, S. R., Metcalfe, S. E., Sloane, H. J., et al. (2015). Eastern Mediterranean hydroclimate over the late glacial and Holocene, reconstructed from the sediments of Nar lake, central Turkey, using stable isotopes and carbonate mineralogy. Quaternary Science Reviews, 124, 162–174. https://doi.org/10.1016/j.quascirev.2015.07.023
- Demer, S., Elitok, Ö., & Memiş, Ü. (2019). Origin and geochemical evolution of groundwaters at the northeastern extend of the active Fethi-ye-Burdur fault zone within the ophiolitic Teke nappes, SW Turkey. *Arabian Journal of Geosciences*, 12, 783. https://doi.org/10.1007/s12517-019-4963-2
- Drake, B. L. (2012). The influence of climatic change on the Late Bronze Age Collapse and the Greek Dark Ages. *Journal of Archaeological Science*, 39, 1862–1870. https://doi.org/10.1016/j.jas.2012.01.029
- Eastwood, W. J., Leng, M. J., Roberts, N., & Davis, B. (2007). Holocene climate change in the eastern Mediterranean region: A comparison of stable isotope and pollen data from Lake Gölhisar, southwest Turkey. *Journal of Quaternary Science*, 22, 327–341. https://doi.org/10.1002/jqs.1062
- Erel, T., & Adatepe, F. (2007). Traces of historical earthquakes in the ancient city life at the Mediterranean region. *Journal of the Black Sea/Mediterranean Environment*, 13, 241–252.
- Ergin, K., Guclu, U., & Uz, Z. (1967). A catalog of earthquakes for Turkey and the surrounding area (11 A.D. to 1964 A.D.). Istanbul Technical University.
- Evans, J. P., Smith, R. B., & Oglesby, R. J. (2004). Middle East climate simulation and dominant precipitation processes. *International Journal of Climatology*, 24, 1671–1694. https://doi.org/10.1002/joc.1084
- Fairchild, I. J., Baker, A., Borsato, A., Frisia, S., Hinton, R. W., McDermott, F., & Tooth, A. F. (2001). Annual to sub-annual resolution of multiple trace-element trends in speleothems. *Journal of the Geological Society*, 158, 831–841. https://doi.org/10.1144/jgs.158.5.831
- Fairchild, I. J., Frisia, S., Borsato, A., & Tooth, A. F. (2007). Speleothems. In D. J. Nash, & S. J. McLaren (Eds.), Geochemical sediments and landscapes (pp. 200–245). Blackwell Publishing Ltd.
- Fairchild, I. J., & Treble, P. C. (2009). Trace elements in speleothems as recorders of environmental change. *Quaternary Science Reviews*, 28, 449–468. https://doi.org/10.1016/j.quascirey.2008.11.007
- Farquhar, G. D. (1983). On the nature of carbon isotope discrimination in C4 species. *Australian Journal of Plant Physiology*, 10, 205–226. https://doi.org/10.1071/pp9830205
- Farquhar, G. D., Ehleringer, J. R., & Hubick, K. T. (1989). Carbon isotope discrimination and photosynthesis. *Annual Review of Plant Physiology and Plant Molecular Biology*, 40, 503–537. https://doi.org/10.1146/annurev.pp.40.060189.002443
- Finné, M., Holmgren, K., Shen, C. C., Hu, H. M., Boyd, M., & Stocker, S. (2017). Late Bronze Age climate change and the destruction of the Mycenaean palace of Nestor at Pylos. *PLoS One*, 12, e0189447. https://doi.org/10.1371/journal.pone.0189447
- Fleitmann, D., Cheng, H., Badertscher, S., Edwards, R. L., Mudelsee, M., Göktürk, O. M., et al. (2009). Timing and climatic impact of Greenland interstadials recorded in stalagmites from northern Turkey. *Geophysical Research Letters*, 36, 1–5. https://doi.org/10.1029/2009GL040050
- Flohr, P., Fleitmann, D., Zorita, E., Sadekov, A., Cheng, H., Bosomworth, M., et al. (2017). Late Holocene droughts in the Fertile Crescent recorded in a speleothem from northern Iraq. *Geophysical Research Letters*, 44, 1528–1536. https://doi.org/10.1002/2016GL071786
- Fohlmeister, J., Voarintsoa, N. R. G., Lechleitner, F. A., Boyd, M., Brandtstätter, S., Jacobson, M. J., & Oster, J. L. (2020). Main controls on the stable carbon isotope composition of speleothems. *Geochimica et Cosmochimica Acta*, 279, 67–87. https://doi.org/10.1016/j.gca.2020.03.042
- Forti, P., & Postpischl, D. (1984). Seismotectonic and paleoseismic analyses using karst sediments. *Marine Geology*, 55, 145–161. https://doi.org/10.1016/0025-3227(84)90138-5
- Fuller, B. T., De Cupere, B., Marinova, E., Van Neer, W., Waelkens, M., & Richards, M. P. (2012). Isotopic reconstruction of human diet and animal husbandry practices during the Classical-Hellenistic, imperial, and Byzantine periods at Sagalassos, Turkey. *American Journal of Physical Anthropology*, 149, 157–171. https://doi.org/10.1002/ajpa.22100

JACOBSON ET AL. 10 of 13



- Gates, M.-H. (1997). Archaeology in Turkey. American Journal of Archaeology, 101, 241. https://doi.org/10.2307/506511
- Genty, D., Baker, A., Massault, M., Proctor, C., Gilmour, M., Pons-Branchu, E., & Hamelin, B. (2001). Dead carbon in stalagmites: Carbonate bedrock paleodissolution vs. ageing of soil organic matter. Implications for 13C variations in speleotherms. *Geochimica et Cosmochimica Acta*, 65, 3443–3457. https://doi.org/10.1016/S0016-7037(01)00697-4
- Gilli, É. (2004). Glacial causes of damage and difficulties to use speleothems as palaeoseismic indicators. *Geodinamica Acta*, 17, 229–240. https://doi.org/10.3166/ga.17.229-240
- Gilli, É. (2005). Point sur l'utilisation des spéléothèmes comme indicateurs de paléosismicité ou de néotectonique. Comptes Rendus Geoscience, 337, 1208–1215. https://doi.org/10.1016/j.crte.2005.05.008
- Giorgi, F. (2006). Climate change hot-spots. Geophysical Research Letters, 33, 1-4. https://doi.org/10.1029/2006GL025734
- Göktürk, O. M. (2011). Climate in the eastern Mediterranean through the Holocene inferred from Turkish stalagmites. (PhD Thesis). University of Bern.
- Göktürk, O. M., Bozkurt, D., Şen, Ö. L., & Karaca, M. (2008). Quality control and homogeneity of Turkish precipitation data. *Hydrological Processes*, 22, 3210–3218. https://doi.org/10.1002/HYP.6915
- Göktürk, O. M., Fleitmann, D., Badertscher, S., Cheng, H., Edwards, R. L., Leuenberger, M., et al. (2011). Climate on the southern Black Sea coast during the Holocene: Implications from the Sofular Cave record. *Quaternary Science Reviews*, 30, 2433–2445. https://doi.org/10.1016/j.quascirev.2011.05.007
- Heinrich, I., Touchan, R., Dorado Liñán, I., Vos, H., & Helle, G. (2013). Winter-to-spring temperature dynamics in Turkey derived from tree rings since AD 1125. Climate Dynamics, 41, 1685–1701. https://doi.org/10.1007/s00382-013-1702-3
- Helama, S., Jones, P. D., & Briffa, K. R. (2017). Dark Ages Cold Period: A literature review and directions for future research. *The Holocene*, 27, 1600–1606. https://doi.org/10.1177/0959683617693898
- Henderson, S. A., von Caemmerer, S., & Farquhar, G. D. (1992). Short-term measurements of carbon isotope discrimination in several C4 species. Australian Journal of Plant Physiology, 19, 263–285. https://doi.org/10.1071/pp9920263
- Hendy, C. H. (1971). The isotopic geochemistry of speleothems-I. The calculation of the effects of different modes of formation on the isotopic composition of speleothems and their applicability as palaeoclimatic indicators. *Geochimica et Cosmochimica Acta*, 35, 801–824. https://doi.org/10.1016/0016-7037(71)90127-X
- Hörandner, W., & Carr, A. W. (2005). Chi Rho. In A. P. Kazhdan (Ed.), The oxford dictionary of Byzantium. Oxford University Press.
- $IAEA/WMO. \ (2021). \ Global \ network \ of \ isotopes \ in \ precipitation \ [WWW \ Document]. \ Retrieved \ from \ http://www.iaea.org/water \ and$
- $Iz debski, A.\ (2012).\ A\ rural\ world\ in\ transition:\ Asia\ minor\ from\ late\ antiquity\ into\ the\ early\ Middle\ ages.\ Taubenschlag\ Foundation.$
- Jones, M. D., Abu-Jaber, N., AlShdaifat, A., Baird, D., Cook, B. I., Cuthbert, M. O., et al. (2019). 20,000 years of societal vulnerability and adaptation to climate change in southwest Asia. Wiley Interdisciplinary Reviews: Water, 6, e1330. https://doi.org/10.1002/wat2.1330
- Jones, M. D., Roberts, C. N., Leng, M. J., & Türkeş, M. (2006). A high-resolution late Holocene lake isotope record from Turkey and links to North Atlantic and monsoon climate. *Geology*, 34, 361–364. https://doi.org/10.1130/G22407.1
- Kaniewski, D., Marriner, N., Cheddadi, R., Morhange, C., Bretschneider, J., Jans, G., et al. (2019). Cold and dry outbreaks in the eastern Mediterranean 3200 years ago. *Geology*, 47, 933–937. https://doi.org/10.1130/g46491.1
- Kaniewski, D., Paulissen, E., De Laet, V., Dossche, K., & Waelkens, M. (2007). A high-resolution Late Holocene landscape ecological history inferred from an intramontane basin in the Western Taurus Mountains, Turkey. Quaternary Science Reviews, 26, 2201–2218. https://doi.org/10.1016/j.quascirev.2007.04.015
- Kaniewski, D., Van Campo, E., Guiot, J., Le Burel, S., Otto, T., & Baeteman, C. (2013). Environmental roots of the Late Bronze Age crisis. PLoS One, 8, 1–10. https://doi.org/10.1371/journal.pone.0071004
- Kaptijn, E., Poblome, J., Vanhaverbeke, H., Bakker, J., & Waelkens, M. (2013). Societal changes in the Hellenistic, Roman and early Byzantine periods. Results from the Sagalassos Territorial Archaeological Survey 2008 (southwest Turkey). Anatolian Studies, 63, 75–95. https://doi.org/10.1017/S0066154613000057
- Karaca, M., Deniz, A., & Tayanç, M. (2000). Cyclone track variability over Turkey in association with regional climate. *International Journal of Climatology*, 20, 1225–1236. https://doi.org/10.1002/1097-0088(200008)20:10<1225::AID-JOC535>3.0.CO;2-1
- Knapp, A. B., & Manning, S. W. (2016). Crisis in context: The end of the Late Bronze Age in the eastern Mediterranean. *American Journal of Archaeology*, 120, 99–149. https://doi.org/10.3764/aja.120.1.0099
- Kokkinia, C. (2000). Die Opramoas-Inschrift von Rhodiapolis: Euergetismus und soziale elite in Lykien. Bonn: Rudolf Habelt.
- Koç, K., Koşun, E., Cheng, H., Demirtaş, F., Lawrence Edwards, R., & Fleitmann, D. (2020). Black carbon traces of human activities in stalagmites from Turkey. *Journal of Archaeological Science*, 123, 105255. https://doi.org/10.1016/J.JAS.2020.105255
- Kutiel, H., & Benaroch, Y. (2002). North Sea-Caspian pattern (NCP) An upper level atmospheric teleconnection affecting the eastern Mediterranean: Identification and definition. *Theoretical and Applied Climatology*, 71, 17–28. https://doi.org/10.1007/s704-002-8205-x
- Kutiel, H., Maheras, P., Türkeş, M., & Paz, S. (2002). North Sea Caspian Pattern (NCP) An upper level atmospheric teleconnection affecting the eastern Mediterranean Implications on the regional climate. *Theoretical and Applied Climatology*, 72, 173–192. https://doi.org/10.1007/s00704-002-0674-8
- Kutiel, H., & Türkeş, M. (2005). New evidence for the role of the North Sea Caspian pattern on the temperature and precipitation regimes in continental Central Turkey. *Geografiska Annaler: Series A, Physical Geography*, 87, 501–513. https://doi.org/10.1111/j.0435-3676.2005.00274.x
- Kuzucuoğlu, C., Dörfler, W., Kunesch, S., & Goupille, F. (2011). Mid- to late-Holocene climate change in central Turkey: The tecer lake record. *The Holocene*, 21, 173–188. https://doi.org/10.1177/0959683610384163
- Lionello, P. (2012). The climate of the Mediterranean region: From the past to the future. Elsevier Inc.
- Luterbacher, J., Garcia-Herrera, R., Akçer-Ön, S., Allan, R., Alvarez-Castro, M. C., Benito, G., et al. (2012). A review of 2000 years of pale-oclimatic evidence in the Mediterranean. In P. Lionello (Ed.), *The climate of the Mediterranean region: From the past to the future* (pp. 87–185). Amsterdam: Elsevier. https://doi.org/10.1016/b978-0-12-416042-2.00002-1
- Malalas, J., Jeffreys, M., & Scott, R. (2017). *The chronicle of John Malalas*. Australian Association for Byzantine Studies. https://doi.org/10.1163/9789004344600
- Manning, S. W., Lorentzen, B., Welton, L., Batiuk, S., & Harrison, T. P. (2020). Beyond megadrought and collapse in the Northern Levant: The chronology of Tell Tayinat and two historical inflection episodes, around 4.2ka BP, and following 3.2ka BP. *PLoS One*, 15, e0240799. https://doi.org/10.1371/journal.pone.0240799
- Mannocchi, F., Todisco, F., & Vergni, L. (2004). Agricultural drought: Indices, definition and analysis. In *The basis of civilization-water science? (Proceedings of the UNESCO/IAIIS/IWIIA symposium held in Rome. December 2003)*. IAHS Publ.
- Masson-Delmotte, V., Schulz, M., Abe-Ouchi, A., Beer, J., Ganopolski, A., Gonzalez-Rouco, J. F., et al. (2013). Information from paleoclimate archives. In T. F. Stocker, D. Qin, G.-K. Plattner, M. Tignor, S. K. Allen, J. Boschung, A. Nauels, Y. Xia, V. Bex, & P. M. Midgley

JACOBSON ET AL. 11 of 13



- (Eds.), Climate change 2013: The physical science basis. Contribution of working group I to the fifth assessment report of the intergovernmental panel on climate change (pp. 383–464). Cambridge University Press.
- Mayewski, P. A., Rohling, E. E., Stager, J. C., Karlén, W., Maasch, K. A., Meeker, L. D., et al. (2004). Holocene climate variability. *Quaternary Research*, 62, 243–255. https://doi.org/10.1016/j.yqres.2004.07.001
- McDermott, F., Schwarcz, H. P., & Rowe, P. J. (2006). Isotopes in speleothems. In M. J. Leng (Ed.), *Isotopes in palaeoenvironmental Research* (pp. 185–226). Springer.
- McDonald, J., Drysdale, R., & Hill, D. (2004). The 2002-2003 El Niño recorded in Australian cave drip waters: Implications for reconstructing rainfall histories using stalagmites. *Geophysical Research Letters*, 31, 1–4. https://doi.org/10.1029/2004GL020859
- Morin, E., Ryb, T., Gavrieli, I., & Enzel, Y. (2019). Mean, variance, and trends of Levant precipitation over the past 4500 years from reconstructed Dead Sea levels and stochastic modeling. *Quaternary Research*, 91, 751–767. https://doi.org/10.1017/qua.2018.98
- Newfield, T. P. (2018). The climate downturn of 536-50. In S. White, C. Pfister, & F. Mauelshagen (Eds.), *The palgrave handbook of climate history* (pp. 447–493). Palgrave Macmillan. https://doi.org/10.1057/978-1-137-43020-510.1057/978-1-137-43020-5\_32
- Öztürk, M. Z., Çetınkaya, G., & Aydin, S. (2017). Köppen-Geiger iklim sınıflandırmasına göre Türkiye'nin iklim tipleri (Climate types of Turkey according to Köppen-Geiger climate classification). *Journal of Geography*, 35, 17–27. https://doi.org/10.26650/jgeog33095510.26650/jgeog295515
- Papadopoulos, G. A., Daskalaki, E., Fokaefs, A., & Giraleas, N. (2007). Tsunami hazards in the Eastern Mediterranean: Strong earth-quakes and tsunamis in the East Hellenic Arc and Trench system. *Natural Hazards and Earth System Sciences*, 7, 57–64. https://doi.org/10.5194/nhess-7-57-2007
- Peel, M. C., Finlayson, B. L., & McMahon, T. A. (2007). Updated world map of the Köppen-Geiger climate classification. *Hydrology and Earth System Sciences*, 11, 1633–1644. https://doi.org/10.5194/hess-11-1633-2007
- Peterson, T. C., & Vose, R. S. (1997). An overview of the global historical climatology network temperature database. *Bulletin of the American Meteorological Society*, 78, 2837–2849. https://doi.org/10.1175/1520-0477(1997)078<2837:AOOTGH>2.0.CO;2
- Pirazzoli, P. A., Laborel, J., & Stiros, S. C. (1996). Earthquake clustering in the eastern Mediterranean during historical times. *Journal of Geophysical Research*, 101, 6083–6097. https://doi.org/10.1029/95jb00914
- Poblome, J. (2015). The economy of the Roman world as a complex adaptive system: Testing the case in second to fifth century CE Sagalassos. In P. Erdkamp, & K. Verboven (Eds.), Structure and performance in the Roman economy: Models, methods, and case studies (pp. 97–140). Éditions Latomus.
- Psomiadis, D., Dotsika, E., Albanakis, K., Ghaleb, B., & Hillaire-Marcel, C. (2018). Speleothem record of climatic changes in the northern Aegean region (Greece) from the Bronze Age to the collapse of the Roman Empire. *Palaeogeography, Palaeoclimatology, Palaeoecology*, 489, 272–283. https://doi.org/10.1016/j.palaeo.2017.10.021
- Rowe, P. J., Wickens, L. B., Sahy, D., Marca, A. D., Peckover, E., Noble, S., et al. (2020). Multi-proxy speleothem record of climate instability during the early last interglacial in southern Turkey. *Palaeogeography, Palaeoclimatology, Palaeoecology*, 538, 109422. https://doi.org/10.1016/J.PALAEO.2019.109422
- Saris, F., Hannah, D. M., & Eastwood, W. J. (2010). Spatial variability of precipitation regimes over Turkey. *Hydrological Sciences Journal*, 55, 234–249. https://doi.org/10.1080/02626660903546142
- Scholz, D., & Hoffmann, D. L. (2011). StalAge An algorithm designed for construction of speleothem age models. *Quaternary Geochronology*, 6, 369–382. https://doi.org/10.1016/j.quageo.2011.02.002
- Seguin, J., Avramidis, P., Dörfler, W., Emmanouilidis, A., & Unkel, I. (2020). A 2600-year high-resolution climate record from Lake Trichonida (SW Greece). E&G Quaternary Science Journal, 69, 139–160. https://doi.org/10.5194/egqsj-69-139-2020
- Sezen, C., & Partal, T. (2019). The impacts of Arctic oscillation and the North Sea Caspian pattern on the temperature and precipitation regime in Turkey. *Meteorology and Atmospheric Physics*, 131, 1677–1696. https://doi.org/10.1007/s00703-019-00665-w
- Sharifi, A., Pourmand, A., Canuel, E. A., Ferer-Tyler, E., Peterson, L. C., Aichner, B., et al. (2015). Abrupt climate variability since the last deglaciation based on a high-resolution, multi-proxy peat record from NW Iran: The hand that rocked the Cradle of Civilization? *Quaternary Science Reviews*, 123, 215–230. https://doi.org/10.1016/j.quascirev.2015.07.006
- Similox-Tohon, D., Sintubin, M., Muchez, P., Verhaert, G., Vanneste, K., Fernandez, M., et al. (2006). The identification of an active fault by a multidisciplinary study at the archaeological site of Sagalassos (SW Turkey). *Tectonophysics*, 420, 371–387. https://doi.org/10.1016/j. tecto.2006.03.026
- Sinha, A., Kathayat, G., Weiss, H., Li, H., Cheng, H., Reuter, J., et al. (2019). Role of climate in the rise and fall of the Neo-Assyrian Empire. Science Advances, 5, 6656–6669. https://doi.org/10.1126/sciadv.aax6656
- Steinhilber, F., Beer, J., & Fro, C. (2009). Total solar irradiance during the Holocene. *Geophysical Research Letters*, 36, 1–5. https://doi.org/10.1029/2009GL040142
- Stiros, S. C. (2001). The AD 365 Cret earthquake and possible seismic clustering during the fourth to sixth centuries AD in the Eastern Mediterranean: A review of historical and archaeological data. *Journal of Structural Geology*, 23, 545–562. https://doi.org/10.1016/S0191-8141(00)00118-8
- Talloen, P. (2015). Cult in pisidia. Religious practice in southwestern Asia minor from Alexander the Great to the Rise of Christianity. Studies in Eastern Mediterranean Archaeology (Vol. 10). Brepols.
- $Tan, O., Tapirdamaz, M. C., \& Y\"{o}r\"{u}k, A. (2008). The earth quake catalogues for Turkey. \textit{Turkish Journal of Earth Sciences}, 17, 405-418.$
- Tanner, S. D., Baranov, V. I., & Bandura, D. R. (2002). Reaction cells and collision cells for ICP-MS: A tutorial review. Spectrochimica Acta Part B: Atomic Spectroscopy, 57, 1361–1452. https://doi.org/10.1016/S0584-8547(02)00069-1
- Treble, P., Shelley, J. M. G., & Chappell, J. (2003). Comparison of high resolution sub-annual records of trace elements in a modern (1911-1992) speleothem with instrumental climate data from southwest Australia. *Earth and Planetary Science Letters*, 216, 141–153. https://doi.org/10.1016/S0012-821X(03)00504-1
- Tremaine, D. M., & Froelich, P. N. (2013). Speleothem trace element signatures: A hydrologic geochemical study of modern cave dripwaters and farmed calcite. *Geochimica et Cosmochimica Acta*, 121, 522–545. https://doi.org/10.1016/j.gca.2013.07.026
- Tudryn, A., Tucholka, P., Özgûr, N., Gibert, E., Elitok, O., Kamaci, Z., et al. (2013). A 2300-year record of environmental change from SW Anatolia, Lake Burdur, Turkey. *Journal of Paleolimnology*, 49, 647–662. https://doi.org/10.1007/s10933-013-9682-1
- Türkeş, M., & Erlat, E. (2003). Precipitation changes and variability in Turkey linked to the North Atlantic oscillation during the period 1930-2000. International Journal of Climatology, 23, 1771–1796. https://doi.org/10.1002/joc.962
- Türkeş, M., & Erlat, E. (2009). Winter mean temperature variability in Turkey associated with the North Atlantic Oscillation. *Meteorology and Atmospheric Physics*, 105, 211–225. https://doi.org/10.1007/s00703-009-0046-3

JACOBSON ET AL. 12 of 13



- Ulbrich, U., Lionello, P., Belušić, D., Jacobeit, J., Knippertz, P., Kuglitsch, G., et al. (2012). Climate of the Mediterranean: Synoptic patterns, temperature, precipitation, winds and their extremes. In P. Lionello (Ed.), *The climate of the Mediterranean region: From the past to the future* (pp. 301–346). Elsevier. https://doi.org/10.1016/b978-0-12-416042-2.00005-7
- Ülgen, U. B., Franz, S. O., Biltekin, D., Çagatay, M. N., Roeser, P. A., Doner, L., & Thein, J. (2012). Climatic and environmental evolution of Lake Iznik (NW Turkey) over the last ~4700 years. *Quaternary International*, 274, 88–101. https://doi.org/10.1016/j.quaint.2012.06.016 Unal, Y. S., Deniz, A., Toros, H., & Incecik, S. (2012). Temporal and spatial patterns of precipitation variability for annual, wet, and dry seasons in Turkey. *International Journal of Climatology*, 32, 392–405. https://doi.org/10.1002/joc.2274
- Ünal-İmer, E., Shulmeister, J., Zhao, J. X., Uysal, I. T., & Feng, Y. X. (2016). High-resolution trace element and stable/radiogenic isotope profiles of late Pleistocene to Holocene speleothems from Dim Cave, SW Turkey. Palaeogeography, Palaeoclimatology, Palaeoecology, 452, 68–79. https://doi.org/10.1016/j.palaeo.2016.04.015
- Ünal-İmer, E., Shulmeister, J., Zhao, J.-X., Uysal, I. T., Feng, Y.-X., Nguyen, A. D., & Yüce, G. (2015). An 80 kyr-long continuous speleothem record from Dim Cave, SW Turkey with paleoclimatic implications for the Eastern Mediterranean. *Scientific Reports*, 5, 1–11. https://doi.org/10.1038/srep13560
- University of East Anglia Climatic Research Unit. Harris, I. C., Jones, P. D., & Osborn, T. (2020). CRU TS4.04: Climatic Research Unit (CRU) Time-Series (TS) version 4.04 of high-resolution gridded data of month-by-month variation in climate (Jan. 1901- Dec. 2019).
- Van Geel, B., Coope, G. R., & Van Der Hammen, T. (1989). Palaeoecology and stratigraphy of the lateglacial type section at Usselo (the Netherlands). Review of Palaeobotany and Palynology, 60, 25–129. https://doi.org/10.1016/0034-6667(89)90072-9
- van Oldenborgh, G. J. (2020). KNMI climate explorer. Retrieved from https://climexp.knmi.nl/start.cgi
- Vandam, R., Kaptijn, E., Broothaerts, N., De Cupere, B., Marinova, E., Van Loo, M., et al. (2019). "Marginal" Landscapes: Human activity, vulnerability, and resilience in the western Taurus Mountains (Southwest Turkey). *Journal of Eastern Mediterranean Archaeology and Heritage Studies*, 7, 432–450. https://doi.org/10.5325/jeasmedarcherstu.7.4.0432
- Vermoere, M., Bottema, S., Vanhecke, L., Waelkens, M., Paulissen, E., & Smets, E. (2002). Palynological evidence for late-Holocene human occupation recorded in two wetlands in SW Turkey. *The Holocene*, 12, 569–584. https://doi.org/10.1191/0959683602hl568rp
- Vicente-Serrano, S. M., Beguería, S., & López-Moreno, J. I. (2010). A multiscalar drought index sensitive to global warming: The standardized precipitation evapotranspiration index. *Journal of Climate*, 23, 1696–1718. https://doi.org/10.1175/2009JCL12909.1
- Waelkens, M., Sintubin, M., Muchez, P., & Paulissen, E. (2000). Archaeological, geomorphological and geological evidence for a major earthquake at Sagalassos (SW Turkey) around the middle of the seventh century AD. *Geological Society Special Publications*, 171, 373–383. https://doi.org/10.1144/GSL.SP.2000.171.01.27
- Wanner, H., Wanner, H., Mercolli, L., Mercolli, L., Grosjean, M., Grosjean, M., & Ritz, S. P. (2015). Holocene climate variability and change; a data-based review. *Journal of the Geological Society*, 172, 254–263. https://doi.org/10.1144/jgs2013-101
- Wassenburg, J. A., Riechelmann, S., Schröder-Ritzrau, A., Riechelmann, D. F. C., Richter, D. K., Immenhauser, A., et al. (2020). Calcite Mg and Sr partition coefficients in cave environments: Implications for interpreting prior calcite precipitation in speleothems. *Geochimica et Cosmochimica Acta*, 269, 581–596. https://doi.org/10.1016/j.gca.2019.11.011
- Woodbridge, J., Roberts, C. N., Palmisano, A., Bevan, A., Shennan, S., Fyfe, R., et al. (2019). Pollen-inferred regional vegetation patterns and demographic change in Southern Anatolia through the Holocene. *The Holocene*, 29, 728–741. https://doi.org/10.1177/0959683619826635 Xoplaki, E., Luterbacher, J., Wagner, S., Zorita, E., Fleitmann, D., Preiser-Kapeller, J., et al. (2018). Modelling climate and societal resilience
- in the eastern Mediterranean in the last millennium. Human Ecology, 46, 363–379. https://doi.org/10.1007/s10745-018-9995-9

JACOBSON ET AL. 13 of 13