1	Ecological characterisation of a Mediterranean cold-water coral reef:
2	Cabliers Coral Mound Province (Alboran Sea,
3	western Mediterranean)
4	
5	
6	
7 8	Guillem Corbera ^{a,*} , Claudio Lo Iacono ^a , Eulàlia Gràcia ^b , Jordi Grinyó ^b , Martina Pierdomenico ^c , Veerle A.I. Huvenne ^a , Ricardo Aguilar ^d , Josep Maria Gili ^b
9	
10 11	a. National Oceanography Centre, University of Southampton Waterfront Campus, European Way, Southampton SO14 3ZH, UK.
12	b. Institut de Ciències del Mar (CSIC), Pg. Marítim de la Barceloneta 37-49, 08003 Barcelona, Spain.
13 14	c. Istituto di Geologia Ambientale e Geoingegneria (CNR-IGAG), UOS Roma, Piazzale Aldo Moro, 5, 00185, Rome, Italy.
15	d. Oceana, Gran Via 59, 28013, Madrid, Spain.
16	
17	
18	*Corresponding author:
19	Guillem Corbera
20	National Oceanography Centre,
21	University of Southampton Waterfront Campus,
22	European Way,
23	Southampton SO14 3ZH,
24	United Kingdom
25	Ph. +44 7522432204
26	E-mail: gc8g14@soton.ac.uk
27	
28	
29	
30	Declarations of interests: none
31	

32 Abstract

33

34 Scleractinian cold-water coral (CWC) reefs are key habitats for benthic fauna as they enhance spatial heterogeneity and biodiversity. Understanding their environmental and ecological 35 dynamics has therefore important implications for biodiversity conservation. This is especially 36 true for the Mediterranean Sea, where living cold-water coral reefs are rare. In this study, we 37 present a quantitative analysis of the CWC assemblages from Cabliers Coral Mound Province, 38 39 located in the Alboran Sea (westernmost Mediterranean). The province extends for 25 km, with some mounds rising up to 140 m from the surrounding seafloor and being partly topped by 40 living CWC reefs. The observed megabenthic species were quantified through video analysis 41 of three Remotely Operated Vehicle (ROV) dives (280 - 485 m water depth) and their 42 distribution was related to mound geomorphic characteristics and seafloor terrain parameters, 43 extracted from a high-resolution Autonomous Underwater Vehicle (AUV) multi-beam 44 bathymetry. The pronounced abundance and size of scleractinian CWCs among the observed 45 assemblages, makes Cabliers the only known coral mound province in the Mediterranean Sea 46 with currently growing reefs. Within these reefs, several recruits and juveniles of the sebastid 47 Helicolenus dactylopterus were observed, confirming the use of such habitats as nursery 48 grounds by some commercially valuable fish species. The qualitative comparison between the 49 fauna of Cabliers and Atlantic coral mounds suggest that the number of species associated with 50 CWC mounds worldwide is even higher than previously thought. This finding has important 51 implications for the conservation and management of CWC habitats in different geographic 52 regions. 53 54 55 **Keywords:** cold-water corals, coral reefs, benthic communities, AUV, ROV, nursery grounds 56 57 Regional Terms: western Mediterranean Sea, Alboran Sea, Cabliers Coral Mound Province 58

59

60 1. INTRODUCTION

61

Over the last decade, the study of deep-sea benthic communities through Remotely Operated 62 Vehicle (ROV) inspections has constantly expanded, largely due to ongoing technological 63 improvements that have made ROV operating costs more affordable (Marsh et al., 2012; Neves 64 et al., 2014; Gori et al., 2017; Khripounoff et al., 2017). Consequently, marine scientists have 65 been able to describe a vast range of new deep-sea ecosystems and to characterise in more 66 detail those that were already known to science (Roberts et al., 2006; Khripounoff et al., 2017; 67 68 Bo et al., 2018). However, most of these studies are based on punctual observations, which inhibits to highlight the spatial distribution and ecological role of many benthic habitats and 69 species at a regional scale. In parallel with ROV development, marine acoustics and 70 Autonomous Underwater Vehicles (AUV) have also experienced significant technological 71 advances and currently allow researchers to characterise the seafloor morphology at a metric 72 scale (e.g. 1-2 m² pixel size; Huvenne et al., 2011; Wynn et al., 2014; Rona et al., 2015; Fabri 73 et al., 2017). Therefore, combining ROV video-footage and AUV high-resolution multi-beam 74 data allows for a detailed characterisation of benthic communities and helps to understand their 75 76 spatial correlation with fine-scale seafloor geomorphology.

77 Among deep-sea benthic assemblages, cold-water corals are generally the focus of the research efforts from the scientific community, as they generate key habitats for benthic fauna (Freiwald 78 et al., 2004; Roberts et al., 2006; Buhl-Mortensen et al., 2010). Several recent studies focused 79 80 on the distribution of non-scleractinian cold-water corals, such as anthipatarians and octocorals 81 (Fabri and Pedel 2012; Tong et al., 2012; Bullimore et al., 2013; Bo et al., 2014a, b; Grinyó et al., 2016, 2018; Pierdomenico et al., 2018). Nevertheless, stony (i.e. scleractinian) cold-water 82 83 corals (hereafter mentioned as CWC) such as Lophelia pertusa and Madrepora oculata have 84 become some of the most intensively studied species in the last decade (Freiwald et al., 2004; 85 Roberts et al., 2009b; Huvenne et al., 2011; Mienis et al., 2014; Buhl-Mortensen et al., 2017; Lim et al., 2017; Lo Iacono et al., 2018a). CWC are solitary or colonial organisms that generally 86 occur in areas characterised by hard substrata on which they can settle and that can form dense 87 benthic assemblages across a depth range of 39 m (Norwegian fjords) to 2000 m (NW 88 Mediterranean canyons) (Freiwald et al., 2004; Roberts et al., 2006; Lo Iacono et al., 2018b; 89 Sartoretto and Zibrowius, 2018). Hard substrata are usually located on complex geomorphic 90 features such as submarine canyons, seamounts, shelf edges and landslides, where enhanced 91 food-rich bottom currents provide suitable environmental conditions for CWC settlement and 92 growth (Orejas et al., 2009; Davies et al., 2009; Huvenne et al., 2011; Mienis et al., 2012; Lo 93

94 Iacono et al., 2012, 2014, 2018a). CWC have a worldwide distribution, but historically, their assemblages have been more extensively studied along the North Atlantic continental margins 95 (Hovland and Risk, 2003; Kano et al., 2007; De Mol et al., 2011; Mazzini et al., 2012). Among 96 the framework-building CWCs, L. pertusa is the most widespread and abundant species, 97 followed by *M. oculata*, which is more abundant in warmer waters such as the Mediterranean 98 Sea (Savini and Corselli 2010; Fabri et al., 2014; Taviani et al., 2017) and Solenosmilia 99 100 variablis, more common in the South Pacific Ocean (Koslow et al., 2001; Tresher et al., 2014). The spatial distribution of these species is not only controlled by the availability of suitable 101 102 substrata but also by a complex interplay of many environmental factors such as temperature, salinity, pH, dissolved oxygen, sedimentation rates, current intensity and food supply (Dodds 103 et al 2007; Davies et al., 2009; Maier et al., 2009; Duineveld et al., 2012; Naumann et al., 104 2014). Framework-building CWC generally grow in waters with temperatures between 3 and 105 16 °C (Rogers, 1999, Davies and Guinotte, 2011) and salinity of 34-37 psu (Dullo et al., 2008). 106 They are linked to high surface productivity and average bottom current speeds between 8 and 107 15 cm s^{-1} (Duineveld et al., 2012; Mienis et al., 2012). 108

109 Under persistent suitable environmental conditions, living framework-building CWCs can form dense reefs extending over hundreds of meters and rising up to a few meters above the 110 111 surrounding seafloor (Mortensen et al., 2001; Lo Iacono et al., 2018b). Over longer timespans and by baffling sediments within the coral framework, these living reefs might develop into 112 113 three-dimensional geomorphological features, known as coral mounds (Wienberg and Titschack, 2018). These mounds can vary in shape and reach heights of up to 380 m depending 114 115 on their development stage (Kano et al., 2007; Mienis et al., 2007; Van Rooij et al., 2009; De Mol et al., 2011; Hebbeln et al., 2014; Buhl-Mortensen et al., 2017). 116

117 CWC reefs present a higher habitat complexity and heterogeneity than the surrounding seafloor, which allows for an increase in the number of available ecological niches (Jones et 118 al., 1994; Buhl-Mortensen et al., 2010). These habitats may also act as shelter and nursery 119 grounds for many benthic species that use the coral framework to hide from predators (Costello 120 et al., 2005). Because of all the above mentioned ecological benefits provided, CWC reefs are 121 considered biodiversity hotspots, with a biological richness comparable to that of shallow-122 123 water tropical reefs (Roberts et al., 2006; Buhl-Mortensen et al., 2010). Species richness in L. pertusa reefs is probably the highest within CWC, with more than 1300 associated species 124 (Roberts et al., 2006). However, not all CWC reefs and mounds share the same fauna. 125 Considerable differences in species composition have been observed between Norwegian and 126

African coral mound assemblages, which are dominated by *L. pertusa* (Buhl-Mortensen et al.,
2017).

Due to their uniqueness, functional role and susceptibility to anthropogenic disturbances (Fosså 129 et al., 2002; Althaus et al., 2009), framework-building CWC assemblages are considered 130 vulnerable marine ecosystems (FAO, 2009). The OSPAR Commission and the General 131 Fisheries Commission for the Mediterranean (GFCM) also count these assemblages within the 132 lists of sensitive and threatened marine habitats that require protection (OSPAR, 2008; GFCM, 133 2009). Therefore, understanding the environmental constraints and ecological interactions of 134 135 these assemblages, has important implications for the determination of their spatial distribution and thus, diversity conservation. This is especially true for the Mediterranean Sea where living 136 CWC reefs are very limited compared to the North Atlantic (Freiwald et al., 2004; Vertino et 137 al., 2010; Lo Iacono et al., 2018b,c). Framework-building CWCs in the Mediterranean are 138 generally represented by small populations or scattered colonies, mainly located in submarine 139 canyons and on landslides (Orejas et al., 2009; Savini and Corselli, 2010; Vertino et al., 2010; 140 Gori et al., 2013; Lastras et al., 2016; Fabri et al., 2014; Fanelli et al., 2017; Taviani et al., 141 2017). 142

Within the Mediterranean basin, coral mound clusters are mainly located in the Ionian Sea 143 144 (Savini and Corselli, 2010), Tyrrhenian Sea (Remia and Taviani, 2005) and the Alboran Sea (Comas and Pinheiro, 2010; Lo Iacono et al., 2014). However, they are generally buried 145 146 beneath meters of sediments or in a stage of decline (Hebbeln et al., 2009; Comas and Pinheiro, 2010; Lo Iacono et al., 2012; Lo Iacono et al., 2014). An exception to this general observation 147 148 are the coral-topped mounds located off Santa Maria di Leuca, Italy, where dense aggregations of L. pertusa and M. oculata have been observed growing on landslide blocks (Taviani et al., 149 150 2005; Vertino et al., 2010; Savini et al., 2016) and supporting a high biodiversity (Mastrototaro et al., 2010). Observations of living CWC have also been reported from two mound clusters in 151 the Alboran Sea: the West Melilla Mounds (Lo Iacono et al., 2014) and the East Melilla 152 Mounds (Comas and Pinheiro, 2010; Fink et al., 2013). Nevertheless, they only harbour small 153 isolated colonies of L. pertusa or M. oculata and they are mostly covered by dense aggregations 154 of non-scleractinian corals, sponges and echinoderms (Fink et al., 2013; Hebbeln and 155 Wienberg, 2016; Lo Iacono et al., 2018b). Furthermore, none of these studies present a 156 quantitative analysis of the megabenthic fauna inhabiting the coral mounds of the Alboran Sea. 157 The same paucity of studies applies to the rest of the Mediterranean Sea, where only 158 Mastrototaro et al. (2010) qualitatively characterised the fauna associated to Santa Maria di 159 Leuca coral-topped mounds. Therefore, there is a knowledge gap regarding the relative 160

abundance of taxa associated to CWC reefs in the Mediterranean Sea. The absence of 161 quantitative data is limiting the creation of solid baselines required to better understand these 162 sensitive ecosystems, which would help towards a more appropriate conservation and 163 164 management measures.

In the Alboran Sea, north-east of the East Melilla Mounds, the recently surveyed Cabliers Coral 165 Mounds present thriving CWC assemblages growing on some of their crests (Lo Iacono et al., 166 2016; Corbera et al., 2017). Cabliers is a coral mound province extending NE-SW for 25 km 167 (Fig. 1) and developing on a volcanic outcrop known as Cabliers Bank (Würtz et al., 2015) in 168 169 a water depth range of 250-710 m. In order to contribute to increase the knowledge of CWC reefs in the Mediterranean Sea, this study aims to quantitatively describe for the first time the 170 assemblages found on the Cabliers Coral Mounds. It also attempts to provide a detailed 171 quantification of density and distribution of the main associated species, addressing a 172 knowledge gap on a regional/basin scale. Specifically, we will: 173

- 174
- 175

Determine the abundance, size and distribution of CWC and the most conspicuous -176 associated taxa.

177

178 -Determine which are the main megabenthic assemblages occurring on the Cabliers **Coral Mounds** 179

180

Reveal which are the most important seafloor features driving the distribution of the 181 species 182

183

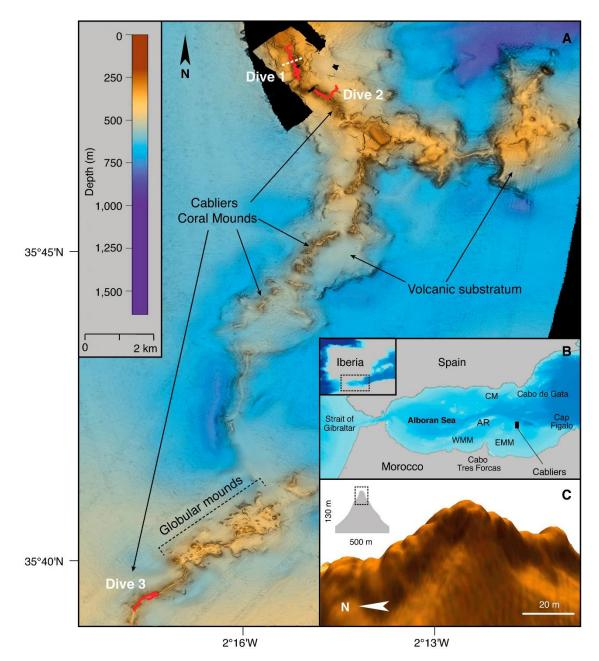
Perform a qualitative comparison between the fauna found on these Mediterranean 184 -CWC mounds and the one observed on analogous structures of the Mediterranean Sea 185 and the Atlantic. 186

187

2. Geological and oceanographic characteristics of the Alboran Sea 188

189

190 The Alboran Sea (AS) is a marginal sea located at the westernmost Mediterranean Sea, enclosed between the Iberian Peninsula (South Spain) and North Africa (North Morocco and 191 Algeria) (Fig. 1B). This basin is bound by the Strait of Gibraltar to the west, by the Cabo de 192 Gata to the northeast, and by Cap Figalo to the southeast (Fig. 1). The AS includes three main 193 sub-basins (i.e. West, East and South Alboran Basins) separated by the Alboran Ridge (Fig. 1). 194



195

Figure 1. Bathymetric map of the IdefX AUV multi-beam bathymetry (2 m resolution) along the Cabliers Coral Mounds overlapped on shipboard bathymetry of the region (20 m resolution) (A). Inset of the Alboran Sea, the black rectangle indicates the location of the Cabliers Coral Mound Province (B). Threedimensional representation of the mini-mounds occurring on the crest of the Cabliers Coral Mounds (C). The red lines on (A) indicate the path of the three Max-Rover ROV dives; the white dashed line indicates the location of the transversal mound section observed on (C). AR: Alboran Ridge, CM: Chella Mound, WMM: West Melilla Mounds, EMM: East Melilla Mounds.

196

197 The seafloor geomorphology of this basin is relatively complex, displaying long ridges and 198 several seamounts that have been carefully mapped in the frame of successive high-resolution 199 bathymetric cruises (e.g. Gràcia et al., 2006, 2012; Lo Iacono et al., 2008). These features are

7

intrinsically associated to the recent tectonic evolution of the basin and thus, related to the
subducting slab located at the West Alboran Basin (Spakman et al., 2018).

The different tectonics domains are defined by large active strike-slip faults, such as the AlIdrissi Fault System (FS) (Gràcia et al., 2006, 2012); Carboneras FS (Moreno et al., 2016),
Averroes-Yusuf FS (Perea et al., 2017), as well as the prominent thrust-fault Alboran Ridge FS
(Gómez de la Peña et al., 2018). In consequence, the Alboran Sea is a seismically active area,

where moderate to large earthquakes have occurred in the past and recent times (Gràcia et al.,
207 2012; Grevemeyer et al., 2015).

208 The water mass circulation in the AS is characterised by the interaction between Atlantic and Mediterranean water masses, which create a regional thermohaline circulation (Garcia 209 Lafuente et al., 1998). Atlantic warmer and less saline waters (S~36.2 psu, T~15 °C) enter the 210 AS through the Strait of Gibraltar and flow within the first 150-200 m of the water column at 211 a velocity of ~50-100 cm·s⁻¹ (Garcia Lafuente et al., 1998; Oguz et al., 2014). The denser, 212 colder and slower Mediterranean waters (S~38.4 psu, T~13.5 °C) flow deeper and head out of 213 the Mediterranean Sea at ~10 $\text{cm}\cdot\text{s}^{-1}$ (Garcia Lafuente et al., 1998). The circulation of the 214 215 Atlantic waters (AW) is mainly driven by two semi-permanent anticyclonic gyres (western and eastern Alboran Gyres) (Millot, 1999). After entering the Strait of Gibraltar, the AW is dragged 216 217 towards the Spanish coast by the Western Alboran Gyre and then moves towards the African coast, where it meets the Eastern Alboran Gyre that brings the AW from Melilla to the Cabo 218 219 de Gata (South Spain) (Millot, 1999). In contrast, the deeper Mediterranean Water, named Levantine Intermediate Water (LIW), flows in the opposite direction but without any effect 220 221 from the surface gyres. The latter water mass forms in the Eastern Mediterranean basin and travels towards the AS, crossing the Western Mediterranean Basin. 222

223 Three coral mound clusters have been reported in the AS: the Chella Mound (Lo Iacono et al., 2018b), the West Melilla Mounds (Lo Iacono et al., 2014) and the East Melilla Mounds (Comas 224 225 and Pinheiro, 2010; Fink et al., 2013). The Chella Mound is located off the Almeria coast, it presents a ridge-like mound that raises 15-70 m from the surrounding seafloor and extends for 226 a maximum of 3.4 km (Lo Iacono et al., 2018b). The West and East Melilla Mounds are located 227 off the coast of Cabo Tres Forcas, on the southern margin of the AS. The western mounds are 228 229 smaller (1-48 m tall) and buried by fine sediments (Lo Iacono et al., 2014). On the other hand, the East Melilla Mounds are ridge-like features that can extend for up to 6 km and rise 20-60 230 231 m from the seafloor (Comas and Pinheiro, 2010).

- 232 In this physiographic and oceanographic setting, the Cabliers Coral Mound Province is located
- 233 northeast of the Cape Tres Forcas and the East Melilla Mounds.

- 234 3. MATERIAL and METHODS
- 235

236 **3.1. Data acquisition and processing**

237

Three ROV dives and a high-resolution AUV multi-beam bathymetric survey were performed 238 on the Cabliers Coral Mounds during the SHAKE cruise, conducted on board the R/V 239 240 Sarmiento de Gamboa in April-May 2015. Seafloor video transects were recorded by means of the ROV Max-Rover (Hellenic Centre of Marine Research - Greece), equipped with an HD 241 242 video camera (1920x1080 pixels), a manipulator arm and two parallel laser beams, 10 cm apart. During the collection of the video transects, ROV positioning was estimated by means of an 243 ultra-short baseline (USBL) transponder mounted on the vehicle, which gave a geographic 244 position every 3 seconds approximately. The ROV tracks were projected to UTM using the 245 Geographic Information System ArcGIS 10.3.1 (ArcGIS Development Team, 2015) and all 246 outlier points of the navigation data were removed to obtain a smooth plot of the geo-referenced 247 transect. Outliers were identified as points located at a distance away from the main path that 248 the ROV could not have reached, even at its maximum speed (0.6 m s^{-1}). These outliers are 249 250 usually the consequence of signal beam reflections on seafloor features. The total distance 251 covered by the ROV dives across the mounds was 5.2 km. Dive 1 and 2 were recorded at the northern part of Cabliers, whereas Dive 3 was performed at the southernmost part. All transects 252 253 covered sectors of both crest and flanks of the coral mounds (Fig. 1). The three dives were performed in water depths between 280 and 485 m and the length of the video-transects ranged 254 255 from 1249 to 2516 m (Table 1). During the ROV dives, both biological and rock samples were acquired by means of the ROV mechanical arm. These samples were later used to help in faunal 256 257 identification and bedrock characterisation.

258 259

Dive	Date	Posi	Depth range	Length	
		Start End		(m)	(m)
1	21/05/2015	35°48′18″ N, 2°15′17″ W	35°47′55″ N, 2°15′13″ W	283-380	2516
		35°47′39″ N,	35°47′34″ N,	200 000	-010
2	22/05/2015	2°14′35″ W 35°39′19″ N,	2°14′55″ W 35°39′29″ N,	294-444	1250
3	21/05/2015	2°17′47″ W	2°17′34″ W	418-486	1401

Table 1. Geographical coordinates, depth and length for each of the ROV dives analysed in this study.

260

261

High-resolution multi-beam bathymetric data were acquired by means of an EM2040 262 Kongsberg Maritime multi-beam echo sounder (300 kHz), installed on the Autonomous 263 Underwater Vehicle (AUV) IdefX (IFREMER - France). The AUV was programmed to 264 acquire data 70 m above the seafloor, allowing for a metric-scale bathymetric resolution. The 265 AUV collected the data with inertial navigation. Prior to the start of each survey, a calibration 266 267 profile across the last 100 m of the water column was acquired on the flattest seafloor sectors. This calibration was used to calibrate the sound velocity during the multi-beam acquisition and 268 in the post-processing phases. 269

270 All the multi-beam data obtained was processed on-board. The AUV navigation was corrected in Caraibes 4.3 by means of the RegBat module using both the bathymetric contours and the 271 USBL as a reference for the correction of the inertial navigation. The data was then imported 272 into CARIS HIPS and SIPS 9.1, where a constant zero value of tide was applied. Finally, spikes 273 and noise were reduced through manual cleaning in areas of line overlap, and a bathymetric 274 grid with a 2 m cell size was created as final outcome. 275

276

3.2. Video analysis 277

278

Video transects were analysed using the editing software Adobe Premiere Pro CS6, following 279 280 the methodology described in Gori et al. (2011). Laser points projected by two parallel beams located on the ROV frame, separated 10 cm from each other, were used to estimate transect 281 282 width and to measure species size. The field of view slightly varied in relation to the ROV distance from the seafloor, being reduced to 1 m when the vehicle was close to the seabed. 283

284 Due to intermittent malfunctioning of the USBL, the location of the organisms along the ROV track had to be acquired by means of the following procedure. Each video transect was divided 285 into over 30 fragments determined by control points. From one control point to the following 286 287 one, DVL data was used to determine the course and the track of the ROV. This was thoroughly checked combining ROV video images with AUV High-resolution bathymetry. For each 288 fragment, ROV speed was calculated based on the vehicle's travelled distance and the time 289 interval between the corresponding control points. Such velocities were then used to calculate 290 291 the position of each observed organism by using the following formula:

292

 $x_t = x_i + v_i \cdot (t - t_i)$

where x_t is the distance from the start of the track at which the organism was identified, *i* is the 293 analysed fragment, x_i is the distance covered by the ROV until the start of the current fragment, 294

295 v_i is velocity of the ROV in the current fragment, t is the time when the organism was identified in the video footage and t_i is the time at the start of the analysed fragment. 296

All tracks were edited to remove sections of footage where the ROV was stationary (i.e. 297 collecting samples or recording close-up images). Non-valid sequences such as poor visibility 298 299 footage, caused by sediment resuspension, or parts where organism identification was not possible due to inappropriate altitude of the ROV (i.e. > 4 m) were quantified, isolated and 300 301 removed from the subsequent statistical analyses.

All megafaunal organisms visible along each transect, within a section of 1 m around the central 302 303 point of the field of view, were counted and identified to the lowest, practicable taxonomic level (i.e. typically species). Organisms that were not possible to identify to the species level, 304 were classified within higher taxonomic levels or designated as morphospecies (e.g. "white 305 encrusting sponge"). For the species *Phanopathes rigida*, which commonly appeared forming 306 dense aggregations, the quantification of single colonies was not always possible. Therefore, 307 this species' abundance was obtained through the quantification of such aggregations (hereafter 308 named as living-patches). Density of CWC colonies (sensu Oliver, 1968) and associated 309 megafauna were calculated by dividing each ROV transect into 2 m^2 sampling units (i.e. 2 m 310 long x 1 m wide segments). This sampling unit size was chosen in order to quantify the species 311 312 distribution along the transect at a high resolution. Moreover, the adopted sampling unit already resulted to be adequate for the analysis of deep-sea anthozoan assemblages in the western 313 314 Mediterranean (Ambroso et al., 2013).

The size of each measurable living colony (sensu Oliver, 1968) of M. oculata and L. pertusa 315 316 was calculated by means of still images, extracted from HD video footage when the parallel 317 laser beams crossed the colony base. Still images were processed using the image software 318 Macnification 1.8 (Orbicule, Inc.), which allows measurements of coral colonies by drawing a line along the largest diameter of the living coral. The same procedure was carried out to 319 320 measure the total length of the most abundant fish species, the sebastid Helicolenus dactylopterus. Substratum type was the only environmental variable determined from the ROV 321 footage and was classified into four classes: fine sands with coral rubble (CRFS), coral rubble 322 (CR), dead coral framework with fine sands (CFFS) and dead coral framework (CF) (Fig. S1). 323 324

3.3. Statistical analyses 325

326

The differences in taxonomic composition and diversity amongst the ROV dives were explored 327 via species relative abundance, species richness (S) and Shannon diversity index (H') values. 328

The distribution of the most relevant and abundant taxa observed in the video transects was then plotted, displaying species density against the bathymetric profile and along the transect length of each dive. All 2582 sampling units were used in density plots, 1253 of them corresponding to Dive 1, 626 to Dive 2 and 703 sampling units to Dive 3.

Regarding CWC size structure, descriptive statistical parameters such as skewness and kurtosis 333 were calculated to determine if the population was dominated by small or large colonies. Both 334 M. oculata and L. pertusa populations, with more than 1000 and 100 colonies respectively, 335 were large enough to perform robust skewness and kurtosis tests. Both tests assume normality 336 337 as a null hypothesis. Skewness is a measure that gives information about the symmetry of a distribution. A population has an asymmetrical distribution when the skewness is statistically 338 significant (p<0.05). If skewness is positive, it indicates a higher percentage of small colonies, 339 whereas negative values of skewness relate to a higher proportion of large ones. If skewness 340 values are close to 0 it indicates that the size structure of the colonies is close to a normal 341 distribution. On the other hand, if the kurtosis test is statistically significant (p<0.05) it means 342 343 that data distribution has shorter or longer tails than expected for a normal distribution. 344 Skewness and kurtosis were calculated using the functions agostino.test (Komsta and Novomestky, 2012) and anscombe.test (Anscombe and Glynn, 1983) from the moments 345 346 package of the R software (Komsta and Novomestky, 2012; R core team, 2017). Colony size of M. oculata and L. pertusa was plotted using 10 cm size classes. M. oculata average size was 347 348 also plotted against the bathymetric profile and along the transect length in Dive 1, which was the only dive with an abundance high enough to observe size patterns along geomorphologic 349 350 features. The colony size data from this dive was log-transformed to achieve normality and differences between average size of CWC growing on the flanks and the crest of the mound 351 352 were assessed by means of a Student's t-test. The determination of crest and flank areas was performed through a combination of visual assessment of the footage and the ROV location. 353

A Spearman rank correlation was used to verify that CWC density increases towards the 354 summit of ridge-like features (hereafter mentioned as mini-mounds) occurring at the crest of 355 the coral mounds. A moving average of period 5 was applied to the CWC density data to 356 exclude small scale variability. This data was then correlated to the values of a fine scale 357 bathymetric position index (BPI) (inner radius: 5 m, outer radius: 10 m), which detected most 358 of the mini-mound features on the AUV multi-beam along the Cabliers mounds crest. The BPI 359 is a measure consisting on a second order derivative of the seafloor surface that determines the 360 elevation of each grid cell in relation to the surrounding landscape of the bathymetry. This 361

derivative produces a new raster where geomorphological features such as crests, slopes,depressions and flat areas are indicated.

- To evaluate the relationships between megafaunal abundance and seafloor features (see below) 364 a canonical correspondence analysis (CCA) was performed. CCA is a multivariate constrained 365 ordination test that attempts to explain the effect of each environmental variable on species 366 distribution (Greenacre and Primiceiro, 2013). Taxa that had an abundance lower than five 367 individuals were not considered in the analysis to avoid noise in the final outputs. Furthermore, 368 off-mound areas (i.e. regions of fine sands and outcropping rock), occurring at the beginning 369 370 of Dive 1 and 2 were not considered for the assemblage analyses. The CCA was carried out for the three Dives, to identify the composition of the main assemblages occurring on the mound 371 and the seafloor physical characteristics influencing their distribution. The CCA was executed 372 using the cca function from the vegan package (Oksanen et al., 2013) of the R software (R core 373 team, 2017). This was performed together with the function anova.cca, which runs an 374 ANOVA-like permutation test. This test was used to assess the significance of each seafloor 375 376 feature and to determine which was the variable that had a greater effect on the distribution of megafaunal species (Chambers and Hastie, 1992). The CCA was performed for sampling unit 377 sizes of 2, 4, 10 and 20 m² in order to assess how spatial scale affects the determination of 378 379 benthic assemblages and their corresponding environmental setting.
- The environmental variables used in the CCA statistical analysis, included depth and seafloor 380 381 terrain parameters (i.e. slope, terrain roughness, aspect and bathymetric position index) that were derived from the high-resolution bathymetry using the Add-on RSOBIA (Le Bas, 2016) 382 383 and Benthic Terrain Modeller (Walbridge et al., 2018) within the Geographic Information System software, ArcGIS 10.3.1 (ArcGIS Development Team, 2015). The roughness raster 384 385 was obtained using the VRM algorithm (Sappington et al., 2007). In this analysis, the BPI was computed at a broad scale (inner radius: 10 m, outer radius: 20 m) to account for large-scale 386 387 features that can have a greater effect on species distribution. Values of all these seafloor features were obtained from the central point of each sampling unit of the video transects, using 388 the *extract* function from the *raster* package within the R software v 3.4.0 (R core team, 2017). 389 Substratum type was also included in the CCA analysis, as four different variables coded for 390 391 presence absence. The substratum type with the higher cover was assigned to each sampling 392 unit.
- 393
- 394
- 395

- 396 **4. RESULTS**
- 397

398 4.1. Physiography of the Cabliers Coral Mounds

399

400 The Cabliers Coral Mounds developed over a rocky outcrop, witnessed in the ROV footage and interpreted in the AUV bathymetry. Collected rock samples during Dives one and two 401 402 helped to determine the substratum as being of volcanic origin. The mounds generally present a ridge-like morphology with an average height of ~77 m and a maximum of 140 m. Flanks 403 404 are 35° steep on average. Overall, the sections of the mounds with a greater relief exhibited wider bases. The high-resolution AUV multi-beam bathymetry revealed that the crests of the 405 mounds consist of a series of consecutive mini-mounds (Fig. 1C). These smaller features, 406 whose internal structure consists of dead coral framework and baffled sediments, can rise up 407 to 7 m on top of the mound's crest and extend for 23 m in width. Towards the southern part of 408 the Cabliers, a field of complex globular mounds developed (Fig. 1A); these mounds have an 409 average diameter of 121 m and rise up to ~40 m from the surrounding seafloor. This field of 410 globular mounds occupies an area of about 3 x 1 km. South of this region, Cabliers is again 411 412 exclusively formed by aligned ridge-like mounds.

413

414 4.2. General Megafaunal Characteristics

415

A total of 2582 sampling units (2 m²) were obtained from the ROV dives, in which 7737 416 417 organisms representing 49 different taxonomic groups were identified (Table S1). 64.1% of these organisms, could be identified to species or genus level, whereas 13.1% were included in 418 419 broader taxonomic categories, and 22.8% were considered as morphospecies. The most abundant species was the antipatharian *Phanopathes rigida* with 1532 colonies, followed by 420 the gorgonian Acanthogorgia hirsuta (n = 1491), and M. oculata (n = 1160). These species 421 represented respectively the 19.6%, 18.9% and 15.5% of all identified organisms. Other 422 commonly observed species were the sponge Asconema setubalense (12% of the total) and the 423 424 antipatharian Parantipathes larix (5%).

425

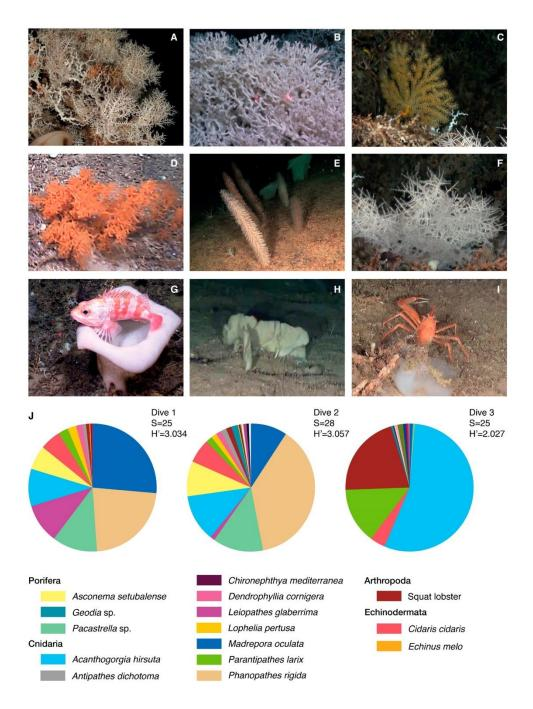




Figure 2. Most abundant fauna observed in the ROV footage (A-I), and (J) species relative abundance, richness (S) and diversity (H') of each dive. *Madrepora oculata* (A), *Lophelia pertusa* (B), *Acanthogorgia hirsuta* (C), *Leiopathes glaberrima* (D), *Parantipathes larix* (E), *Phanopathes rigida* (F), *Asconema setubalense* (sponge) and *Heliconelus dactylopterus* (fish) (G), *Pacastrella* sp. (H), Squat lobster (I). Still images A, C, E, F and H, © OCEANA.

427

428 4.2.1. Northern sector - Dives 1 and 2

429 The seafloor observed on the two northern dives, which were 490 m apart (Fig. 1), was

430 characterised by areas of fine sediments mixed with coral rubble at the base of the mounds that

- changed to coral rubble when approaching the crests. Dives 1 and 2 showed a rather similartaxonomic composition with only a change in the dominant taxa (Fig. 2).
- Dive 1 was dominated by dense populations of *M. oculata* accompanied by *L. pertusa* (Fig. 3), 433 which represents the main constructor building the mini-mound like features located at the crest 434 of the coral mounds. The two species were observed closely cohabiting and even in some cases 435 fusing colony branches (Fig. 4). P. rigida was the second most abundant species in this dive 436 followed by other megafaunal species such as L. glaberrima, Pachastrella sp. and A. hirsuta. 437 Megafauna in Dive 2 was dominated by P. rigida and Pachastrella sp., accompanied by other 438 439 abundant taxa, like A. hirsuta, M. oculata and A. setubalense. Even though there was not a substantial difference in species richness between dives, Dive 2 presented the highest value for 440 this parameter, with 28 taxa compared to the 25 from Dive 1. In regards to species diversity 441 (H'), both dives presented very similar values (Dive 1: H'=3.0/ Dive 2: H'=3.1), regardless of 442 the dramatic decrease in living CWC abundance from Dive 1 to Dive 2 (from 967 colonies in 443 Dive 1 to 178 in Dive 2) (Fig. 2). 444
- 445

446 4.2.2. Southern sector - Dive 3

In this dive, 15.1 km south of the northern dives (Fig. 1), video footage showed that the type
of substratum along the mound's flanks was similar to the one observed in the northern region
(coral rubble mixed with fine sediments) although with a higher abundance of fine sediments.




Figure 3. Living reefs of *M. oculata* (A, B) and *L. pertusa* (C, D) forming the mini-mounds observed on top of the northern Cabliers Province. The largest *L. pertusa* colony measured in the area is 306 cm wide (C). Arrows indicate some of the accompanying megabenthic species living within and around the reefs. Ah: A. hirsuta, As: A. setubalense



Figure 4. *L. pertusa* (yellow arrow) and *M. oculata* (blue arrow) chimaera-like colony. Silhouette of the fusing branches is highlighted by a red dashed line.

The same increase in deposited sediment was observed at the crest, where the dead coral 451 framework was draped by a larger amount of fine sediments than in northern Cabliers. Video 452 data collected during Dive 3 also showed a different combination of dominant species in 453 comparison to the northern sector (Fig. 2). This dive was essentially dominated by the 454 gorgonian species A. hirsuta (55%) and characterised by very a few colonies of M. oculata. 455 Furthermore, squat lobsters and P. larix were also more abundant in this dive in comparison to 456 the northern ones, where they just occurred as accompanying species of M. oculata and L. 457 458 pertusa assemblages. Although the number of species observed in Dive 3 was the same as in Dive 1, the diversity of the former was much lower (Dive 3 H'=2.027), probably due to the 459 460 dominance of three species that represented over 80% of the observed organisms (Fig. 2).

461

462 4.3. Scleractinian cold-water corals

463

464 *4.3.1 Density and distribution*

M. oculata was the most abundant scleractinian species growing on Cabliers, representing 85%
of the total (scleractinian) abundance in contrast with the 8% of *L. pertusa* and 6% of *Dendrophyllia cornigera*. As shown in Figure 5 and Table 2, living CWC density in the

northern sector of the province decreases from Dive 1 to Dive 2, with almost a total absence of 468 these species occurring in Dive 3 (i.e. southernmost mound sector). The maximum density 469 values for *M. oculata* and *L. pertusa* were 6 and 5 col \cdot m⁻², both of them observed in Dive 1 470 (Fig. 5). White and orange chromatic morphotypes were found for both species, with the first 471 being the most abundant (>95%). M. oculata and L. pertusa showed greater densities at the 472 crest of the mounds, especially towards the northernmost part of the province (290-320 m water 473 depth) (Figs. 3, 5). Conversely, the mounds' flanks, which were mainly covered by coral 474 rubble, were almost completely depleted of CWC (Fig. 5). This is particularly evident in Dive 475 476 1, where there were no corals growing on the flanks or the densities were comparatively rather low (Fig. 5). Dive 2 and 3 presented lower densities of both coral species regardless of the 477 location and thus, for these dives, density differences between mound's crest and flanks were 478 less apparent. Furthermore, in Dive 1, coral density on the mound's crest was found to be 479 significantly and positively correlated to the presence of mini-mounds (p<0.001, $\rho = 0.4$), 480 identified by high BPI values (Fig. S2). This CWC distribution pattern was apparent in the 481 detailed section of the Dive 1 density plot (Fig. 5B), in which the density peaks for both M. 482 oculata and L. pertusa match with the summits of the mini-mound features observed on the 483 crest of the mound. 484

485

Table 2. Average density of the most abundant and relevant species in each ROV dive performed on the
 Cabliers Coral Mounds, with scleractinian CWCs also displaying average colony size.

Madrepora			Lophelia		Acanthogorgia	Parantipathes	Phanopathes	Leiopathes	Asconema
oculata		pertusa		hirsuta	larix	rigida	glaberrima	setubalense	
Density (patch m^{-2}) Size (cm)		Density (patch m ⁻²) Size ((cm)		Dens	ity (col. m ⁻²)			
Dive 1	0.81±1.87	21.6±11.5	0.14±0.53 49.3±3	38.3	0.27±0.72	0.08±0.3	0.65 ± 1.6	0.29 ± 0.98	0.17±0.51
Dive 2	2 0.28±0.7	11.34 ± 6.4	0.04±0.25 31.8±2	20.6	0.36 ± 0.82	0.05 ± 0.24	1.14 ± 1.89	0.03±0.29	0.27 ± 0.37
Dive 3	3 0.02±0.17	9.25 ± 2.6	0.002±0.05 -		1.31 ± 2.25	0.33±0.71	-	-	-

488

489 *4.3.2. Size structure*

490 In total, 1178 and 139 colonies of *M. oculata* and *L. pertusa* were measured, some of them being out of the video analysis range (1 m) for species density quantification. Similarly to the 491 observed density pattern, the average size of these corals decreased from Dive 1 to Dive 2 492 (Table 2), with L. pertusa being almost absent in Dive 3, where only one colony was observed 493 and measured. Colony size ranged from 4 to 130 cm for *M. oculata* and from 7 to 306 cm for 494 L. pertusa (Fig. 3). The high abundance of M. oculata in Dive 1 allowed to observe that 495 496 colonies found on the flanks of the mound had significantly smaller (p<0.001) average sizes $(12 \pm 4.6 \text{ cm})$ than the ones at the crest $(22.1 \pm 8.9 \text{ cm})$ (Fig. 6C). Considering the colonies 497 from the whole study area, both *M. oculata* and *L. pertusa* had a higher percentage of smaller 498

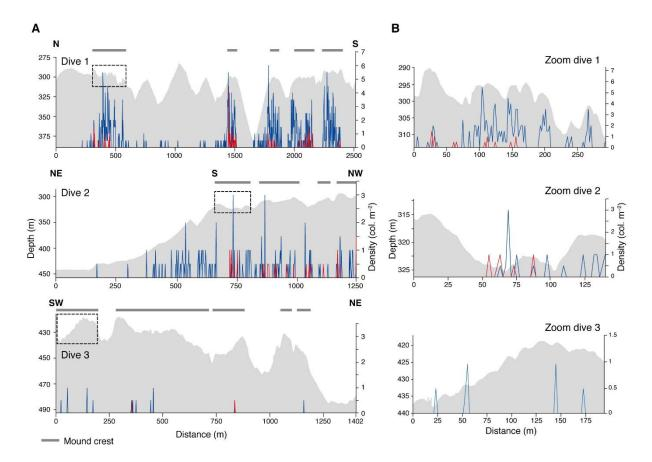


Figure 5. Bathymetric profile (grey shading) and density plots of *Madrepora oculata* (blue) and *Lophelia pertusa* (red) for each ROV dive (A). Zooms from the black-dotted boxes in graph A, which allow to appreciate the correlation between coral density and mini-mound summits (B). Dark grey lines on top of the graphs indicate the fragments of each dive where the ROV was travelling over the crest of the mounds. Transect orientation is noted at the top of each graph.

size classes than expected in a normal distribution, with significantly positive values of skewness (p<0.001, skew_M = 2.42 and skew_L = 3.79 respectively) and presented a long-tailed distribution (p<0.001, kurt_M = 15.92 and kurt_L = 24.34) with some large colonies (Fig. 6).

502

503 4.4. Main Associated Species

504

Amongst the most abundant species observed on Cabliers, only the gorgonian *A. hirsuta* and the black coral *P. larix* occurred in all dives, with their density increasing towards the south of the mound province (Table 2, Fig. 7). The maximum density values of *A. hirsuta* and *P. larix* were 11.5 and 3 col·m⁻² respectively (Fig. 7). The distribution of *A. hirsuta* and *P. larix* was widespread across the mounds, although they both presented their highest abundances at the crest (Fig. 7). Both *A. hirsuta* and *P. larix* showed greater abundances in Dive 3 (southern Cabliers), where living framework-building CWCs were absent and these two species could

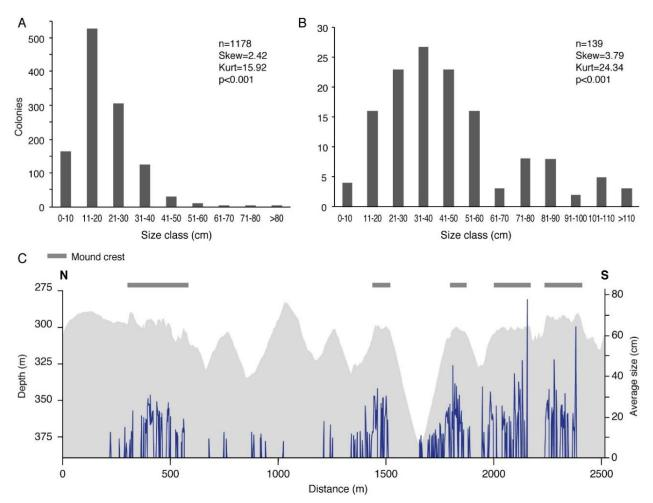


Figure 6. Colony size structure of *Madrepora oculata* (A) and *Lophelia pertusa* (B), together with the average size of *M. oculata* every 2 m² along Dive 1 (C). Grey shading indicates the bathymetric profile of the dive. Dark grey lines denote the fragments of the dive where the ROV operated along the mound's crest. Transect orientation is noted at the top of graph C. n: number of colonies; Skew: skewness; Kurt: kurtosis.

- thrive on the exposed dead coral framework that constitutes the mound's crest (Fig. 7, see also
- 513 Fig. 9).
- 514 The black corals *P. rigida*, *L. glaberrima* and the sponge *A. setubalense* were only found in
- 515 Dive 1 and 2, where living CWCs were abundant. Both *P. rigida* and *A. setubalense* presented
- a higher average density in Dive 2. The highest density value observed for *P. rigida* and *A.*
- 517 setubalense was 7.5 living-patches \cdot m⁻² and 6.5 col·m⁻² respectively (Fig. 7). L. glaberrima had
- a maximum density of 5.5 col·m⁻² (Fig. 7). *P. rigida* and *L. glaberrima* showed a high density
- on the coral rubble from the mound's flanks of Dive 1, for water depths ranging from 300 m to
- 520 375 m (Fig. 7). However, in Dive 2 L. glaberrima was nearly absent and the flanks were
- 521 dominated by *P. rigida*. The latter species was also observed growing on the mounds' crest at
- the end of Dive 1 and throughout the entire Dive 2. The sponge *A. setubalense* was observed
- with a greater density on the mound's crest, with up to 2.5 ind m^{-2} , using the coral framework

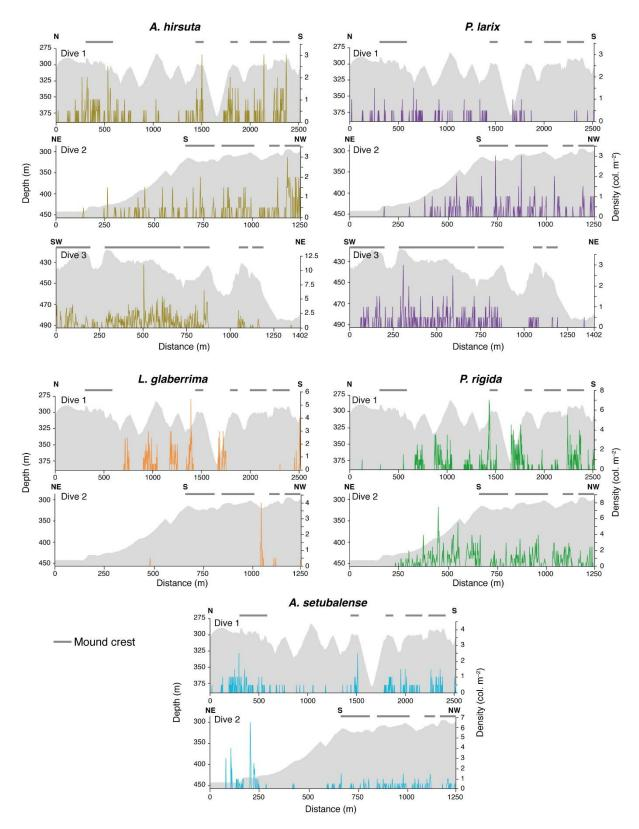


Figure 7. Bathymetric profile (grey shading) and density plots of *Acanthogorgia hirsuta*, *Parantipathes larix*, *Leiopathes glaberrima*, *Phanopathes rigida* and *Asconema setubalense*. Dark grey lines denote the fragments of the dive where the ROV operated along the mounds' crest. Transect orientation is noted at the top of each dive.

as substratum to colonise. However, there was one exception at the beginning of Dive 2, where this species was observed growing on top of a volcanic outcrop at ~425 m water depth, reaching its highest density (6.5 ind \cdot m⁻²).

Throughout the three ROV dives a total of 519 fish individuals were observed, from which 184 528 529 were identified in Dive 1, 195 in Dive 2 and 138 in Dive 3. The most abundant species was 530 *Helicolenus dactylopterus* with 181 individuals, followed by *Hoplostethus mediterraneus* (n = 175) and *Nezumia aequalis* (n = 60). Other species, some of them considered as commercially 531 valuable, such as Pagellus bogaraveo, Conger conger, Scorpaena scrofa and some 532 533 pleuronectids were also observed along Cabliers Coral Mounds. 111 individuals of H. *dactylopterus* were measured, showing sizes ranging from 5.1 to 35.6 cm and an average total 534 length of 16.8 ± 7.4 cm. The 20% percent of these individuals have a length under 10 cm, which 535 corresponds to the size of recruit and juvenile stages. 536

537

538 **4.5.** Environmental drivers and assemblages

539

The set of CCA analyses performed adopting sampling units with different sizes $(2, 4, 10 \text{ and} 20 \text{ m}^2)$ showed an increase in the inertia explained by seafloor features with larger sampling units (Table S2). However, with increasing sampling unit size, CCA faunal and environmental resolution were reduced due to a decrease in the number of sampling units and a higher variability of environmental factors within each sampling unit. Therefore, the optimal sampling unit size for the CCA analysis was set at 10 m², which had the best equilibrium between percentage of inertia explained by seafloor features and CCA resolution.

547 The ANOVA-like permutation analysis demonstrated that all environmental factors (depth, 548 slope, aspect, substratum type and BPI), apart from terrain roughness, were statistically significant predictors (p<0.01) and together explained 19.7% of the variation in species 549 550 abundance. The first two CCA axes represented 10.3 and 5.6% of the total variance. Regarding predictor performance, the combined explanatory power of the four substratum types was the 551 most relevant in determining species distribution, explaining 9.9% of the variation, followed 552 by depth, which explained a further 7.4% (Fig. 8). The CCA ordination together with the 553 ANOVA-like permutation tests, allowed identifying four megabenthic assemblages 554 characterised by different dominant species and controlled by different seafloor features (Fig. 555 556 8).

557 Assemblage 1 was mainly characterised by the scleractinians *M. oculata* and *L. pertusa* 558 together with the echinoderm *Cidaris cidaris* and the sponge *A. setubalense* (Fig. 3). These

- species mainly occurred on the northern and shallower parts of the mounds' crests (Dive 1, 2),
- 560 growing on dead coral framework (CF) (Fig. 8).
- Assemblage 2 occurred on the deeper and southern parts of the mounds' crests (Dive 3), where
- 562 dead coral framework with fine sediments (CFFS) was the main substratum type. These areas

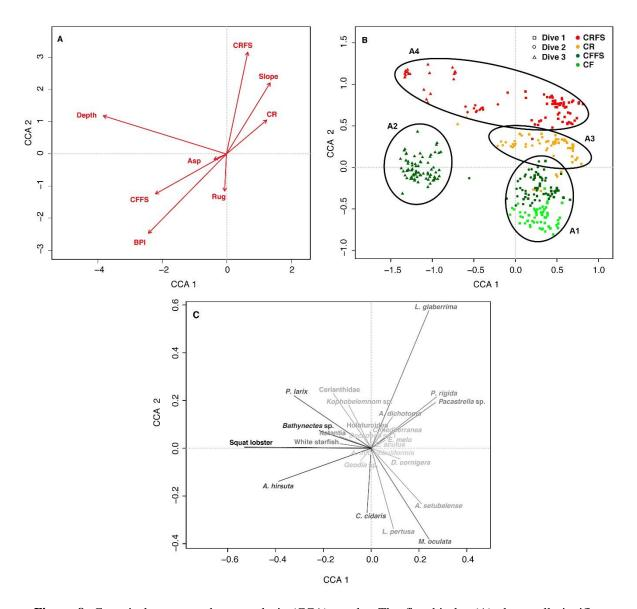


Figure 8. Canonical correspondence analysis (CCA) results. The first bi-plot (A) shows all significant seafloor variables considered in the analysis in relation to the axes CCA1 and CCA2. The second bi-plot (B) displays the 10 m² sampling units ordination based on species abundance and composition, constrained by the seafloor variables and coloured according to their substratum type. The third bi-plot (C) shows the contribution of each species to the megabenthic assemblages. The grey scale of each species indicates the degree of correlation to the seafloor variables, being black the highest correlation. The length and position of the vectors gives information about their relationship to the axes. Vectors parallel to an axis denote a correlation and their length defines the strength of such correlation. CRFS: coral rubble and fine sediments, CR: coral rubble, CFFS: dead coral framework and fine sediments

were covered by aggregations of the gorgonian *A. hirsuta*, squat lobsters and the anthipatharian *P. larix* (Fig. 8).

Assemblage 3 occurred on the northern and shallowest parts of the mounds' flanks (Dive 1, 2), where the seafloor is steep and coral rubble (CR) is the most common substratum type. This assemblage is characterised by the presence of *P. rigida*, together with the incrusting sponge *Pachastrella* sp (Fig. 8).

Finally, Assemblage 4 comprehended sampling units from all ROV dives and presented a
varying taxonomic composition. It was mainly characterised by the presence of *L. glaberrima*and other antozoans such as the pennatulacean *Kophobelemnom* sp., cerianthids and some
colonies of *P. larix*. These taxa generally occurred on coral rubble with fine sediments (CRFS)
on the deeper parts of the flanks of the mounds (i.e. steep slopes) (Fig. 8).

- 574
- 575

576 **5. DISCUSSION**

577

578 5.1. Cabliers Coral Mound

579

580 The Cabliers Coral Mounds are among the most extensive coral mound features in the Alboran Sea (Comas and Pinheiro, 2010; Fink et al., 2013; Lo Iacono et al., 2014; Lo Iacono et al., 581 582 2018b). As other mounds (Hovland and Risk, 2003; Buhl-Mortensen et al., 2010), they developed on a volcanic basement that can be observed at the start of Dive 2 and is well 583 584 recognisable in the high-resolution AUV bathymetry. This outcrop probably functioned as a substratum for CWC colonization and subsequent mound development. As described in 585 586 Duggen et al. (2004) the outcrop on which the Cabliers Coral Mounds developed, known as 587 Cabliers Bank, probably consists of an andesite basement, dated Middle to Late Miocene.

As with some other giant coral mounds (Buhl-Mortensen et al., 2017), Cabliers ridge-like mounds could be the product of smaller mounds coalescing to form giant elongated coral mounds. This is suggested by the occurrence of numerous mini-mounds aligned along the crest of the northern Cabliers Mounds, where the most thriving CWC assemblages were observed. However, an extensive and more detailed geomorphological study of Cabliers Mounds is required to prove this hypothesis.

594

595 5.2. Scleractinian cold-water corals

596

597 The incidence of higher density of living CWC at the crest of the mounds agrees with previous observations from other coral mounds and is probably caused by the presence of more 598 favourable environmental conditions (Freiwald et al., 2004; Huvenne et al., 2005; Davies et 599 al., 2009; Lo Iacono et al., 2018). Furthermore, the dive segments that crossed the crest of the 600 mounds, showed that the peaks in M. oculata and L. pertusa density generally matched with 601 the presence of the mini-mound like features (Figs. 3, 5). Considering that the highest CWC 602 density values are observed at the top of these mini-mounds, it could be hypothesised that these 603 features are the engine that drives CWC mound growth (Lo Iacono et al., 2018b). These mini-604 605 mound features are comparatively elevated to the rest of the mound's crest, thus their summit is probably exposed to higher current speeds, which might prevent sedimentation on the corals 606 growing there. Additionally, such current speeds might cause a higher amount of food to be 607 advected towards the mini-mounds' summit, providing the most suitable conditions for CWC 608 growth. 609

Framework-building CWC densities are highly variable in the Mediterranean Sea. The Cap de 610 Creus Canyon, in the NW Mediterranean, presents average densities of both species oscillating 611 between 0.1-0.4 col·m⁻² for *M. oculata* and 0.004-0.01 col·m⁻² for *L. pertusa* (Orejas et al., 612 2009; Gori et al., 2013). In the Lacaze-Duthiers Canyon, Gori et al. (2013) explored with an 613 614 ROV a distance of 8362 m, where 555 and 97 colonies of M. oculata and L. pertusa were counted. This would relate to an average density of 0.044 $\text{col}\cdot\text{m}^{-2}$ and 0.012 $\text{col}\cdot\text{m}^{-2}$ for each 615 species, comparable to the values observed in other regions of the Mediterranean, where M. 616 oculata and especially L. pertusa generally occur as small populations or sparse colonies on 617 618 complex geomorphic features (Savini and Corselli, 2010; Lastras et al., 2016; Fabri et al., 2017; Taviani et al., 2017). Therefore, average densities of M. oculata and L. pertusa on northern 619 Cabliers (0.81 and 0.14 col·m⁻² respectively) are considerably greater than the ones observed 620 for most of the other CWC assemblages described in the Mediterranean Sea. Only the coral-621 622 topped mounds from Santa Maria di Leuca province seem to present an abundance comparable to the Cabliers assemblages, however no quantitative data are yet available for this area (Savini 623 and Corselli, 2010; Vertino et al 2010; Savini et al., 2016; Bargain et al., 2017). In terms of 624 coral mounds, almost the totality of these geomorphologic features discovered to date in the 625 Mediterranean Sea are in a complete stage of decline, with only some sparse living colonies of 626 M. oculata and L. pertusa (Hebbeln and Wienberg, 2016). The absence of anthropogenic 627 footprint in the ROV footage suggests that the Cabliers living reefs are in a likely pristine 628 status, which is remarkable considering its proximity to both the coasts of Spain and Morocco, 629 where industrial fishing practices are intense (Aguilar et al., 2017). 630

631 The northern mounds of the Cabliers Coral Mound Province resemble the characteristics of their thriving Atlantic counterparts, on which a mixture of abundant living coral and exposed 632 dead coral framework is commonly observed (Buhl-Mortensen et al., 2010). The megabenthic 633 assemblages observed in Dive 1 matches with the typical spatial patterns of living CWC reefs, 634 in which the area occupied by dead coral framework is greater than the coverage of living 635 corals (Mortensen et al., 1995; Buhl-Mortensen et al., 2017). The average density of M. oculata 636 in northern Cabliers (Dive 1: 0.81 col·m⁻²) presents similar values to those observed in the 637 prolific Atlantic regions such as the Logachev Mounds (1.04 col·m⁻²) (Arnaud-Haond et al., 638 2017). In contrast, L. pertusa density is much higher in the Logachev Mounds $(1.41 \text{ col} \cdot \text{m}^{-2})$ 639 in comparison to Cabliers $(0.14 \text{ col} \cdot \text{m}^{-2})$. This makes sense, since Atlantic coral mounds 640 generally present a higher relative abundance of L. pertusa contributing to form CWC reefs 641 (Buhl-Mortensen et al., 2017). The reason for this discrepancy could be due to the higher water 642 temperatures of the Mediterranean Sea compared to the north Atlantic. Warmer temperatures 643 in the Mediterranean, which cause a higher oxygen demand by the corals (Dodds et al., 2007), 644 are combined with a lower availability of dissolved oxygen (i.e. from 6-6.2 ml l⁻¹ in the North 645 Atlantic to 3.75 ml l⁻¹ in the Mediterranean) (Davies et al., 2008; Freiwald et al., 2009). In this 646 setting, L. pertusa might be closer to its ecological boundary, which could explain its lower 647 648 abundances compared to M. oculata (Dodds et al., 2007; Freiwald et al., 2009; Davies and Guinotte, 2011). However, this assumption would require further investigation. 649

650 Besides the high coral density observed on the northern region of Cabliers, 2% of M. oculata and 32% of L. pertusa coral colonies from these mounds reached sizes over 50 cm in diameter 651 652 (Figs. 3, 6). This suggests that CWC have been thriving on northern Cabliers during the recent past. On the other hand, there is also an important percentage (58%) of small colonies (<20 653 654 cm) of *M. oculata*, which suggests either a high recruitment rate or frequent fragmentation of larger colonies into smaller ones. According to the skewness results, the L. pertusa population 655 on Cabliers is characterised by medium-sized colonies (20-40 cm = 36%) (Fig. 6). This trend 656 could be a consequence of a lower recruitment rate and/or a lower fragmentation of L. pertusa, 657 due to its thicker and less fragile skeleton in comparison to M. oculata. Gori et al. (2013) 658 observed a similar trend in the Gulf of Lions, where L. pertusa also presented larger colony 659 sizes than *M. oculata*. However, in that region, both species generally showed smaller coral 660 colony sizes than the ones observed on Cabliers. 661

Along with CWC density, colony size also increased towards the crest of the Cabliers Coral
Mounds. This is probably caused by a higher substratum stability that allows corals on the subhorizontal crest to grow larger than the ones on the sloping flanks. Simultaneously a greater

food supply might occur across the crest of the mounds, where bottom currents are generally
expected to be stronger (Mienis et al., 2012; Cyr et al., 2016; Lo Iacono et al., 2018).

Similarly to what has been reported in other studies (Mastrototaro et al., 2010; Mienis et al., 667 2012; Duineveld et al., 2012; Oguz et al., 2014), the presence of flourishing CWC assemblages 668 on Cabliers is probably linked to suitable oceanographic conditions. In this regard, the Cabliers 669 Coral Mounds are located within the Levantine Intermediate Water, a water mass regarded by 670 Taviani et al. (2017) as hosting most of the living CWC assemblages occurring in the 671 Mediterranean Sea. Nevertheless, the CWCs present in Cabliers showed a dramatic decrease 672 673 in abundance towards the southern region of the province (Figs. 2, 5). This pattern could be caused by the presence of slower current speeds in the southern region, which could explain 674 the greater amount of fine sediments observed at the mound's crest. Weaker currents would 675 also bring less amount of food to the corals and generate lower resuspension of organic material 676 from the seafloor, preventing corals from a sufficient food intake (Duineveld et al., 2004). 677 Furthermore, the crest of the coral mounds from southern Cabliers is found at a greater water 678 depth (Dive 3: ~420-445 m) than the crest of the northern ones (Dive 1 and 2: ~280-325 m). 679 680 This fits the results from the CCA analysis, where depth was found to be one of the main environmental drivers affecting species distribution (Fig. 8). In this sense, the southern, less 681 682 prolific part of Cabliers would be considerably further away from the AW-LIW interface (150-200 m water depth) (Millot, 2009). The global coral mound distribution generally matches with 683 684 the presence of close sharp thermo- and haloclines, indicating that such water mass interfaces might be relevant for the proliferation of CWC reefs (Dullo et al., 2008; Matos et al., 2017; Lo 685 686 Iacono et al. 2018). However, the considerable differences in CWC abundance within the northern sector of Cabliers (Dive 1 and Dive 2), suggests that at a local-scale, other variables 687 688 than depth contribute towards the creation of suitable conditions for the development of such thriving CWC assemblages. 689

690

5.3. Megabenthic species distribution and environmental variables

692

The CCA analysis divided the Cabliers fauna into four main assemblages, which were mainly determined by substratum type and water depth, two environmental variables that have been long regarded as important factors determining species distribution in benthic habitats (Zajac et al., 2000; Santín et al., 2017, 2019). The most common substratum types on a coral mound derive from dead CWCs, which suggests that as some other ecosystem engineers, frameworkbuilding corals affect the distribution of the rest of species in the habitat even after they die(Jones et al., 1994).

The megabenthic fauna observed on the Cabliers Coral Mounds mostly features sessile benthic 700 suspension feeders (e.g. octocorals, antipatharians, sponges) that generally grow on the hard 701 702 substrata provided by dead coral framework and off-mound outcropping volcanic rocks. This is the typical type of fauna found worldwide on coral mounds (Roberts et al., 2006; 703 704 Mastrototaro et al., 2010; Buhl-Mortensen et al., 2010, 2017). Such geomorphological features are indeed areas with a high hard substrata availability for larval settlement and generally 705 706 exposed to strong bottom currents, which provide a suitable environment for suspension 707 feeding (Mortensen and Fosså, 2006; Mienis et al., 2012).

Most of the species associated with stony CWCs in Cabliers are also conspicuous in other areas 708 of the Mediterranean Sea. For instance, A. hirsuta has also been observed in other regions of 709 the Alboran Sea (i.e. Al Idrissi Bank and Chella Mound) (Coiras et al., 2011; De la Torriente 710 et al., 2018), as well as on shelf edge and slope settings of the western and central 711 Mediterranean Sea (Bo et al., 2015; Cau et al., 2015; Oceana, 2015; Grinyó et al., 2016). Within 712 713 the antipatharians, L. glaberrima is a very abundant species in areas of the upper slope of the 714 Mediterranean Sea (>130 m water depth) (Vertino et al., 2010; Angeletti et al., 2014; Bo et al., 715 2015; Ingrassia et al., 2016). The same is true for P. larix, which is widespread across the Mediterranean, mostly growing on the upper continental slope (Bo et al., 2014a). On the 716 717 contrary, the high abundance of *P. rigida* is remarkable, considering this species is Atlantic (Opresko, 2009) and has been observed for the first time in the Mediterranean Sea on the 718 719 Cabliers Coral Mounds (Bo et al., 2018). The fishes found on Cabliers have also been observed 720 in other bathyal regions of the Mediterranean Sea (Fabri et al., 2014; Taviani et al., 2017; Deval 721 et al., 2018). Furthermore, *H. dactylopterus* presented individuals covering all the size classes previously described for this species (Deval et al., 2018), which means that these fishes inhabit 722 723 CWC reefs during most of their life stages. It is especially important to point out the 20% of juveniles and recruits (<10 cm) of this species observed on the Cabliers Coral Mounds, which 724 confirms the use of CWC assemblages as nursery grounds by a commercially valuable species. 725 In terms of spatial distribution, some of the sessile species mentioned have been observed to 726 727 occur on the mini-mounds located at the crest of Cabliers Coral Mounds. However, when dense aggregations of living CWC cover the summit of these mini-mounds, the associated species 728 729 are displaced to areas with a higher percentage of exposed dead coral framework (Fig. 9). The availability of this substratum increases towards the mini-mound flanks and there, organisms 730 such as A. setubalense and P. larix increase in abundance (Fig. 9). Nevertheless, smaller 731

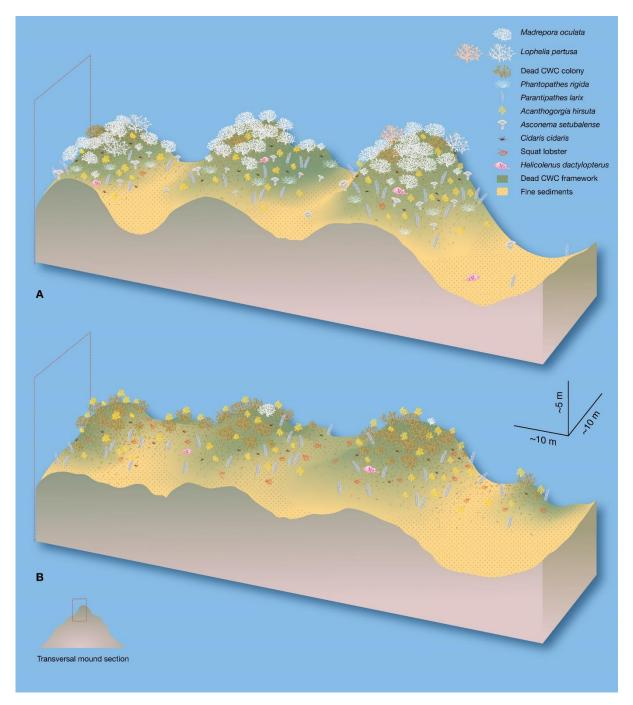


Figure 9. Schematic representation of the megabenthic species distribution on the mini-mounds located on the crest of northern (A) and southern (B) Cabliers Coral Mound.

- r32 species, such as A. hirsuta and C. cidaris, manage to grow amongst dense M. oculata and L.
- *pertusa* colonies (Figs. 7, 9). The regions between mini-mounds, where fine sediments drape
- the dead coral framework or are interspersed with it, seem to have a lower megabenthic
- abundance (Fig. 9). This is probably due to the lack of hard substratum on which benthic sessile
- 736 organisms could settle.
- Although all the mentioned species were observed in northern Cabliers, they do not present a
 homogeneous distribution along the mounds. Similarly to framework-building CWC, some

r39 species such as *P. rigida*, *A. setubalense* and *L. glaberrima* decrease in abundance or are r40 completely absent at the southern region of Cabliers (Dive 3; Fig. 2, 9). This suggests that a r41 marked change in the environmental conditions (e.g. greater depth, weaker current regime or r42 lower food supply) occurs towards the southern part of the mound, which far from only r43 affecting scleractinian corals is also detrimental for the proliferation of the latter taxa.

Some other species, such as *A. hirsuta* and *P. larix* show an increase in abundance towards south Cabliers. This pattern could be related to the absence of living CWCs in that region, which allows other organisms to thrive and dominate the areas of dead coral framework and fine sediments (Fig. 7, 9). We hypothesise that when environmental conditions are suitable, framework-building corals outcompete these species, which are therefore confined to less suitable sectors of the reef, where dead CWC framework dominates as substratum.

In conclusion, Cabliers megabenthic assemblages change from thriving CWC reefs at the north 750 (Dive 1), to dead coral framework mixed with fine sediments and colonised by octocorals, 751 antipatharians and squat lobsters, at the south (Dive 3) (Fig. 2, 9). The changes in taxonomic 752 753 composition, abundance and diversity from north to south Cabliers could be a representation 754 of the different ecological succession stages that can occur in a coral mound throughout 755 flourishing and decline periods (Mortensen and Fosså, 2006). However, in order to get a more 756 comprehensive overview of Cabliers and confirm these observations, more images or videotransects should be acquired along and across the mounds, and a more detailed study of the 757 758 environmental conditions should be performed.

759

760 **5.4.** Faunal comparison with Mediterranean and Atlantic Mounds

761

762 The characterisation of biogeographic provinces has essential implications for understanding the evolutionary and ecological processes that caused the existing large-scale biodiversity 763 764 patterns (Whittaker et al., 2005; Lomolino et al., 2006). In this sense, they can be of use to predict the areas where certain habitats or species can occur and to foresee the response of such 765 ecosystems to cumulative disturbances (Rice et al., 2010). Biogeographic provinces might also 766 help to detect potentially vulnerable marine ecosystems (VMEs) and to create representative 767 marine protected area networks (Rice et al., 2010). Therefore, comparing the taxonomic 768 composition of the Cabliers Coral Mound megafauna with the one observed on analogous 769 770 Mediterranean and Atlantic geomorphologic features might help towards a better understanding of the taxonomic linkages amongst the known CWC mound provinces, which 771

would improve the baseline needed for the designation of sensible marine protected areanetworks.

The type of megafaunal taxa observed on Cabliers showed several similarities with what has 774 been previously described on the thriving Atlantic CWC mounds (Mortensen and Fossa, 2006; 775 776 Henry and Roberts, 2007; Buhl-Mortensen et al., 2017). Some organisms such as gorgonians, 777 hexactinellid sponges, demosponges, squat lobsters, and sebastid fishes are within the shared fauna between Cabliers Coral Mounds and its Mediterranean and Atlantic analogues (Roberts 778 et al., 2008, 2009a; Vertino et al., 2010; Purser et al., 2013; Ross et al., 2017). However, as 779 780 observed in Buhl-Mortensen et al. (2017), the fauna associated to CWC mounds can present considerable taxonomic differences amongst provinces, even though such species belong to the 781 same functional groups. 782

Within the Mediterranean Basin, the coral mound clusters are in a general stage of decline. 783 Some of them have been reported to be mostly covered by aggregations of gorgonians, sponges 784 and echinoderms (Hebbeln, 2009; Hebbeln and Wienberg, 2016). Probably the coral reefs 785 786 observed in Santa Maria di Leuca (Central Mediterranean Sea) are the closest ones to Cabliers 787 in terms of reef-building coral abundance and megafaunal composition. Both of them present 788 demosponges, antipatharians and gorgonians as the main species accompanying M. oculata 789 and L. pertusa reefs (Mastrototaro et al., 2010; Vertino et al., 2010). Within these taxonomic groups, Pachastrella sp., A. hirsuta and L. glaberrima dominate the accompanying fauna in 790 791 both regions (Mastrototaro et al., 2010; Vertino et al., 2010). However, the hexactinellid sponge A. setubalense and the antipatharian P. rigida are only observed in abundance on Cabliers. 792

793 Norwegian CWC mounds exhibit gorgonians, demosponges and anemones, within the most 794 conspicuous reef associated fauna. The bivalve Acesta excavata is also a common species on 795 these mounds. Although both Norwegian coral mounds and Cabliers contain gorgonians, the former are populated by Paragorgia arborea and Primnoa resedueformis (Purser et al., 2013; 796 797 Buhl-Mortensen et al., 2017), while the latter is covered by dense aggregations of A. hirsuta. The same occurs with demosponges, which are an important component of Cabliers (i.e. 798 Pachastrella sp.), yet the dominant species are different from those observed on Norwegian 799 mounds (i.e. Geodia sp. and Mycale lingua) (Purser et al., 2013; De Clippele et al., 2018). 800 801 Furthermore, bivalves and anemones are not within the dominant associated fauna observed on 802 Cabliers.

The Mingulay Reef Complex, located on the Scottish continental shelf, presents a taxonomic composition similar to the Norwegian mounds, with no hexactinellid sponges and the demosponges *Geodia* sp. and *M. lingua* occurring among the *L. pertusa* colonies (Roberts et al., 2009a; De Clippele et al., 2018). However, dense gorgonian aggregations were not
observed on the Mingulay Reef Complex (Roberts et al., 2009a).

Irish and African Atlantic CWC mounds are generally populated by large assemblages of 808 hexactinellid sponges, whose silicic skeleton contributes to the structural formation of the 809 mounds (van Soest et al., 2007; Henry and Roberts, 2007; Buhl-Mortensen et al., 2017). 810 811 Although this taxonomic group is also present on Mediterranean coral mounds (i.e. Cabliers), the species do not coincide. Rosella nodastrella, Aphrocallistes bocagei and A. beatrix 812 dominate the associated fauna of Irish and African coral mounds (van Soest et al., 2007; Henry 813 814 and Roberts, 2007; Buhl-Mortensen et al., 2017), whereas A. setubalense is the dominant hexcatinellid sponge on Cabliers. Such as in Norwegian Mounds, anemones (i.e. Phelliactis 815 sp.), and bivalves (i.e. Acesta sp.) thrive on the Irish and the African mounds respectively 816 (Roberts et al., 2008; Buhl-Mortensen et al., 2017). 817

818 On the western Atlantic, in the Gulf of Mexico and off North Carolina and Florida's coast, 819 several coral mounds arise (Ross, 2006; Ross and Nizinski, 2007; Hebbeln et al., 2014; Mienis 820 et al., 2014; Ross et al., 2017). In accordance to the African mounds, the hexactinellid sponge 821 *A. Beatrix* is observed forming aggregations on these American mounds (Ross and Nizinski, 822 2007). Other suspension feeders such as gorgonians (*Keratoisis* spp.), antipatharians (*L. glaberrima* and *Bathypathes alternata*) and stylasterid corals are also amongst the main 824 associated species to the *L. pertusa* reefs of these mounds.

As already stated, Atlantic coral mounds mostly present *L. pertusa* as the main reef-building
species, sometimes accompanied by *M. oculata, Enallopsamia profunda* and *Solenosmillia variabilis* (Roberts et al., 2008; Buhl-Mortensen et al., 2017; Ross et al., 2017). On the other
hand, Cabliers shows a considerably higher proportion of *M. oculata*, accompanied by *L. pertusa* and *D. cornigera*.

This faunistic comparison among coral mound provinces suggests that although most 830 taxonomical groups of organisms observed on Cabliers are common to those witnessed on 831 Atlantic coral mounds (Henry and Roberts, 2007; Ross and Nizinski, 2007; Purser et al., 2013; 832 Buhl-Mortensen et al., 2017; Ross et al., 2017), there are considerable differences at the species 833 level. These variations in the megafaunal composition are probably determined by 834 biogeographic factors. Although in most regions the species associated to CWC mounds are 835 probably subjected to similar conditions in terms of current speed and food supply, other 836 environmental variables, such as water temperature and dissolved oxygen might influence their 837 distribution. Another factor that limits species distribution is larval dispersal, which depends 838 on water mass circulation, larval longevity and motility. Therefore, changes in environmental 839

variables due to the incidence of contrasting oceanographic conditions, together with the
presence of biogeographical barriers (e.g. Strait of Gibraltar) might prevent some of these
species from being found in different CWC mound provinces.

Even though CWCs were already known to host a large diversity of organisms, the taxonomic 843 differences observed between mound provinces suggest that the number of species associated 844 to these habitats is even higher than previously thought (Roberts et al., 2006). As a consequence 845 of the high biodiversity of these ecosystems and their high vulnerability to anthropogenic 846 disturbances (Althaus et al., 2009; Armstrong et al., 2014), many measures have been taken by 847 848 the United Nations and the Food and Agriculture Organisation (FAO) to protect CWC habitats (Davies et al., 2017). Several international legislations have defined CWC assemblages as 849 vulnerable marine ecosystems (VMEs) and have included them in the list of endangered 850 habitats (EU Habitats Directive, OSPAR, 2008). However, in order to efficiently implement 851 such conservation measures, more detailed information about the distribution, taxonomic 852 composition and ecological state of CWC mounds needs to be provided. This is especially true 853 for the Mediterranean Sea, where to the moment, the Cabliers Coral Mounds are the only giant 854 855 CWC mounds hosting living CWC reefs. Therefore, further exploring and research efforts are required in this field to unveil and study new coral mound provinces in order to better constrain 856 857 the environmental conditions that allow the formation and endurance of these geomorphologically complex bioconstructions. 858

859

860 6. CONCLUSIONS

861

ROV footage integrated with high-resolution AUV bathymetry unveiled thriving CWC reefs
with uncommonly high coral densities occurring on the top of some of the Cabliers Coral
Mounds, western Mediterranean Sea.

- Similarly to the Atlantic CWC mounds, coral density and size increase towards the top of the

866 Cabliers Coral Mounds, probably due to higher food supply and structural stability.

Statistical analyses showed the presence of four megabenthic assemblages, whose distribution
was mainly determined by substratum type and depth.

The presence of several *H. dactylopterus* individuals under 10 cm confirms that CWC
assemblages are used by commercially valuable species as nursery grounds.

- The changes in CWC abundance, taxonomic composition and diversity between north and

- south Cabliers could be a representation of the different succession stages that can occur in a
- 873 coral mound throughout flourishing and decline stages.

The taxonomic differences observed between Atlantic and Mediterranean coral mounds, in
terms of megabenthic assemblages, indicate that the amount of species associated to CWC reefs
is probably higher than previously thought.

The present study helped to gain insight into the structure of Mediterranean CWC reefs and
their associated species. However, a broader quantitative baseline would be required to better
understand the environmental constraints of these ecosystems in the Mediterranean Sea and to
contribute towards an improved management of CWC assemblages.

881

882 ACKNOWLEDGEMENTS

883

Guillem Corbera is funded by the Graduate School of the National Oceanography Centre 884 Southampton (GSNOCS), with the collaboration of the NGO OCEANA. The data for this study 885 was collected during the Spanish national project SHAKE (CGL2011-30005-C02-02, PI: 886 Eulàlia Gràcia). We acknowledge the European Ocean facilities Exchange Group (OPEG) who 887 facilitated the use of the AUV IdefX from IFREMER (France) and the EU Eurofleets-2 Project, 888 which provided the ROV Max Rover from HCMR (Greece) during the SHAKE Cruise. We 889 are indebted with the technical teams of UTM-CSIC, IFREMER and HCMR, for their support 890 891 provided during the SHAKE cruise. We gratefully acknowledge all the participants on the SHAKE cruise and the crew on board of the R/V Sarmiento de Gamboa for their professional 892 893 work during the expedition. Finally, we would like to thank the scientific illustrator Jordi Corbera for the design of the schematic representation of the assemblages found on Cabliers. 894 895

896 **REFERENCES**

- Aguilar, R., Marín, P., Gerovasileiou, V., Bakran-Petricioli, T., Ballesteros, E., Bazairi, H., Bianchi, C.N.,
 Bussotti, S., Canese, S., Chevaldonné, P., Evans, D., Fourt, M., Grinyó, J., Harmelin, J.-G., Jeudy de
 Grissac, A., Mačić, V., Orejas, C., Otero, M. d. M., Pergent, G., Petricioli, D., Ramos-Esplá, A.A., Rosso,
 A., Sanfilippo, R., Taviani, M., Tunesi, L., Würtz, M. (2017). Draft Guidelines for Inventoring and
 Monitoring of Dark Habitats. UNEP(DEPI)/MED WG. 431/Inf.12.
- 902 http://rua.ua.es/dspace/bitstream/10045/70462/1/Dark_Habitats_wg_431_inf_12_eng.pdf
- Althaus, F., Williams, A., Schlacher, T., Kloser, R., Green, M., Barker, B., Bax, N., Brodie, P., Schlacher Hoenlinger, M. (2009). Impacts of bottom trawling on deep-coral ecosystems of seamounts are long lasting. Marine Ecology Progress Series, 397, 279–294.
 https://doi.org/10.3354/meps08248
- Ambroso, S., Gori, A., Dominguez-Carrió, C., Gili, J.M., Berganzo, E., Teixidó, N., Greenacre, M. Rossi, S.
 (2013). Spatial distribution patterns of the soft corals *Alcyonium acaule* and *Alcyonium palmatum* in
 coastal bottoms (Cap de Creus, northwestern Mediterranean Sea). Marine Biology, 160(12), 3059–3070.
 https://doi.org/10.1007/s00227-013-2295-4
- 911 Angeletti, L., Taviani, M., Canese, S., Foglini, F., Mastrototaro, F., Argnani, A., Trincardi, F., Bakran-Petricioli,
 912 T., Ceregato, A., Chimienti, G., Macic, V. (2014). New deep-water cnidarian sites in the southern Adriatic
 913 Sea. Mediterranean Marine Science, 2, 263–273.

- 914 Anscombe, F. J. and Glynn, W. J. (1983). Distribution of the kurtosis statistic b 2 for normal samples.
 915 Biometrika, 70(1), 227–234.
- 916 <u>https://doi.org/10.2307/2335960</u>
- Armstrong, C. W., Foley, N. S., Kahui, V., and Grehan, A. (2014). Cold water coral reef management from an ecosystem service perspective. Marine Policy, 50, 126–134.

919 <u>https://doi.org/10.1016/j.marpol.2014.05.016</u>

- Arnaud-Haond, S., Van den Beld, I.M.J., Becheler, R., Orejas, C., Menot, L., Frank, N., Grehan, A., and
 Bourillet, J.F. (2017). Two "pillars" of cold-water coral reefs along Atlantic European margins: prevalent
 association of *Madrepora oculata* with *Lophelia pertusa*, from reef to colony scale. Deep Sea Research
 Part I: Topical Studies in Oceanography, 145, 110–119.
- 924 <u>https://doi.org/10.1016/j.dsr2.2015.07.013</u>
- Bargain, A., Marchese, F., Savini, A., Taviani, M., and Fabri, M. C. (2017). Santa Maria di Leuca Province
 (Mediterranean Sea): Identification of suitable mounds for cold-water coral settlement using
 geomorphometric proxies and Maxent methods. Frontiers in Marine Science, 4, 338.
 <u>https://doi.org/10.3389/fmars.2017.00338</u>
- Bo, M., Canese, S., and Bavestrello, G. (2014a). Discovering Mediterranean black coral forests: *Parantipathes larix* (Anthozoa: Hexacorallia) in the Tuscan Archipelago, Italy. Italian Journal of Zoology, 81(1), 112–
 125.
- 932 <u>https://doi.org/10.1080/11250003.2013.859750</u>
- Bo, M., Cerrano, C., Canese, S., Salvati, E., Angiolillo, M., Santangelo, G., and Bavestrello, G. (2014b). The
 coral assemblages of an off-shore deep Mediterranean rocky bank (NW Sicily, Italy). Marine Ecology,
 35(3), 332–342.
- 936 <u>https://doi.org/10.1111/maec.12089</u>
- Bo, M., Bavestrello, G., Angiolillo, M., Calcagnile, L., Canese, S., Cannas, R., Cau, A., D'Elia, M., D'Oriano,
 F., Follesa, M.C., and Quarta, G. (2015). Persistence of pristine deep-sea coral gardens in the
 Mediterranean Sea (SW Sardinia). PLoS One, 10(3), e0119393.
 https://doi.org/10.1371/journal.pone.0119393
- Bo M., Barucca M., Biscotti M.A., Brugler M.R., Canapa A., Canese S., Lo Iacono C., Opresko, D.M., and
 Bavestrello G. (2018). Phylogenetic relationships of Mediterranean black corals (Cnidaria: Anthozoa:
 Hexacorallia) and implications for classification within the order Antipatharia. Invertebrate Systematics,
 accepted.
- 945 <u>https://doi.org/10.1071/IS17043</u>
- Buhl-Mortensen, L., Vanreusel, A., Gooday, A.J., Levin, L.A., Priede, I.G., Buhl-Mortensen, P., Gheerardyn,
 H., King, N.J., and Raes, M. (2010). Biological structures as a source of habitat heterogeneity and
 biodiversity on the deep ocean margins. Marine Ecology, 31(1), 21–50.
 https://doi.org/10.1111/j.1439-0485.2010.00359.x
- Buhl-Mortensen, L., Serigstad, B., Buhl-Mortensen, P., Olsen, M., Ostrowski, M., Blazewicz-Paszkowycz, M.,
 and Appoh, E. (2017). First observations of the structure and megafaunal community of a large *Lophelia*reef on the Ghanaian shelf (the Gulf of Guinea). Deep Sea Research Part II: Topical Studies in
 Oceanography, 137, 148–156.
- 954 <u>https://doi.org/10.1016/j.dsr2.2016.06.007</u>
- Bullimore, R.D., Foster, N.L., and Howell, K.L. (2013). Coral-characterized benthic assemblages of the deep
 Northeast Atlantic: defining "Coral Gardens" to support future habitat mapping efforts. ICES Journal of
 Marine Science, 70(3), 511–522.
- 958 <u>https://doi.org/10.1093/icesjms/fss195</u>
- Cau, A., Follesa, M.C., Moccia, D., Alvito, A., Bo, M., Angiolillo, M., Canese, S., Paliaga, E.M., Orrù, P.E.,
 Sacco, F., and Cannas, R. (2015). Deepwater corals biodiversity along roche du large ecosystems with
 different habitat complexity along the south Sardinia continental margin (CW Mediterranean Sea). Marine
 Biology, 162(9), 1865–1878.
- 963 <u>https://doi.org/10.1007/s00227-015-2718-5</u>
- 964 Chambers, J.M., Hastie, T.J., et al. (1992). Statistical models in S. Wadsworth & Brooks/Cole Advanced Books
 965 and Software Pacific Grove, CA.
- 966 Coiras, E., Lo Iacono, C., Gràcia, E., Danobeitia, J., and Sanz, J. L. (2011). Automatic segmentation of multi967 beam data for predictive mapping of benthic habitats on the Chella Seamount (North-Eastern Alboran Sea,
 968 Western Mediterranean). IEEE Journal of Selected Topics in Applied Earth Observations and Remote

969 Sensing, 4(4), 809–813.

970 https://doi.org/10.1109/JSTARS.2011.2123874

- 971 Comas, M. and Pinheiro, L.M. (2010). The Melilla carbonate mounds: do deep-water coral mounds count on 972 seeping fluids in the Alboran Sea? Rapp. Comm. int. Mer Médit., 39, 16.
- 973 Corbera, G., Lo Iacono, C., Gracia, E., Grinyó, J., Pierdomenico, M., Huvenne, V.A., Aguilar, R., and Gili, J.-974 M. (2017). Cold-water coral assemblages on the Cabliers Mound (Alboran Sea, Western Mediterranean): 975 Diversity and structure. European Coral Reef Symposium, Oxford.
- 976 Costello, M.J., McCrea, M., Freiwald, A., Lundälv, T., Jonsson, L., Bett, B.J., van Weering, T.C., de Haas, H., 977 Roberts, J. M., and Allen, D. (2005). Role of cold-water Lophelia pertusa coral reefs as fish habitat in the 978 NE Atlantic. In Cold-water corals and ecosystems, Springer, pp. 771-805.
- 979 Cyr, F., Haren, H., Mienis, F., Duineveld, G., and Bourgault, D. (2016). On the influence of cold-water coral 980 mound size on flow hydrodynamics, and vice versa. Geophysical Research Letters, 43(2), 775–783. 981 https://doi.org/10.1002/2015GL067038
- 982 Davies, A.J., Wisshak, M., Orr, J.C. and Roberts, J.M. (2008). Predicting suitable habitat for the cold-water 983 coral Lophelia pertusa (Scleractinia). Deep Sea Research Part I: Oceanographic Research Papers, 55(8), 984 1048-1062.
- 985 https://doi.org/10.1016/j.dsr.2008.04.010
- 986 Davies, A.J., Duineveld, G.C., Lavaleye, M.S., Bergman, M.J., van Haren, H., and Roberts, J. M. (2009). 987 Downwelling and deep-water bottom currents as food supply mechanisms to the cold-water coral Lophelia pertusa (Scleractinia) at the Mingulay Reef Complex. Limnology and Oceanography, 54(2), 620-629. 988 989 https://doi.org/10.4319/lo.2009.54.2.0620
- 990 Davies, A.J. and Guinotte, J.M., 2011. Global habitat suitability for framework-forming cold-water corals. PloS 991 One, 6(4), e18483.
- 992 https://doi.org/10.1371/journal.pone.0018483
- 993 Davies, J., Guillaumont, B., Tempera, F., Vertino, A., Beuck, L., Ólafsdóttir, S., Smith, C., Fosså, J., Van den 994 Beld, I., Savini, A., and Rengstorf, A. (2017). A new classification scheme of european cold-water coral 995 habitats: implications for ecosystem-based management of the deep sea. Deep Sea Research Part II: 996 Topical Studies in Oceanography, 145, 102-109.

997 https://doi.org/10.1016/j.dsr2.2017.04.014

- 998 De Clippele, L. H., Huvenne, V. A. I., Orejas, C., Lundälv, T., Fox, A., Hennige, S. J., and Roberts, J. M. 999 (2018). The effect of local hydrodynamics on the spatial extent and morphology of cold-water coral 1000 habitats at Tisler Reef, Norway. Coral Reefs, 37(1), 253-266. 1001 https://doi.org/10.1007/s00338-017-1653-y
- 1002 De la Torriente, A., Serrano, A., Fernández-Salas, L., García, M., and Aguilar, R. (2018). Identifying epibenthic 1003 habitats on the Seco de los Olivos Seamount: Species assemblages and environmental characteristics. Deep 1004 Sea Research Part I: Oceanographic Research Papers, 135, 9-22. 1005 https://doi.org/10.1016/j.dsr.2018.03.015
- 1006 De Mol, L., Van Rooij, D., Pirlet, H., Greinert, J., Frank, N., Quemmerais, F., and Henriet, J.-P. (2011). Cold-1007 water coral habitats in the Penmarc'h and Guilvinec Canyons (Bay of Biscay): Deep-water versus shallow-1008 water settings. Marine Geology, 282(1), 40-52. 1009 https://doi.org/10.1016/j.margeo.2010.04.011
- 1010 Deval, M.C., Kebapçıoğlu, T., Güven, O. and Olguner, M.T. (2018). Population pattern and dynamics of the 1011 Bluemouth Helicolenus dactylopterus (Delaroche, 1809) in the eastern Mediterranean Sea. Journal of 1012 Applied Ichthyology, 34(3), 568–580.
- 1013 https://doi.org/10.1111/jai.13613
- 1014 Dodds, L., Roberts, J., Taylor, A., and Marubini, F. (2007). Metabolic tolerance of the cold-water coral Lophelia 1015 pertusa (Scleractinia) to temperature and dissolved oxygen change. Journal of Experimental Marine 1016 Biology and Ecology, 349(2), 205–214. 1017 https://doi.org/10.1016/j.jembe.2007.05.013
- 1018 Duggen, S., Hoernle, K., van den Bogaard, P., and Harris, C. (2004). Magmatic evolution of the Alboran region: 1019 the role of subduction in forming the western Mediterranean and causing the Messinian Salinity Crisis. 1020 Earth and Planetary Science Letters, 218(1), 91–108.
- 1021 https://doi.org/10.1016/S0012-821X(03)00632-0

- Duineveld, G.C., Lavaleye, M.S., and Berghuis, E.M. (2004). Particle flux and food supply to a seamount cold water coral community (Galicia Bank, NW Spain). Marine Ecology Progress Series, 277, 13–23.
 https://doi.org/10.3354/meps277013
- 1025 Duineveld, G.C., Jeffreys, R.M., Lavaleye, M.S., Davies, A.J., Bergman, M.J., Watmough, T., and Witbaard, R.
 1026 (2012). Spatial and tidal variation in food supply to shallow cold-water coral reefs of the Mingulay Reef
 1027 complex (Outer Hebrides, Scotland). Marine Ecology Progress Series, 444, 97–115.
 1028 https://doi.org/10.3354/meps09430
- Dullo, W.-C., Flogel, S., and Rüggeberg, A. (2008). Cold-water coral growth in relation to the hydrography of
 the Celtic and Nordic European continental margin. Marine Ecology Progress Series, 371, 165–176.
 https://doi.org/10.3354/meps07623
- Fabri, M.-C. and Pedel, L. (2012). Biocénoses des fonds durs du bathyal et de l'abyssal/SRM MO. Technical
 report, IFREMER.
- Fabri, M.-C., Pedel, L., Beuck, L., Galgani, F., Hebbeln, D., and Freiwald, A. (2014). Megafauna of vulnerable
 marine ecosystems in French Mediterranean submarine canyons: Spatial distribution and anthropogenic
 impacts. Deep Sea Research Part II: Topical Studies in Oceanography, 104, 184–207.
 https://doi.org/10.1016/j.dsr2.2013.06.016
- Fabri, M.-C., Bargain, A., Pairaud, I., Pedel, L., and Taupier-Letage, I. (2017). Cold-water coral ecosystems in Cassidaigne Canyon: An assessment of their environmental living conditions. Deep Sea Research Part II:
 Topical Studies in Oceanography, 137, 436–453.
 https://doi.org/10.1016/j.dsr2.2016.06.006
- Fanelli, E., Delbono, I., Ivaldi, R., Pratellesi, M., Cocito, S., and Peirano, A. (2017). Cold-water coral
 Madrepora oculata in the eastern Ligurian Sea (NW Mediterranean): Historical and recent findings.
 Aquatic Conservation: Marine and Freshwater Ecosystems, 27(5), 965–975.
 https://doi.org/10.1002/aqc.2751
- FAO. (2009). International guidelines for the management of deep-sea fisheries in the high seas. Technical
 report, FAO, Rome.
- Fink, H. G., Wienberg, C., De Pol-Holz, R., Wintersteller, P., and Hebbeln, D. (2013). Cold-water coral growth
 in the Alboran Sea related to high productivity during the Late Pleistocene and Holocene. Marine Geology,
 339, 71–82.
- 1051 <u>https://doi.org/10.1016/j.margeo.2013.04.009</u>
- Fosså, J., Mortensen, P., and Furevik, D. (2002). The deep-water coral *Lophelia pertusa* in Norwegian waters:
 distribution and fishery impacts. Hydrobiologia, 471(1-3), 1–12.
 https://doi.org/10.1023/A:1016504430684
- Freiwald, A., Fosså, J. H., Grehan, A., Koslow, T., and Roberts, J. M. (2004). Cold-water coral reefs. UNEPWCMC, Cambridge, UK.
- Freiwald, A., Beuck, L., Rüggeberg, A., Taviani, M., Hebbeln, D., and R/V Meteor Cruise M70-1 participants
 (2009). The white coral community in the central Mediterranean Sea revealed by ROV surveys.
 Oceanography, 22(1), 58–74.
- 1060 <u>https://doi.org/10.5670/oceanog.2009.06</u>
- 1061 García Lafuente, J., Cano, N., Vargas, M., Rubín, J.P., and Hernández-Guerra, A. (1998). Evolution of the
 alboran sea hydrographic structures during july 1993. Deep Sea Research Part I: Oceanographic Research
 Papers, 45(1), 39–65.
- 1064 <u>https://doi.org/10.1016/S0967-0637(97)00216-1</u>
- 1065 GFCM. (2009). Criteria for the identification of sensitive habitats of relevance for the management of priority
 1066 species (General Fisheries Commission for the Mediterranean). Malaga. p, 3.
- 1067 Gómez de la Peña, L., Ranero, C.R., and Gràcia, E. (2018). The crustal domains of the Alboran Basin (western
 1068 Mediterranean). Tectonics, 34, 1516–1543.
- Gori, A., Rossi, S., Berganzo, E., Pretus, J.L., Dale, M. R., and Gili, J.-M. (2011). Spatial distribution patterns
 of the gorgonians *Eunicella singularis*, *Paramuricea clavata*, and *Leptogorgia sarmentosa* (Cape of Creus,
 Northwestern Mediterranean Sea). Marine Biology, 158(1), 143–158.
 https://doi.org/10.1007/s00227-010-1548-8
- 1073 Gori, A., Orejas, C., Madurell, T., Bramanti, L., Martins, M., Quintanilla, E., Marti-Puig, P., Iacono, C.L., Puig,
 1074 P., Requena, S., and Greenacre, M. (2013). Bathymetrical distribution and size structure of cold-water
 1075 coral populations in the Cap de Creus and Lacaze-Duthiers canyons (northwestern Mediterranean).
 1076 Biogeosciences, 10(3), 2049–2060.
- 1077 <u>https://doi.org/10.5194/bg-10-2049-2013</u>

- 1078 Gori, A., Bavestrello, G., Grinyó, J., Dominguez-Carrió, C., Ambroso, S., and Bo, M. (2017). Animal Forests in
 1079 Deep Coastal Bottoms and Continental Shelf of the Mediterranean Sea. In: Marine Animal Forests,
 1080 Springer, pp. 1–27.
- Gràcia, E., Pallàs, R., Soto, J.I., Comas, M., Moreno, X., Masana, E., Santanach, P., Diez, S., García, M.,
 Dañobeitia, J.J., and HITS Team. (2006). Active Faulting offshore SE Spain (Alboran Sea): Implications
 for earthquake hazard assessment in the Southern Iberian Margin. Earth Planetary Science Letters, 241,
 734–749.
- 1085 <u>https://doi.org/10.1016/j.epsl.2005.11.009</u>
- Gràcia, E., Bartolomé, R., Lo Iacono, C., Moreno, X., Stich, D., Martínez-Diaz, J.J., Bozzano, G., MartinezLoriente, S., Perea, H., Masana, E., Dañobeitia, J.J., Tello, O., Sanz, J.L., Carreño, E., and EVENT-SHELF
 team. (2012). Acoustic and seismic imaging of the active Adra Fault (NE Alboran Sea): In search for the
 source of the 1910 Adra Earthquake. Natural Hazards and Earth System Sciences, 12, 3255–3267.
 https://doi.org/10.5194/nhess-12-3255-2012
- Greenacre, M. and Primicerio, R. (2013). Measures of distance between samples: noneuclidean. Multivariate
 analysis of ecological data, 5–1.
- 1093 Grevemeyer, I., Gràcia, E., Villaseñor, A., Leuchters, W., and Watts, A.B. (2015). Seismicity and active
 1094 tectonics in the Alboran Sea, Western Mediterranean: constraints from an offshore-onshore seismological
 1095 network and swath bathymetry data. Journal of Geophysic Research Solid Earth, 120, 8348–8365.
 1096 https://doi.org/10.1002/2015JB012073
- Grinyó, J., Gori, A., Ambroso, S., Purroy, A., Calatayud, C., Dominguez-Carrió, C., Coppari, M., Iacono, C.L.,
 López-González, P.J., and Gili, J.-M. (2016). Diversity, distribution and population size structure of deep
 Mediterranean gorgonian assemblages (Menorca Channel, Western Mediterranean Sea). Progress in
 Oceanography, 145, 42–56.
- 1101 <u>https://doi.org/10.1016/j.pocean.2016.05.001</u>
- Grinyó, J., Gori, A., Greenacre, M., Requena, S., Canepa, A., Iacono, C.L., Ambroso, S., Purroy, A., and Gili,
 J.-M. (2018). Megabenthic assemblages in the continental shelf edge and upper slope of the Menorca
 Channel, Western Mediterranean Sea. Progress in Oceanography, 162, 40–51.
 https://doi.org/10.1016/j.pocean.2018.02.002
- Hebbeln, D. (2009). Report and preliminary results of R/V POSEIDON Cruise 385 [POS385]" Cold-water
 corals of the Alboran Sea (western Mediterranean Sea)", Faro-Toulon, 29.5.-16.6. 2009. Technical Report
 273, Universität Bremen.
- Hebbeln, D., Wienberg, C., Wintersteller, P., Freiwald, A., Becker, M., Beuck, L., Dullo, W. C., Eberli, G.P.,
 Glogowski, S., Matos, L., and Forster, N. (2014). Environmental forcing of the Campeche cold-water coral
 province, southern Gulf of Mexico. Biogeosciences, 11, 1799–1815.
 https://doi.org/10.5194/bg-11-1799-2014
- Hebbeln, D. and Wienberg, C. (2016). The east Melilla cold-water coral province in the Alboran Sea. Rapp.
 Comm. int. Mer Médit., 41, 25.
- Henry, L.-A. and Roberts, J.M. (2007). Biodiversity and ecological composition of macrobenthos on cold-water
 coral mounds and adjacent off-mound habitat in the bathyal Porcupine Seabight, NE Atlantic. Deep Sea
 Research Part I: Oceanographic Research Papers, 54(4), 654–672.
- 1118 <u>https://doi.org/10.1016/j.dsr.2007.01.005</u>
- Hovland, M. and Risk, M. (2003). Do norwegian deep-water coral reefs rely on seeping fluids? Marine
 Geology, 198(1-2), 83–96.
- 1121 <u>https://doi.org/10.1016/S0025-3227(03)00096-3</u>
- Huvenne, V.A.I., Beyer, A., de Haas, H., Dekindt, K., Henriet, J.P., Kozachenko, M., Olu-Le Roy, K., Wheeler,
 A.J., and the TOBI/Pelagia 197 and CARACOLE cruise participants. (2005). The seabed appearance of
 different coral bank provinces in the Porcupine Seabight, NE Atlantic: results from sidescan sonar and
 ROV seabed mapping. In: Freiwald, A., Roberts, J.M. (Eds.). Cold-water corals and ecosystems, SpringerVerlag, Heidelberg, pp. 535-569.
- 1127 https://doi.org/10.1007/3-540-27673-4_27
- Huvenne, V.A., Tyler, P.A., Masson, D.G., Fisher, E.H., Hauton, C., Hühnerbach, V., Le Bas, T.P., and Wolff,
 G.A. (2011). A picture on the wall: innovative mapping reveals cold-water coral refuge in submarine
 canyon. PloS One, 6(12), e28755.
 https://doi.org/10.1371/journal.pone.0028755
- 1131 <u>https://doi.org/10.1371/journal.pone.0028755</u>
- Ingrassia, M., Macelloni, L., Bosman, A., Chiocci, F., Cerrano, C., and Martorelli, E. (2016). Black coral
 (Anthozoa, Antipatharia) forest near the western Pontine Islands (Tyrrhenian Sea). Marine Biodiversity,

1134	46(1), 285–290.
1135	<u>https://doi.org/10.1007/s12526-015-0315-y</u>
1136	Jones, C. G., Lawton, J. H., and Shachak, M. (1994). Organisms as ecosystem engineers. Oikos, 69, 373–386.
1137	https://doi.org/10.2307/3545850
1138	Kano, A., Ferdelman, T.G., Williams, T., Henriet, JP., Ishikawa, T., Kawagoe, N., Takashima, C., Kakizaki,
1139	Y., Abe, K., Sakai, S., and Browning, E. L. (2007). Age constraints on the origin and growth history of a
1140	deep-water coral mound in the northeast Atlantic drilled during Integrated Ocean Drilling Program
1141	Expedition 307. Geology, 35(11), 1051–1054.
1142	https://doi.org/10.1130/G23917A.1
1143	Khripounoff, A., Caprais, J.C., Decker, C., Le Bruchec, J., Noel, P. and Husson, B. (2017). Respiration of
1144	bivalves from three different deep-sea areas: Cold seeps, hydrothermal vents and organic carbon-rich
1145	sediments. Deep Sea Research Part II: Topical Studies in Oceanography, 142, 233–243.
1146	https://doi.org/10.1016/j.dsr2.2016.05.023
1147	Komsta, L. and Novomestky, F. (2012). Moments: Moments, cumulants, skewness, kurtosis and related tests
1148	[Computer Software]. R package version 0.13.
1149	Koslow, J. A., Gowlett-Holmes, K., Lowry, J. K., O'Hara, T., Poore, G. C. B., and Williams, A. (2001).
1150	Seamount benthic macrofauna off southern Tasmania: community structure and impacts of trawling.
1151	Marine Ecology Progress Series, 213, 111–125.
1151	https://doi.org/10.3354/meps213111
1153	Lastras, G., Canals, M., Ballesteros, E., Gili, JM., and Sanchez-Vidal, A. (2016). Cold-water corals and
1154	anthropogenic impacts in La Fonera submarine canyon head, Northwestern Mediterranean Sea. PloS One,
1155	11(5), e0155729.
1155	https://doi.org/10.1371/journal.pone.0155729
1157	Le Bas, T. (2016). RSOBIA-a new OBIA toolbar and toolbox in arcmap 10. x for segmentation and
1158	classification. GEOBIA 2016: Solutions and synergies.
1159	Lim, A., Wheeler, A.J. and Arnaubec, A. (2017). High-resolution facies zonation within a cold-water coral
1160	mound: The case of the Piddington Mound, Porcupine Seabight, NE Atlantic. Marine Geology, 390, 120–
1161	130.
1162	https://doi.org/10.1016/j.margeo.2017.06.009
1163	Lo Iacono, C., Gràcia, E., Diez, S., Bozzano, G., Moreno, X., Dañobeitia, J.J., and Alonso, B., (2008). Seafloor
1164	characterization and backscatter variability of the Almería Margin (Alboran Sea, SW Mediterranean) based
1165	on high-resolution acoustic data. Marine Geology, 250, 1–18.
1166	https://doi.org/10.1016/j.margeo.2007.11.004
1167	Lo Iacono, C., Gràcia, E., Bartolomé, R., Coiras, E., Dañobeitia, J.J., and Acosta, J. (2012). Habitats of the
1168	Chella Bank, Eastern Alboran Sea (Western Mediterranean). In Seafloor Geomorphology as Benthic
1169	Habitat, Elsevier, pp. 681–690.
1170	https://doi.org/10.1016/B978-0-12-385140-6.00049-9
1171	Lo Iacono, C., Gràcia, E., Ranero, C.R., Emelianov, M., Huvenne, V.A., Bartolomé, R., Booth-Rea, G., Prades,
1172	J., Ambroso, S., Domínguez, C., and Grinyó. (2014). The West Melilla cold water coral mounds, Eastern
1173	Alboran Sea: Morphological characterization and environmental context. Deep Sea Research Part II:
1174	Topical Studies in Oceanography, 99, 316–326.
1175	https://doi.org/10.1016/j.dsr2.2013.07.006
1176	Lo Iacono, C. (2016). Living reefs and CWC mounds in the Alboran Sea (Western Mediterranean): Holocene
1177	evolution and present day conditions. 6th International Symposium on Deep-Sea Corals, Boston. O.
1178	Lo Iacono, C., Robert, K., Gonzalez-Villanueva, R., Gori, A., Gili, J. M., and Orejas, C. (2018a). Predicting
1179	cold-water coral distribution in the Cap de Creus Canyon (NW Mediterranean): Implications for marine
1180	conservation planning. Progress in Oceanography, 169, 169–180.
1181	https://doi.org/10.1016/j.pocean.2018.02.012
1182	Lo Iacono, C., Savini, A., and Basso, D. (2018b). Cold-water carbonate bioconstructions. In Submarine
1183	Geomorphology, Springer, pp. 425–455.
1184	https://doi.org/10.1007/978-3-319-57852-1_22
1184	Lo Iacono, C., Savini, A., Huvenne, V. A., and Gràcia E. (2018c). Habitat mapping of Cold Water Corals in the
1186	Mediterranean Sea. In: Past, present and future: Mediterranean Cold Water Corals. Springer.
1187	internetiation bear in Fast, present and ratare. Houterfulean Cold Water Colais, Springer.
110/	Lomolino, M. V., Riddle, B. R., Brown, J. H., and Brown, J. H. (2006). Biogeography (No. OH84 L65 2006).
1187	Lomolino, M. V., Riddle, B. R., Brown, J. H., and Brown, J. H. (2006). Biogeography (No. QH84 L65 2006). Sunderland, MA: Sinauer Associates.

Maier, C., Hegeman, J., Weinbauer, M., and Gattuso, J.-P. (2009). Calcification of the cold-water coral Lophelia 1189 1190 pertusa, under ambient and reduced pH. Biogeosciences, 6(8), 1671-1680. 1191 https://doi.org/10.5194/bg-6-1671-2009 Marsh, L., Copley, J.T., Huvenne, V.A., Linse, K., Reid, W.D., Rogers, A.D., Sweeting, C. J., and Tyler, P.A. 1192 1193 (2012). Microdistribution of faunal assemblages at deep-sea hydrothermal vents in the Southern Ocean. 1194 PLoS One, 7(10), e48348. 1195 https://doi.org/10.1371/journal.pone.0048348 1196 Mastrototaro, F., D'Onghia, G., Corriero, G., Matarrese, A., Maiorano, P., Panetta, P., Gherardi, M., Longo, C., 1197 Rosso, A., Sciuto, F., and Sanfilippo, R. (2010). Biodiversity of the white coral bank off Cape Santa Maria 1198 di Leuca (Mediterranean Sea): An update. Deep Sea Research Part II: Topical Studies in Oceanography, 1199 57(5), 412–430. 1200 https://doi.org/10.1016/j.dsr2.2009.08.021 Matos, L., Wienberg, C., Titschack, J., Schmiedl, G., Frank, N., Abrantes, F., Cunha, M.R. and Hebbeln, D. 1201 1202 (2017). Coral mound development at the Campeche cold-water coral province, southern Gulf of Mexico: 1203 Implications of Antarctic Intermediate Water increased influence during interglacials. Marine Geology, 1204 392, 53-65. https://doi.org/10.1016/j.margeo.2017.08.012 1205 1206 Mazzini, A., Akhmetzhanov, A., Monteys, X., and Ivanov, M. (2012). The Porcupine Bank Canyon coral 1207 mounds: oceanographic and topographic steering of deep-water carbonate mound development and 1208 associated phosphatic deposition. Geo-Marine Letters, 32(3), 205-225. 1209 https://doi.org/10.1007/s00367-011-0257-8 Mienis, F., De Stigter, H. C., White, M., Duineveld, G., De Haas, H., and Van Weering, T. C. E. (2007). 1210 1211 Hydrodynamic controls on cold-water coral growth and carbonate-mound development at the SW and SE 1212 Rockall Trough Margin, NE Atlantic Ocean. Deep Sea Research Part I: Oceanographic Research Papers, 1213 54(9), 1655–1674. 1214 https://doi.org/10.1016/j.dsr.2007.05.013 1215 1216 Mienis, F., De Stigter, H., De Haas, H., Van der Land, C., and Van Weering, T. (2012). Hydrodynamic 1217 conditions in a cold-water coral mound area on the Renard Ridge, southern Gulf of Cadiz. Journal of 1218 Marine Systems, 96, 61-71. 1219 https://doi.org/10.1016/j.jmarsys.2012.02.002 1220 Mienis F., Duineveld G.C., Davies A.J., Lavaleye M.M.S., Ross S. W., Seim H., Bane J., Van Haren H, 1221 Bergman M.J.N., De Haas H., Brooke S., and Van Weering T. (2014). Cold-water coral growth under 1222 extreme environmental conditions, the Cape Lookout area, NW Atlantic. Biogeosciences, 11, 2543-2560. 1223 https://doi.org/10.5194/bg-11-2543-2014 1224 Millot, C. (1999). Circulation in the western Mediterranean Sea. Journal of Marine Systems, 20(1), 423-442. 1225 https://doi.org/10.1016/S0924-7963(98)00078-5 Millot, C. (2009). Another description of the Mediterranean Sea outflow. Progress in Oceanography, 82(2), 1226 1227 101–124. 1228 https://doi.org/10.1016/j.pocean.2009.04.016 1229 Moreno, X., Gràcia, E., Bartolomé, R., Martínez-Loriente, S., Perea, H., Goméz De La Peña, L., Lo Iacono, C., 1230 Piñero, E., Pallàs, R., Masana, E., and Dañobeitia, J.J. (2016). Seismostratigraphy and tectonic architecture 1231 of the Carboneras Fault offshore based on multiscale seismic imaging: Implications for the Neogene 1232 evolution of the NE Alboran Sea. Tectonophysics, 689, 115–132. 1233 Mortensen, P.B., Hovland, M., Brattegard, T., and Farestveit, R. (1995). Deep water bioherms of the 1234 scleractinian coral Lophelia pertusa (L.) at 64°N on the Norwegian shelf: structure and associated 1235 megafauna structure. Sarsia, 80(2), 145-158. 1236 https://doi.org/10.1080/00364827.1995.10413586 Mortensen, P.B., Hovland, T., Fosså, J.H. and Furevik, D.M., 2001. Distribution, abundance and size of 1237 1238 Lophelia pertusa coral reefs in mid-Norway in relation to seabed characteristics. Journal of the Marine 1239 Biological Association of the United Kingdom, 81(4), 581-597. 1240 https://doi.org/10.1017/S002531540100426X 1241 Mortensen, P.B., and Fosså, J.H. (2006). Species diversity and spatial distribution of invertebrates on deep-1242 water Lophelia reefs in Norway. In Suzuki, Y.E.A., editor, Proceedings of the 10th International Coral 1243 Reef Symposium, pp. 1849–1860.

- Naumann, M.S., Orejas, C., and Ferrier-Pagès, C. (2014). Species-specific physiological response by the coldwater corals *Lophelia pertusa* and *Madrepora oculata* to variations within their natural temperature range.
 Deep Sea Research Part II: Topical Studies in Oceanography, 99, 36–41.
 https://doi.org/10.1016/j.dsr2.2013.05.025
- Neves, B.M., Du Preez, C., and Edinger, E. (2014). Mapping coral and sponge habitats on a shelf-depth
 environment using multibeam sonar and ROV video observations: Learmonth Bank, northern British
 Columbia, Canada. Deep Sea Research Part II: Topical Studies in Oceanography, 99, 169–183.
 https://doi.org/10.1016/j.dsr2.2013.05.026
- Oceana (2015). Expedition 2014 Balearic Islands Cabrera National Park and Mallorca Channel Seamounts.
 Technical report.
- Oguz, T., Macias, D., Garcia-Lafuente, J., Pascual, A., and Tintore, J. (2014). Fueling plankton production by a meandering frontal jet: a case study for the Alboran Sea (Western Mediterranean). PLoS One, 9(11), e111482.
- 1257 <u>https://doi.org/10.1371/journal.pone.0111482</u>
- 1258 Oksanen, J., Blanchet, F.G., Kindt, R., Legendre, P., Minchin, P.R., O'hara, R.B., Simpson, G.L., Solymos, P.,
 1259 Stevens, M.H.H., Wagner, H. and Oksanen, M.J. (2013). Package 'vegan'. Community ecology package,
 1260 version, 2(9).
- 1261 Oliver, W. A. (1968). Some aspects of colony development in corals. Journal of Paleontology, 42(S2), 16–34.
- Opresko, D.M. (2009). Antipatharia (Cnidaria) of the Gulf of Mexico. Gulf of Mexico origin, waters, and biota,
 1, 359–363.
- Orejas, C., Gori, A., Lo Iacono, C., Puig, P., Gili, J.-M., Dale, M.R. (2009). Cold-water corals in the Cap de
 Creus canyon, northwestern Mediterranean: spatial distribution, density and anthropogenic impact. Marine
 Ecology Progress Series, 397, 37–51.
 https://doi.org/10.3354/meps08314
- 1268 OSPAR Commision. (2008). OSPAR List of Threatened and/or Declining Species and Habitats. Available
 1269 online at: https://www.ospar.org/work-areas/bdc/species-habitats/list-of-threatened-declining-species 1270 habitats. Accesed 21/05/2018.
- Perea, H., Gràcia, E., Martínez-Loriente, S., Bartolome, R., Gómez De La Peña, L., De Mol, B., Moreno, X., Lo
 Iacono, C., Diez, S., Tello, O., Ballesteros, M., and Dañobeitia, J.J. (2017). Kinematic analysis of
 secondary faults within a distributed shear-zone reveals fault linkages and increased seismic hazard.
 Marine Geology, 399, 23–33.

1275 <u>https://doi.org/10.1016/j.margeo.2018.02.002</u>

- Pierdomenico, M., Russo, T., Ambroso, S., Gori, A., Martorelli, E., D'Andrea, L., Gili, J.M. Chiocci, F. L.
 (2018). Effects of trawling activity on the bamboo-coral *Isidella elongata* and the sea pen *Funiculina quadrangularis* along the Gioia Canyon (Western Mediterranean, southern Tyrrhenian Sea). Progress in
 Oceanography.
- 1280 https://doi.org/10.1016/j.pocean.2018.02.019
- Purser, A., Orejas, C., Gori, A., Tong, R., Unnithan, V., and Thomsen, L. (2013). Local variation in the
 distribution of benthic megafauna species associated with cold-water coral reefs on the Norwegian margin.
 Continental Shelf Research, 54, 37–51.
- 1284 <u>https://doi.org/10.1016/j.csr.2012.12.013</u>
- 1285 R Core Team (2017). R: A language and environment for statistical computing. R Foundation for Statistical
 1286 Computing, Vienna, Austria.
- Remia, A. and Taviani, M. (2005). Shallow-buried Pleistocene Madrepora- dominated coral mounds on a muddy continental slope, Tuscan Archipelago, NE Tyrrhenian Sea. Facies, 50(3-4), 419–425.
 https://doi.org/10.1007/s10347-004-0029-2
- Rice, J., Gjerde, K. M., Ardron, J., Arico, S., Cresswell, I., Escobar, E., ... and Vierros, M. (2011). Policy
 relevance of biogeographic classification for conservation and management of marine biodiversity beyond
 national jurisdiction, and the GOODS biogeographic classification. Ocean & Coastal Management, 54(2),
 110–122.
- 1294 <u>https://doi.org/10.1016/j.ocecoaman.2010.10.010</u>
- Roberts, J.M., Wheeler, A.J., and Freiwald, A. (2006). Reefs of the deep: the biology and geology of cold-water
 coral ecosystems. Science, 312(5773), 543–547.
 https://doi.org/10.1126/acience.1110861
- 1297 <u>https://doi.org/10.1126/science.1119861</u>

- Roberts, J. M., Henry, L. A., Long, D., and Hartley, J. P. (2008). Cold-water coral reef frameworks, megafaunal communities and evidence for coral carbonate mounds on the Hatton Bank, north east Atlantic. Facies, 54(3), 297–316.
- 1301 <u>https://doi.org/10.1007/s10347-008-0140-x</u>
- Roberts, J. M., Davies, A. J., Henry, L. A., Dodds, L. A., Duineveld, G. C. A., Lavaleye, M. S. S., ... and
 Huvenne, V. A. I. (2009a). Mingulay reef complex: an interdisciplinary study of cold-water coral habitat,
 hydrography and biodiversity. Marine Ecology Progress Series, 397, 139–151.
 https://doi.org/10.3354/meps08112
- Roberts, J.M., Wheeler, A., Freiwald, A. and Cairns, S. (2009b). Cold-water corals: the biology and geology of
 deep-sea coral habitats. Cambridge University Press.
 https://doi.org/10.1017/CBO9780511581588
- Rogers, A.D. (1999). The biology of *Lophelia pertusa* (Linnaeus 1758) and other deep-water reef-forming
 corals and impacts from human activities. International Review of Hydrobiology, 84(4), 315–406.
 https://doi.org/10.1002/iroh.199900032
- Rona, P., Guida, V., Scranton, M., Gong, D., Macelloni, L., Pierdomenico, M., Diercks, A.-R., Asper, V., and
 Haag, S. (2015). Hudson submarine canyon head offshore New York and New Jersey: A physical and
 geochemical investigation. Deep Sea Research Part II: Topical Studies in Oceanography, 121, 213–232.
 https://doi.org/10.1016/j.dsr2.2015.07.019
- Ross, S. W. (2006). Review of distribution, habitats, and associated fauna of deep water coral reefs on the
 southeastern United States continental slope (North Carolina to Cape Canaveral, FL). Report to the South
 Atlantic Fishery Management Council, Charleston, SC.
- Ross, S. W., and Nizinski, M. S. (2007). State of deep coral ecosystems in the US southeast region: Cape
 Hatteras to southeastern Florida. The State of Deep Coral Ecosystems of the United States, 233–270.
- Ross, S. W., Rhode, M., and Brooke, S. (2017). Reprint of-Deep-sea coral and hardbottom habitats on the west
 Florida slope, eastern Gulf of Mexico. Deep Sea Research Part I: Oceanographic Research Papers, 127,
 114–128.
- 1324 <u>https://doi.org/10.1016/j.dsr.2017.08.008</u>
- Santín, A., Grinyó, J., Ambroso, S., Uriz, M.J., Gori, A., Dominguez-Carrió, C., and Gili, J.-M. (2017). Sponge assemblages on the deep Mediterranean continental shelf and slope (Menorca Channel, Western
 Mediterranean Sea). Deep Sea Research Part I: Oceanographic Research Papers, 131, 75–86.
 https://doi.org/10.1016/j.dsr.2017.11.003
- Santín, A., Grinyó, J., Ambroso, S., Uriz, M. J., Dominguez-Carrió, C., and Gili, J. M. (2019). Distribution
 patterns and demographic trends of demosponges at the Menorca Channel (Northwestern Mediterranean
 Sea). Progress in Oceanography, 173, 9–25.
- 1332 https://doi.org/10.1016/j.pocean.2019.02.002
- Sappington, J.M., Longshore, K.M. and Thompson, D.B. 2007. Quantifying landscape ruggedness for animal habitat analysis: a case study using bighorn sheep in the Mojave Desert. Journal of Wildlife Management, 71(5), 1419–1426.
- 1336 <u>https://doi.org/10.2193/2005-723</u>
- Sartoretto, S., and Zibrowius, H. (2018). Note on new records of living Scleractinia and Gorgonaria between
 1700 and 2200 m depth in the western Mediterranean Sea. Marine Biodiversity, 48(1), 689–694.
 https://doi.org/10.1007/s12526-017-0829-6
- Savini, A. and Corselli, C. (2010). High-resolution bathymetry and acoustic geophysical data from Santa Maria
 di Leuca Cold Water Coral province (Northern Ionian Sea—Apulian continental slope). Deep Sea
 Research Part II: Topical Studies in Oceanography, 57(5-6), 326–344.
 https://doi.org/10.1016/j.dsr2.2009.08.014
- Savini, A., Marchese, F., Verdicchio, G., and Vertino, A. (2016). Submarine slide to- pography and the
 distribution of vulnerable marine ecosystems: a case study in the Ionian Sea (Eastern Mediterranean). In
 Submarine Mass Movements and their Consequences, Springer, pp. 163–170.
 https://doi.org/10.1007/978-3-319-20979-1_16
- Spakman, W, Chertova, M.V., van den Berg, A., and van Hinsbergen, D.J.J. (2018). Puzzling features of
 western Mediterranean tectonics explained by slab dragging. Nature Geoscience, 11, 211–216.
 https://doi.org/10.1038/s41561-018-0066-z
- Taviani, M., Remia, A., Corselli, C., Freiwald, A., Malinverno, E., Mastrototaro, F., Savini, A., and Tursi, A.
 (2005). First geo-marine survey of living cold-water *Lophelia* reefs in the Ionian Sea (Mediterranean)

basin). Facies, 50(3-4), 409–417.

1354 <u>https://doi.org/10.1007/s10347-004-0039-0</u>

- Taviani, M., Angeletti, L., Canese, S., Cannas, R., Cardone, F., Cau, A., Cau, A., Follesa, M. C., Marchese, F.,
 Montagna, P., and Tessarolo, C. (2017). The "Sardinian cold-water coral province" in the context of the
 Mediterranean coral ecosystems. Deep Sea Research Part II: Topical Studies in Oceanography, 145, 61–
 78.
- 1359 <u>https://doi.org/10.1016/j.dsr2.2015.12.008</u>
- Tong, R., Purser, A., Unnithan, V., and Guinan, J. (2012). Multivariate statistical analysis of distribution of
 deep-water gorgonian corals in relation to seabed topography on the Norwegian margin. PLoS One, 7(8),
 e43534.

1363 https://doi.org/10.1371/journal.pone.0043534

- Thresher, R., Althaus, F., Adkins, J., Gowlett-Holmes, K., Alderslade, P., Dowdney, J., Cho, W., Gagnon, A.,
 Staples, D., McEnnulty, F., and Williams, A. (2014). Strong depth-related zonation of megabenthos on a
- rocky continental margin (~ 700–4000 m) off southern Tasmania, Australia. PLoS One, 9(1), e85872.
 https://doi.org/10.1371/journal.pone.0085872
- 1368 Van Rooij, D., Huvenne, V.A., Blamart, D., Henriet, J.P., Wheeler, A., and De Haas, H. (2009). The Enya
 1369 mounds: a lost mound-drift competition. International Journal of Earth Sciences, 98(4), 849–863.
 1370 https://doi.org/10.1007/s00531-007-0293-9
- van Soest, R. W., van Duyl, F. C., Maier, C., Lavaleye, M. S., Beglinger, E. J., Tabachnick, K. R., ... and Muricy, G. (2007). Mass occurrence of *Rossella nodastrella* Topsent on bathyal coral reefs of Rockall
 Bank, W of Ireland (Lyssacinosida, Hexactinellida). Porifera Research: Biodiversity, Innovation and
 Sustainability. Museu Nacional, Rio de Janeiro, pp. 645–652.
- 1375 Vertino, A., Savini, A., Rosso, A., Di Geronimo, I., Mastrototaro, F., Sanfilippo, R., Gay, G., and Etiope, G.
 1376 (2010). Benthic habitat characterization and distribution from two representative sites of the deep-water
 1377 SML Coral Province (Mediterranean). Deep Sea Research Part II: Topical Studies in Oceanography, 57(51378 6), 380–396.

1379 <u>https://doi.org/10.1016/j.dsr2.2009.08.023</u>

- Walbridge, S., Slocum, N., Pobuda, M. and Wright, D.J. (2018). Unified geomorphological analysis workflows
 with benthic terrain modeler. Geosciences, 8(3), 94.
 https://doi.org/10.3390/geosciences8030094
- Wienberg, C., and Titschack, J. (2017). Framework-forming scleractinian cold-water corals through space and time: a late Quaternary North Atlantic perspective. In: Rossi S., Bramanti L., Gori A., Orejas C. (eds)
 Marine Animal Forests. Springer, Cham, pp. 699–732.
 https://doi.org/10.1007/978-3-319-21012-4 16
- 1387 Whittaker, R.J., Araújo, M.B., Jepson, P., Ladle, R.J., Watson, J.E. and Willis, K.J. (2005). Conservation
- biogeography: assessment and prospect. Diversity and distributions, 11(1), 3–23.
- 1389 <u>https://doi.org/10.1111/j.1366-9516.2005.00143.x</u>
- Würtz, M. and M. Rovere (eds) (2015). Atlas of the Mediterranean Seamounts and Seamount-like Structures.
 Gland, Switzerland and Málaga, Spain: IUCN.
 https://doi.org/10.2305/IUCN.CH.2015.07.en
- Wynn, R.B., Huvenne, V.A., Le Bas, T.P., Murton, B.J., Connelly, D.P., Bett, B.J., Ruhl, H.A., Morris, K.J.,
 Peakall, J., Parsons, D.R. and Sumner, E.J. (2014). Autonomous Underwater Vehicles (AUVs): Their past,
 present and future contributions to the advancement of marine geoscience. Marine Geology, 352, 451–468.
 https://doi.org/10.1016/j.margeo.2014.03.012
- Zajac, R.N., Lewis, R.S., Poppe, L.J., Twichell, D.C., Vozarik, J., and DiGiacomo-Cohen, M.L. (2000).
 Relationships among sea-floor structure and benthic communities in Long Island Sound at regional and benthoscape scales. Journal of Coastal Research, 16, 627–640
- 1400
- 1401
- 1402
- 1403
- 1404

1405 Supplementary Material

1406






Figure S1. Substrate types observed on the Cabliers Coral Mound. Fine sands with coral rubble (A), coral rubble (B), coral framework with fine sands (C) and coral framework (D).

1410

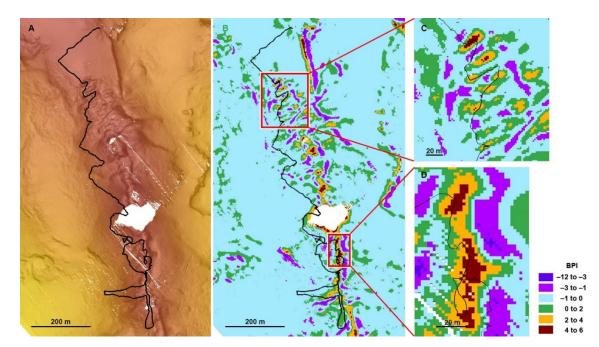




Figure S2. Map showing the Dive 1 ROV path (black line) on the AUV bathymetry (A) and the fine scale bathymetric position index (BPI; inner radius: 5 m, outer radius: 10 m) (B) used to identify the mini-mound like features located on the crest of the mound. Zooms from the red dashed boxes (C, D) show the areas where the ROV travelled over the crest of the mound. Dark and light purple represent negative elevation features (i.e. valleys, troughs); light blue and green indicate flat and gentle slopes; orange and brown denote positive elevation features (i.e. mini-mounds). Here the spearman rank correlation was used to assess the correlation between coral density and mini-mound occurrence.

		Northern Cabliers		Southern Cabliers		
		Dive 1	Dive 2	Dive 3	Total	
Cnidaria	Phanopathes rigida	816	716	0	1532	
	Acanthogorgia hirsuta	345	228	918	1491	
	Madrepora oculata	967	178	15	1160	
	Leiopathes glaberrima	368	21	0	389	
	Parantipathes larix	97	31	234	362	
	Lophelia pertusa	84	27	2	113	
	Dendrophyllia cornigera	59	25	2	86	
	Antipathes dichotoma	30	29	0	59	
	Cerianthus sp.	0	0	13	13	
	Chyronephtia mediterranea	5	2	2	9	
	Kophobelemnom sp.	1	1	6	8	
	Callogorgia verticillata	1	0	0	1	
Porifera	Pacastrella sp.	413	244	10	667	
	Asconema setubalense	219	171	0	390	
	<i>Geodia</i> sp.	0	30	8	38	
	Axinella infundibulum	1	12	1	14	
	Hamacantha falcula	0	13	0	13	
	White encrusting sponge	0	8	0	8	
	Yellow encrusting sponge	0	2	0	2	
Echinodermata	Cidaris cidaris	186	116	68	370	
	Echinus melo	7	5	0	12	
	Asteroidea 1	1	1	9	11	
	Echinus acutus	5	1	0	6	
	Holothuroidea 1	3	2	1	6	
	Asteroidea 2	0	0	4	4	
	Holothuroidea 2	0	0	2	2	
Arthropoda	Galatheoidea	25	27	348	400	
	Bathynectes sp.	0	4	22	26	
	Decapoda	5	0	9	14	
Mollusca	Ostreida	0	12	0	12	
Chordata	Helicolenus dactylopterus	93	46	42	181	
	Hoplostetus mediterraneus	27	110	38	175	
	Nezumia aequalis	24	15	21	60	
	Pagellus bogaraveo	21	1	20	42	
	Capros aper	7	0	0	7	
	Anthias anthias	5	0	0	5	
	Scorpaena scrofa	3	2	0	5	
	Pleuronectidae	2	0	0	2	
	Physcis blennoides	2	0	0	2	
	Conger conger	0	0	1	1	
	Scyliorhinus canicula	0	1	1	2	
	Unidentified fish	1	21	15	37	

Table S1. Abundance of the species identified in each ROV Dive and total abundance for the whole study area.

1	4	2	0

Table S2. Results of the CCA analysis implemented at different sampling unit sizes.

SU size	SU N°	Total inertia	Constrained inertia	Unconstrained inertia	% Inertia explained by env. fact.	N° of assemblages
2	2159	8.6164	0.9363	7.6801	10.87	5
4	739	6.3787	0.8853	5.4934	13.88	5
10	349	4.0646	0.7633	3.3013	18.78	4
20	215	2.9713	0.6927	2.2786	23.31	3