# Pleistocene till provenance in east Yorkshire: reconstructing ice flow of the British North Sea Lobe

Marie E. Busfield<sup>1</sup>\*, Jonathan R. Lee<sup>2</sup>, James B. Riding<sup>2</sup>, Jan Zalasiewicz<sup>1</sup>, Sarah V. Lee<sup>1</sup> <sup>1</sup>Department of Geology, University of Leicester, University Road, Leicester, LE1 7RH, UK <sup>2</sup>British Geological Survey, Keyworth, Nottingham, NG12 5GG, UK

\*Corresponding author. Current Address: Department of Earth Sciences, Royal Holloway, University of London, Egham, Surrey, TW20 0EX, UK. E-mail: Marie.Busfield.2011@live.rhul.ac.uk

### Abstract

The ice flow path and dynamic behaviour of the British-Irish Ice Sheet has been subject to renewed interest and controversy in recent years. Early studies in eastern England argued for interaction with Fennoscandian ice onshore in Britain, instigating re-examination of the sedimentology and provenance of many Pleistocene till successions. These studies instead supported an exclusively British provenance, and are used to predict southward advance of a broadly coast parallel North Sea Lobe.-Quantitative lithological and palynological analysis of the Pleistocene till succession in Holderness, East Yorkshire, however, remains to be carried out. We examined the lithologically diverse Skipsea Till in order to reconstruct ice flow pathways to the Holderness coast during the Pleistocene, thereby constraining which areas of substrate were subglacially eroded and entrained prior to deposition. The till yields a diverse range of soft, low-durability and uniquely British allochthonous material, including Permian Magnesian Limestone, Carboniferous limestone and coal, and Carboniferous pollen and spore assemblages that would be unlikely to survive polyphase reworking. Ice extended southwards through southern Scotland, incorporating material in north ease England, northern Yorkshire and the western margin of the North Sea Basin (NSB), supporting a recurrent ice flow

pathway for the eastern margin of the British-Irish Ice Sheet during the Middle to Late Pleistocene.

# 1. Introduction

Pleistocene glacial sediments and landforms along the eastern English coast are integral to deciphering the dynamics and extent of the North Sea Lobe during expansion and retreat of the last British-Irish Ice Sheet (BIIS). Onshore advance of the North Sea Lobe has been demonstrated to occur during several different Middle and Late Pleistocene glaciations in County Durham, north Yorkshire and north Norfolk based upon detailed provenance analysis (Lee et al., 2002; Davies et al., 2009, 2011a, b; Roberts et al., 2013). Although subject to recent geochemical, sedimentological and palaeontological assessment (Boston et al., 2010; Evans & Thomson, 2010; Bateman et al., 2011), the Marine Isotope Stage (MIS) 2 stratotype on the Holderness coast, east Yorkshire, is yet to yield systematic erratic clast and palynomorph provenance data. Holderness is of particular importance given its chronostratigraphic significance, with Late Pleistocene glacial deposits overlying in situ organic-rich silts (the 'Dimlington Silts') which yield radiocarbon dates of 22.4-21.3 cal. <sup>14</sup>C ka BP (18.5±0.25 ka BP) and 23.3-21.2 cal. <sup>14</sup>C ka BP (18.5±0.4ka BP) (Catt & Penny, 1966; Penny et al., 1969), constraining the earliest possible age for ice advance into this region during the Late Devensian.

A lithostratigraphy for the Holderness coast has long been established (Catt & Penny, 1966; Madgett & Catt, 1978; Bowen, 1999; Catt, 2007). However, recent studies focussing on the 3D geometry and geochemical composition of the major till units have raised significant questions regarding their regional correlation (Boston et al., 2010; Evans & Thomson, 2010). Reliable chronostratigraphic and lithological provenance constraints are therefore critical to assess the significance of these units in the wider context of BIIS behaviour. In this study, we examine the composition and provenance of the Skipsea Till which is commonly associated with the first Late Devensian advance of North Sea ice into the region. This is to help reconstruct: (1) the flow path of the North Sea ice lobe; (2) identify areas of substrate that were being subglacially eroded and entrained.

### 2. Pleistocene deposits of the Holderness coast

The Pleistocene lithostratigraphy in Holderness has traditionally been subdivided into three till members based principally upon lithological properties including colour, particle size distribution, clast (qualitative) and heavy mineral composition, and matrix calcium carbonate percentage (Catt & Penny, 1966; Madgett & Catt, 1978; Bowen, 1999; Catt, 2007). These are termed the Basement Till, Skipsea Till and Withernsea Till members, and are separated by, and in places inter-bedded with, stratified silts and sands (Catt, 2007). The lowermost Basement Till rests on the underlying Cretaceous Chalk bedrock (Catt & Digby, 1988; Catt, 2007), and depending on its stratigraphic relationship to the Ipswichian Sewerby Raised Beach is either pre-Ipswichian (Catt & Penny, 1966; Penny & Catt, 1967; Bateman & Catt, 1996; Catt, 2001, 2007) or Devensian in age (Eyles et al., 1994; Boston et al., 2010; Evans & Thomson, 2010). At Dimlington, the stratotype for these glacial deposits, the Basement Till is overlain by the Dimlington Silts (~18.5-18.2 ka) (Penny et al., 1969), and in turn by the Skipsea and Withernsea Tills (Rose, 1985; Evans & Thomson, 2010). Recent Optically Stimulated Luminescence (OSL) age determinations of sediments between the Skipsea and Withernsea Tills constrain the timing of initial advance (Skipsea Till) to ~21.7-16.2 ka, with a second oscillation of the North Sea Lobe, and deposition of the Withernsea Till, occurring between 16.2 ka and terminal retreat at ~15.5 ka (Bateman et al., 2011).

Between Withernsea and Bridlington the layer-cake lithostratigraphic arrangement of the major till units identified by Catt & Penny (1966) further to the south at Dimlington is less discernible. Evans & Thomson (2010) have argued that the till sequence here is glacitectonically-deformed and thrust-thickened with deformation produced by a south to south-eastwards advance of the North Sea ice lobe. Equally it is evident that the intra-till variability is typically greater than the inter-till variability (Boston et al., 2010) and this is especially applicable to the Skipsea Till (Catt, 2007). Recent unpublished studies recognise potentially five distinct facies of Skipsea Till between Withernsea and Barmston based upon matrix colour, matrix texture and clast content (British Geological Survey, unpublished data). These include: (a) Chalk-rich facies as previously defined at Dimlington by Catt & Penny

3

(1966); (b) local Quaternary-rich facies; (c) Mercia Mudstone rich facies; (d) Kimmeridge Clay rich facies; and (e) Lias rich facies.

Various studies have debated the provenance of the Skipsea Till, with some authors advocating west-east ice dispersal from the Lake District (Bisat, 1939; Foster, 1987), whilst others favour erratic transport from northern Britain (Catt & Penny, 1966; Madgett & Catt, 1978; Catt, 2007). Whilst recent re-examination of deposits considered correlative in north Yorkshire (Roberts et al., 2013), County Durham (Davies et al., 2009) and the North Sea Basin (Davies et al., 2011) yield a predominantly northern British signature, quantitative analysis of the clast lithology and palynomorph content of the Skipsea Till (and other distinctive till units) in Holderness remains to be carried out. Previous quantitative studies of the Skipsea Till have focussed upon the application of heavy mineralogy (Madgett and Catt, 1978) and geochemistry (Boston et al., 2010) to differentiate between different till units within the region rather than reconstruct till provenance. This study represents the initial findings of a major study examining the lithological and provenance variations within the Skipsea Till. The focus of this paper is to examine the clast and micro-fossil provenance from the chalk-rich facies (A) of the Skipsea Till. This will facilitate comparison with other erratic transport paths identified for the eastern British-Irish Ice Sheet, and thus contribute to our understanding of the ice dispersal patterns which fed southwards advance of the North Sea Lobe.

### 3. Methods

Multiple bulk samples of Skipsea Till (Facies E) were collected for the extraction of erratic clast and palynomorph assemblages from the base of coastal cliff sections at Easington (National Grid Reference TA 406 190), southern Holderness (Fig. 1). The sample site is situated 3 km to the south-southeast of the stratotype sections at Dimlington with the chalkrich facies of the Skipsea Till being readily correlatable between the two based upon bulk lithology and stratigraphic position. The sampled unit is a dark grey-brown (Munsell Colour: 5Y 3/1) matrix-supported diamicton, with sub-angular to sub-rounded clast morphologies alongside sparse glacially striated forms (Fig. 2). Samples were obtained from a single

section, with sampling restricted to freshly cleaned faces to minimise the effects of weathering and surficial re-working, and thus ensure analysis of *in situ* material.

Erratic clasts were extracted by disaggregating bulk samples of the till in sodium hexametaphosphate  $[(NaPO_3)_6]$  and wet-sieving through 16 mm, 8 mm, 4 mm and 2 mm sieves. The 8-16 mm and >16 mm size fractions were categorised in terms of lithology and stratigraphic age, and hence regions of likely provenance through correlation with reported outcrop occurrences. The allochthonous palynomorph content was extracted from two 50 g sub-samples of the bulk material through non-acid palynological preparation techniques (Riding & Kyffin-Hughes, 2004, 2006). Three slide fractions were prepared from each residue through swirling and heavy liquid separation (Riding & Kyffin-Hughes, 2004), representing a light, heavy and centrifuged sub-sample. The palynomorphs were grouped according to stratigraphic ranges, thus indicating their likely provenance.

### 4. Results

## 4.1 Clast Lithological Analysis

The total 8-16 mm and >16 mm erratic population of the Skipsea Till (Facies E) comprises a diverse suite of locally-derived sedimentary lithologies (76.85%), alongside subsidiary fartravelled sedimentary (4.18%) and crystalline components (13.53%) (Table 1, Fig. 3). The remaining clasts (5.86%) represent erratic lithologies of indeterminate provenance, including quartzo-feldspathic sandstone, fine-grained olive green mudstone and intermediate igneous lithologies, whose characteristics were not sufficiently diagnostic to discern a stratigraphic association.

Clast lithologies derived from Pleistocene successions include re-worked white-brown (weathered) flint, Greensand chert and sandstone, and impure quartzite pebbles, constituting 10.32% of the sample population (Fig. 3). Cretaceous sedimentary lithologies are most abundant (30.68%), consisting of chalk and black-grey (un-weathered) flint (Table 1). The Jurassic assemblage (9.76%) consists of calcareous sandstone, silty micaceous limestone and micaceous mudstone, alongside clasts of black bituminous mudstone (Jet Rock), ironstone,

oolitic and/or shelly limestone and allochthonous shell fragments. The Permo-Triassic fraction (12.83%) is dominated by Magnesian Limestone, crystalline dolostone and dolomitic sandstone, with subordinate quantities of brick red Sherwood Sandstone, evaporite-bearing sandstone and limestone, gypsum, and wind-faceted sandstone (*dreikanter*). Carboniferous erratic lithologies (13.39%) include organic-rich sandstone, dark grey-brown and pink-red (haematite stained) crystalline limestone, and single occurrences of coal and fossil material. The remaining sedimentary constituent comprises minor, yet persistent populations of Devonian 'Old Red Sandstone' (1.95%) and Lower Palaeozoic greywacke and dark green chert (2.23%).

Within the crystalline component (see Table 1, Fig. 3), Devonian lithologies dominate (8.65%), and include rhyolitic and andesitic porphyries, felsic intrusive material, and subsidiary quantities of felsite, non-porhyritic andesite, volcaniclastic sediment and quartzose metamorphic lithologies. The Carboniferous fraction (4.18%) is dominated by mafic igneous lithologies, alongside trace quantities of intermediate trachytic lava. Permian crystalline lithologies (0.28%) are restricted to single occurrences of rhomb porphyry, and an unknown microgranite.

# 4.2 Palynological Analysis

Facies E of the Skipsea Till contains a diverse association of allochthonous Carboniferous, Jurassic, Cretaceous and Quaternary palynomorphs, in addition to abundant non-age diagnostic forms (Table 2; Riding, 2012). Carboniferous spores predominate (51.84%), including large populations of *Densosporites* spp. and *Lycospora pusilla*, alongside more minor occurrences of *Cirratriradites saturni*, *Radiizonates* spp., *Reticulatisporites* spp., *Endosporites globiformis*, *Simzonotriletes intortus* and *Tripartites vetustus* (Fig. 4). With the exception of the latter, indicative of late Mississippian (Viséan to Early Bashkirian) input (Riding, 2012), the assemblage is characteristic of the Pennsylvanian (Late Bashkirian to Kasimovian). Jurassic palynomorphs constitute 12.78% of the sample population (Table 2), including pollen and spores, and rare dinoflagellate cysts. Dinoflagellate cyst taxa recognised include the Late Sinemurian *Liasidium variabile*, the characteristically Early Toarcian

*Nannoceratopsis deflandrei* subsp. *senex* and the Callovian to Middle Oxfordian *Gonyaulacysta jurassica* subsp. *adecta*, in addition to forms from the Kimmeridgian to Tithonian such as *Oligosphaeridium patulum*, *Perisseiasphaeridium panosum*, and *Systematophora* spp. The Jurassic pollen assemblage contains the Early and Middle Jurassic *Chasmatosporites* spp., and *Callialasporites* spp. typical of the Middle and Late Jurassic, alongside minor occurrences of characteristically Jurassic spores such as *Ischyosporites variegatus* (Riding, 2012).

The age-diagnostic palynomorph population with the lowest abundance comprise Cretaceous palynomorphs (1.23%), with dinoflagellate cysts recognised including *Cribroperidiium* spp., *Odontochitina operculata, Hystrichodinium voigtii* and *?Isabelidinium* sp. With the exception of the latter Late Cretaceous form, this assemblage is characteristic of the Early Cretaceous (Riding, 2012). These occur alongside spores of the genus *Cicatricosisporites*, which is typically Early Cretaceous. Palynomorphs derived from Quaternary sediments were found to be low in abundance (6.65%); these include *Pediastrum* spp., *Spiniferites* spp and *Tilia* (Table 2). The remaining palynomorph population (27.50%) consists of long-ranging, and thus non-age diagnostic forms such as acanthomorph acritarchs, bisaccate pollen and smooth fern spores.

### 5. Discussion

# 5.1. Provenance of the erratic clast and palynomorph assemblages

The chalk-rich facies of Skipsea Till (Facies A) at Easington contains a diverse assemblage of locally-derived and far-travelled erratic clasts and palynomorphs, incorporated through erosion and entrainment of sedimentary and igneous strata in northern England, southern Scotland and the western margin of the North Sea Basin (Fig. 5). The wide geological range of lithologies present suggests that many of the major sedimentary bedrock units in eastern England were not extensively buried beneath superficial deposits and thus were actively eroded and being entrained subglacially.

Quaternary, Jurassic and Cretaceous sedimentary lithologies are considered to be locally derived from the Cleveland Basin, southern Yorkshire, and adjacent offshore strata. These include chalk and grey-black (fresh) flint from the Upper Cretaceous chalk bedrock (Kent, 1980; Cameron et al., 1992), immediately underlying the Pleistocene succession in Holderness (Catt, 2007). Their local derivation, and hence minimal erosion during transport, is consistent with the limited occurrence of Cretaceous spores and dinoflagellate cysts. Lower Jurassic material, typical of the Cleveland Basin, include Liasidium variabile and Nannoceratopsis deflandrei subsp. senex derived from the Redcar Mudstone and Whitby Mudstone formations, respectively (Brittain et al., 2010; Bucefalo Palliani & Riding, 2000), alongside trace quantities of Jet Rock which is unique to Yorkshire. Oolitic and/or shelly limestones and allochthonous shell fragments are more characteristic of the Middle to Late Jurassic strata of the northern Cleveland Basin (Fig. 5), congruent with the occurrence of Gonyaulacysta jurassica subsp. adecta (Riding & Thomas, 1997), likely eroded from the Callovian-Oxfordian Osgodby Formation to Coralline Oolite Formation succession. White and brown (weathered) flint and well rounded quartzite pebbles are provenanced to the locally widespread Pliocene and Pleistocene deposits, both on- and offshore (Lee et al., 2002). Trace quantities of Cretaceous Greensand chert and glauconitic sandstone are likewise considered to be derived through re-working within Quaternary sediments due to their lack of outcrop exposure north of Holderness (Cameron et al., 1992; Mitchell, 1995; Hopson et al., 2008).

More far-travelled sedimentary lithologies include the Permian-Triassic Sherwood Sandstone Group and Magnesian Limestone Formation, both of which outcrop extensively across northern Yorkshire, southern County Durham and offshore (Fig. 5). Incorporation of abundant Carboniferous material, including organic-rich sandstones and limestones, alongside single occurrences of coal and thermally-matured coral, indicates derivation from County Durham and Northumberland or the immediately adjacent offshore area, as Carboniferous strata do not outcrop in the central North Sea (Cameron et al., 1992). Coal material could arguably be derived from Jurassic sediments in Yorkshire and the adjacent offshore, but the greater outcrop occurrence of Carboniferous coal and the abundance of Pennsylvanian 'Coal Measures' palynoflora provides strong support for a Carboniferous age.

Pink-purple stained limestones of the Upper Coal Measures are considered more typical of the Midland Valley strata, given their restricted extent in north-east England. Overall, however, the low durability and large population of Carboniferous sedimentary lithologies support a more proximal principal source region.

Rare far-travelled sedimentary clasts include lower Palaeozoic greywacke likely derived from the Southern Uplands (Greig, 1971), having only limited exposure in north-east England (Taylor et al., 1971), alongside Devonian Old Red Sandstone clasts of southern Scottish provenance (Greig, 1971; Cameron & Stephenson, 1985). In addition, crystalline metamorphic lithologies characteristic of the Scottish Grampian Highlands (Johnstone, 1966) are extremely low in abundance. Alternatively, theses erratics may be re-worked clasts from the widespread Dalradian-rich Old Red Sandstone conglomerates of the Midland Valley (Cameron & Stephenson, 1985).

The far-travelled component is dominated by igneous lithologies typical of the Devonian Cheviot Volcanic Complex (Fig. 5). These include characteristic purple to red-brown rhyolitic and green to dark brown andesitic lavas and porphyries, alongside abundant intrusive lithologies eroded from the main granitic pluton (Greig, 1971; Taylor et al., 1971; Robson, 1980). This is established as the principal source of felsic intrusive material due to its large extent and abundance of associated Cheviot lavas within the till. This is by contrast to the paucity of erratic material derived from other major volcanic provinces, such as the Lake District and the Grampian Highlands (Johnstone, 1966; Taylor et al., 1971). Basaltic erratic lithologies may be provenanced to the extensive Carboniferous and Devonian lava successions of north-east England (Taylor et al., 1971), and particularly southern and central Scotland (Greig, 1971; Cameron & Stephenson, 1985). Quartz-dolerite erratics were likely incorporated through erosion of mafic intrusions in northern Britain, including the widespread Tertiary dyke swarm (Emeleus & Gyopari, 1992). However, the abundance of Carboniferous sedimentary lithologies, and entrained erratics from the proximal Cheviot volcanic complex provides support for derivation from the prominent Carboniferous Whin Sill in northern England, and potentially from the coeval Midland Valley Sill in central Scotland (Taylor et al., 1971; Dunham & Strasser-King, 1982; Bateson & Johnson, 1984; Cameron & Stephenson, 1985). The single occurrence of volcaniclastic material within the

sample is considered to have been derived from the Devonian Ochil Hills Formation in the Midland Valley (Cameron & Stephenson, 1985). The absence of extrusive volcanic lithologies characteristic of north-west England, e.g. the fine-grained, pyroclastic material and green-blue to grey andesitic lavas of the Borrowdale Volcanic District (Taylor et al., 1971), negates its inclusion as an erratic source region.

Only two clasts of probable Scandinavian provenance were recorded within the Skipsea Till (Facies E), consisting of rhomb porphyry and an unknown microgranite. Possible correlatives of the latter include the pyterlite variety of Rapakivi granite (Müller, 2007), sourced from the Baltic sector of the Fennoscandian Shield (Fig. 5), or a microcrystalline form of the Norwegian Drammensgranit (Lee et al., 2006). The latter may be more consistent with the Oslofjord derivation of the rhomb porphyry erratic (Neumann et al., 2004; Larsen et al., 2008), although the granite clast is not a common constituent of Norwegian erratic assemblages recognised elsewhere (Ehlers, 2011 pers. comm). The rare occurrence of these clasts and the common occurrence of low-durability lithologies that are unique to eastern England suggests that the Scandinavian erratics are re-worked from pre-existing deposits situated in the current offshore by the BIIS as opposed to direct derivation by Fennoscandian ice (sensu Hoare & Connell, 2005; Lee et al., 2005). Possible sources include ice-rafted erratics from Early Pleistocene coastal deposits (cf. Larkin et al., 2011), or from the reworking of older or contemporary deposits with reported Scandinavian input e.g. the Basement Till on the Holderness coast (Catt, 2007) or the Fisher Formation offshore (Davies et al., 2011).

Incorporation of some of the British lithologies through re-working of older glacigenic or non-glacigenic strata is likely – especially robust and durable clast lithologies such as Greensand chert, flint (white, brown and chatter-marked), vein quartz and quartzite. However, the abundant occurrences of soft, non-durable sedimentary lithologies, including Jurassic limestone, mudstone and Jet Rock, Permian Magnesian Limestone and Carboniferous limestone and coal, would be unlikely to survive multiple episodes of reworking, particularly in light of the evidence for highly-abrasive subglacial conditions (striated clasts) (Lee et al., 2002). Similarly, during repeated recycling the Carboniferous palynomorph assemblage would likely have become numerically diluted (e.g. Riding et al.,

1997), rather than constituting approximately 52% of the assemblage (Table 2), and would be unlikely to preserve the abundant intact palynoflora (e.g. Fig. 4). The relative abundance of non-local erratic materials (e.g. crystalline and sedimentary lithologies) and their grouping and attribution to specific stratigraphic and geographic sources suggests that this component of the clast assemblage is also of primary origin.

### 5.2. Erratic transport paths of the North Sea Lobe

The distinctive suite of lithologies and palynomorphs within Facies A of the Skipsea Till at Easington supports transport of material sourced from ice dispersal centres situated over the Midland Valley and southern central Scotland that fed into the Southern Uplands, and then extended southwards entraining crystalline lithologies from the Cheviot Hills, and successive Palaeozoic and Mesozoic strata along the east coast of England (see Fig. 6). This flow trajectory is consistent with a range of Middle and Late Pleistocene tills in eastern England attributed to derivation from the North Sea Lobe of the BIIS (e.g. Lee et al., 2002; Boston et al., 2010; Davies et al., 2012; Roberts et al., 2013). Although these tills consistently record input from northern Britain along a broadly southerly trajectory, the influence and activity of different ice dispersal centres within the BIIS is variable.

Re-examination of Middle Pleistocene tills in County Durham (Davies et al., 2010) and north Norfolk (Lee et al., 2002) reveals a broad suite of diagnostically British clast lithologies and palynomorphs, rejecting earlier predictions of a Scandinavian provenance in these units (Trechmann, 1915, 1931; Boswell, 1916; Bridge & Hopson, 1985; Ehlers et al., 1991). Rare Scandinavian erratics, where present, are therefore considered to reflect re-working within the North Sea Basin (Lee et al., 2002; Catt, 2007). Clast and palynomorph assemblages support derivation from the Grampian Highlands, Midland Valley and Southern Uplands of Scotland, as well as northern England and the adjacent North Sea. Material diagnostic of the north-west of England, e.g. the Lake District, is not recorded, and curiously, compared to younger (Devensian) tills, input from the extensive Carboniferous successions of Northumberland and County Durham is minimal (Lee et al., 2002; Davies et al., 2010, 2011).

Initial Late Pleistocene (Devensian) re-advance in County Durham reflects similar erratic transport paths from northern Britain, but with an additional input from north-western England along the Tyne Gap (Davies et al., 2009). This is corroborated by clast fabrics and striae which support west-east ice flow pathways. However, these deposits are immediately overlain by till of exclusively eastern provenance (Horden Till, Davies et al., 2009), comprising the characteristic suite of material from the Midland Valley, Southern Uplands, Cheviot Hills and north-eastern England, alongside north-south clast fabric orientations. Further south at Upgang, on the North Yorkshire coast, basal deposits in the Devensian succession reproduce this north-south erratic transport path, again incorporating no material exclusively diagnostic of a Lake District input (Roberts et al., 2013). A striking feature of the Devenisan till successions in both County Durham and north Yorkshire is a notably increased input of low durability Carboniferous erratic clasts and palynomorphs compared to the pre-Devensian record.

Continuing southwards onto the Holderness coast, recent studies have corroborated the dominance of a north-south ice flow pathway (e.g. Boston et a., 2010; Evans & Thomson, 2010), but lack the quantitative lithological and palynological analysis to facilitate comparison with other erratic transport paths feeding the North Sea Lobe. This study demonstrates that the Skipsea Till at Holderness records incorporation of material from eastern Britain, eroding crystalline and sedimentary substrates from central and southern Scotland, around the Cheviot Hills and southwards through north-east England and the North Sea (Fig. 6). Similarly to the deposits of North Yorkshire and County Durham, the Skipsea Till records an abundance of intact Carboniferous clasts and palynoflora, although is perhaps unique within the Devensian tills for containing re-worked Scandinavian erratics. However, with a longer transport path, opportunity to re-work erratics from older tills both on and offshore is greatly increased.

### 5.3. Implications for the evolution of the British North Sea Lobe

Throughout the Middle to Late Pleistocene, till successions in eastern England record deposition from a southerly extension of the British-Irish Ice Sheet, sourced to ice dispersal

centres in northern Britain. The persistent absence of material derived from north-western Scotland is attributed to a well established ice divide running broadly N-S across mainland Scotland (e.g. Hughes et al., 2014). Any substrate east of this ice divide is potentially subject to erosion and transport eastwards and southwards towards the North Sea Basin, thus delivering erratic material from the Grampian Highlands, Midland Valley and Southern Uplands to the eastern English coast (this study; Lee et el., 2002; Davies et al., 2009, 2010, 2011; Roberts et al., 2013). Further south, ice is diverted along topographic corridors, flowing westwards along the Solway Firth towards the Irish Sea (see Fig. 6), and deflected around the Cheviot Hills to the east along the Tweed Ice Stream (e.g. Livingstone et al., 2012). This dispersal path is supported by the orientation of drumlins and glacial lineations around the Cheviot Massif (e.g. Everest et al., 2005), and clearly represents an important erratic transport path given the recurrent Cheviot input within the Skipsea Till and other deposits of the North Sea Lobe (Lee et al., 2002; Davies et al., 2009, 2010, 2011; Roberts et al., 2013).

During the Middle Pleistocene, west to east erratic transport across northern England appears inactive, and thus no material from north-western England e.g. the Lake District has been observed within the tills of eastern England (e.g. Lee et al., 2002; Davies et al., 2010). By the Late Pleistocene, however, ice is able to cross the Pennines via the Tyne and Stainmore Gaps, generating west-east oriented streamlined bedforms (e.g. Livingstone et al., 2012), and erratic transport pathways which feed Lake District material to ice in eastern Britain (Davies et al., 2009). Expansion of the North Sea Lobe along the eastern English coast during the Last Glacial Maximum effectively blocks trans-Pennine ice dispersal, and thus the termini of these ice streams are dammed to form ice-marginal and proglacial lakes e.g. Glacial Lake Wear, Glacial Lake Pickering and Glacial Lake Humber (Fig. 6; Livingstone et al., 2010; 2012). As a result, erratic transport paths from north-western England are abandoned, and the glacial sediments record an exclusively eastern British provenance (e.g. Davies et al., 2009, 2011; Roberts et al., 2013). The Skipsea Till at Holderness records the initial southern extension of the North Sea Lobe during the Late Devensian which can be constrained to 21.7-16.2 ka based upon radiocarbon and OSL dating of immediately underlying and overlying deposits (Penny et al., 1969; Bateman et al., 2011). This is further corroborated by high-level lake

deposits from palaeo-glacial Lake Humber with an OSL age of  $16.6 \pm 1.2$  ka (Bateman et al., 2008).

This southerly ice flow trajectory, though well constrained by geological evidence, is enigmatic given that the more logical flow path would be for ice from the Midland Valley to have continued eastwards over relatively soft, wet sediments towards the central axis of the North Sea Basin. Significantly, this ice flow trajectory has been interpreted from several different episodes of Middle and Late Pleistocene glaciation (Boulton et al., 1977, 2001; Lee et al., 2002; Clark et al., 2012). Previous studies have advocated the onshore (Perrin et al., 1979; Bowen et al., 1986; Fish & Whiteman, 2001) or offshore (Boulton et al., 1991; Davies et al., 2009, 2011; Lee et al., 2012) presence of Fennoscandian ice deflecting British ice along its southwards trajectory. The lack of evidence for Fennoscandian ice within mainland eastern England would appear to preclude the 'onshore' scenario, however, its presence and interaction with the central and northern North Sea is likely. For example, Graham et al. (2007) and Bradwell et al. (2008) demonstrated that north-westward overspill of the Norwegian Channel Ice Stream during the Late Weichselian enabled Fennoscandian ice to converge with the British-Irish Ice Sheet to the southwest of Shetland (see Fig. 7a). Such an ice sheet configuration could presumably have also occurred during older glaciations, however, the offshore extent of both British and Fennoscandian ice masses remains largely unknown.

Conversely, Boulton et al. (1977, 1991) and Lee et al. (2002) have proposed models for different Middle and Late Pleistocene glaciations whereby the British-Irish Ice Sheet spread and extended across the floor of the North Sea Basin as a large piedmont lobe (Fig. 7b). The advantage of these models is that they don't necessarily require the interaction of British with Fennoscandian ice, and that ice extent was largely driven by unconstrained flow over a soft and wet deformable substrate (Boulton et al., 1977, 1991; Lee, et al. 2002).

An alternative model was tentatively suggested by Clark et al. (2012), who proposed an ice dome over part of the southern North Sea during the Late Weichselian which caused British North Sea ice to be deflected southwards (Fig. 7c). Whilst such a model cannot be verified by the currently available offshore data (Clark et al., 2012), the concept of a residual dome or

particularly a topographic rise (Clark et al., 2012) in the floor of the North Sea is nevertheless worthy of further consideration because of its potential implications for ice dynamics. Such a topographic rise (or a switch to a well-drained substrate) could form a frictional 'stickingpoint' causing flow deceleration and ice thickening with enhanced areas of basal sliding being directed into adjacent areas of lower relief and/or poorly-drained substrate. Within the western part of the southern North Sea two obvious 'frictional' areas stand out: firstly, the north-south striking outcrop of Cretaceous Chalk that occurs along the Yorkshire, Lincolnshire and western North Sea margins; and secondly, Dogger Bank, which forms an extensive southwest-northeast trending bathymetric high to the north and northeast (Fig. 7d). The zone between these two 'frictional' areas, and the possible zone of enhanced basal sliding, is characterised by a lower topography, with the geology composed of extensive glacial lacustrine, meltwater and till deposits of Middle and Late Pleistocene age, overlying Mesozoic mudstones (cf. Tappin et al., 2011).

The attraction of the various ice deflection hypotheses lies in the variation of erratic transport paths during evolution of the British-Irish Ice Sheet. It is evident that Middle Pleistocene till successions along the eastern English coast record significantly lower populations of Carboniferous erratic material than their Late Pleistocene counterparts (Lee et al., 2002; Davies et al., 2009, 2010; Roberts et al., 2013). This may reflect protection of the Carboniferous substrate during earlier glacial episodes, e.g. by a blanket of older tills, or alternatively enhanced erosion during the Late Pleistocene, potentially driven by switching ice flow pathways. If ice in the North Sea Basin deflected the North Sea Lobe along its more southerly trajectory, the prominent Tweed Ice Stream may have been similarly deflected, arguments for which can be made based on the strike of drumlins and glacial lineations (Raistrick, 1931; Everest et al., 2005; Mitchell, 2008). This is anticipated to drive greater subglacial erosion and entrainment of widespread Carboniferous bedrock throughout northeast England, due south of the Tweed Ice Stream, as opposed to the considerably younger Mesozoic and Quaternary deposits of the adjacent North Sea.

Currently, it is not possible to test these models further due to the lack of available offshore data, and consequently they remain equivocal and speculative. Nor is it currently possible to accurately constrain the extents of the British or Fennoscandian ice sheets, except that

previous assertions for the presence of Fennoscandian ice in mainland eastern England during various Middle and Late Pleistocene glaciations are not supported by geological evidence. It is clear from the available geological evidence that the southwards flow of a British North Sea lobe of ice broadly parallel to the trend of the modern coastline of eastern England was a recurrent ice flow pattern, which logically was driven by broadly recurrent glaciological evidence processes and constraints during different Middle to Late Pleistocene glacial events.

### 6.1. Conclusions

- Re-examination of the lithological and palynological content of the Skipsea Till (Facies E) at Easington, East Yorkshire, confirms that the till was deposited by a lobe of British ice as previously indicated by Catt (2001, 2007). Critical lithological evidence includes:

   the abundance of locally-derived and far-travelled erratic lithologies and palynomorphs unique to the British geologic record including Jurassic Jet Rock, Permian Magnesian Limestone, Carboniferous limestone and coal; (2) an extremely low abundance of Scandinavian erratic lithologies (0.28% of the sample population) and a complete absence of characteristic high-grade metamorphic suites; (3) predominance of low-durability sedimentary lithologies (e.g. Jurassic limestone and mudstone, Permian Magnesian limestone) numerically concentrated Carboniferous palynoflora indicating direct incorporation from bedrock outcrops with minimal re-working.
- Erratic clast lithologies and palynomorphs suggest that ice was ultimately sourced from central Scotland, before flowing through the Southern Uplands and northern England, extending southwards across the floor of the North Sea into eastern England.
- The diverse occurrence of lithologies indicate that during incorporation into this facies of Skipsea Till, most major sedimentary bedrock units in eastern England were largely devoid of Quaternary cover and were actively eroded subglacially. Studies of other facies of Skipsea Till are currently in progress and will determine whether the focus of subglacial erosion and entrainment shifted either spatially or temporally during emplacement of the till sheet.

- This southwards ice flow trajectory is a recurrent ice flow path that can be replicated from many Middle and Late Pleistocene tills in eastern England including a number that until recently were thought to be of Fennoscandian origin.
- The cause of this southwards ice flow has been debated over several decades and remains ambiguous largely due to the paucity of available offshore evidence. However, the repeated ice flow pattern reconstructed from several different glacial events suggests common and recurrent glaciological constraints within the southern North Sea Basin.

### Acknowledgements

This research was undertaken when the lead-author was completing an MGeol at the Department of Geology, University of Leicester. The authors wish to thank Jane Flint for assistance with palynological sample preparation. Andy Saunders, Richard England, Colin Cunningham and Nick Marsh are acknowledged for their advice on clast lithological analysis and preparation. Jonathan Ford, Rodger Connell and John Catt are warmly thanked for their comments and thoughts on the manuscript and aspects of the research. JRL and JBR publish with the permission of the Executive Director of the British Geological Survey (NERC).

### References

Barth, T.F.W. & Bugge, J.A.W. 1960: *Precambrian Gneisses and Granites of the Skaggerak coastal area of south Norway, Guide to excursion no. A8.* International Geological Congress, 35 pp.

Bateman, M. D. & J. A. Catt. 1996: An Absolute Chronology for the Raised Beach and Associated Deposits at Sewerby, East Yorkshire, England. *Journal of Quaternary Science 11*, 389-395.

Bateson, J.H. & Johnson, C.C. 1984: Whin Sill in exploratory boreholes from Newbrough, Northumberland. *Proceedings of the Yorkshire Geological Society* 45, 1-10.

Berridge, N.G. & Pattison, J. 1994. *Geology of the Country around Grimsby and Patrington*. Memoir of the British Geological Survey, Sheets 90, 91, 81 and 82 (England and Wales). British Geological Survey, HMSO.

Bisat, W.S. 1939: Older and newer drift in East Yorkshire. *Proceedings of the Yorkshire Geological Society* 24, 137-151.

BGS DiGMapGB Bedrock Geology 1:625,000 ESRI ® British Geological Survey, UK, digital data download. Downloaded: November 2010.

Boswell, P.G.H. 1916: The petrology of the North Sea Drift and Upper Glacial Brick-earths in East Anglia. *Proceedings of the Geologists Association* 27, 79-98.

Boston, C. M., Evans, D.J. & Ó'Cofaigh, C. 2010: Styles of till deposition at the margin of the Last Glacial Maximum North Sea lobe of the British Ice Sheet: an assessment based on geochemical properties of glacigenic deposits in eastern England. *Quaternary Science Reviews 29*, 3184-3211.

Boulton, G.S., Jones, A.S., Clayton, K.M. & Kenning, M.J. 1977: A British ice-sheet model and patterns of glacial erosion and deposition in Britain. *In*: Shotton, F.W. (*ed.*) *British Quaternary Studies: Recent Advances*. Clarendon Press, Oxford, 231-246.

Boulton, G.S., Peacock, J.D. & Sutherland, D.G. 1991: Quaternary. *In*: Craig, G.Y. (ed.) Geology of Scotland, Third edition. Alden Press, Oxford, 503-543.

Boulton, G.S., Dongelmans, P., Punkari, M. & Broadgate, M. 2001: Palaeoglaciology of an ice sheet through a glacial cycle: the European ice sheet through the Weichselian. *Quaternary Science Reviews* 20, 591-625.

Bowen, D.Q. (ed.) 1999: A Revised Correlation of Quaternary Deposits in the British Isles. Geological Society, London, Special Report, 23, 174 pp.

Bowen, D.Q., Rose, J., McCabe, A.M. & Sutherland, D.G. 1986: Quaternary Glaciations in England, Ireland, Scotland and Wales. *Quaternary Science Reviews* 5, 299-340.

Bradwell, T., Stoker, M.S., Golledge, N.R., Wilson, C.K. *et al.* 2008: The northern sector of the last British Ice Sheet: maximum extent and demise. *Earth Science Reviews* 88, 207-226.

Brittain, J.M., Higgs, K.T. & Riding, J.B. 2010: The palynology of the Pabay Shale Formation (Lower Jurassic) of SW Raasay, northern Scotland. *Scottish Journal of Geology 46*, 67-75.

Bucefalo Palliani, R. & Riding, J.B. 2000: A palynological investigation of the Lower and lowermost Middle Jurassic strata (Sinemurian to Aalenian) from North Yorkshire, UK. *Proceedings of the Yorkshire Geological Society 53*, 1-16.

Butterworth, M. A. 1985: Upper Carboniferous range charts. *In: Pollen and spore biostratigraphy of the Phanerozoic in northwest Europe*. Proceedings volume of a British Micropalaeontological Society Palynology Group meeting, University of Cambridge, 17<sup>th</sup>-19<sup>th</sup> December 2004, 3-10.

Cameron, I.B. & Stephenson, D. 1985: *British Regional Geology: the Midland Valley of Scotland*. British Geological Survey, HMSO, London, 172 pp.

Cameron, T.D.J., Crosby, A., Balson, P.S., Jeffery, D.H. *et al.* 1992: *The Geology of the Southern North Sea, United Kingdom Offshore Regional Report.* British Geological Survey, HMSO, London, 152 pp.

Catt, J.A. 2001: Sewerby. *In:* Bateman, M.D., Buckland, P.C., Frederick, C.D. & Whitehouse, N.J. (*eds.*) *The Quaternary of East Yorkshire and North Lincolnshire*. Quaternary Research Association, London, 83-88.

Catt, J.A. 2007: The Pleistocene glaciations of eastern Yorkshire: a review. *Proceedings of the Yorkshire Geological Society 56*, 177-207.

Catt, J.A. & Penny, L.F. 1966. The Pleistocene deposits of Holderness, East Yorkshire. *Proceedings of the Yorkshire Geological Society 35*, 375-420.

Catt, J.A. & Digby, P.G.N. 1988: Boreholes in the Wolstonian Basement Till at Easington, Holderness, July 1985. *Proceedings of the Yorkshire Geological Society* 47, 21-27.

Clark, C.D., Hughes, A.L.C., Greenwood, S.L., Jordan, C. & Sejrup, H.P. 2012: Pattern and timing of retreat of the last British-Irish ice sheet. *Quaternary Science Reviews* 44, 112-146.

Dahlgren, S. & Corfu, F. 2001: Northward sediment transport from the late Carboniferous Variscan Mountains: zircon evidence from the Oslo Rift, Norway. *Journal of the Geological Society 158*, 29-36.

Davies, B.J., Roberts, D.H., Ó Cofaigh, C., Bridgland, D.R. *et al.* 2009: Interlobate ice sheet dynamics during the Last Glacial Maximum at Whitburn Bay, County Durham, England. *Boreas* 38, 555-578.

Davies, B.J., Roberts, D.H., Bridgland, D.R., Ó'Cofaigh, C. & Riding, J.B. 2011: Provenance and depositional environments of Quaternary sediments from the western North Sea Basin. *Journal of Quaternary Science* 26, 57-75.

Davies, B.J., Roberts, D.H., Bridgland, D.R., Ó Cofaigh, C., Riding, J.B., Demarchi, B., Penkman, K.E.H. & Pawley, S.M. 2012: Timing and depositional environments of Middle Pleistocene glaciation of northeast England: New evidence from Warren House Gill, County Durham. *Quaternary Science Reviews* 44, 180-212.

Dunham, A.C. & Strasser-King, V.H. 1982: Late Carboniferous intrusions of northern Britain. *In*: Sutherland, D.S. (*ed.*) *Igneous Rocks of the British Isles*. Wiley, Chichester, 277-283.

Eager, R.M.C. 1994: Non-marine bivalve assemblage in the Asker Group, Oslo Graben and its correlation with a late Pennsylvanian assemblage from North America. *Journal of the Geological Society 151*, 669-680.

Ehlers, J. & Gibbard, P.L. 1991: Anglian glacial deposits in Britain and the adjoining offshore regions. *In*: Ehlers, J., Gibbard, P.L. & Rose, J. (*eds.*) *Glacial Deposits of Great Britain and Ireland*. Balkema, Rotterdam, 17-24.

Ehlers, J., Gibbard, P.L. & Whiteman, C. 1991: The glacial deposits of northwest Norfolk. *In*: Ehlers, J., Gibbard, P.L. & Rose, J. (*eds.*) *Glacial Deposits of Great Britain and Ireland*. Balkema, Rotterdam, 223-232.

Emeleus, C.H. & Gyopari, M.C. 1992. *British Tertiary Volcanic Province*. Chapman & Hall, London, 259 pp.

Evans, D.J.A. & Thomson, S.A. 2010: Glacial sediments and landforms of Holderness, eastern England: A glacial depositional model for the North Sea lobe of the British-Irish Ice Sheet. *Earth Science Reviews 101*, 147-189.

Eyles, N., McCabe, A.M. & Bowen, D.Q. 1994: The stratigraphic and sedimentological significance of Late Devensian ice sheet surging in Holderness, Yorkshire, UK. *Quaternary Science Reviews 13*, 727-759.

Fielding, C.R. 1986: Fluvial channel and overbank deposits from the Westphalian of the Durham coalfield, NE England. *Sedimentology 33*, 119-140.

Fish, P.R. & Whiteman, C.A. 2001: Chalk micropalaeontology and the provenancing of Middle Pleistocene Lowestoft Formation till in eastern England. *Earth Surface Processes and Landforms 26*, 953-970.

Graham, A.G.C., Lonergan, L. & Stoker, M.S. 2007: Evidence for Late Pleistocene ice stream activity in the Witch Ground Basin, central North Sea, from 3D seismic reflection data. *Quaternary Science Reviews* 26, 627-643.

Greig, D.C. 1971: *British Regional Geology: the South of Scotland*. British Geological Survey, HMSO, Edinburgh, 125 pp.

Hamblin, R.J.O., Moorlock, B.S.P., Rose, J., Lee, J.R., Riding, J.B., Booth, S.J. & Pawley, S.M. 2005: Revised Pre-Devensian glacial stratigraphy in Norfolk, England, based on mapping and till provenance. *Netherlands Journal of Geosciences* 84, 77-85.

Hart, J.K. & Boulton, G.S. 1991. The interrelation of glaciotectonic and glaciodepositional processes within the glacial environment. *Quaternary Science Reviews 10*, 335-350.

Henningsmoen, G. 1978: Sedimentary rocks associated with the Oslo region lavas. *In*: Dons, J.A. & Larsen, B.T. (eds.) The Oslo Paleorift: a review and guide to excursions. *Norges geologiske undersøkelse 337*, 17-24.

Hoare, P.G. & Connell, E.R. 2005: The first appearance of Scandinavian indicators in East Anglia's glacial record. *Bulletin of the Geological Society of Norfolk 54*, 3-14.

Hoare, P.G., Larkin, N.R. & Connell, E.R. 2006: The first appearance of Norwegian indicator erratics in the glacial succession of Northeast Norfolk. *Quaternary Newsletter 108*, 6-13.

Hunt, C.O., Hall, A.R. & Gilbertson, D.D. 1994: The palaeobotany of the Late Devensian sequence at Skipsea Withow Mere. In: Gilbertson, D.D. (ed). Late Quaternary Environments and Man in Holderness, British Archaeological Reports, British Series 134, Oxford, pp.81-108.

Johnstone, G.S. 1966: *British Regional Geology: the Grampian Highlands*. British Geological Survey, HMSO, Edinburgh, 103 pp.

Kent, P.E. 1980: *British Regional Geology: Eastern England from the Tees to the Wash*. British Geological Survey, HMSO, London, 155 pp.

Lahtinen, R., Garde, A.A. & Melezhik, V.A. 2008: Paleoproterozoic evolution of Fennoscandian and Greenland. *Episodes 31*, 20-28.

Larkin, N.R., Lee, J.R. & Connell, E.R. 2011: Possible ice-rafted erratics in late Early to early Middle Pleistocene shallow marine and coastal deposits in northeast Norfolk, UK. *Proceedings of the Geologists Association 122*, 445-454.

Larsen, B.T., Olaussen, S., Sundvoll, B. & Heeremans, M. 2008: The Permo-Carboniferous Oslo Rift through six stages and 65 million years. *In*: Gee, D.G. & Ladenberger, A. (*eds.*) *Nordic Geoscience and 33<sup>rd</sup> IGC 2008. Episodes, Special Issue 31*, 52-58.

Lee, J.R., Rose, J., Riding, J.B., Moorlock, B.S.P. & Hamblin, R.J.O. 2002: Testing the case for a Middle Pleistocene Scandinavian glaciation in Eastern England: evidence for a Scottish ice source for tills within the Corton Formation of East Anglia, UK. *Boreas 31*, 345-355.

Lee, J.R., Booth, S.J., Hamblin, R.J.O., Jarrow, A.M., Kessler, H., Moorlock, B.S.P., Morigi, A.N., Palmer, A., Riding, J.B., & Rose, J. 2004: A new glacial stratigraphy for the glacial deposits around Lowestoft, Great Yarmouth, North Walsham and Cromer, East Anglia, UK. *Bulletin of the Geological Society of Norfolk 53*, 3-60.

Lee, J.R., Moorlock, B.S.P., Rose, J., Hamblin, R.J.O., Pawley, S.M., Riding, J.B., Jarrow, A.M., Booth, S.J., Palmer, A.P., Morigi, A.N. & Kessler, H., 2005: A reply to the paper by Hoare, P.G. and Connell, E R. "The first appearance of Scandinavian indicators in East Anglia's glacial record, Bulletin of the Geological Society of Norfolk, 2005, pp.3-14. *Bulletin of the Geological Society of Norfolk 55*, 43-62.

Lee, J.R., Moorlock, B.S.P., Rose, J., Hamblin, R.J.O., Pawley, S.M. & Jarrow, A.M., 2006. A reply to Hoare et al. 2006 - "The first appearance of Norwegian indicator erratics in the glacial succession of northeast Norfolk, eastern England, UK". *Quaternary Newsletter 109*, 22-26.

Lee, J.R., Rose, J., Hamblin, R.J.O., Moorlock, B.S.P., Riding, J.B., Phillips, E., Barendregt, R.W. & Candy, I. 2011: The glacial history of the British Isles during the Early and Middle Pleistocene: implications for the long-term development of the British Ice Sheet. *In*: Ehlers, J., Gibbard, P.L., Hughes, P.D. (*eds.*), *Quaternary glaciations: extent and chronology*. Elsevier, pp. 59-74.

Lee, J.R., Busschers, F.S. & Sejrup, H.P. 2012: Pre-Weichselian Quaternary glaciations of the British Isles, Netherlands, Norway and adjacent marine areas south of 68N: implications for long-term ice sheet development in northern Europe. *Quaternary Science Reviews* 44, 213-228.

Lee, J.R., Phillips, E., Booth, S.J., Rose, J., Evans, H.M., Pawley, S.J., Warren, M. & Lawley, R.S. 2013: A polyphase glacitectonic model for ice-marginal retreat and terminal moraine development: the Middle Pleistocene British Ice Sheet, northern Norfolk, UK. *Proceedings of the Geologists' Association 124*, 753-777.

Livingston, S.J., Evans, D.J.A., Ó Cofaigh, C., Davies, B.J., Merritt, J.W., Huddart, D., Mitchell, W.A., Roberts, D.H. & Yorke, L. 2012: Glaciodynamics of the central sector of the last British-Irish Ice Sheet in Northern England. *Earth Science Reviews 111*, 25-55.

Madgett, P.A. & Catt, J.A., 1978. Petrography, stratigraphy and weathering of Late Pleistocene tills in east Yorkshire, Lincolnshire and North Norfolk. *Proceedings of the Yorkshire Geological Society 42*, 55-108.

Maijer, C. & Padget, P. (*eds.*). 1987: The Geology of Southernmost Norway – an excursion guide. *Norges geologiske undersøkelse*, Trondheim, Special Publication No. 1, 109 pp.

Mills, D.A. & Holliday, D.W. 1998: Geology of the district around Newcastle upon Tyne, Gatehead and Consett. Memoir for 1:50,000 Geological Sheet 20 (England and Wales). British Geological Survey, HMSO, London, 148 pp.

Müller, A. 2007: Rapakivi granites. Geology Today 23, 114-120.

Neumann, E.R., Wilson, M., Heeremans, M., Spencer, E.A. *et al.* 2004: Carboniferous-Permian rifting and magmatism in southern Scandinavia, the North Sea and northern Germany: a review. *In*: Wilson, M. & Davies, G.R. (*eds.*) *Permo-Carboniferous Magmatism and Rifting in Europe*. Geological Society, London, Special Publication, 223, 11-40.

Olaussen, S. 1981: Marine incursion in Upper Palaeozoic rocks of the Oslo Region, Southern Norway. *Geological Magazine 118*, 281-288.

Olaussen, S., Larsen, B.T. & Steel, R. 1994: The upper Carboniferous-Permian Oslo rift; basin fill in relation to tectonic development. *Canadian Society of Petroleum Geologists Memoirs 17*, 175-197.

Ordnance Survey © Crown copyright 2010 GB Coastline and Administrative boundaries map. Updated April 2009.

Penny, L.F. & Catt, J.A. 1967: Stone orientation and other structural features of tills in East Yorkshire. *Geological Magazine 104*, 344-360.

Penny, L.F., Coope, G.R. & Catt, J.A. 1969: Age and insect fauna of the Dimlington Silts, East Yorkshire. *Nature 224*, 65-67.

Perrin, R.M.S., Rose, J. & Davies, H. 1979: The distribution, variation and origin of pre-Devensian tills in eastern England. *Philosophical Transactions of the Royal Society of London B287*, 535-570.

Rice, R.J., 1968: The Quaternary deposits of central Leicestershire. *Philosophical Transactions of the Royal Society of London A262*, 459-509.

Riding, J.B. 2005: *A palynological investigation of two till samples of the Thrussington Till from the Leicester district*. British Geological Survey Internal Report IR/05/062, 11pp.

Riding, J.B. 2012: *A palynological report on the Skipsea Till of Easington, Yorkshire*. British Geological Survey Internal Report IR/12/059, 10 pp.

Riding, J.B. & Kyffin-Hughes, J.E. 2004: A review of the laboratory preparation of palynomorphs with a description of an effective non-acid technique. *Revista Brasileira de Paleontologia* 7, 13-44.

Riding, J.B. & Kyffin-Hughes, J.E. 2006: Further testing of a non-acid palynological preparation procedure. *Palynology 30*, 69-87.

Riding, J.B. & Thomas, J.E. 1997: Marine palynomorphs from the Staffin Bay and Staffin Shale formations (Middle-Upper Jurassic) of the Trotternish Peninsula, NW Skye. *Scottish Journal of Geology* 54, 223-235.

Riding, J.B., Moorlock, B.S.P., Jeffery, D.H. & Hamblin, R.J.O. 1997: Reworked and indigenous palynomorphs from the Norwich Crag Formation (Pleistocene) of eastern Suffolk: implications for provenance, palaeogeography and climate. *Proceedings of the Geologists' Association 108*, 25-38.

Riding, J.B., Rose, J. & Booth, S.J. 2003: Allochthonous and indigenous palynomorphs from the Devensian of the Warham Borehole, Stiffkey, north Norfolk, England; evidence for sediment provenance. *Proceedings of the Yorkshire Geological Society* 54, 223-235.

Ro, H.E., Larsson, F.R., Kinck, JJ & Husebye, E.S. 1990: The Oslo Rift – its evolution on the basis of geological and geophysical observations. *Tectanophysics* 178, 11-28.

Robson, D.A. 1980: *The Geology of North East England*. Natural History Society of Northumbria Special Publication, Newcastle Upon Tyne, 113 pp.

Rose, J. 1985: The Dimlington Stadial / Dimlington Chronozone: a proposal for naming the main glacial episode of the Late Devensian in Britain. *Boreas* 14, 225-230.

Rose, J., 2009: Early and Middle Pleistocene landscapes of eastern England. Proceedings of the *Geologists' Association 120*, 3-33.

Smith, A.H.V. & Butterworth, M.A. 1967: *Miospores in the coal seams of the Carboniferous of Great Britain*. The Palaeontological Association, London, Special Papers in Palaeontology No. 1, 324 pp.

Smith, D.B. & Francis, E.A. 1967: *Geology of the Country between Durham and West Hartlepool*.(Explanation of one-inch Geological Sheet 27, New Series). Memoir of the Geological Survey of Great Britain, HMSO, London, 354 pp.

Stather, J.W. 1901: The sources and distribution of the far-travelled boulders of East Yorkshire. *Geological Magazine* 8, 17-20.

Straw, A. 1979: The geomorphological significance of the Wolstonian glaciation of eastern England. *Transactions of the Institute of British Geographers 4*, 540-549.

Tappin, D.R., Pearce, B., Fitch, S., Dove, D., Gearey, B., Hill, J.M., Chambers, C., Bates, R., Pinnion, J., Diaz Doce, D., Green, M., Gallyot, J., Georgiou, L., Brutto, D., Marzialetti, S., Hopla, E., Ramsay, E. & Fielding, H., 2011: *The Humber Regional Environmental Characterisation British*. Geological Survey Open Report OR/10/54, 375pp.

Taylor, B.J., Burgess, I.C., Land, D.H., Mills, D.A.C. *et al.* 1971: *British Regional Geology: Northern England.* British Geological Survey, HMSO, London, 121 pp.

Trechmann, C.T. 1915: The Scandinavian Drift of the Durham coast and the general glaciology of south-east Durham. *Quarterly Journal of the Geological Society* 71, 53-83.

Trechmann, C.T. 1931: The Scandinavian Drift or Basement Clay on the Durham coast. *Proceedings* of the Geologists Association 42, 292-294.

Woodcock, N. & Strachan, R. 2000: *Geological History of Britain and Ireland*. Blackwell Science Ltd., Oxford, UK, 423 pp.

### **Figure captions**

*Fig. 1.* Location map of north-west Europe showing the study site and other locations referred to within the text. Modified from Lee *et al.* (2002) and Woodcock & Strachan (2000). British county boundaries reproduced from Ordnance Survey map data by permission of the Ordnance Survey © Crown copyright 2010.

*Fig.* 2. Photographs of sampled section of Skipsea Till at Easington (see Fig. 1). (A) Section profile measures 2.82 m. Box (i) indicates example of sample section cleaned to minimise effect of weathering. (B) Note poorly sorted nature of the diamicton, and sub-angular to sub-rounded clast morphologies. Box (ii), re-drawn in (C), highlights glacially striated chalk clast recovered from the till.

*Fig. 3.* Population and lithostratigraphic association of 8-16 and >16mm clast assemblages within each studied sample of the Skipsea Till.

*Fig. 4.* Carboniferous allochthonous palynomorphs extracted from two sub-samples of the Skipsea Till. A-D) *Densosporites* spp.; E-H) *Lycospora* spp.; I) *Tripartites* spp.; J) *Endosporites globiformis*; and K) *Tripartites vetustus*. Scale bar measures 10 μm in width.

*Fig. 5.* Bedrock geology map of northern Britain showing outcrop occurrences of lithostratigraphic groups found within the Skipsea Till erratic clast and palynomorph assemblages. A-J indicate

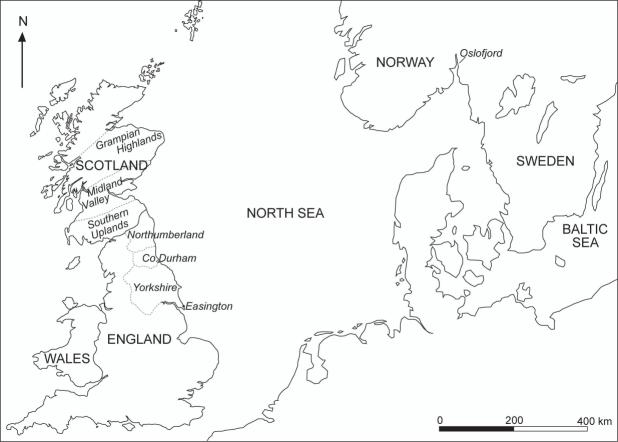
geographic regions referred to within text. Map modified from BGS DiGMapGB-625. Reproduced with permission of the British Geological Survey © NERC. All rights reserved.


*Fig. 6.* Proposed ice flow path for the British-Irish Ice Sheet that deposited the Skipsea Till, overlain onto outline bedrock geology boundaries (i), with corresponding bedrock geology map and key inset (ii; see Fig. 5). Palaeo-ice marginal lakes and bedforms associated with advance of the North Sea Lobe modified after Britice Glacial Map of Britain (Clark et al. 2004). Geological map adapted from BGS DiGMapGB-625. Reproduced with permission of the British Geological Survey © NERC. All rights reserved.

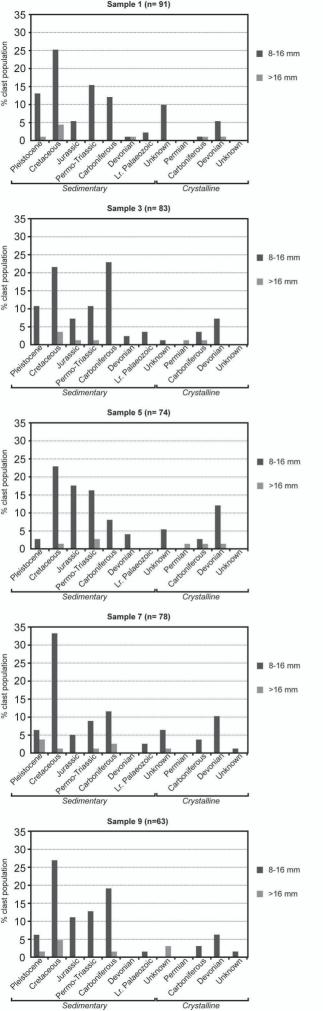
*Fig.* 7. Hypothetical models for ice flow within the North Sea Basin to account for the development of the southward-flowing North Sea lobe. (A) Southwards deflection of the North Sea lobe (NSL) by Baltic ice (BI) and the overspill of the Norwegian Channel Ice Stream (NCIS) (c.f. Fish and Whiteman, 2001); (B) Piedmont-style lobe of British ice without necessary interaction with Fennoscandian ice (c.f. Boulton et al., 1977, 2001; Lee et al., 2002); (C) Southern flow path of North Sea lobe driven by the development of an ice dome in the North Sea Basin (c.f. Clark et al., 2012); (D) Southern flow path of North Sea lobe driven by elevated or free-draining sticking-points within the subglacial bed (this study).

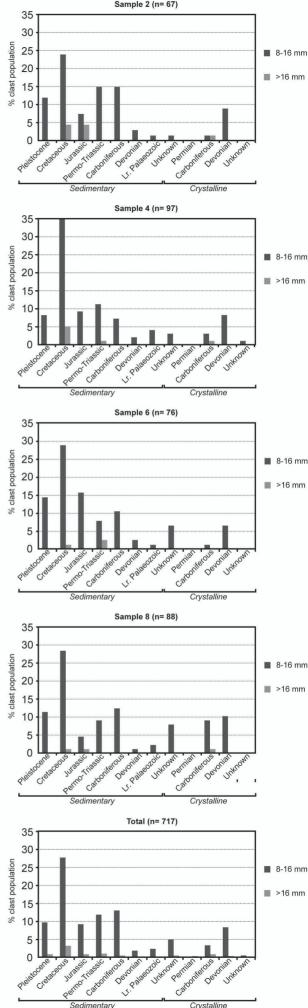
Table 1. Lithostratigraphic association of 8-16 mm and >16 mm erratic clast assemblages extracted from the Skipsea Till.

Table 2. The distribution of palynomorphs in the two samples studied in eight age-related groups. The numbers indicate the absolute numbers of palynomorphs in the grain count. An "X" indicates that the respective palynomorph is present, but was not encountered in the count. An ellipsis (...) indicates that the respective palynomorph is not represented. Full author citations are included for the taxa at and below species level.

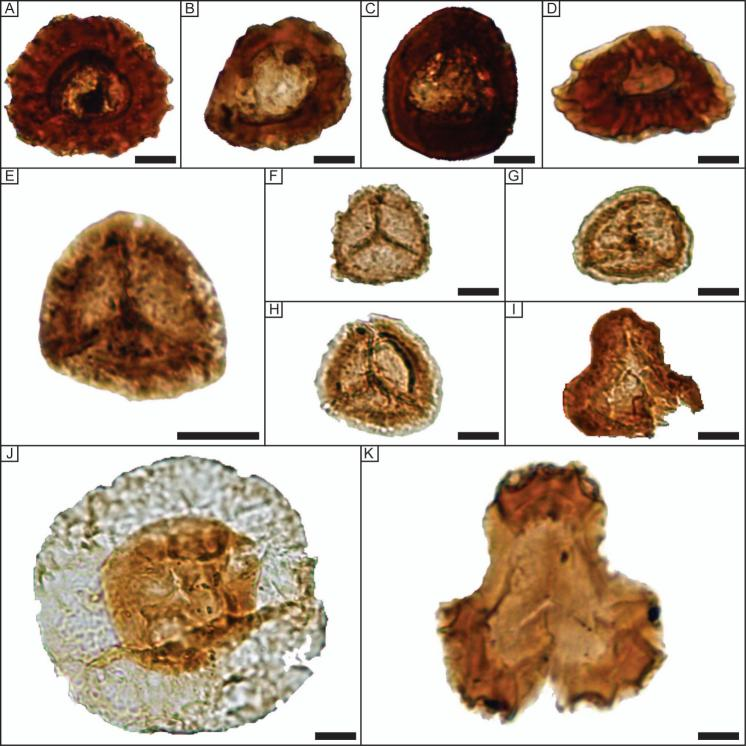


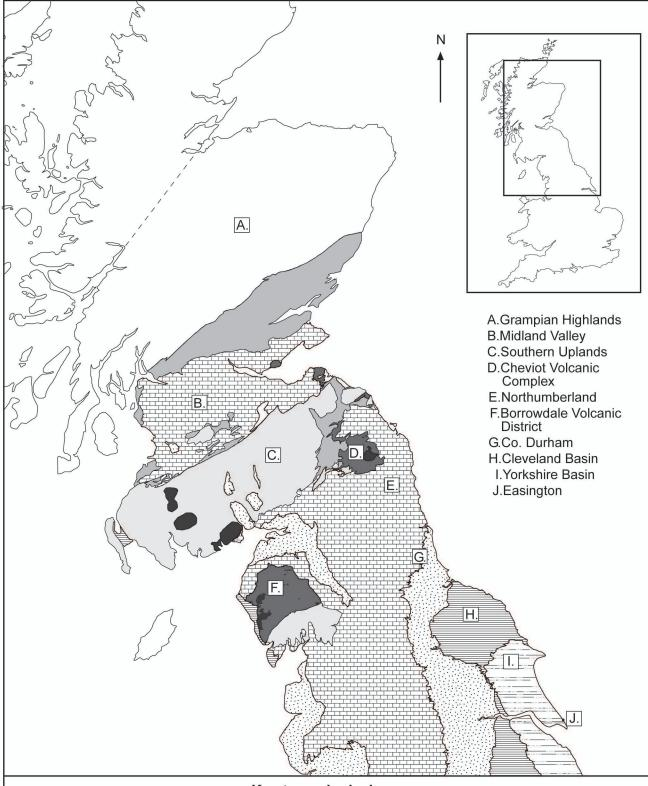






Sedimentary Crystalline



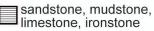


### Sedimentary lithologies

#### Cretaceous

chalk, flint, chert

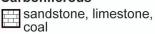
Jurassic



Permo-Triassic sandstone, limestone, evaporite

### Key to geological map

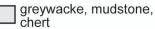
### Carboniferous



#### Devonian

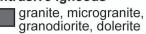
sandstone, conglomerate

#### Lower Palaeozoic



Crystalline lithologies

#### Intrusive igneous



#### Extrusive igneous

basalt, andesite, rhyolite, trachyte, felsite, ignimbrite

