- 1 U-Pb geochronology and global context of the Charnwood
- 2 Supergroup, UK: Constraints on the age of key Ediacaran
- 3 fossil assemblages.

4

- 5 Stephen R. Noble¹*, Daniel J. Condon¹, John N. Carney², Philip R. Wilby², Timothy C.
- 6 Pharaoh², and Trevor D. Ford³.
- 8 Geological Survey, Keyworth, Nottinghamshire, NG12 5GG, UK
- 9 ² British Geological Survey, Keyworth, Nottinghamshire, NG12 5GG, UK
- 10 ³ Department of Geology, University of Leicester, Leicester, LE1 7RH, UK

11

12 ABSTRACT

- 13 U-Pb (zircon) ages on key stratigraphic volcanic horizons within the ca. 3200 m thick
- 14 Ediacaran-age Charnian Supergroup provide an improved age model for the included
- Avalonian assemblage macrofossils, and hence, temporal constraints essential for
- intercomparisons of the Charnian fossils with other Ediacaran fossil assemblages globally.
- 17 The Ives Head Formation (Blackbrook Group), the oldest exposed part of the volcaniclastic
- 18 Charnian Supergroup of the late Neoproterozoic Avalonian volcanic arc system of southern
- Britain, contains a bedding plane with an impoverished assemblage of ivesheadiomorphs that
- is constrained to between ca. 611 Ma and 569.1 ± 0.9 Ma (total uncertainty). Higher diversity
- 21 biotas, including the holotypes of *Charnia*, *Charniodiscus* and *Bradgatia*, occupy the upper
- part of the volcaniclastic succession (Maplewell Group) and are dated at 561.9 ± 0.9 Ma
- 23 (total uncertainty) and younger by zircons interpreted as coeval with eruption and deposition
- of the Park Breccia, Bradgate Formation. An ashy volcanic-pebble conglomerate in the
- 25 Hanging Rocks Formation at the very top of the supergroup yielded two U-Pb zircon

populations: an older detrital one at ca. 604 Ma, and a younger population at ca. 557 Ma that is interpreted as the approximate depositional age. The temporal association of the fossiliferous Charnwood Supergroup with comparable fossiliferous deepwater successions in Newfoundland, and the probable temporal overlap of the youngest Charnwood macrofossils with those from different paleoenvironmental settings such as the Ediacaran White Sea macrofossils, indicates a primary role for ecological sensitivity in determining the composition of these late Neoproterozoic communities.

Keywords: Ediacaran, Charnwood, geochronology, Avalonia, Neoproterozoic, CA-TIMS

INTRODUCTION

The appearance of diverse macroscopic organisms in the late Neoproterozoic Ediacaran Period was a seminal time in the evolution of benthic marine life (Narbonne, 2005). The multicellular macroscopic biota from this time records a major expansion in morphological complexity (Shen et al., 2008; Xiao and Laflamme, 2009; Erwin et al., 2011) and a phase of pronounced ecological innovation that includes development of epibenthic tiering (Clapham and Narbonne, 2002; Laflamme et al., 2012), motility (Jensen et al., 2005; Liu et al., 2010), biomineralization (Hofmann and Mountjoy, 2001) and predation (Hua et al., 2003). The timing of key biological events, however, is poorly constrained and their relationship (causal vs. consequential vs. incidental) to coeval changes in the physical and chemical environment (e.g. Halverson et al., 2005; Canfield et al., 2007) remain speculative (Hoffman et al., 1998; Runnegar, 2000; Narbonne, 2010). Uncertainty also exists regarding the nature and tempo of the initial diversification of the biota (Narbonne and Gehling, 2003) as well as its demise at or around the base of the Cambrian (Laflamme et al., 2013).

Much of this uncertainty reflects the absence of a robust temporal framework. There is
a dearth of precisely dated fossiliferous successions and biostratigraphic schemes for the
Ediacaran macro-biota have yet to be widely developed. The latter may be hampered by
purportedly high levels of endemism (e.g. Clapham et al., 2004) and long taxonomic ranges
(cf Liu et al. 2012). The Ediacara macro-biota is typically subdivided into three major
assemblages (Waggoner, 2003): Avalon, White Sea and Nama. Each assemblage is reported
to have a distinctive taxonomic composition and accompanying ecological complexity
(Laflamme et al., 2013), but there is debate regarding the extent to which they genuinely
reflect evolutionary change (Erwin et al., 2011; Narbonne et al., 2012), rather than
biogeographic provinciality (Waggoner, 2003; Meert and Lieberman, 2008), environmental
sensitivity (Grazhdankin, 2004; Gehling and Droser, 2013) or taphonomic variation
(Narbonne, 2005).
In this study, we contribute new high-precision geochronological constraints using
CA-ID-TIMS (chemical abrasion isotope dilution thermal ionization mass spectrometry) U-
Pb zircon dating for the fossiliferous Charnian Supergroup of Charnwood Forest,
Leicestershire, central England. These supersede two first-order SHRIMP (Sensitive High
Resolution Ion Microprobe) U-Pb dates (Compston et al., 2002). The Charnian succession
forms part of the classic Avalon Assemblage, which occupied deepwater niches on the peri-
Gondwanan Avalonian island arc and includes one of the oldest known macroscopic biotas
(Narbonne, 2005), with only the Lantian assemblage (Yuan et al., 2011) and pre-Marinoan
Trezona Formation possible sponge-grade organisms (Maloof et al., 2010) being potentially
older. Current understanding of the temporal range of the assemblage is largely based on
biotas preserved in Newfoundland that have been constrained to between ca. 578 and ca. 565
Ma and younger (Benus, 1988; Bowring in Schmitz, 2012). The lower age constraint was
obtained from only ca. 150 m above the stratigraphically lowest fossiliferous surface, within

ca. 3 Myrs of the termination of the mid-Ediacaran Gaskiers Glaciation, dated at 582.4 ± 0.5 Ma (Bowring in Schmitz, 2012; note ages and uncertainties used in the GTS 2012 are $\pm 2\sigma$ and exclude decay constant errors). It therefore provides good control on the local first appearance of the assemblage, which has been linked to a rise in oxygen in the deep ocean following deglaciation (Canfield et al., 2007). In contrast, the upper age provides little constraint on the assemblage's range, because the youngest known representatives lie ca. 1700 m stratigraphically above the highest dated surface. Our new data: 1) provide additional absolute constraint on the range of the classic Avalon Assemblage, 2) allow correlation of the Charnian and Newfoundland lithostratigraphic sections, 3) enhance the chronological framework for nascent biostratigraphic schemes (e.g. Liu et al., 2012) and proposed phylogenies (e.g. Brasier and Antcliffe, 2009), and 4) inform debate regarding the extent to which the composition of Ediacaran macro-biota communities record palaeoenvironmental setting rather than evolutionary change.

GEOLOGICAL SETTING

Stratigraphy and genesis of the Charnian Supergroup

The late Neoproterozoic strata of Charnwood Forest are exposed in a series of outcrops that occur over an approximately 7 km x 7 km area and that form inliers protruding through a cover of Triassic deposits (Watts, 1903). These Neoproterozoic strata occupy the core of a faulted anticline (Fig. 1) and have an estimated total exposed thickness of ca. 3200 meters. They collectively comprise the Charnian Supergroup and are subdivided into two groups: the Blackbrook Group and overlying Maplewell Group (Fig. 2). The succeeding Brand Group has previously been included within the Charnian Supergroup (Moseley and Ford, 1985), but it is now excluded based on the likely presence of an intervening unconformity (McIlroy et al., 1998). Much (if not all) of the Brand Group may be of Lower

Cambrian age, given the presence of *Teichichnus* burrows in the Swithland Formation near its base (Bland and Goldring, 1995).

100

101

102

103

104

105

106

107

108

109

110

111

112

113

114

115

116

117

118

119

120

121

122

123

124

The Charnian Supergroup is dominated by well-stratified volcaniclastic rocks and is generally considered to have been deposited in a deepwater setting, principally by gravity flow processes (Carney 1999). Field mapping and geochemical data (Pharaoh et al., 1987) suggest that much of the succession was sourced from contemporaneous volcanic centers, examples of which occupy the north-west of the inlier (see below). The Blackbrook Group is at least 1400 m thick and mainly consists of meter-scale beds of medium- to fine-grained, normally graded volcaniclastic sandstones (Fig. DR 1a-b), and parallel-laminated siltstones and mudstones. It is subdivided into the Ives Head Formation and the overlying Blackbrook Reservoir Formation, with their boundary taken as the top of the distinctive South Quarry Breccia Member, a slump breccia up to 35 m in thickness consisting of large contorted rafts of laminated mudstone set within a medium-grained sandstone matrix (Carney 2000a). Borehole core from Morley Quarry indicates that the stratigraphically lowermost exposed part of the Blackbrook Group is underlain by a further ca. 500 m of Charnian Supergroup volcaniclastic sedimentary rocks and ca. 300 m of porphyritic dacite lavas (Pharaoh and Evans, 1987). Basement to the Charnian Supergroup is not known from either surface exposures or boreholes.

The overlying Maplewell Group is ca. 1800 m thick. The base of the group is defined by the Benscliffe Breccia Member (Moseley and Ford, 1985), comprising up to 100 m of crudely stratified lithic lapilli tuffs and andesitic breccias composed of angular to subrounded blocks set within a coarse-grained, crystal-lithic matrix (Fig. DR 1c). It is interpreted as a long run-out, subaqueous, pyroclastic block flow (Carney 1999). The Beacon Hill and Bradgate formations dominate the Maplewell Group in the south and east of the inlier (Moseley and Ford, 1989), and mainly consist of decimeter-scale tabular beds of planar-

Coarser-grained lithologies are largely restricted to specific horizons within the Bradgate Formation, where they include massive, meter-scale beds of very coarse-grained sandstone. Tuffaceous beds, including probable primary water-lain ash-falls, are notably more abundant in the Beacon Hill Formation, where they form distinctive pale-weathering, siliceous horizons. The boundary between the Beacon Hill Formation and the succeeding Bradgate Formation is traditionally taken at the base of the Sliding Stone Slump Breccia Member (Moseley and Ford, 1985; 1989), which consists of 5.5 m or more of very coarse-grained, volcaniclastic sandstone containing large clasts and contorted rafts of mudstone and siltstone. However, in the stratigraphy presented here (Fig. 2), the boundary is lowered a few tens of meters to encompass a larger package of similar lithologies, including the Park Breccia (Worssam and Old, 1988), which record an interval of repeated major subaqueous debris-

laminated mudstone and siltstone, and subordinate normally graded, fine-grained sandstone.

flow events (Sutherland et al., 1994).

In the north-west of the inlier, the Beacon Hill Formation merges with (and is replaced by) the Charnwood Lodge Volcanic Formation (Fig. 1). This unit consists of ca.

1000 m of bouldery volcanic breccias and lithic lapilli tuffs, and is interpreted as the product of repeated subaqueous pyroclastic block flows derived from dome-collapse events (Carney, 1999; 2000b). It forms an apron around the Bardon Hill and Whitwick volcanic complexes (Fig. 1), which comprise suites of massive and brecciated, fine-grained, dacitic and andesitic rocks. These likely include both high level intrusions and extrusive volcanic rocks (Moseley and Ford, 1985; Worssam and Old, 1988; Le Bas, 1996).

The Bradgate Formation is succeeded by the Hanging Rocks Formation, which constitutes the uppermost division of the Charnian Supergroup. It consists of ca. 20 m of matrix-supported, fine- to medium-grained conglomerates and interbedded medium-grained sandstones and subordinate tuffaceous siltstones, overlain by ca. 30 m of red-purple,

tuffaceous pelites and greywacke sandstones (McIlroy et al., 1998). The conglomerates record a significant change in sedimentary regime, and include exotic pebbles that are petrographically distinct from the rest of the Charnian sequence (see Carney, 2000c), such as single or aggregated crystals of quartz and K-feldspar. The lower and upper boundaries of the Hanging Rocks Formation are not well exposed, prompting debate about which represents the local Precambrian/Cambrian boundary (e.g. Moseley and Ford, 1985; McIlroy et al., 1998; Boynton and Moseley, 1999).

The Charnian Supergroup is intruded by two suites of diorites that record the terminal phase of Charnian magmatism. The North Charnwood Diorites are medium- to coarsegrained and form sub-vertical sheets up to 60 m thick within the Blackbrook Reservoir and Beacon Hill formations. The South Charnwood Diorites are coarser-grained, have a granophyric texture, and form much more substantial, broadly concordant bodies. These intrusions are less sheared than the North Charnwood Diorites (Worssam and Old, 1988) and truncate flexures within the hosting Bradgate Formation (Carney and Pharaoh, 2000b), implying that they represent the youngest magmatic phase in the inlier.

The degree to which the rocks are comprised of two or more of pyroclastic, epiclastic or holoclastic components is critically important to the interpretation of the ages of the zircons for the Charnian Supergroup. Establishing with confidence an epiclastic versus pyroclastic origin for the volcaniclastic zircons from a particular sedimentary horizon will result in the associated U-Pb isotope data being interpreted as maximum versus depositional or near-depositional ages for both that horizon and its associated fossils. For the stratiform rocks of the Blackbrook and Maplewell groups sampled here (excepting the Hanging Rocks Formation), it is noteworthy that the overwhelmingly dominant granular components (Figures DR 1, a-d) are angular to subrounded lithic grains of microcrystalline andesite and dacite, together with euhedral to fragmented and sharply angular crystals of quartz and plagioclase.

This textural evidence, although not definitive, supports a volcanic pyroclastic ± epiclastic origin. Furthermore, in some Charnwood finer-grained tuffaceous rocks there are relicts of volcanic glass shards preserved, despite the overprinting Phanerozoic low-grade metamorphism affecting the rocks.

175

176

177

178

179

180

181

182

183

184

185

186

187

188

189

190

191

192

193

194

195

196

197

198

199

Within the Maplewell group, particularly for the Charnwood Lodge and Beacon Hill Formations, there is a spatial association of andesitic to dacitic breccias through to finegrained water-lain tuffs, the latter commonly containing devitrified glass shards now composed of microcrystalline aggregates preserving the original shard morphology (Fig 3 ab). Based on the presence of these glass shards and their unabraded condition, a pyroclastic origin is suggested for at least some of the grains in the tuffaceous units. Additionally, although the lithic volcanic grains mostly lack vesicular or shardic textures, this does not rule out their ultimate pyroclastic origin since 'dense' lithic material is a typical product of domecollapse events (Stix, 1991), a style of volcanism inferred for the NW Charnwood Forest volcanic complexes (Carney, 2000a). Following the argument that at least some of the volcaniclastic components of the Maplewell group rocks can be assigned a pyroclastic origin, the zircons present also potentially reflect pyroclastic and epiclastic contributions. The presence of zircons that are pyroclastic in origin would be supported by observing an upwardly younging chronostratigraphy as defined by the youngest zircons dated at each sampled location. In this instance the age defined by these zircons would be, or would closely approximate, the age of the fossils at those stratigraphic levels.

The Hanging Rocks Formation is distinct from the underlying Maplewell Group rocks in that it contains a clearly holoclastic detrital component, in addition to volcanic epiclastic and pyroclastic constituents, in the form of rounded pebbles of composition distinct (e.g. quartz + K-feldspar) from any other exposed Charnwood rocks (Carney, 2000c; see also DR Fig. 4). Evidence for a pyroclastic component is provided by the occurrence of glass shards,

similar to those noted in the underlying Beacon Hill tuffaceous rocks, in tuffaceous interbeds in the upper part of the Hanging Rocks Formation exposures (Worssam and Old, 1988; McIlroy et al., 1998). The presence of these potentially pyroclastic grains accompanied by abundant microcrystalline andesitic grains, and being overlain by the Cambrian Brand Formation, is consistent with the notion that the Hanging Rocks Formation is related to the waning stages of Precambrian volcanism at Charnwood. Zircons recovered from the Hanging Rocks Formation would thus be expected to represent contributions from a variety of proximal and distal sources based on the observed range of detrital material, with the youngest zircon grains possibly being pyroclastic and derived from the same volcanic centers as the other underlying Maplewell Group rocks.

The identification of a pyroclastic component in the rocks of the Blackbrook Group is more problematic than with the Maplewell Group rocks. Only the Ives Head Formation was investigated here, with the overlying Blackbrook Reservoir Formation remaining to be investigated, and so only an incomplete assessment can be made. As the Ives Head Formation turbiditic volcaniclastic sandstones through to siltstones are comprised of monomict microcrystalline andesitic to dacitic grains, they are similar to many Maplewell Group volcaniclastic rocks. In contrast to the Maplewell Group rocks, however, a link to a volcanic center based on the exposed geology cannot be made as clearly for the Ives Head Formation. In addition, tuffaceous strata have not thus far been found that might supply evidence of primary pyroclastic grains, and neither are there proximal facies coarse-grained volcanic fragmental rocks present.

This monomict nature is consistent with the criteria of Stix (1991) for primary 'mass flows of pyroclastic debris'. There are slight variations in degree of crystallinity and angularity between grains and these differences, together with the observed stacking of some turbidites into sequences of a few to several meters thickness, rather than in single very thick

units, may suggest a secondary origin (Cas and Wright, 1991; Schneider et al., 2001; Stix, 1991). Such secondary turbidites need not be necessarily synchronous with an explosive eruption but could result from slumping of previously accumulated pyroclastic material (Stix, 1991) akin to recently described deep-water deposits surrounding Montserrat (Trofimovs et al., 2006).

Although a close link to pyroclastic activity is possible given the monomict character of the grains, a clear differentiation of epiclastic and pyroclastic origin based on petrography is not possible. The only diagnostic criterion available to this study is limited to observations of the degree of angularity of the andesite-dacite fragments, and so because of this limitation, it could be argued as effectively that these rocks are epiclastic volcaniclastic rocks. The unaltered and in some cases highly angular state of the grains is consistent with derivation by erosion of a volcanic arc with little or no chemical weathering and short transport distances from volcanic hinterland to basin. There is an indeterminate lag time between volcanism and sedimentary deposition in this case. The above are consistent with some microcrystalline andesite-dacite grains exhibiting a degree of rounding and that the Ives Head Formation turbidites are observed in isolation from other types of volcaniclastic rocks. Therefore, due to the uncertainty in ascribing pyroclastic versus epiclastic origins to any of the volcaniclastic materials in the Blackbrook Group, the interpretation here of the zircon ages is that the youngest zircon grain dated is representative of a maximum age estimate of these sedimentary units.

Pharaoh et al. (1987) report geochemical data for intrusive and volcaniclastic rocks in the succession and propose a general geological setting for the supergroup as a whole. They interpret major element and selected trace element compositions of andesites and dacites from the Whitwick and Bardon Hill volcanic complexes (Fig. 1) as indicative of calcalkaline, volcanic arc-type magmatism along a convergent plate boundary. Integration of

additional geochemical and field data led Carney (2000b) and Carney and Pharaoh (2000a) to further suggest that these volcanic complexes represent the roots of subvolcanic intrusions and domes whose composition is close to that of the Charnian parental magmas. Of note are the low concentrations of high field strength elements (HFSE) of these rocks (e.g. Zr ~45-80 ppm; see DR section 4), a feature shared by Maplewell Group volcaniclastic strata below the Hanging Rocks Formation. In contrast, the few available analyses for the Blackbrook Group indicate, on average, significantly higher Zr (~100-200 ppm; Pharaoh and Evans, 1987). Overall, Pharaoh et al. (1987) suggest derivation of the Charnian Supergroup from primitive, relatively unfractionated magmas generated within a volcanic arc that was located on oceanic crust or highly attenuated, immature continental crust. The spatially related South Charnwood Diorite intrusions were emplaced into the Maplewell Group and have similarly low Zr contents (~60-110 ppm), but belong to the high-K calc-alkaline series. Their composition suggests that the volcanic arc, to which the Charnwood Supergroup is related, had achieved greater maturity in its later stages and was floored by thickened crust (Noble et al., 1993).

Paleontology of the Charnian Supergroup

Precambrian fossils from Charnwood Forest were first documented as early as 1848, and played a key role in demonstrating the Precambrian age of the Australian Ediacara biota and other Neoproterozoic macro-biotas worldwide (see Howe et al., 2012, and references therein). More than a dozen fossiliferous bedding planes are known in Charnwood, ranging from the middle part of the Ives Head Formation through to the upper part of the Bradgate Formation. Their stratigraphic distribution is conspicuously uneven: there are particular concentrations around the level of the Sliding Stone Slump Breccia and the upper part of the Bradgate Formation (Fig. 2). The degree to which this distribution records a primary

paleoenvironmental signal or some secondary effect(s) (e.g. taphonomic, structural, outcrop area) is currently uncertain.

The Charnian biotas (Fig. 4) have been divided into two informal assemblages (Wilby et al., 2011). The so-called Lubcloud Assemblage is restricted to a single bedding plane surface in the Ives Head Formation, close to the base of the exposed succession. It hosts a collection of at least 16 moderately high epirelief impressions, each with a broadly circular or oval outline and a relatively simple, irregular or lobate, internal architecture. These fossils were originally assigned to 3 new genera (*Blackbrookia*, *Ivesheadia*, *Shepshedia*, Boynton and Ford, 1995), but most workers now consider them to be preservational variants (i.e. taphomorphs) of other taxa (though see Laflamme et al., 2011), and collectively refer to them as ivesheadiomorphs (Liu et al., 2011; Wilby et al., 2011). Their affinities remain unclear and, consequently, distinction of the Lubcloud Assemblage may be taphonomic.

The Mercian Assemblage encompasses fossiliferous horizons within the Beacon Hill and Bradgate formations (Fig. 2). In most cases, these are dominated by rangeomorphs, a high-order clade of uncertain affinity that is characterized by fronds with a pseudofractal architecture (Narbonne, 2004; Brasier et al., 2012). Fronds of *Charniodiscus*, considered by Xiao and Laflamme (2009) and Erwin et al. (2011) to be a member of the equally enigmatic Arboreomorpha, or the "Frondomorpha" of Grazhdankin et al. (2011), also form an important contingent on several surfaces, and the discoidal holdfasts (*Aspidella*) of both groups of fronds are ubiquitous. In all cases, the fossils are preserved as low epirelief impressions and retain sub-millimetric detail. Currently, the oldest-known representative of the Mercian Assemblage is a single *Aspidella* disc in the middle of the Beacon Hill Formation, ca. 2000 m stratigraphically above the Lubcloud Assemblage.

The Mercian Assemblage has yielded the type specimens of several important

Ediacaran taxa, most notably *Charnia masoni*, *Charniodiscus concentricus* and *Bradgatia*

linfordensis (Ford, 1958; Boynton and Ford, 1995). Recent work has shown that these form part of high diversity and high density communities, preserved *en masse* and *in situ* beneath event beds (Wilby et al., 2011). The composition of the communities most closely resembles those of the Avalonian assemblages in Newfoundland (e.g. see Hofmann et al., 2008; Liu et al., 2012), which are broadly coeval and occupied comparable deepwater settings (Wood et al., 2003). A number of taxa are shared in common (e.g. Charnia, Charniodiscus, Bradgatia, *Primocandelabrum*), but both regions also host a substantial number of apparently endemic forms. Notable is the contrast in abundance of prostrate/reclining taxa (e.g. Fractofusus, Hapsidophyllas, Pectinifrons), which are abundant in the Newfoundland biotas but seemingly absent in the Charnian ones, implying that the communities had profoundly different structures (Wilby et al., 2011).

310

311

312

313

314

315

317

318

319

321

322

323

299

300

301

302

303

304

305

306

307

308

309

Regional setting and previous geochronology

Together with other late Neoproterozoic sequences in southern Britain (e.g. Tucker and Pharaoh, 1991), the Charnian Supergroup represents the local products of the eastern sector of the 'Avalonian' volcanic arc (Gibbons and Horak, 1996; O'Brien et al., 1996; Nance et al., 2008). In southern Britain, these East Avalonian rocks and recently recognized Meguma 316 Terrane rocks in N Wales (Waldron et al., 2011) form a collage of tectonically bounded 'terranes' (Fig. 1, inset), each with a distinct tectonostratigraphic succession. Charnwood Forest forms part of the Charnwood Terrane, bounded to the east by the entirely concealed Fenland Terrane (Noble et al., 1993; Pharaoh and Carney, 2000), and to the west by the 320 Wrekin Terrane of the Welsh Borders; the Cymru and Monian Terranes lie farther to the west beneath Wales.

Three periods of magmatism can be distinguished. The earliest period, dated at ca. 710-675 Ma, is recorded by rocks of the Wrekin Terrane, which encompass the Stanner

Hanter and Malvern complexes (Strachan et al., 2007; Schofield et al., 2010). This was followed by a moderately high-grade metamorphic episode at ca. 665-650 Ma, affecting both the Wrekin Terrane and Monian Terrane of Anglesey, and broadly coeval with the 'Avalonian-Cadomian' orogenesis (Strachan et al., 1996; Strachan et al., 2007). The next significant magmatic pulse occurred ca. 620-600 Ma and is principally recorded in the Monian and Cymru terranes (Tucker and Pharaoh, 1991; Compston et al., 2002; Schofield et al., 2008), though felsic tuffs in the Oxendon, Orton and Glinton boreholes to the southeast of Charnwood Forest (Fig. 1 inset) suggest contemporary magmatic activity in the Fenland Terrane (Noble et al., 1993). Granophyric diorites of the Caldecote Volcanic Formation at Nuneaton, part of the Charnwood Terrane, are dated at 603 ± 2 Ma (Tucker and Pharaoh, 1991).

The youngest episode of East Avalonian magmatism, between ca. 572 and 556 Ma, is

The youngest episode of East Avalonian magmatism, between ca. 572 and 556 Ma, is recorded in the Cymru and Wrekin terranes. It is constrained in the Cymru Terrane by tuffs in the Arfon Group (Compston et al., 2002), and in the Wrekin Terrane by Uriconian volcanic rocks (rhyolite lavas) and the Ercall granophyre (Tucker and Pharaoh, 1991), bentonites and tuffs in the Longmyndian Supergroup (Compston et al., 2002), and rhyolitic tuffs of the Warren House Formation (Tucker and Pharaoh, 1991; Brasier, 2009).

SHRIMP zircon U-Pb dates for two stratigraphic levels within the Maplewell Group indicate that magmatism in the Charnwood Supergroup was coincident with this youngest Avalonian episode (Compston et al., 2002). The interpretation of the SHRIMP U-Pb data is reliant upon assumptions in converting relatively imprecise U-Pb data points (typical 206 Pb/ 238 U 2 sigma age uncertainties of ≥2%) into a more precise interpreted date (see review by Condon and Bowring, 2011). Notwithstanding these caveats, age probability density plots for the Park Breccia Member (Fig. 5), a unit at the base of the Bradgate Formation, reveal a prominent ca. 540-580 Ma peak, a subordinate ca. 600-640 Ma peak, and minor amounts of

older material. In detail, the 540-580 Ma peak has three maxima corresponding to mixture-modeled ages of 548.7 ± 1.7 Ma, 559.3 ± 1.9 Ma, and 573.2 ± 1.0 Ma. The 559.3 ± 1.9 Ma date was interpreted as the true depositional age, on the basis of it being broadly within the then understood age range for other localities containing frondose Ediacaran macro-fossils. Compston et al. (2002) also investigated a 'tuff' from Bardon Hill Quarry, which gave a prominent asymmetric peak at 590.5 ± 1.6 Ma, with a small subsidiary peak at 566.1 ± 3.1 Ma, the latter interpreted as dating the time of volcanic eruption. These SHRIMP data provide some useful first-order age constraints for the Charnian Supergroup, but a more precise geochronology provided by CA-ID-TIMS analysis is needed in order to more accurately understand the global context of the biotas.

Final magmatic cessation was diachronous across Avalonia from ca. 600 Ma to 540 Ma (Nance et al., 2008), with magmatism in the part of East Avalonia now represented in southern Britain ending at ca. 560-555 Ma (Pharaoh and Carney, 2000). During or soon after that time, the arc associated with the Charnian Supergroup was tectonically juxtaposed with other volcanic arcs, marginal basins and intra-arc basins, thus forming the Avalonian Superterrane (Gibbons, 1990). Erosion and/or subsidence of the consolidated Avalonian landmass was followed by a significant Cambrian transgression of the Iapetus Ocean (Brasier, 1980). Provenance studies on the Lower Cambrian Wrekin Quartzite (Murphy et al., 2004) show that the U-Pb ages of detrital zircon grains fall into three groupings that broadly reflect the main phases of local Avalonian magmatism outlined above, these being at: 672 ± 9 to 651 ± 10 Ma, 628 ± 7 to 598 ± 6 Ma, and 564 ± 5 to 534 ± 8 Ma. Single zircon grains at 715 Ma and in the ranges 1036-1539 Ma, together with one Palaeoproterozoic (1.7 Ga) and one Archaean (ca. 3 Ga) zircon, were also recorded.

U-Pb GEOCHRONOLOGY

Seventeen horizons within the Charnian Supergroup were sampled, and 8 sample sites yielded zircon grains suitable for geochronology (Fig. 1). These span the full stratigraphic succession and include the key lithostratigraphic boundaries and principal fossil occurrences (Fig. 2). The South Charnwood Diorite intrusions were also sampled in order to constrain the youngest possible depositional age for the bulk of the succession, but no suitable zircons were recovered.

Analytical Methods

Full details of the analytical techniques employed are given in the online supplemental material¹. In brief, annealed zircons were mounted in epoxy (Mattinson, 2005), CL imaged, and analysed by laser ablation multicollector inductively coupled mass spectrometer (LA-MC-ICP-MS) (Horstwood et al., 2003). Chemically abraded zircons (12 hr at 180° C) were analysed by ID-TIMS. This process serves to eliminate Pb-loss as well as to remove potentially high common Pb domains within the crystals, such as the large melt inclusions that occupy the central portions of many grains analysed in this study. The accuracy of the ID-TIMS ²³⁸U/²⁰⁶Pb dates presented herein is controlled by the gravimetric calibration of the EARTHTIME U-Pb tracer (ET535), the determination of the ²³⁸U decay constant, and the present day ²³⁸U/²³⁵U (Jaffey et al., 1971; Condon et al., 2007, Hiess et al., 2012). Age uncertainties are presented as ± (X,Y,Z), where X is the uncertainty arising solely from internal or analytical uncertainty, Y includes X and the tracer calibration uncertainty, and Z includes Y and the ²³⁸U decay constant uncertainty.

Results

Summary sample details and their geological contexts are provided in Table 1. Detailed field and petrographic descriptions, SEM catholdoluminescence images of typical zircon grains (Fig. DR 2), calculation of LA-ICP-MS ages, concordia plots (Figs. DR 3 and 4) and tables of U-Pb data (Tables DR 1 and 2) are given in the online Data Repository. The most salient aspects of the geology and results of the LA-ICP-MS and CA-ID-TIMS dating are summarized below and are illustrated in figures 5 and 6.

Ives Head Formation (Blackbrook Group): Samples JNC 916, 836, 917

Samples JNC 916 and JNC 836 were collected from rocks occupying stratigraphic positions within ca. 500 m of the lowest exposed part of the Charnian Supergroup and comprise normally graded volcaniclastic sandstones. Sample JNC 916 was collected at Morley Quarry just above the exposed base of the Ives Head Formation from a several meters-thick succession of volcaniclastic sandstones, siltstones and mudstones. JNC 836 was taken from 1.5 m below the bedding plane containing the Lubcloud Assemblage at the eponymous Ives Head locality (Boynton and Ford, 1995). JNC 917 is from the type locality of the South Quarry Breccia Member (Moseley and Ford, 1985; Carney, 2000a), which defines the top of the Ives Head Formation, and is representative of the coarser-grained breccia facies.

Zircons from all three samples have a virtually identical morphology. The vast majority (~99%) are sharply facetted elongate crystals with pristine surfaces, suggesting minimal sedimentary abrasion. They have well-developed oscillatory zoning and typically contain melt inclusions (Fig. DR 2a-f). Colorless mineral inclusions are also present in many grains, as are inherited cores in some grains. Petrographic examination of the host samples shows that these zircons occur in the volcaniclastic matrix and, at least in JNC 836 (Fig. DR 1a), also within volcanic lithic fragments. A trace proportion of zircons, distinct from the

dominant population, are slightly- to well-rounded, suggesting sedimentary abrasion or magmatic resorption (Fig. DR 2h).

LA-ICPMS U-Pb data obtained for JNC 836 and 917 show that the majority of zircons with <5% discordance define single ca. 600 Ma populations with indistinguishable 206 Pb/ 238 U ages of 611 +2/-4 Ma and 611 ± 2 Ma (as calculated using TuffZirc; Ludwig, 2003; Ludwig and Mundil, 2002), respectively (Fig. 6). JNC 836 zircons additionally record older dates of 630 ± 12 Ma, 703 ± 14 Ma, 1045 ± 18 Ma, 1228 ± 20 Ma and 1484 ± 29 Ma. These dates constrain the ages of inherited cores based on textures in ablated grains (Fig. DR 2g), or possibly where mixtures of core and rim zircon material may have been accidentally ablated, although the latter was unlikely given the consistency of isotope ratios observed throughout the ablation periods for all analysed grains.

CA-ID-TIMS data corroborate and refine the LA-ICPMS results, with concordant data sets for JNC 916, 836 and 917 revealing an age range within samples from ca. 620 to ca. 611 Ma. Separate from this main group are two slightly older zircons with $^{206}\text{U}/^{238}\text{U}$ ages of ca. 622 Ma. The youngest grains from each of the 3 samples overlap within error between 611.3 \pm (0.6, 0.8, 1.1) Ma and 612.3 \pm (0.7, 0.9, 1.1) Ma. A maximum age for these rocks of 611 Ma is assigned on the basis of these youngest zircons due to the lack of definitive evidence that these grains are true pyroclastic zircons.

Beacon Hill Formation (Maplewell Group): Samples JNC 918, 907, 911

Three locations in the Beacon Hill Formation provided zircon-bearing samples whose results are presented here. The lowermost sample (JNC 918) is from the type locality (at "Pillar rock", see Moseley and Ford, 1985) of the Benscliffe Breccia Member at the base of the Beacon Hill Formation, and consists of an andesite breccia with a coarse crystal-lithic matrix (Carney, 1999). Zircons from sample JNC 918 are mostly stubby, colorless and sharply

faceted, and they typically contain prominent melt inclusions. LA-ICPMS data show that the zircon population from this horizon differs significantly from the underlying Blackbrook Group due to the presence of a <600 Ma zircon component. Population unmixing calculations for <10% discordant data yields two main age components at 600 ± 2 Ma and 569 ± 7 Ma. CA-ID-TIMS analysis of the youngest grains identified by LA-ICPMS, together with additional grains prepared solely for CA-ID-TIMS, confirm <600 Ma ages (Fig. 6); 2 out of 12 analyses are concordant and give a 206 U/ 238 U age of $569.1 \pm (0.5, 0.7, 0.9)$ Ma. The rest of the CA-ID-TIMS ages range from 618-611 Ma, which overlaps within error that of the samples from the underlying Blackbrook Group.

Sample JNC 907 was collected from Bardon Hill Quarry from the same general locality as the 'tuff' sample CH8 of Compston et al. (2002), ostensibly from the Bardon Hill Volcanic Complex, but from 'bedded volcanic rocks'. Close re-examination of the field relationships during this study indicate these 'bedded volcanics' are well-stratified volcaniclastic strata faulted against the Bardon Hill Volcanic Complex *sensu stricto*. Carney and Pharaoh (2000a) originally considered these strata to be part of the Bradgate Formation; however, the 566.1 ± 3.1 Ma age of Compston et al's (2002) CH8 sample is significantly older than their age for the Park Breccia (CH2, 559.3 ± 2.0 Ma) at the base of the Bradgate Formation, suggesting contemporaneity with a level in the underlying Beacon Hill Formation instead.

JNC 907 comprises normally graded volcaniclastic sandstones and siltstones.

Petrographic examination of the coarser material shows angular quartz and plagioclase crystal fragments typical of other Charnian volcaniclastic rocks, together with tightly packed, sub-rounded to highly angular lithic fragments of varied lithology, including glassy, oxidised and locally shardic andesite, and andesite with textures ranging between aphanitic, microgranular and fluxional/intergranular. Most of the recovered zircons have morphologies

and internal features similar to those in JNC 918. A minor proportion of the total amount of zircon recovered are grains with abraded, rounded surfaces. CA-ID-TIMS data were obtained for 5 euhedral and apparently unabraded grains, one of which has a 206 Pb/ 238 U age of 614.5 \pm 0.6 Ma, while the other four had 206 Pb/ 238 U ages of ca. 567-565 Ma. The age of JNC 907 is interpreted here to be 565.2 \pm (0.3, 0.7, 0.9) Ma, based on the 206 Pb/ 238 U ages of two overlapping and concordant analyses; this confirms and refines the Compston et al. (2002) age of 566.1 \pm 3.1 Ma.

Sample JNC 911 is from the summit of Beacon Hill, where *Aspidella* has been found (Fig. 4f), lying approximately in the middle of the Beacon Hill Formation. It is a vitric tuff (Carney, 2000d) that contains abundant zircons that are morphologically similar to those recovered from JNC 918. Given their lack of surface abrasion, the grains are interpreted to be proximally derived. Only ca. 600 Ma grains were encountered, with CA-ID-TIMS data on 4 grains giving a ²⁰⁶Pb/²³⁸U age range of 614.7 – 611.6 Ma.

Park Breccia, Bradgate Formation (Maplewell Group): Sample JNC 912

Sample JNC 912 is from the same location that Compston et al. (2002) collected their sample (CH2) of the Park Breccia, allowing the base of the Bradgate Formation to be dated. The Park Breccia occupies a stratigraphic position a few to several meters below one of the key fossil assemblages (Memorial Crags, Bradgate Park, Wilby et al., 2011). JNC 912 is a poorly sorted volcaniclastic sandstone containing centimeter-sized slivers of mudstone and siltstone. Its matrix is comprised of andesitic grains showing a range of textures between aphanitic, microgranular and intergranular (Fig. DR 1d). The zircons are stubby, colorless and sharply facetted and as with similar zircons from the underlying Beacon Hill Formation, they typically contain prominent melt inclusions. CA-ID-TIMS analysis reveals the presence of two zircon populations. The older population has an average ²⁰⁶Pb/²³⁸U age of 613.5 ± 3.4

Ma, which lies within the age range of the main zircon population in the Ives Head Formation (Fig. 6). The younger zircons, however, are concordant with a $^{206}\text{Pb}/^{238}\text{U}$ age of $561.9 \pm (0.3, 0.7, 0.9)$ Ma (n = 7) which is interpreted here as the deposition age based on the presence of volcanic glass preserved in tuffaceous rocks exposed in other parts of the Bradgate Formation. These zircons were processed using the EARTHTIME tracer and supercede the previously reported CA-ID-TIMS data (concordia age = 563.9 ± 1.9 Ma, analytical uncertainty only; n = 4) that employed the Tom Krogh Carnegie $^{205}\text{Pb}/^{235}\text{U}$ tracer formerly used at NIGL (Carney and Noble, 2007; Wilby et al., 2011).

Hanging Rocks Formation (Maplewell Group): Sample JNC 846

Sample JNC 846, from the type locality of the Hanging Rocks Formation (Carney, 2000c) and stratigraphically at the top of the Maplewell Group, is a poorly sorted micaceous sandstone containing well-rounded granules (Fig. DR 1e) and small pebbles (e.g. Carney, 1999), as well as elongate siltstone clasts. The pebbles and granules are mainly of volcanic origin, and include microcrystalline andesite and dacite, but meta-quartzite and perthitic alkali feldspar are also present. The sample yielded a varied zircon population, including sharply facetted grains that are morphologically akin to those in the underlying units, as well as well-rounded detrital grains (DR Fig 20-p). U-Pb ages derived from the LA-ICPMS data concentrate in the range 750-550 Ma, with older grains at 1176 ± 36 Ma, 2076 ± 55 Ma and 2597 ± 76 Ma. Within the ca. 750-550 Ma range there are probability density peaks and isolated concordant analyses at 729 ± 9 Ma (n = 3), 673 ± 19 Ma (n = 1), 608 ± 2 Ma (n = 43) and 562 ± 6 Ma (n = 5). A mean 206 Pb/ 238 U age of 556.4 ± 6.4 Ma is obtained for the <10% discordant youngest grains (n = 4), whose age is distinctly separate from the ca. 600 Ma grains; this overlaps within uncertainty with the Park Breccia age.

DISCUSSION

521

522

523

524

525

526

527

528

529

530

531

532

533

534

535

536

537

538

539

540

541

542

543

544

545

The age of the Charnian Supergroup

The zircon ages must be interpreted within the context of the petrogenetic and subsequent depositional history of the rocks. With respect to the Ives Head Formation, the youngest zircon analysis obtained is $611.3 \pm (0.6, 0.8, 1.1)$ Ma (JNC 917). Similar overlapping dates were obtained for all other stratigraphic levels within the Blackbrook Group. This feature, coupled with an inability to unambiguously identify pyroclastic material based on the parts of the Blackbrook Group examined in this study, coupled with the obviously resedimented (volcaniclastic) character of the succession, means that the dates are best regarded as maximum depositional ages. The lack of constraint on the time elapsed between primary eruption of the grains and their subsequent remobilization and deposition as turbidites prevents a more definitive age assignment. Noteworthy is the apparent complete absence of any <570 Ma zircons in these rocks, which stands in stark contrast to their presence in all but one of the productive samples from the overlying Maplewell Group. Given the total number of grains examined by LA-ICPMS (n = 133) and CA-ID-TIMS (n = 32) for the Blackbrook Group, any such zircons should have been detected if they were present. At the very least, a minimum age for the Blackbrook Group of ≥ 569 Ma can be assigned based on the age of the youngest, likely syn-depositional, zircons in the Benscliffe Breccia Member at the base of the overlying Maplewell Group (JNC 918).

These new U-Pb data provide broad age constraints for the ivesheadiamorph fossils preserved at Ives Head (Lubcloud Assemblage of Wilby et al., 2011) and that this assemblage must be younger than 611 Ma and older than 569 Ma. Providing tighter depositional age constraints is not possible at this point. Although the overall petrographic character of these volcaniclastic rocks is consistent with them being a primary mass flow of pyroclastic debris further evidence is needed to link such strata directly to eruptive events. Only the discovery

of datable horizons within the Ives Head Formation that can be unambiguously linked to a short-lived geological event, e.g. a volcanic ash bed, will lead to improvements in this chronology. Despite intensive efforts, no suitable horizons have been identified thus far. Nevertheless, the scale of the stratigraphic interval (ca. 1000 m, compacted) separating the Lubcloud Assemblage from the Benscliffe Breccia Member suggests that the assemblage is considerably older than 569 Ma.

Interpretation of the geochronological data for the Maplewell Group is more straightforward. Pyroclastic grains in the form of unabraded volcanic glass shards are present in many of the tuffaceous horizons in both the Beacon Hill and Bradgate Formations, as noted above. Although the dated rocks are not all necessarily primary pyroclastic deposits, their sedimentology, geological relationships and the overall upward – younging trend of their zircon ages suggest that their deposition was penecontemporaneous with local volcanism. The earliest demonstrable volcanism in the group is given by the Benscliffe Breccia Member (JNC 918) at the base of the Beacon Hill Formation, dated at $569.1 \pm (0.5, 0.7, 0.94)$ Ma on the basis of the two youngest CA-ID-TIMS analyses and the lateral association with very coarse-grained andesite volcanic breccias of the Charnwood Lodge Formation. Additional constraint on the age of this formation is given by the volcaniclastic sequence in the Bardon Hill Quarry (JNC 907), dated at $565.2 \pm (0.3, 0.7, 0.9)$ Ma (cf 566.1 ± 3.1 Ma, Compston et al., 2002).

The CA-ID-TIMS age of $561.9 \pm (0.3, 0.7, 0.9)$ Ma for the Park Breccia at the base of the Bradgate Formation (JNC 912) is within uncertainty of the 559.3 ± 1.9 Ma date of Compston et al. (2002), the latter being partly based on correlation with the dated fossiliferous horizons at Mistaken Point (Benus, 1988). The refined age provided by the CA-ID-TIMS data is consistent with the stratigraphically higher position of the Park Breccia relative to the Benscliffe Breccia Member (Fig. 2). Using the new ages of the Park Breccia

and the Benscliffe Breccia Member it is possible to derive an estimate of the average rate of accumulation for the Beacon Hill Formation (compacted) and, consequently, an age estimate for included fossiliferous horizons. In the eastern part of the inlier, the formation is ca. 1440 m thick, thus giving a deposition rate of about 200 m/Myr.

571

572

573

574

575

576

577

578

579

580

581

582

583

584

585

586

587

588

589

590

591

592

593

594

595

Age constraints for the uppermost part of the Charnian Supergroup are provided by the LA-ICPMS data for the Hanging Rocks Formation (JNC 846) whose age and relationship to underlying and overlying units had previously been uncertain. A late Neoproterozoic depositional age for this formation is supported by overlapping <5% discordant zircons at 556.6 ± 6.4 Ma, with no zircons younger than about 550 Ma. This preliminary age is broadly supported by the apparent absence of pebbles of the distinctively granophyric South Charnwood Diorites within the unit, suggesting that these late Precambrian intrusions had yet to be erosionally unroofed, in contrast to the situation during the deposition of the overlying Lower Cambrian Brand Group (see McIlroy et al., 1998). The presence of pristine, unabraded volcanic ash shards within tuffaceous interbeds in the upper part of the Hanging Rocks Formation (Worssam and Old, 1988; McIlroy et al., 1998) demonstrates that sedimentation was coincident with volcanism. That this volcanism was probably a continuation of the Charnian arc system is borne out by the fact that the Hanging Rocks Formation and the preceding Maplewell Group rocks share the same dissected magmatic-arc petrographic signature (McIlroy et al., 1998). Hence, on balance, we consider the formation to be part of the Neoproterozoic succession and include it at the top of the Maplewell Group (Fig. 2).

The age determinations for the Charnian Supergroup place maximum age constraints on the South Charnwood Diorites that are emplaced into the upper part of the Maplewell Group (Fig. 1). A Precambrian age was strongly suggested for these intrusions by the occurrence of detrital grains of granophyric diorite in Lower Cambrian quartz arenites of the Brand Hills Formation (Brand Group) and by textural similarities with Caldecote Formation

diorites at Nuneaton (Fig. 1, inset) (McIlroy et al., 1998). Petrographic similarity between the Nuneaton and Charnwood diorites were supported by similarities in major and trace element chemistry (Bridge et al., 1998) and Nd isotope signature (McIlroy et al., 1998). The new Charnian Supergroup ages establish a maximum age of ca. 561.9 ± 0.9 Ma for the South Charnwood Diorites. This is comparable to the crystallization ages of other southern British Avalonian granophyric intrusions, such as the 560 ± 1 Ma Ercall Granophyre (Tucker and Pharaoh, 1991) at The Wrekin (Fig. 1 inset). If the 603 ± 2 Ma Nuneaton diorite zircon grains analysed by Tucker and Pharaoh (1991) are indeed primary magmatic grains then arguments for close geological correlation with the Charnwood diorites are invalidated.

The new U-Pb data constrain the Mercian Assemblage to a ca. 12 Myr period: from ca. 569 Ma (the youngest zircons in the Benscliffe Breccia) to ca. 557 Ma (the maximum date for the Hanging Rocks Formation). The bedding-plane that hosts the type specimens of *Bradgatia linfordensis* (Boynton and Ford, 1995), as well as examples of several other taxa (see Wilby et al., 2011), is the most precisely constrained fossil horizon, with an age of 561.9 \pm (0.3, 0.7, 0.9) Ma based on the date for the Park Breccia which lies a short stratigraphic interval below (Figs. 2 and 6). No zircons amenable to dating were obtained from the stratigraphically highest recorded Mercian Assemblage fossil locality, which hosts the most diverse biota (Wilby et al., 2011). However, since the strata are only ca. 200 m stratigraphically below the Hanging Rocks Formation, their age may be as young as ca. 557 Ma.

A fundamental feature of the Charnian Supergroup U-Pb data set is the persistence of ca. 610 Ma zircons throughout the entire stratigraphic section, and the absence of zircons with ca. 600-570 Ma ages. The ca. 610 Ma zircon population is consistent and tightly agedelimited in the Blackbrook Group, whereas there is a modest spread to younger mean ages going upwards into the Maplewell Group. In the case of the Maplewell Group rocks, these

older zircons could represent xenocrysts incorporated into the andesitic-dacitic magmas of the volcanic centers associated with the Charnwood primary volcaniclastic rocks and erupted along with neocrystalline zircons from those magmas. Alternatively, these older zircons may be representative of an epiclastic volcanic detritus contribution to the Maplewell volcaniclastic rocks that was persistently available throughout the entire depositional history of the group. Of note is that this older population of zircons, that is consistently present within the Charnwood rocks, is broadly coeval with arc volcanism at ca. 620-600 Ma as recorded in the Cymru and Fenland terranes (Fig. 1, inset; Tucker and Pharaoh, 1991; Compston et al., 2002; Noble et al., 2003; Schofield et al., 2008). The Fenland Terrane is a preferred candidate source for the pervasive ~600 Ma zircons in the Charnian rocks given its proximity to Charnwood. Supporting evidence is provided by geochemical data for three volcanic pebbles separated from a conglomerate of the Hanging Rocks Formation (see DR section 4 and Fig. DR 4) whose major and trace element compositions are similar to Fenland Terrane rocks (Pharaoh et al., 1991).

Global context of the Charnian Supergroup

The new data for the Charnian Supergroup augment current understanding of the wider Ediacaran macro-biota. Age constraints on the Lubcloud Assemblage of ivesheadiomorphs, and the Blackbrook Group in general (<611 Ma and >569 Ma), overlap at least the middle and upper parts of the Conception Group in Newfoundland (Fig. 7), based on zircon ages for its constituent Gaskiers and Mistaken Point formations at 582 Ma and ca. 565 Ma, respectively (Benus, 1988; Bowring in Schmitz, 2012). The oldest currently known Ediacaran macro-fossils occur towards the top of the Drook Formation in Newfoundland (Narbonne and Gehling, 2003), approximately 150 m stratigraphically below a level dated at 578.8 ± 0.5 Ma (Bowring in Schmitz, 2012). The maximum age (611 Ma) for the Lubcloud Assemblage far

exceeds this date, and also that of the Gaskiers Glaciation, beneath which no rangeomorph fronds have been reported. Even so, we note the substantial size, complexity and diversity of the Drook fossils, which imply considerable antecedence (*cf.* Narbonne and Gehling, 2003; Liu et al., 2012).

Despite the potential antiquity of the Blackbrook Group there is a lack of glacigenic diamictites or related glacial lithologies at outcrop. Glacigenic strata are also absent from other Neoproterozoic successions in southern Britain (Pharaoh and Carney, 2000). This is in marked contrast to the situation elsewhere on Avalonia. For example, the Gaskiers Formation diamictite in Newfoundland is up to 300 m thick (see Eyles and Eyles, 1989). Several possibilities exist for their apparent absence in the Charnian Supergroup: (i) the Gaskiers equivalent time interval is present in the exposed succession, but glacigenic facies were not deposited/preserved; (ii) their presence is obscured by insufficient exposure and/or structural complexity; (iii) the base of the exposed succession is <582 Ma; or (iv) that there is a hiatus in deposition and/or volcanism between the Blackbrook and Maplewell groups such that material of Gaskiers age is not present. Based on the currently available data it is not possible to discriminate between these four possibilities, but the moderate level of exposure in Charnwood Forest and the scarcity of strike-parallel faults (see Fig. 1) make the second possibility unlikely.

Age constraints on the taxonomically diverse Mercian Assemblage (569 Ma to ca. 557 Ma) overlap the upper part of the Conception Group and at least the lower to middle parts of the St. John's Group in Newfoundland (Fig. 7), based on the published relatively imprecise zircon age (565 ± 3 Ma; Benus, 1988) for the tuff on top of the fossil-rich E-surface (Landing et al., 1988; Clapham et al., 2003) in the Mistaken Point Formation. Significantly, this time interval represents the acme of fossil diversity in both successions. The new Charnian data extend the known upper absolute chronostratigraphic ranges of

several taxa in the classic Avalon Assemblage (e.g. *Charnia masoni*, *Charniodiscus cf. arboreus*, *Bradgatia linfordensis*, *Primocandelabrum* sp., *Aspidella*) by ca. 8 Myrs (to ca. 557 Ma). This highlights the typically long ranges (up to ca. 20 Ma) of Ediacaran taxa and the likely existence of stable, long-lived community structures within this deepwater biotope.

671

672

673

674

675

676

677

678

679

680

681

682

683

684

685

686

687

688

689

690

691

692

693

694

695

The new data also help to elucidate the cause of observed provincial differences in the composition of Avalon Assemblage biotas. Charnwood Forest and the Avalon and Bonavista peninsulas of Newfoundland each support seemingly endemic taxa (e.g. see Clapham et al., 2004; Hofmann et al., 2008; Wilby et al., 2011), despite paleogeographic proximity (e.g. Li et al., 2008). For example, Fractofusus and Pectinifrons are apparently absent in Charnwood Forest, whereas they are abundant through a considerable stratigraphic interval on the Avalon Peninsula (Gehling and Narbonne, 2007; Bamforth et al., 2008; see also Liu et al., 2012); Pectinifrons is not reported from the Bonavista Peninsula, but Fractofusus occurs in the Mistaken Point, Trepassey and Fermeuse formations (Hofmann et al., 2008). Equally, taxa such as Charniodiscus concentricus, and the informally named 'dumbbell' (Wilby et al., 2011, their Fig. 2d), are apparently unique to Charnwood Forest. Confirmation of the contemporaneity of these successions weakens the case for a temporal control on the observed differences, and supports assertions of paleoenvironmental sensitivity (Wilby et al., 2011). Significantly, taxa that are shared between the three regions (e.g. *Charnia masoni*, Charniodiscus cf. arboreus, Bradgatia ?linfordensis) also occur in younger, shallower water deposits (e.g. see Hofmann and Mountjoy, 2010; Gehling and Droser, 2013), including carbonates (see Grazhdankin, 2004), confirming their wide environmental tolerance.

Debate exists regarding the degree to which the classic Avalon, White Sea and Nama assemblages record genuine evolutionary differences, rather than paleobiogeographic or paleoenvironmental signals (e.g. see Waggoner, 2003; Grazhdankin, 2004; Narbonne, 2005; Narbonne et al., 2012; Gehling and Droser, 2013; Laflamme et al., 2013). Significantly, the

youngest part of the Charnian Supergroup (562 Ma to ca. 557) may partly overlap fossiliferous strata in the Ust' Pinega Group of Russia, dated at 558 ± 1 Ma (Grazhdankin, 2004) and 555 ± 0.3 Ma (Martin et al., 2000), which are typically assigned to the White Sea Assemblage (e.g. Narbonne et al., 2012; Laflamme et al., 2013). Deposition of the Charnian succession was also contemporaneous with the turbiditic part of the Stretton Group in the Longmynd Inlier (Shropshire, UK), dated at 566.6 ± 2.9 Ma, and potentially also the overlying fossiliferous deltaic beds, parts of which predate 555.9 ± 3.5 Ma (Compston et al., 2002). The Stretton Group contains a very different fossil assemblage to the Charnian Supergroup, apparently lacking fronds and being dominated by discoidal forms such as *Intrites* and *Beltanelliformis* (see Callow et al., 2011; Liu, 2011), but nevertheless it forms part of Wrekin Terrane (see Fig 1), a component of Avalonia (see Pharaoh and Carney, 2000). All of this indicates that very different communities existed in separate settings at the same time, confirming paleoenvironment (and its likely taphonomic consequences) to have been the first-order control on biota composition (Grazhdankin, 2004; Wilby et al., 2011; Gehling and Droser, 2013).

The results of this study suggest three avenues of investigation that could be followed to further advance our understanding of this important Ediacaran fossil locality. First, the conservative interpretation of the youngest zircons discovered thus far in the Blackbrook Group as being indicative of a maximum age for the ivesheadiamorphs in Charnwood Forest needs further research. Field work for this study only investigated the Ives Head Formation turbiditic rocks. What is now needed is a careful search for, and dating of, strata that contain identifiably primary pyroclastic constituents, for example ash beds, in both the Ives Head Formation and upwards into the Blackbrook Reservoir Formation. Secondly, new fossil horizon discoveries are being made on a regular basis at Charnwood through the continued research by BGS investigators and others, and these discoveries will need to be placed within

an accurate and precise chronostratigraphy that is being updated. Such refinements to the chronostratigraphy are necessary as they will help facilitate correlation with an emerging Ediacaran chronology worldwide. An assessment of the geochronology potential of all available ash beds in the Maplewell Group was beyond the scope of this study and there remains much to be done. Finally, the data presented for the Hanging Rocks Formation provides a useful preliminary age but suitable zircons for dating were exhausted before high precision ages by CA-ID-TIMS could be obtained. Further geochronology investigation of this formation will lead to insights into the nature of the minimum age of the Charnwood Precambrian fossils as well as nature of the Precambrian-Cambrian transition that is represented by the Hanging Rocks Formation and overlying Brand Formation.

CONCLUSIONS

High precision U-Pb zircon dating of multiple levels within the ca. 3200 m thick Charmian Supergroup of central England has generated a better resolved chronostratigraphy for the fossiliferous succession. The oldest division, the Blackbrook Group, has a prominent late Neoproterozoic 620-611 Ma zircon population; notable is the complete absence of ca. 570-560 Ma zircons. The overlying Maplewell Group shows a dual distribution of zircon ages: an older population that is statistically indistinguishable from the main zircon population in the Blackbrook Group, and a younger one ranging between 569 Ma and ca. 557 ± 6 Ma, interpreted here to reflect the age of deposition. Thus, there is very considerable temporal overlap with the fossiliferous successions on the Avalon Peninsula of Newfoundland (Narbonne, 2005). Observed differences in the structure and composition of their respective coeval communities are therefore most parsimoniously interpreted as evidence of ecological specialization (cf Wilby et al., 2011).

On the basis of the new zircon age interpretations, the oldest fossiliferous horizon in Charnwood Forest, consisting entirely of ivesheadiomorphs, is constrained to the interval <611 Ma and >569 Ma. Given that the fossils lie >600 m below the 569 Ma Benscliffe Breccia Member, they are likely to be significantly older than 570 Ma, perhaps of comparable or greater antiquity to the oldest known Ediacaran macro-fossils in Newfoundland (dated at ca. 579 Ma). The highest diversity biotas in Charnwood Forest, which lie within the upper part of the Maplewell Group, are constrained to the interval ≤562 Ma-ca. 557 Ma. They therefore broadly overlap to post-date the currently recognized acme of diversity in the Newfoundland succession, based on the published ca. 565 Ma age (Benus, 1988) for the famous E surface in the Mistaken Point Formation. U-Pb data suggest that the youngest biotas in Charnwood Forest probably temporally overlap with taxonomically very different biotas in the Longmynd (Shropshire, UK), constrained between ca. <567 Ma and ca. 556 Ma (Compston et al., 2002), and possibly also White Sea assemblages in Russia dated at ca. 558 Ma (Grazhdankin, 2004) and 555 Ma (Martin et al., 2000) and the Zigan Formation assemblage (South Urals) dated at 548.2 ± 7.6 Ma (Grazhdankin et al., 2011).

ACKNOWLEDGMENTS

Analytical work was supported by funding under NIGFSC project IP/564/0998; PRW was supported by NERC grant NE/I005927/1. We thank our NIGL colleagues Adrian Wood, Nicola Atkinson, Laura Braccali and Neil Boulton for laboratory support; Stephen Parry and Gren Turner at BGS for zircon imaging; Sue Martin, Louise Neep, Paul Shepherd, Mark Dean from BGS, and GeoEd for molding and casting the fossils; and specimen photography of some of the samples by Paul Witney and Charlotte Kenchington from BGS. We gratefully acknowledge the assistance in facilitating site access given by Natural England, the Mistaken Point Ecological Reserve (Parks and Natural Areas Division, Government of Newfoundland

and Labrador) and landowners in Charnwood Forest. Stephen Parry and Helen Boynton are thanked for their constructive comments on early versions of the manuscript. Alex Liu, an anonymous reviewer and the associate editor Rob Rainbird are thanked for their generous, helpful and detailed reviews and suggestions. SRN, DJC, JNC, PRW and TCP publish with the permission of the Executive Director of the British Geological Survey (NERC).

REFERENCES CITED

777

800

778 Bamforth, E.L., Narbonne, G.M., and Anderson, M.M., 2008, Growth and ecology of an 779 Ediacaran multibranched rangeomorph from the Mistaken Point Assemblage, 780 Newfoundland: Journal of Paleontology, v. 82, p. 763-777. 781 Benus, A. P., 1988, Sedimentological context of a deep-water Ediacaran fauna (Mistaken 782 Point, Avalon Zone, eastern Newfoundland), in Landing, E., Narbonne, G. M., and Myrow, P., eds., Trace Fossils, Small Shelly Fossils and the Precambrian-Cambrian 783 Boundary, Volume 463, New York State Museum and Geological Survey Bulletin. 784 785 Bland, B.H., and Goldring, R., 1995, *Teichichnus* Seilacher 1955 and other trace fossils 786 (Cambrian?) from the Charnian of Central England: Neues Jahrbuch for Geologie und 787 Palaeontologie (Seilacher Festschrift), v. 195, p. 5-23. 788 Bowring, S., Myrow, P., Landing, E., and Ramezani, J., 2003, Geochronological constraints 789 on terminal Neoproterozoic events and the rise of metazoans: Geophysical Research 790 Abstracts, v. 5, no. 13, p. 219. 791 Boynton, H.E. 1978. Fossils from the Precambrian of Charnwood Forest, Leicestershire. 792 Mercian Geologist, v. 6, p. 291-296. 793 Boynton, H.E., and Ford, T.D., 1995, Ediacaran fossils from the Precambrian (Charnian 794 Supergroup) of Charnwood Forest, Leicestershire, England: Mercian Geologist, v. 13, 795 p. 165-183. 796 Boynton, H.E., and Moseley, J., 1999, The geology of The Brand, Charnwood Forest, 797 Leicestershire: Transactions of the Leicester Literary and Philosophical Society, v. 93, 798 p. 32-38. 799 Brasier, M. D., 1980, The Lower Cambrian transgression and glauconite-phosphate facies in

Western-Europe: Journal of the Geological Society [London], v. 137, p. 695-703.

801 Brasier, M. D., 2009, Darwin's Lost World: the Hidden History of Animal Life, Oxford 802 University Press, 304 p. 803 Brasier, M.D., and Antcliffe, J.B., 2009, Evolutionary relationships within the Avalonian 804 Ediacara biota: new insights from laser analysis: Journal of the Geological Society 805 [London], v. 166, p. 363-384. 806 Brasier, M.D., Antcliffe, J.B., and Liu, A.G., 2012, The architecture of Ediacaran fronds: 807 Palaeontology, v. 55, p. 1105-1124. 808 Bridge, D. M., Carney, J. N., Lawley, R. S., and Rushton, A. W. A., 1998, Geology of the 809 country around Coventry and Nuneaton. Memoir for 1:50 000 Geological Sheet 169 810 (England and Wales), British Geological Survey, 185 p. 811 Callow, R.H.T., McIlroy, D., and Brasier, M.D., 2011, John Salter and the Ediacara Fauna of 812 the Longmyndian Supergroup: Ichnos, v. 18, p. 176-187. Canfield, D.E., Poulton, S.W., and Narbonne, G.M., 2007, Late-Neoproterozoic deep-ocean 813 814 oxygenation and the rise of animal life: Science, v. 315, p. 92-95. 815 Carney, J.N., 1999, Revisiting the Charnian Supergroup: new advances in understanding old 816 rocks: Geology Today, Nov-Dec, p. 221-229. 817 Carney, J.N., 2000a, Blackbrook Reservoir, Geological Conservation Review Series No. 20, 818 Joint Nature Conservation Committee, Peterborough, p. 28-30. 819 Carney, J.N., 2000b, Igneous processes within late Precambrian volcanic centres near 820 Whitwick, north-western Charnwood Forest: Mercian Geologist, v. 15, p. 7-28. 821 Carney, J.N., 2000c, Outwoods-Hangingstone Hills, Geological Conservation Review Series 822 No. 20, Joint Nature Conservation Committee, Peterborough, p. 43-48. 823 Carney, J.N., 2000d, Beacon Hill, Geological Conservation Review Series No. 20, Joint 824 Nature Conservation Committee, Peterborough, p. 30-32.

825 Carney, J. N., and Noble, S. R., 2007, Geological setting, environment and age of the 826 Charnwood biota: Transactions of the Leicester Literary and Philosophical Society, v. 827 101, p. 49-51. 828 Carney, J. N., and Pharaoh, T. C., 2000a, Bardon Hill, In Carney, J.N., Horak, J.M., Pharaoh, 829 T.C., Gibbons, W., Wilson, D., Barclay, W.J., and Bevins, R.E. Precambrian rocks of 830 England and Wales, Geological Conservation Review Series No. 20, Joint Nature Conservation Committee, Peterborough, p. 40-43. 831 832 Carney, J. N., and Pharaoh, T. C., 2000b, Cliffe Hill Quarry, In Carney, J.N., Horak, J.M., 833 Pharaoh, T.C., Gibbons, W., Wilson, D., Barclay, W.J., and Bevins, R.E. Precambrian 834 rocks of England and Wales, Geological Conservation Review Series No. 20, Joint 835 Nature Conservation Committee, Peterborough, p. 48-52. 836 Cas, R.A.F., and Wright, J.V., 1991, Subaqueous pyroclastic flows and ignimbrites: an 837 assessment: Bulletin of Volcanology, v. 53, p. 357-380. Clapham, M. E., and Narbonne, G. M., 2002, Ediacaran epifaunal tiering: Geology, v. 30, p. 838 839 627-630. 840 Clapham, M. E., Narbonne, G. M., and Gehling, J. G., 2003, Paleoecology of the oldest 841 known animal communities: Ediacaran assemblages at Mistaken Point, 842 Newfoundland: Paleobiology, v. 29, p. 527-544. 843 Clapham, M.E., Narbonne, G.M., Gehling, J.G., Greentree, C., and Anderson, M.M., 2004, 844 Thectardis avalonensis: A new Ediacaran fossil from the Mistaken Point Biota, 845 Newfoundland: Journal of Paleontology, v. 78, p. 1031-1036. 846 Compston, W., Wright, A. E., and Toghill, P., 2002, Dating the Late Precambrian volcanicity 847 of England and Wales: Journal of the Geological Society [London], v. 159, p. 323-848 339.

849 Condon., D.J. and Bowring, S.A., 2011, A user's guide to Neoproterozoic geochronology. 850 Geological Society [London] Memoirs, v. 36, p. 135-149. 851 Condon, D., Schoene, B., Bowring, S., Parrish, R., McLean, N., Noble, S., and Crowley, Q., 852 2007, EARTHTIME; isotopic tracers and optimized solutions for high-precision U-Pb 853 ID-TIMS geochronology: Eos, Transactions, American Geophysical Union, v. 88, no. 854 52, Suppl. Erwin, D.H., Laflamme, M., Tweedt, S.M., Sperling, E.A., Pisani, D., Peterson, K.J., 2011, 855 856 The Cambrian conundrum: early divergence and later ecological success in the early 857 history of animals: Science, v. 334, p. 1091-1097. 858 Eyles, N., and Eyles, C.H., 1989, Glacially-influenced deep-marine sedimentation of the Late 859 Precambrian Gaskiers Formation, Newfoundland, Canada: Sedimentology, v. 36, p. 860 601-620. 861 Ford, T. D., 1958, Pre-Cambrian fossils from Charnwood Forest: Proceedings of the 862 Yorkshire Geological Society, v. 31, p. 211-217. 863 Gehling, J.G., and Narbonne, G.M., 2007, Spindle-shaped Ediacara fossils from the Mistaken 864 Point Assemblage, Avalon Zone, Newfoundland: Canadian Journal of Earth Sciences, v. 44, p. 367-387. 865 866 Gehling, J.G, and Droser, M.L., 2013, How well do fossil assemblages of the Ediacara Biota 867 tell time? Geology, v. 41, p. 447-450. 868 Gibbons, W., 1990, Transcurrent ductile shear zones and the dispersal of the Avalon 869 superterrane, in D'Lemos, R. S., Strachan, R. A., and Topley, C. G., eds., The 870 Cadomian orogeny, Geological Society [London] Special Publication 51, p. 871 Gibbons, W., and Horak, J. M., 1996, The evolution of the Neoproterozoic Avalonian 872 subduction system: Evidence from the British Isles, in Nance, R. D., and Thompson, 873 M. D., eds., Geological Society of America Special Paper 304, p. 269-280.

874 Grazhdankin, D., 2004, Patterns of distribution in the Ediacaran biotas: facies versus biogeography and evolution: Paleobiology, v. 30, p. 203-221. 875 Grazhdankin, D.V., Marusin, V.V., Meert, J., Krupenin, M.T., and Maslov, A.V., 2011, 876 877 Kotlin regional stage in the south Urals: Doklady Earth Sciences, v. 440, p. 1222-878 1226. 879 Halverson, G.P., Hoffman, P.F., Schrag, D.P., Maloof, A.C., and Rice, A.H.N., 2005, Toward 880 and Neoproterozoic composite carbon-isotope record: Geological Society of America 881 Bulletin, v. 117, p. 1181-1207. Hiess, J., Condon, D. J., McLean, N., and Noble, S. R., 2012, ²³⁸U/²³⁵U Systematics in 882 883 Terrestrial Uranium-Bearing Minerals: Science, v. 335, p. 1610-1614. 884 Hofmann, H.J., and Mountjoy, E.W., 2001, Namacalathus-Cloudina assemglage in 885 Neoproterozoic Miette Group (Byng Formation), British Columbia: Canada's oldest shelly fossils: Geology, v. 29, p. 1091-94. 886 887 Hofmann, H.J., and Mountjoy, E.W., 2010, Ediacaran body and trace fossils in the Miette 888 Group (Windermere Supergroup) near Salient Mountain, British Columbia, Canada: 889 Canadian Journal of Earth Sciences, v. 47, p. 1305-1325. 890 Hofmann, H. J., O'Brien, S. J., and King, A. F., 2008, Ediacaran biota on Bonavista 891 Peninsula, Newfoundland, Canada: Journal of Paleontology, v. 82, p. 1-36. 892 Horstwood, M. S. A., Foster, G. L., Parrish, R. R., Noble, S. R., and Nowell, G. M., 2003, 893 Common-Pb corrected in situ U-Pb accessory mineral geochronology by LA-MC-894 ICP-MS: Journal of Analytical Atomic Spectrometry, v. 18, p. 837-846. 895 Howe, M.P.A., Evans, M., Carney, J.N., and Wilby, P.R., 2012, New perspectives on the 896 globally important Ediacaran fossil discoveries in Charnwood Forest, UK: Harley's 897 1848 prequel to Ford (1958): Proceedings of the Yorkshire Geological Society, v. 59, p. 137-144. 898

899 Hua, H., Pratt, B.R., Zhang, L.-Y., 2003, Borings in Cloudina shells: complex predator-prey 900 dynamics in the terminal Neoproterozoic: Palaios, v. 18, p. 454-459. 901 Jaffey, A. H., Flynn, K. F., Glendenin, L. E., Bentley, W. C., and Essling, A. M., 1971, Precision measurement of half-lives and specific of ²³⁵U and ²³⁸U: Physics Reviews. 902 903 v. C4, p. 1889-1906. 904 Jensen, S., Droser, M.L., and Gehling, J.G., 2005, Trace fossil preservation and the early 905 evolution of animals: Palaeogeography, Palaeoclimatology, Palaeoecology, v. 220, p. 906 19-29. 907 Laflamme, M., Schiffbauer, J.D., and Narbonne, G.M., 2011, Deep-water Microbially 908 Induced Sedimentary Structures (MISS) in deep time: the Ediacaran fossil Ivesheadia: 909 In Noffke, N.K., and Chafetz, H. (Eds) Microbial Mats in Siliciclastic Depositional 910 Systems Through Time, SEPM Special Publication 101, p. 111-123. 911 Laflamme, M., Flude, L.I., and Narbonne, G.M., 2012, Ecological tiering and the evolution 912 of a stem: the oldest stemmed frond from the Ediacaran of Newfoundland, Canada: 913 Journal of Paleontology, v. 86, p. 193-200. 914 Laflamme, M., Darroch, S.A.F., Tweedt, S.M., Peterson, K.J., and Erwin, D.H., 2013, The 915 end of the Ediacara biota: Extinction, biotic replacement, or Cheshire Cat?: 916 Gondwana Research, v. 23, p. 558-573. 917 Landing, E., Narbonne, G.M., Myrow, P., Benus, A.P., and Anderson, M.M., 1988, Faunas 918 and depositional environments of the Upper Precambrian through Lower Cambrian, 919 southeastern Newfoundland, in Landing, E., et al., eds., Trace fossils, small shelly 920 fossils, and the Precambrian-Cambrian boundary: New York State Museum Bulletin, 921 v. 463, p. 18-52. 922 Le Bas, M.J., 1996, Mount Bardon volcanism: Transactions of the Leicester Literary and 923 Philosophical Society, v. 90, p. 26-34.

- Li, Z.X., Bogdanova, S.V., Collins, A.S., Davidson, A., De Waele, B., Ernst, R.E.,
- Fitzsimons, I.C.W., Fuck, R.A., Gladkochub, D.P., Jacobs, J., Karlstrom, K.E., Lu, S.,
- Natapov, L.M., Pease, V., Pisarevsky, S.A., Thrane, K., and Vernikovsky, V., 2008,
- Assembly, configuration and breakup history of Rodina; a synthesis: Precambrian
- 928 Research, v. 160, p. 179-210.
- 929 Liu, A. G., McIlroy, D., and Brasier, M. D., 2010, First evidence for locomotion in the
- Ediacara biota from the 565 Ma Mistaken Point Formation, Newfoundland: Geology,
- 931 v. 38, p.123-126.
- Liu, A. G., McIlroy, D., Antcliffe, J. B., and Brasier, M. D., 2011, Effaced preservation in the
- Ediacara biota and its implications for the early macrofossil record: Palaeontology, v.
- 934 54, p. 607-630.
- Liu, A. G., McIlroy, D., Mathews, J.J., and Brasier, M. D., 2012, A juvenile assemblage of
- Ediacaran fronds from the Drook Formation, Newfoundland: Journal of the
- 937 Geological Society [London], v. 169, p.395-403.
- 938 Ludwig, K. R., 2003, Isoplot 3.00. A geochronological toolkit for Microsoft Excel: Berkeley
- Geochronology Center Special Publication 4, 71p.
- 940 Ludwig, K. R., and Mundil, R., 2002, Extracting reliable U-Pb ages and errors from complex
- populations of zircons from Phanerozoic tuffs: Geochimica et Cosmochimica Acta, v.
- 942 66, no. Supplement 1. The Goldschmidt Conference Abstracts, p. A463.
- 943 Maloof, A. C., Rose, C.V., Beach, R., Samuels, B.M., Calmet, C.C., Erwin, D.H., Poirier,
- G.R., Yao, N., and Simons, F.J., 2010, Possible animal-body fossils in pre-Marinoan
- limestones from South Australia: Nature Geoscience, v. 3, p. 653-659.
- 946 Martin, M. W., Grazhdankin, D. V., Bowring, S. A., Evans, D. A. D., Fedonkin, M. A., and
- Kirschvink, J. L., 2000, Age of Neoproterozoic bilatarian body and trace fossils,
- White Sea, Russia: Implications for metazoan evolution: Science, v. 288, p. 841-845.

949 Mattinson, J. M., 2005, Zircon U-Pb chemical abrasion ("CA-TIMS") method: Combined 950 annealing and multi-step partial dissolution analysis for improved precision and 951 accuracy of zircon ages: Chemical Geology, v. 220, p. 47-66. 952 McIlroy, D., Brasier, M. D., and Moseley, J. B., 1998, The Proterozoic-Cambrian transition 953 within the 'Charnian supergroup' of central England and the antiquity of the Ediacara 954 fauna: Journal of the Geological Society [London], v. 155, p. 401-411. Meert, J.G., and Lieberman, B.S., 2008, The Neoproterozoic assembly of Gondwana and its 955 956 relationship to the Ediacaran-Cambrian radiation: Gondwana Research, v. 14, p. 5-21. 957 Moseley, J.B., and Ford, T.D., 1985, A stratigraphic revision of the Late Precambrian rocks 958 of the Charnwood Forest, Leicestershire: Mercian Geologist, v. 10, p. 1-18. 959 Moseley, J.B., and Ford, T.D., 1989, The sedimentology of the Charnian Supergroup: 960 Mercian Geologist, v. 11, p. 251-274. 961 Murphy, J. B., Fernandez-Suarez, J., Jeffries, T. E., and Strachan, R. A., 2004, U-Pb (LA-962 ICP-MS) dating of detrital zircons from Cambrian clastic rocks in Avalonia: erosion 963 of a Neoproterozoic arc along the northern Gondwanan margin: Journal of the Geological Society [London], v. 161, p. 243-254. 964 Nance, R. D., Murphy, J. B., and Strachan, R. A., 2008, Neoproterozoic - early Palaeozoic 965 966 tectonostratigraphy of the peri-Gondwanan terranes: Amazonian v. West African 967 connections: The Boundaries of the West African Craton. Geological Society 968 [London] Special Publication 297, p. 345-384. 969 Narbonne, G. M., 2004, Modular construction of Early Ediacaran complex life forms: 970 Science, v. 305, p. 1141-1144. 971 Narbonne, G.M., 2005, The Ediacaran biota: Neoproterozoic origin of animals and their 972 ecosystems: Annual Review of Earth and Planetary Sciences, v. 33, p. 421-442. 973 Narbonne, G.M., 2010, Neoproterozoic oceans and early animals: Science, v. 328, p. 53-54.

974	Narbonne, G. M., and Gehling, J. G., 2003, Life after snowball: the oldest complex Ediacaran
975	fossils: Geology, v. 31, p. 27-30.
976	Narbonne, G. M., Xiao, S., Shields, G. A., and Gehling, J. G., 2012, Chapter 18 - The
977	Ediacaran Period, The Geologic Time Scale: Boston, Elsevier, p. 413-435.
978	Noble, S. R., Tucker, R. D., and Pharaoh, T. C., 1993, Lower Paleozoic and Precambrian
979	igneous rocks from Eastern England, and their bearing on late Ordovician closure of
980	the Tornquist Sea - constraints from U-Pb and Nd isotopes: Geological Magazine, v.
981	130, p. 835-846.
982	O'Brien, S. J., O'Brien, B. H., Dunning, G. R., and Tucker, R. D., 1996, Late Neoproterozoic
983	Avalonian and related peri-Gondwanan rocks of the Newfoundland Appalachians, in
984	Nance, R. D., and Thompson, M. D., eds., Avalonian and related peri-Gondwanan
985	terranes of the Circum-North Atlantic, Geological Society of America Special Paper
986	304, p. 9-28.
987	Pharaoh, T.C., and Evans, C.J., 1987, Morley Quarry No. 1 Borehole: Geological well
988	completion report: Investigation of the geothermal potential of the UK, British
989	Geological Survey Report WJ/GE/87/5, 43 p.
990	Pharaoh, T. C., and Carney, J. N., 2000, Introduction to the Precambrian rocks of England
991	and Wales., Precambrian Rocks of England and Wales. Geological Conservation
992	Review Series No. 20, Joint Nature Conservation Committee, Peterborough, p. 3-17.
993	Pharaoh, T.C., Webb, P.C., Thorpe, R.S., and Beckinsale, R.D., 1987, Geochemical evidence
994	for the tectonic setting of late Proterozoic volcanic suites in central England: In
995	Geochemistry and Mineralisation of Proterozoic volcanic suites (eds T.C. Pharaoh,
996	R.D. Beckinsale and D. Rickard), Geological Society [London] Special Publication
997	33, p. 541-552.

- Pharoah, T.C., Merriman, R.J., Evans, J.A., Brewer, T.S., Webb, P.C. and Smith, N.J.P.,
- 999 1991, Early Palaeozoic arc-related volcanism in the concealed Caledonides of
- southern Britain. Annales de la Société Géologique de Belgique, T114, p. 63-91.
- Runnegar, B., 2000, Loophole for snowball earth. Nature, v. 405, p. 403-404.
- Schmitz, M.D., 2012, Radiometric ages used in GTS 2012, in Gradstein, F.M., Ogg, J.G., and
- Schmitz, M.D., eds., The Geologic Time Scale 2012: Oxford, UK, Elsevier, p. 1045-
- 1004 1082.
- Schneider, J. L., Le Ruyet, A., Chanier, F., Buret, C., Ferriere, J., Proust, J. N., and Rosseel,
- J. B., 2001, Primary or secondary distal volcaniclastic turbidites: how to make the
- distinction? An example from the Miocene of New Zealand (Mahia Peninsula, North
- 1008 Island): Sedimentary Geology, v. 145, p. 1-22.
- Schofield, D. I., Evans, J. A., Millar, I. L., Wilby, P. R., and Aspden, J. A., 2008, New U-Pb
- and Rb-Sr constraints on pre-Acadian tectonism in North Wales: Journal of the
- 1011 Geological Society [London], v. 165, p. 891-894.
- Schofield, D. I., Millar, I. L., Wilby, P. R., and Evans, J. A., 2010, A new, high precision U-
- Pb date from the oldest known rocks in southern Britain: Geological Magazine, v.
- 1014 147, p. 145-150.
- 1015 Shen, B., Dong, L., Xiao, S., and Kowalewski, M., 2008, The Avalon explosion: evolution of
- Ediacara morphospace: Science, v. 319, p. 81-84.
- 1017 Stix, J., 1991, Subaqueous, intermediate to silicic-composition explosive volcanism: a
- review: Earth-Science Reviews, v. 31, p. 21-53.
- Strachan, R. A., Nance, R. D., Dallmeyer, R. D., D'Lemos, R. S., Murphy, J. B., and Watt, G.
- 1020 R., 1996, Late Precambrian tectonothermal evolution of the Malverns Complex:
- Journal of the Geological Society [London], v. 153, p. 589-600.

1022 Strachan, R. A., Collins, A. S., Buchan, C., Nance, R. D., Murphy, J. B., and D'Lemos, R. S., 1023 2007. Terrane analysis along a Neoproterozoic active margin of Gondwana: insights 1024 from U-Pb zircon geochronology: Journal of the Geological Society [London], v. 164, 1025 p. 57-60. 1026 Sutherland, D.S., Boynton, H.E., Ford, T.D., Le Bas, M.J., and Moseley, J., 1994, A guide to 1027 the geology of the Precambrian rocks of Bradgate Park in Charnwood Forest, 1028 Leicestershire: Transactions of the Leicester Literary and Philosophical Society, v. 87, 1029 p. 1-36. 1030 Trofimovs, J., Amy, L., Boudon, G., Deplus, C., Doyle, E., Fournier, N., Hart, M.B., 1031 Komorowski, J.C., Le Friant, A., Lock, E.J., Pudsey, C., Ryan, G., Sparks, R.S.J., and 1032 Talling, P.J., 2006, Submarine pyroclastic deposits formed at the Soufrière Hills 1033 volcano, Montserrat (1995-2003): What happens when pyroclastic flows enter the 1034 ocean?: Geology, v. 34, p. 549-552. 1035 Tucker, R. D., and Pharaoh, T. C., 1991, U-Pb zircon ages for Late Precambrian igneous 1036 rocks in southern Britain: Journal of the Geological Society [London], v. 148, p. 435-1037 443. 1038 Waggoner, B.M., 2003, The Ediacaran biotas in space and time: Integrated and Comparative 1039 Biology, v. 43, p. 104-113. 1040 Watts, W.W., 1903, Charnwood Forest: A buried Triassic landscape: The Geographical 1041 Journal, v. 21, p. 623-633. 1042 Waldron, J.W.F., Schofield, D.I., White, C.E., and Barr, S.M., 2011, Cambrian successions of 1043 the Meguma Terrane, Nova Scotia, and Harlech Dome, North Wales: dispersed 1044 fragments of a peri-Gondwanan basin?: Journal of the Geological Society [London], 1045 v. 168, p. 83-97.

1046	Wilby, P. R., Carney, J. N., and Howe, M. P. A., 2011, A rich Ediacaran assemblage from
1047	eastern Avalonia: Evidence of early widespread diversity in the deep ocean: Geology,
1048	v. 39, p. 655-658.
1049	Wood, D. A., Dalrymple, R. W., Narbonne, G. M., Gehling, J. G., and Clapham, M. E., 2003
1050	Paleoenvironmental analysis of the late Neoproterozoic Mistaken Point and Trepassey
1051	formations, southeastern Newfoundland: Canadian Journal of Earth Sciences, v. 40, p
1052	1375-1391.
1053	Worssam, B. C., and Old, R. A., 1988, Geology of the country around Coalville, Memoir of
1054	the British Geological Survey, Sheet 155 (England and Wales), 161 p.
1055	Xiao, S., and Laflamme, M., 2009, On the eve of animal radiation: phylogeny, ecology, and
1056	evolution of the Ediacara biota: Trends in Ecology and Evolution, v. 24, p. 31-40.
1057	Yuan, X., Chen, Z., Xiao, S, Zhou, C., and Hua, H., 2011, An early Ediacaran assemblage of
1058	macroscopic and morphologically differentiated eukaryotes: Nature, v. 470, p. 390-
1059	393.
1060	

FIGURE CAPTIONS

1061

1062 Figure 1. Simplified geological map of the Neoproterozoic and Cambrian rocks of the 1063 Charnwood Forest area, modified from Carney (1999), showing geochronological sample 1064 locations. Inset: Location of Charnwood Forest in relation to the Neoproterozoic 'Avalonian' 1065 terranes of southern Britain (modified from Pharaoh and Carney, 2000). Ox, Or, G: Oxendon, 1066 Orton and Glinton boreholes (see also DR section 4). In the inset map, MCT is the Monian 1067 Complex Terrane. Other Precambrian exposures include the Malverns (MV), Longmynd and 1068 Wrekin (LM&W), NT (Nuneaton) and CF (Charnwood Forest). The Cambrian Harlech 1069 Dome (HD) is also indicated (proposed part of Megumia, Waldron et al., 2011). 1070 1071 Figure 2. Simplified stratigraphy of the Charnian Supergroup (after Carney, 1999), showing 1072 the stratigraphic context of the U-Pb samples dated in this study. SQB, BBr, SSBr: South 1073 Quarry Breccia, Benscliffe Breccia and Sliding Stone Slump Breccia members. 1074 1075 Figure 3. Microphotographs (ppl) of tuffaceous horizons in the Beacon Hills Formation. A: 1076 Beacon Hill Formation at Buck Hills showing crystal-rich and very fine-grained vitric tuff 1077 layers, the latter with relict glass shards. Scale bar is 1 mm. B: close-up of relict glass 1078 shards, scale bar is 250 µm. 1079 1080 Figure 4. Representative Ediacaran fossils from the Charnian Supergroup of Charnwood 1081 Forest (UK). All specimens are casts, except F (in situ), and are housed at the British 1082 Geological Survey, Keyworth. Specimens are from different stratigraphic levels: A-E and G, 1083 Bradgate Formation; F, Beacon Hill Formation; H-I, Ives Head Formation. A: Charnia 1084 masoni, holotype (GSM106160). B: Charniodiscus concentricus, holotype (GSM106161).

C: *Bradgatia linfordensis*, holotype (GSM106163). D: Discoidal fossil, assigned to *Cyclomedusa sp.* by Boynton (1978) (VEN 11.0). E: Small *Charniodiscus sp.*, presumed juvenile (VEN 1.2). F: *Aspidella sp.* G: Closely associated, current-aligned fronds, including *C. masoni* and *B. linfordensis* (GSM105873). H: The ivesheadiomorph '*Ivesheadia lobata*' (Boynton and Ford, 1995) (GSM119699). I: The ivesheadiomorph '*Blackbrookia oaksi*' (Boynton and Ford, 1995) (GSM119700). Scales: A–3 cm; B–3 cm; C–10 cm; D–5 cm; E–0.5 cm; F–1 cm; G–10 cm; H–4 cm; I–5 cm.

Figure 5. Plot of ²³⁸U/²⁰⁶Pb ages for the Park Breccia samples JNC 912 (this study) and CH2 (Compston et al., 2002) showing individual data points, single spots for the SHRIMP U-Pb data and single zircon crystal/fragment for the CA-ID-TIMS data, respectively.

Figure 6. Simplified stratigraphic column of the Charnian Supergroup (see also Fig. 2) showing the U-Pb data for samples as follows: black data boxes correspond to LA-ICP-MS analyses and associated uncertainties for ca. 600 Ma zircons; purple data boxes indicate LA-ICP-MS analyses of probable 570-550 Ma grains; CA-ID-TIMS data shown in red for analyses using the EARTHTIME ²⁰⁵Pb-²³³U-²³⁵U tracer and green for the Tom Krogh ²⁰⁵Pb-²³⁵U Carnegie tracer. Also indicated is the CA-ID-TIMS ca. 618-611 Ma zircon population (horizontal grey band) and the calculated age with uncertainty for the upwardly younging trend of the youngest volcanic grain populations recovered from successive levels in the Maplewell Group (short horizontal darker grey bands). BBr (BH), BH, BG, HR: Benscliffe Breccia (Beacon Hill Formation), Beacon Hill Formation, Bradgate Formation, Hanging Rocks Formation.

Figure 7. Chronostratigraphic frameworks for the late Neoproterozoic successions in A)

Newfoundland, and B) Charnwood Forest, showing known local ranges of selected shared taxa and respective endemic forms. Dates for the Newfoundland succession are from Benus (1988) and Bowring et al. (2003), and related taxonomic ranges are based on Liu et al. (2012, fig. 8). Note that the age of the upper part of the Newfoundland succession and the lower part of the Charnwood succession are not as yet well constrained, leading to uncertainty in correlation.

TABLE 1: Summary of sample details and interpretations. For further petrographic details and locations, see Data Repository. ¹Sensu Schneider et al. (2001); ²Sensu Stix (1991).

Sample details	Description	Sedimentary architecture	Interpretation		
Maplewell Group					
Hanging Rocks Formation	Sandstone, poorly sorted; mainly sand-size grains and	Medium-bedded, internally massive	Turbidite carrying detritus initially worked in fluvial		
JNC 846 (Fig. DR 1e)	rounded granules of dacitic tuff		or nearshore environments		
Park Breccia, Bradgate	Mudstone slivers and rafts in a medium-grained	Thickly bedded	Secondary monomagmatic volcaniclastic turbidite ¹ ,		
Formation, JNC 912 (Fig. DR	volcaniclastic sandstone matrix; latter mainly andesitic		probable subaqueous slump of pyroclastic material		
1d)	grains				
Beacon Hill Formation, JNC	Fine-grained tuffaceous siltstone with a flinty fracture;	Fine-scale parallel lamination, with local slight	Subaqueous vitric tuff deposited from the settling-out		
911	abundant vitric shards in unresolvable silt-grade base	syn-sedimentary disturbances	of ash through water column		
Beacon Hill Formation	Volcaniclastic sandstone, siltstone and mudstone; abundant	Massive to thinly bedded, common normal	Turbidite facies, in part resedimented peperite derived		
(Bardon Quarry), JNC 907	glassy andesite grains and some sedimentary fragments in	grading; individual beds and laminae are	from subaqueous andesitic domes of the Bardon Hill		
	coarser sandstones	parallel-sided but locally convoluted	Complex		
Benscliffe Breccia Member,	Abundant andesite lapilli and small blocks in a coarse-	Massive, very poorly sorted, no visible	Long run-out subaqueous pyroclastic flow		
Beacon Hill Formation, JNC	grained, crystal-rich volcaniclastic sandstone matrix	stratification			
918 (Fig. DR 1c)					
Blackbrook Group					

South Quarry Breccia Member, Ives Head	Contorted rafts of mudstone and siltstone in a coarse, crystal-	Massively bedded	Volcaniclastic turbidite, epiclastic/pyroclastic origin		
Formation, JNC 917 (Fig. DR	rich volcaniclastic sandstone matrix; andesitic grains show limited textural variation		is indeterminant: if pyroclastic then possible secondary volcaniclastic turbidite ¹ , probable		
1b)	mined textural variation		subaqueous slump		
,	Madium agained valoraislastic conditions, dominantly	Middle port of a had as 2 m thick showing			
Ives Head Formation, JNC 836 (DR Fig. 1a)	Medium-grained volcaniclastic sandstone; dominantly composed of monolithological andesite grains	Middle part of a bed ca. 3 m thick showing pronounced normal grading	Volcaniclastic turbidite, epiclastic/pyroclastic origin is indeterminant: if pyroclastic then possible primary		
050 (DK 11g. 1a)	composed of mononthological andesite grams	pronounced normal grading	mass flow of pyroclastic debris ²		

Ives Head Formation, JNC 916

Medium-grained volcaniclastic sandstone; dominantly composed of monolithological andesite grains

From a thickly bedded succession of normally graded sandstones, siltstones and mudstones

Volcaniclastic turbidite, epiclastic/pyroclastic origin is indeterminant: if pyroclastic then possible primary mass flow of pyroclastic debris²

TABLE 2. Summary of interpreted U-Pb (zircon) dates (millions of years)

Sample ID	Stratigraphic Position	²⁰⁶ Pb/ ²³⁸ U date	± X	± Y	±Ζ	N	MSWD	Interpretation
846	Hanging Rocks Formation	556.6	6.4			4	-	Deposition
912	Bradgate Formation	561.85	0.34	0.66	0.89	7/12	1.2	Eruption/deposition
907	Beacon Hill Formation	565.22	0.33	0.65	0.89	2/5	0.42	Eruption/deposition
911	Beacon Hill Formation	ca. 613		-	-	-	-	Inherited, out of order
918	Benscliffe Breccia	569.08	0.45	0.73	0.94	2/12	0.8	Eruption/deposition
917	Ives Head Formation	611.28	0.57	0.83	1.06	youngest U-Pb date	-	Maximum age
836	Ives Head Formation	611.71	0.55	0.83	1.05	youngest U-Pb date	-	Maximum age
916	Ives Head Formation	612.15	0.70	0.93	1.14	youngest U-Pb date	-	Maximum age

⁽X) Internal or analytical uncertainty (abs, Myr).

⁽Y) Includes quadratic addition of tracer calibration error.

⁽Z) Includes quadratic addition of both tracer calibration and ²³⁸U decay constant errors.

GSA Data Repository item 2014xxx, Sample descriptions, U-Pb methods, data and
 interpretation is available online at www.geosociety.org/pubs/ft2014.htm, or on request from
 editing@geosociety.org or Documents Secretary, GSA, P.O. Box 9140, Boulder, CO 80301,
 USA.

Figure 1

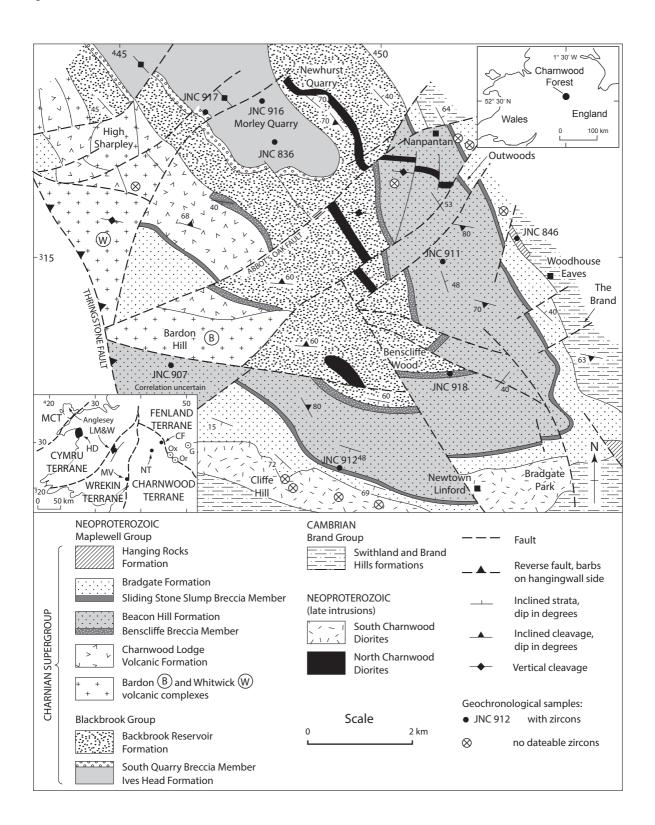
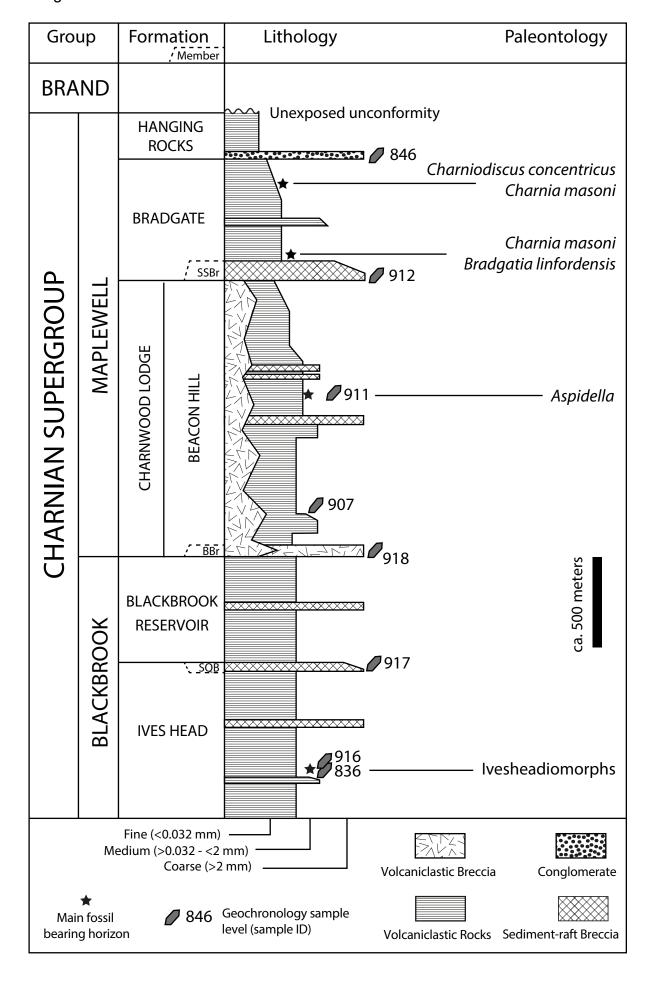


Figure 2




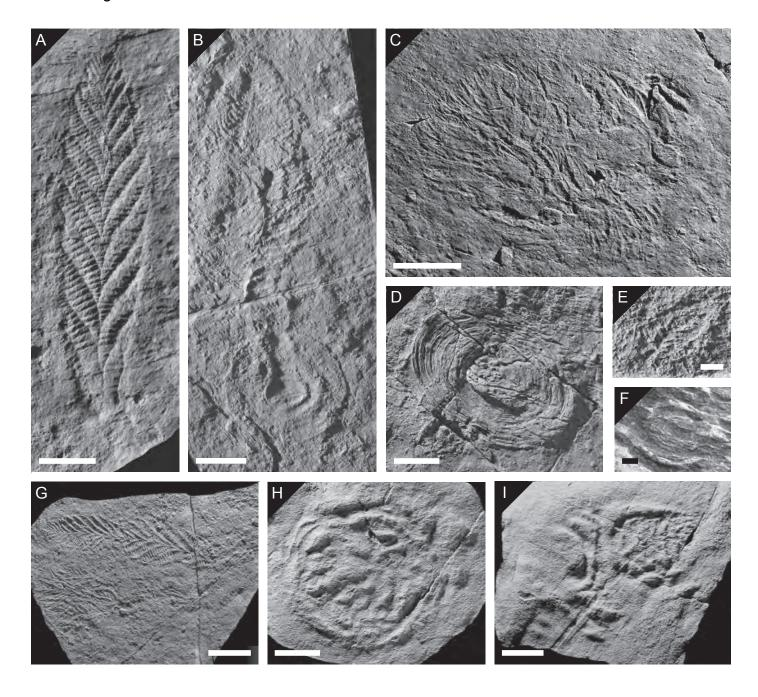
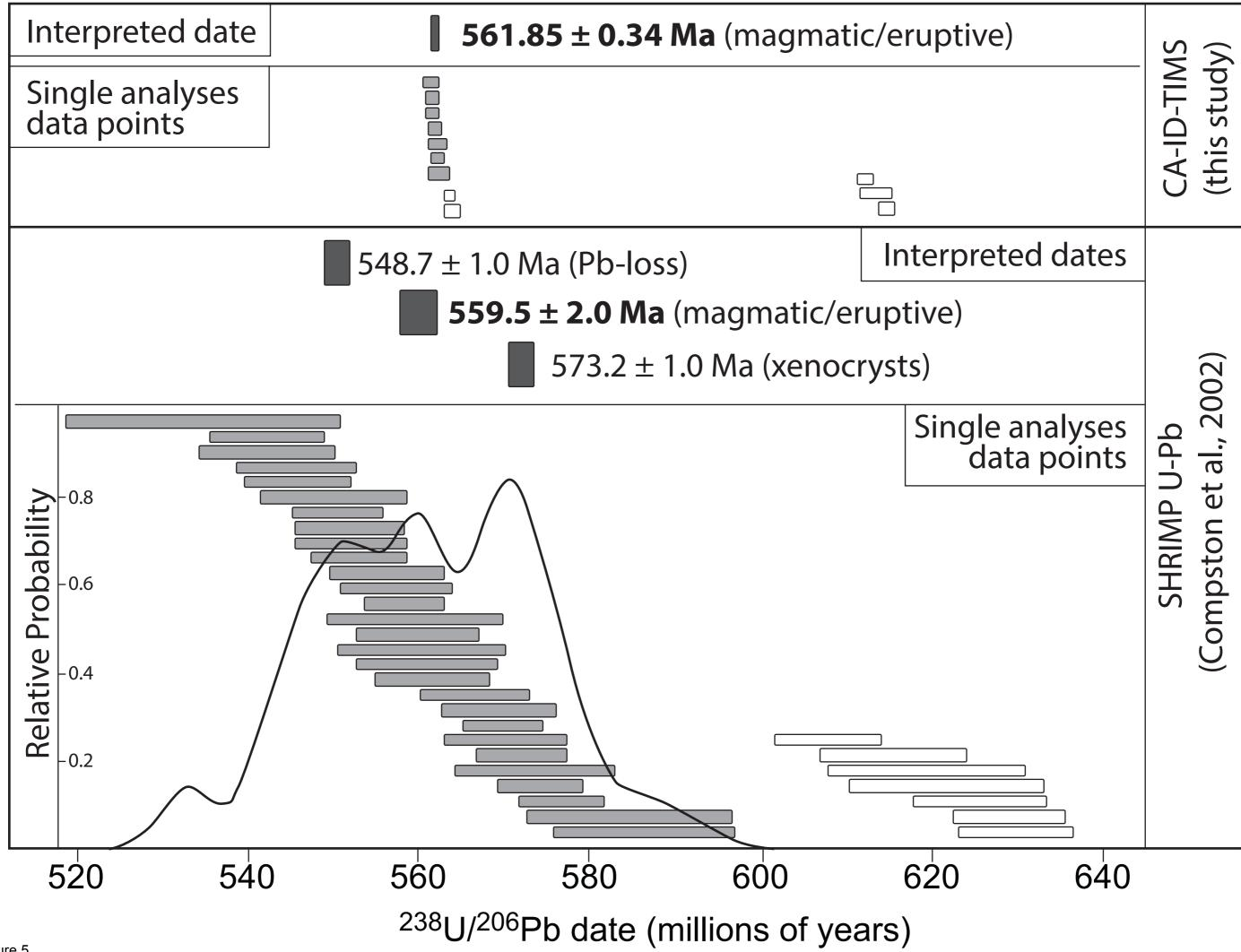




Figure 4





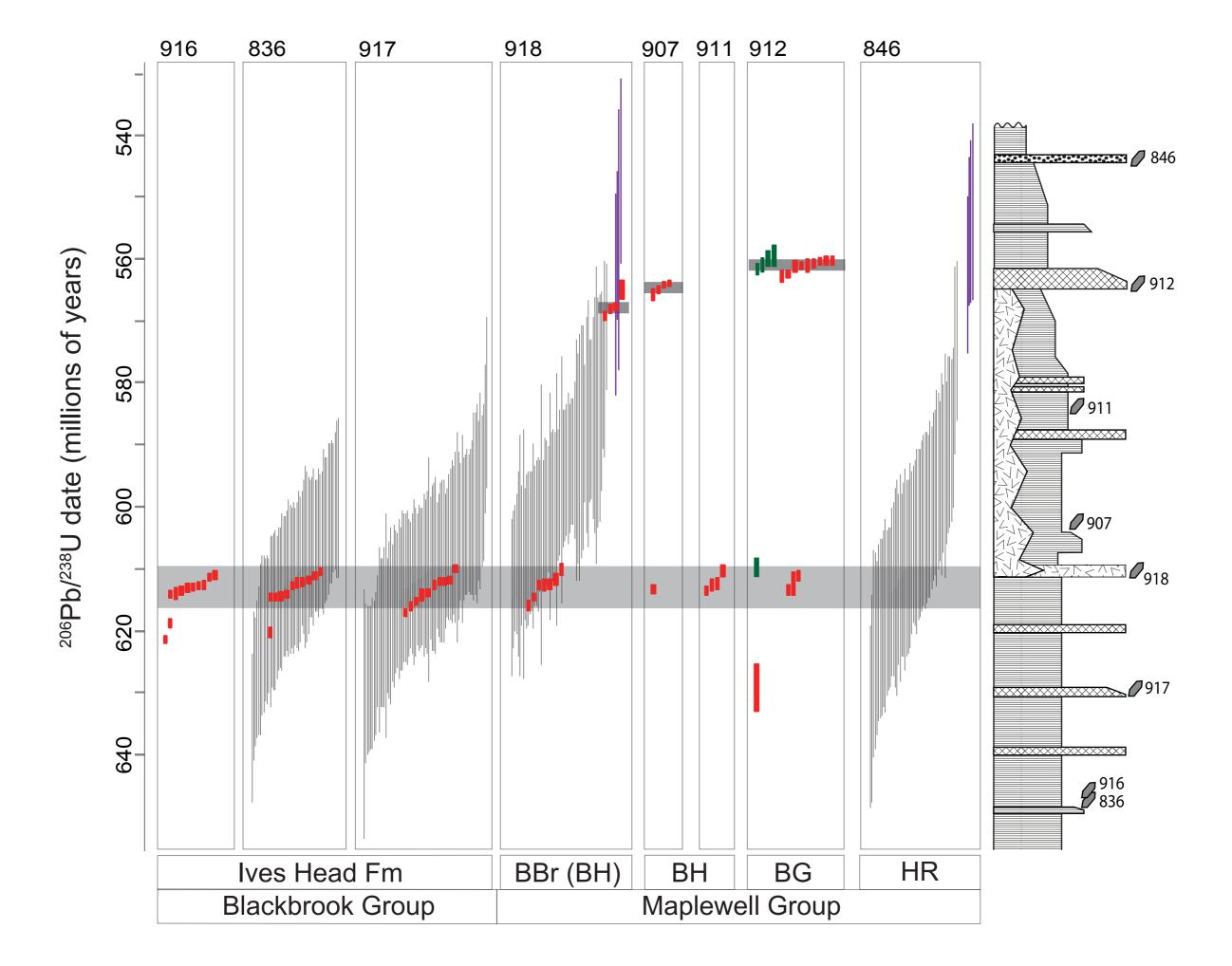


Figure 7

