Joint Defra / Environment Agency Flood and Coastal Erosion Risk Management R&D Programme

Dissemination of the revitalised FSR/FEH rainfall-runoff method

Science project: SC040029 Product Code: SCH00706BLER-E-E







The Environment Agency is the leading public body protecting and improving the environment in England and Wales.

It's our job to make sure that air, land and water are looked after by everyone in today's society, so that tomorrow's generations inherit a cleaner, healthier world.

Our work includes tackling flooding and pollution incidents, reducing industry's impacts on the environment, cleaning up rivers, coastal waters and contaminated land, and improving wildlife habitats.

This report is the result of research commissioned and jointly funded by the Defra / Environment Agency Flood and Coastal Erosion Risk Management R&D Programme, as part of the Environment Agency's Science Programme.

Published by:

Environment Agency, Rio House, Waterside Drive, Aztec West, Almondsbury, Bristol, BS32 4UD Tel: 01454 624400 Fax: 01454 624409 www.environment-agency.gov.uk

ISBN: 1844325733

© Environment Agency August 2006 All rights reserved. This document may be reproduced with prior permission of the Environment Agency.

The views expressed in this document are not necessarily those of the Environment Agency.

This report is printed on Cyclus Print, a 100% recycled stock, which is 100% post consumer waste and is totally chlorine free. Water used is treated and in most cases returned to source in better condition than removed.

Further copies of this report are available from: The Environment Agency's National Customer Contact Centre by emailing <u>enquiries@environment-agency.gov.uk</u> or by telephoning 08708 506506. You may also download free from: www.defra.gov.uk/environ/fcd/research

Authors:

T. R. Kjeldsen and M. Fry

Dissemination Status: Publicly available

Keywords: transfer|function|flood|forecasting

Research Contractor:

Centre for Ecology & Hydrology, Maclean Building, Crowmarsh Gifford, Wallingford, OX10 0HL 01491 833

Environment Agency's Project Manager:

Paul Webster

Science Project reference: SC040029

Science at the Environment Agency

Science underpins the work of the Environment Agency. It provides an up-to-date understanding of the world about us and helps us to develop monitoring tools and techniques to manage our environment as efficiently and effectively as possible.

The work of the Environment Agency's Science Group is a key ingredient in the partnership between research, policy and operations that enables the Environment Agency to protect and restore our environment.

The science programme focuses on five main areas of activity:

- **Setting the agenda,** by identifying where strategic science can inform our evidence-based policies, advisory and regulatory roles;
- **Funding science,** by supporting programmes, projects and people in response to long-term strategic needs, medium-term policy priorities and shorter-term operational requirements;
- **Managing science**, by ensuring that our programmes and projects are fit for purpose and executed according to international scientific standards;
- **Carrying out science**, by undertaking research either by contracting it out to research organisations and consultancies or by doing it ourselves;
- **Delivering information, advice, tools and techniques,** by making appropriate products available to our policy and operations staff.

Steve Killen

Steve Killeen

Head of Science

Executive Summary

Background:

Following the successful completion of the joint Defra / Environment Agency funded R & D project FD1913 Revitalisation of the FSR/FEH rainfall-runoff method, it was subsequently decided that additional effort was needed to effectively disseminate the new method to the wider hydrological community in the UK and beyond. Thus, the Environment Agency initiated the current project (SC040029) Dissemination of the revitalised FEH rainfall-runoff method.

<u>Aims</u>

The objective of this project is to facilitate the dissemination of the revitalised FSR/FEH rainfall-runoff method through the development of three individual products

- i) a free EXCEL spreadsheet implementation of the revitalised FSR/FEH design method,
- ii) a comprehensive software package supporting all modelling aspects of the revitalised FSR/FEH rainfall-runoff method, and
- iii) A supplementary report to the existing five-volume Flood Estimation Handbook (FEH)

<u>Results:</u>

The ReFH design spreadsheet was made available for downloading free of charge on the 19 January 2006 from a dedicated web-page hosted by the Centre for Ecology & Hydrology. Within two months of release, in excess of 250 individuals from public, private and academic institutions had downloaded a copy of the spreadsheet.

A comprehensive ReFH Flood Modelling Software package supports all aspects of the revitalised FSR/FEH rainfall-runoff method, including import, storage and retrieval of observed hydrometric data, estimation of parameters for the Revitalised Flood Hydrograph (ReFH) model through analysis of observed flood events, simulation of both observed and design flood events and, finally, reservoir routing functionalities. The software has been developed for the Windows platform and is accompanied by a comprehensive user manual. An application-oriented description of the revitalised FSR/FEH rainfall-runoff method is provided in a report supplementing the existing five-volume Flood Estimation Handbook. The report consists of six chapters providing a description of the ReFH model, methods for estimating the ReFH model parameters, a description of the ReFH design method, practical user guidance and two examples where the method has been applied to simulate a design hydrograph and to model an observed event, respectively.

Conclusions:

It is believed that the three products developed in this study will further facilitate the dissemination of the revitalised FSR/FEH rainfall-runoff method to the hydrological community in the UK. However, considering the success of the free spreadsheet, it is important to emphasise the need to adhere to best practice in flood risk analysis, i.e. to include and analyse local observed flood data where possible. This analysis cannot be carried out in the spreadsheet and access to the comprehensive software package (or another similar software implementation of the method) is necessary.

Contents

| Exe | executive Summary | | | | |
|---------------------------|--|----------------------------|--|--|--|
| Con | Contents | | | | |
| 1. | Introduction | | | | |
| 1.1 | 1 Background | | | | |
| 1.2 | The revitalised FSR/FEH rainfall runoff method 1 | | | | |
| 1.3 | 1.2.1 The FSR/FEH rainfall-runoff method 1.2.2 The revitalised flood hydrograph (ReFH) rainfall-runoff model 1.2.3 Loss model 1.2.4 Routing model 1.2.5 Baseflow model 1.2.6 Design method Dissemination strategy | 1 2 3 3 4 5 | | | |
| 2 | EXCEL spreadsheet version of design method | | | | |
| 3 | ReFH Flood Modelling software | 9 | | | |
| 3.1 | Introduction | 9 | | | |
| 3.2 | Model system structure | 9 | | | |
| 3.3 | 3.2.1 Data archiving 3.2.2 ReFH parameter estimation 3.2.3 Event modelling 3.2.4 Reservoir routing Computer requirements | 11 11 15 16 19 | | | |
| 4 | FEH supplementary report no. 1 | 20 | | | |
| 4.1 | Introduction | 20 | | | |
| 4.2 | Report contents | 20 | | | |
| 5 | Conclusions | 22 | | | |
| References & Bibliography | | | | | |
| List | of abbreviations | 24 | | | |

1. Introduction

1.1 Background

This report represents the final outcome of the Environment Agency-led R & D project SC040029 Dissemination of the revitalised FEH rainfall-runoff method, funded by the Joint Defra/Environment Agency Flood and Coastal Management R & D programme. The objective of the current project is to disseminate the revitalised FSR/FEH rainfall-runoff method to the user community via two separate software implementations of the method, a website, and an FEH Supplementary Report.

In 2002, the Centre for Ecology & Hydrology (CEH) in Wallingford was commissioned by the Joint Defra/Environment Agency Flood and Coastal Management R & D programme to undertake a revision of the existing FSR/FEH rainfall-runoff method (project FD1913) and to address the concerns raised by the user community. The outcome was the revitalised FSR/FEH rainfall-runoff method as described by Kjeldsen *et al.* (2006). In the current report only a brief summary of the method is presented. For a full description of the method and the associated procedures please refer to Kjeldsen *et al.* (2006) or the FEH Supplementary Report published as part of this project (Kjeldsen, 2006).

1.2 The revitalised FSR/FEH rainfall runoff method

1.2.1 The FSR/FEH rainfall-runoff method

The FSR/FEH rainfall-runoff method is a UK-based tool for design flood estimation often used alongside statistical methods for flood frequency analysis where estimates of complete flood hydrographs and flood volumes are required. The method was first documented in the Flood Studies Report (FSR) in 1975 (NERC, 1975) and further refined in subsequent Flood Studies Supplementary Reports published by the Institute of Hydrology. Volume 4 of the Flood Estimation Handbook (FEH) (Houghton-Carr, 1999) presented a comprehensive technical restatement of the method, but, despite some improvements, the basic model structure and the design estimation procedure remained largely unchanged from the first FSR version. The widespread use of the method has prompted valuable feedback from both the user communities, both practical and academic. The feedback included critical observations concerning specific procedures and areas in need of improvement.

1.2.2 The revitalised flood hydrograph (ReFH) rainfall-runoff model

At the core of the revitalised FSR/FEH rainfall runoff method is the revitalised flood hydrograph (ReFH) rainfall-runoff model, developed to constitute a radical improvement of the hydrological modelling aspects of the method but, at the same time, to resemble the existing FSR/FEH model as closely as possible to facilitate user acceptance and uptake of the method. As with the existing FSR/FEH model, the ReFH model consists of

three main model components: a loss model, a routing model and a baseflow model. The interactions between the three model components are illustrated in Figure 1.1, together with the required input variables (rainfall, initial soil moisture and initial baseflow) and model parameters.

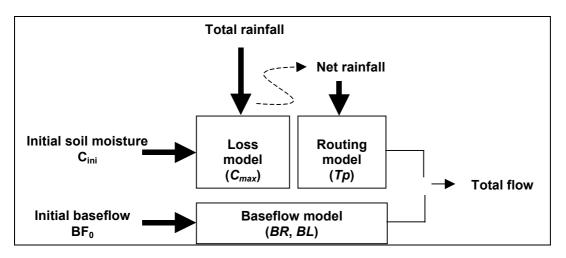


Figure 1.1 Schematic representation of the ReFH model

When simulating a flood event the role of the loss model is to estimate the percentage of total rainfall which is turned into direct runoff. Next, the direct runoff is routed to the catchment outlet using standard unit hydrograph convolution technique as specified by the routing model. Finally, the baseflow component is added to the direct runoff to obtain total runoff. Details of the three model components can be found in Kjeldsen *et al.* (2006) or in the FEH supplementary report published as part of this study (Kjeldsen, 2006); only a short summary is given here.

1.2.3 Loss model

The ReFH loss model is based on the Probability Distributed Model (PDM) developed by Moore (1985) and widely used in the UK for a variety of practical hydrological applications such as flood forecasting (Moore, 1999) and continuous simulation modelling (Faulkner and Wass, 2005). To derive the percentage runoff in the ReFH model, consider a rainfall pulse P_t falling on a catchment with soil moisture content C_t , then the excess amount of rainfall converted into direct runoff, q_t , can be estimated as

$$\frac{q_t}{P_t} = \frac{C_{t-1}}{C_{\max}} + \frac{P_t}{2C_{\max}}, \text{ for } t = 1, 2, 3, \dots \text{ and } C_{t+1} = C_t + P_t$$
(1.1)

where q_t/P_t is the ratio of rainfall transformed into runoff (percentage runoff) and C_{max} is the maximum soil moisture capacity within the selected catchment. Equation 1.1 is evaluated sequentially during the storm and if the total capacity of the soil is exceeded the percentage runoff will equal 100%. To begin the sequential calculation of losses, the model requires specification of the soil moisture content C_{ini} at the onset of the flood event, i.e. at time t = 0.

1.2.4 Routing model

In the ReFH model, routing of net rainfall (direct runoff) to the catchment outlet is based on the unit hydrograph concept. The original FSR/FEH model adopted a standard triangular-shaped instantaneous unit hydrograph (IUH) scaled to each catchment using catchment area and the time to peak (Tp) parameter. Based on analysis of observed events using the ReFH model, a kinked triangle has been adopted as the standard IUH. The shape of the IUHs used in the ReFH model and the FSR/FEH model, respectively, are shown in Figure 1.2.

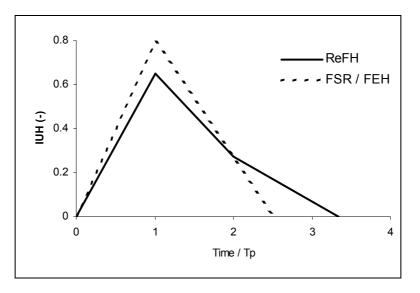


Figure 1.2 Comparison of the FSR/FEH and the ReFH standard shaped instantaneous unit hydrographs

The IUH is converted to a unit hydrograph for the required time step Δt by using the standard S-curve method as described in most hydrological text books.

1.2.5 Baseflow model

A new baseflow model has been developed for implementation in ReFH based on a linear reservoir concept with its characteristic recession defined by an exponential decay controlled by the baseflow lag (BL). The baseflow model in FSR/FEH was a constant value, independent of direct runoff. The baseflow model in ReFH, however, works on the assumption that the input to the baseflow reservoir is related to the rate of the surface runoff where recharge is BR times the surface runoff. The model can be developed as a recurrence formula, and links baseflow, z_t , to surface runoff as

$$z_t = k_1 q_{t-1} + k_2 q_t + k_3 z_{t-1}$$
 for t = 1, 2, 3, (1.2)

where q_t is the direct runoff defined by the routing model and the coefficients k_1 , k_2 and k_3 are constants and functions of the two baseflow parameters *BR* and *BL* (not shown here). Further details can be found in Kjeldsen (2006) and Kjeldsen *et al.* (2006). The actual model parameters are the baseflow recharge, *BR*, the baseflow lag, *BL*, and the initial baseflow, $z_0 = BF_0$, i.e. flow in the river just before the onset of the flood event.

1.2.6 Design method

The revitalised FSR/FEH rainfall-runoff method has been developed to allow design flood hydrographs to be generated for any catchment where the ReFH model parameters can be estimated. It is important to distinguish between the simulation of an observed event and the estimation of a design flood hydrograph. The latter is based on a design model constructed to produce the hydrograph of a specified return period when the input variables have been specified accordingly.

The design model is based on the ReFH model as illustrated in Figure 1.1, but requires probabilistic values of the input to be specified, i.e. a design hyetograph (depth-duration-frequency), initial soil moisture content (C_{ini}) and initial baseflow (BF_0). The design method was developed by forcing the peak flow of a flood event generated using the T-year rainfall to align with the corresponding T-year peak flow value derived from a statistical analysis. In addition, the revitalised FSR/FEH rainfall-runoff method developed seasonal input values for initial soil moisture and design rainfall.

A comprehensive description of the revitalised FSR/FEH rainfall-runoff method for design flood estimation, including description of how the method was developed, quantification of the flood generating mechanisms and examples of application is given by Kjeldsen (2006). A comparison between the FEH design method and the revitalised design method is shown in Figure 1.3 below.

| ReFH | design model | FEH design model | | |
|---------------|--|--|--|--|
| Return period | : T _{rain} = T _{flood} | T _{rain} ≠ T _{flood} | | |
| Seasonality: | Rainfall profile and depth, soil moisture and baseflow | Rainfall profile | | |
| Initial soil: | C _{ini} (SAAR, BFIHOST) | CWI (SAAR) | | |
| Rainfall: | FEH DDF model×season | FEH DDF model | | |

Figure 1.3 Comparison between the FSR/FEH and the revitalised FSR/FEH rainfall-runoff method for design flood estimation

The comparison indicates that the revitalised FSR/FEH rainfall-runoff method constitutes a move towards a more physically based framework where seasonality in the flood generating mechanisms (rainfall and initial soil moisture) is more easily adopted than in the original FSR/FEH framework.

1.3 Dissemination strategy

The original FSR/FEH rainfall-runoff method was developed in the early 1970s before desktop computing facilities were widely available. Thus, the method was designed with the intention that the calculations could be done manually within a reasonable time. As part of the FSR (I.6.8.6), a listing of FORTAN code for deriving design flood hydrographs using the FSR method, including deriving rainfall profiles and performing the unit hydrograph convolution, was made available for users.

With the advent of personal computers, software packages were made available to the user community to facilitate the use of the method, especially Micro-FSR (IH, 1991), Isis (Wallingford Software, 2005) and Mike 11 (DHI, 2005) which are widely distributed and used in the UK.

Because of the widespread use of the FSR/FEH method, it is likely that other organizations have produced more in-house implementations not commonly available. In addition, the adoption of the method in other related areas of civil engineering, such as drainage engineering, has prompted the software implementations of the method or variants of the method in other software packages such as Micro Drainage (Micro Drainage Ltd) and InfoWorks (Wallingford Software Ltd).

To ensure a unified uptake of the revitalised FSR/FEH rainfall-runoff method, the Environment Agency commissioned the Centre for Ecology & Hydrology to produce a range of user-friendly tools supporting the dissemination of the method. Firstly, a userfriendly EXCEL spreadsheet implementation of the design method which has been made available unsupported but free of charge from the CEH website. Secondly, a more comprehensive ReFH Flood Modelling software package has been developed to enable users to estimate ReFH parameters through analysis of observed flood events and to conduct reservoir flood studies. Finally, a supplementary report to the existing fivevolume FEH providing a user-friendly presentation of the method is being published. The structure of this report documents each of the three outputs in the following three chapters.

2⁵Excel spreadsheet version of design method

Use of the revitalised FSR/FEH rainfall-runoff method to generate a design flood hydrograph is a relatively straight forward procedure, which lend itself well to implementation in a simple spreadsheet package. Thus, a relatively simple EXCEL implementation of the design method was produced (the ReFH design spreadsheet) and made available free-of-charge, but unsupported, through the CEH website:

http://www.ceh.ac.uk/sections/hrr/RevitalisationofFSRFEHrainfall-runoffmodel.html

In addition, a 17-page user guide (CEH, 2005) assisting in the installation and use of the spreadsheet was also made available free of charge via the CEH website:

http://www.ceh.ac.uk/sections/hrr/documents/ReFHSpreadsheet_UG_v1.3.pdf

The ReFH design spreadsheet consists of an introduction sheet and five core worksheets (Catchment, Rainfall, Models, Results and Audit) allowing the catchment and model parameters to be set up and the results viewed. Within these sheets catchment descriptors can be imported from the FEH CD-ROM and design rainfall and model parameters can be set, altered and overwritten. Having calibrated the Revitalised Flood Hydrograph (ReFH) rainfall-runoff model, the specified design flood hydrograph can be generated and the results viewed on the Results sheet. Values for model parameters can be adjusted and the effect on results viewed immediately.

Following successful setup and application of the design method, a report can be generated and viewed on the Audit sheet. This report provides an audit trail of the particular application of the revitalised FSR/FEH rainfall-runoff method. The report contains a summary of the settings used and the model results are presented in both tabular and graphical form. In addition users can add their own comments to this audit trail within each individual sheet. Screenshots of the worksheets are shown in Figure 2.1.

Comment boxes have been added to many of the cells where model input values are required to provide guidance on the appropriate value.

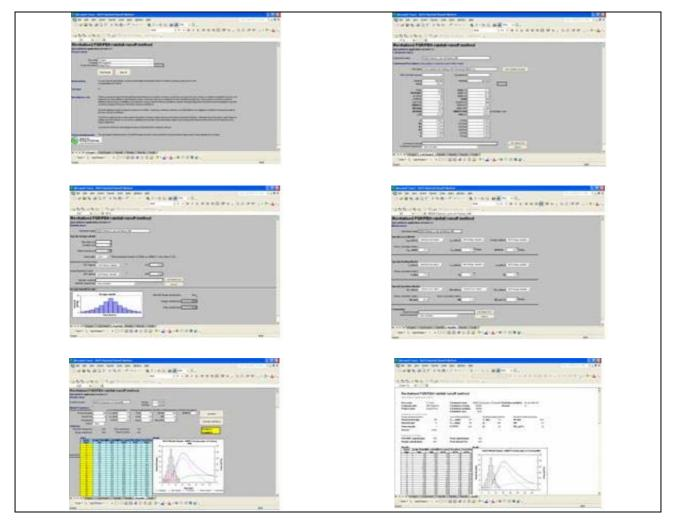


Figure 2.1 Screenshots of the six sheets in the ReFH design spreadsheet

Within the first 8 weeks from release into the public domain on the 19 January 2006, more than 250 downloads of the spreadsheet from both public and private institutions have been registered.

In Table 2.1 below is a snapshot of the comments made by people downloading the software, i.e. comments made before they have actually used the software.

Table 2.1 Comment made by people downloading the free spreadsheet

| Consultant Civil Engineer |
|---|
| When does this method become the best-practice approach to use? |
| Thank You |
| Nice to see this at last, (I hope) |
| I'm hoping that the results from your spreadsheet tie in with results from my 'in-house' version! |
| I am looking forward to using this. |
| The .exe file may be blocked by our fire wall. |
| I already have one that a student developed that we use in flood design but yours will have better QA. |
| Thank you for thisand free, what more can I say. |
| Just testing your download mechanism to ensure that our users can obtain this spreadsheet without difficulty. |
| Useful work and I wish to learn more about it |
| yo soy un elefante |
| haven't downloaded yet to comment fully but the consept of bringing the FSR/FEH method(s) to a broader community are welcome. |
| Hopefully the Civil Engineering community will take this on board in earnest as at present their submissions are little more than |
| wishful thinking with an MICE badge attached to sell it. |
| None |
| MSc Water Engineering (Flood Modelling Research) |
| Research university project |
| When will the new manual for using the Refh system and new revised FEH CD be available? |
| Is there a similar spreadsheet for the existing FEH runoff method? |
| Using ReFH in teaching |
| |

The comments illustrate both the anticipation and confusion in the user community. The confusion commonly reflects a misunderstanding of the fact that, though the two methods share the same purpose, the revitalised FSR/FEH rainfall-runoff method is very different from the FSR/FEH rainfall-runoff method.

3 ReFH Flood Modelling software

3.1 Introduction

The ReFH Flood Modelling software is a Windows application supporting the procedure for analysing and modelling of both observed and design flood events in the UK as described by the revitalised FSR/FEH rainfall-runoff method.

The main purpose of the revitalised FSR/FEH rainfall-runoff method is to enable the simulation of both design and observed flood hydrographs in the UK. However, the first necessary step in any analysis is to estimate the four main ReFH model parameters for the particular catchment under consideration. The ReFH model parameters can be estimated quickly using generalised equations based on catchment descriptors provided by the FEH CD-ROM. In flood hydrology, however, it is generally recommended that whenever local data are available they should be included in the analysis. The procedure for estimating the four main parameters of the ReFH model through analysis of observed sub-daily flood event data is described by Kjeldsen (2006) and involves collection and analysis of hydrological data such as rainfall, runoff and evaporation. The procedure is relatively computationally intensive and it is recommended that appropriate software, such as the ReFH Flood Modelling Software, should be applied.

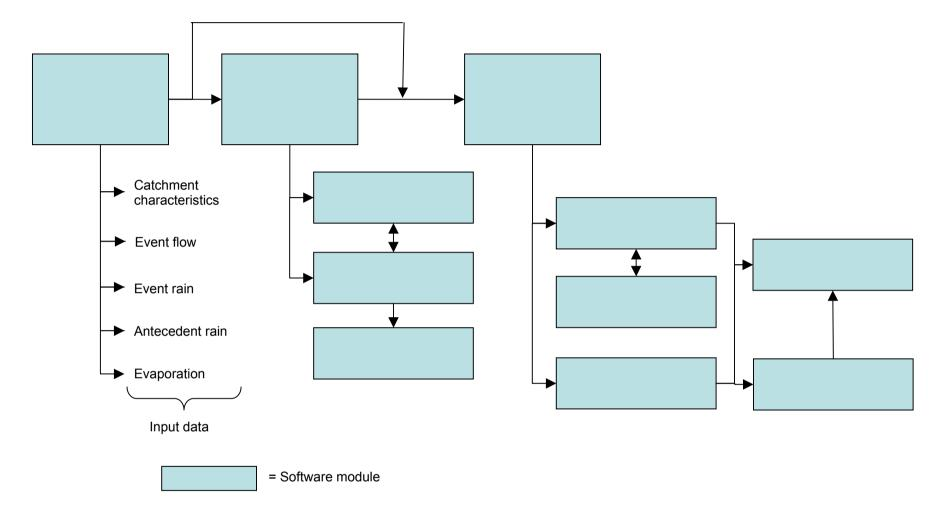
3.2 Model system structure

In addition to everything available in the spreadsheet, the ReFH Flood Modelling software can assist in the following tasks

- (i) Archiving of observed flood event data
- (i) Estimation of the ReFH model parameters through analysis of observed events
- (ii) Modelling of observed and design flood events
- (iii) Reservoir routing

The software can be linked to most standard database systems, thereby providing the opportunity to build up a structured archive of observed flood events collected from different studies.

A schematic representation of the main modules and input data are shown in Figure 3.1.





10

The software package is accompanied by a comprehensive user manual (CEH, 2006) detailing the functionalities available within each of the modules shown in Figure 3.1. A summary of the major functionalities is provided below.

3.2.1 Data archiving

Despite the frequently stated recommendation that local observed data should be used in flood risk analysis whenever possible, details in Vol. 4 of the FEH of how to analyse observed flood events were presented in an appendix rather than in the main report. It is a stated aim of the current project to facilitate the analysis of observed flood event data.

One of the main hurdles when considering observed data is the effort required to bring the data into a common format suitable for analysis. The data importing and archiving functionality of the ReFH software allows users to import and store hydrometric data, i.e. event rainfall and flow, daily average antecedent rainfall and evaporation, in a specified database. The data are imported from external files and can be in both free format or in a format specified by the most common data supplier, the Environment Agency. The software also has a powerful plotting facility allowing different data series, mainly event rainfall and runoff, from different input series to be plotted on the same graph as shown in Figure 3.2.

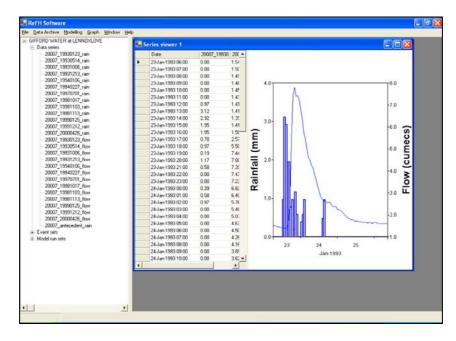


Figure 3.2 Example of data plotting functionality

The plotting functionality provides a first visual inspection of the data material before proceeding to the next phase of the flood event analysis.

3.2.2 ReFH parameter estimation

Estimation of the four ReFH model parameters (*BL*, *BR*, C_{max} , *Tp*) from observed flood events is a two-stage procedure. First, the two baseflow parameters (*BL* and *BR*) are estimated by fitting the baseflow model to the recession part of the observed hydrograph.

Dissemination of the revitalised FSR/FEH rainfall-runoff method (SC040029)

Secondly, the loss model and routing model parameters (C_{max} and Tp) are estimated jointly through an optimisation procedure seeking to minimise the difference between simulated and observed runoff considering all selected flood events. As part of the optimisation, it is also necessary to estimate the development of antecedent soil moisture content in order to obtain an estimate of the initial soil moisture content (C_{ini}) at the start of each flood event being considered.

From the initial *ReFH model parameter estimation* screen, shown in Figure 3.3, the user has access to a functionality defining the procedure for modelling the antecedent soil moisture for each individual flood event as well as the actual ReFH model parameter estimation procedures.

| 🖳 Event modelling | | |
|--|--|----------------|
| Event modelling Event set Name FEHSR_Chapter6 Event set comment Event set comment Zalan-1933 20007_19330123. 20107_19330123. 20007_1933013. 13May-1933 20007_19330164 12Oec-1933 20007_19331213. 12Oec-1933 20007_19331213. 22-6c-1933 20007_1933112 26-Feb-1934 20007_1934213 2005-1934/20007_1934022 29362 26-Feb-1934 20007_1934202 20007_1934202 20007_1934402 2001 193422 2001 193422 2001 193422 2001 193422 2001 193422 2001 193422 2001 193422 2001 193422 | Event set parameters Tp (hours) 4.22 optimised FC (mm) 66.229 catchment descriptors Tp (hours) 4.22 optimised SM (mm) 3.281 optimised Up 0.65 ReFH design str CMax (mmi) 434.594 Uk 0.800 ReFH design str RD (mm) 0.300 catchment descriptors BL 59.50 optimised DK 0.800 catchment descriptors BR 1.37 optimised Edit / Optimise parameters Edit / Optimise parameters Edit / Optimise parameters Edit / Optimise parameters | |
| 30-Jun-1997 20007 19970701 20007 199707 33.95 M Event Event 23-Jan-1993 Use event date Event comment Start date / time 23-Jan-1993 06:00 Timestep 1.00 Rainfall series 20007_19930123_tain Image: Start date / time 23-Jan-1993 06:00 Image: Start date / time Flow series 20007_19930123_tain Image: Start date / time Image: Start date / | Event data Event 23-Jan-1393 0.0 -0.0 | Flow (currecs) |
| Add event Remove event | OK C. | ancel |

Figure 3.3 ReFH model parameter estimation start screen

In the following, each of the three modules: *Antecedent soil moisture modelling, baseflow parameter estimation* and *Optimise ReFH model parameters* are described in more details.

Antecedent soil moisture modelling

The initial soil moisture content (C_{ini}) for each flood event can be obtained simply as a fixed value (or fraction of C_{max}) or through hydrological modelling of the soil moisture content for a period of up to two years prior to the start of the flood event using daily average catchment rainfall and evaporation as described by Kjeldsen (2006). The screen where the user chooses how to estimate C_{ini} and the necessary setup for the modelling option are shown in Figure 3.4.

| 💀 Set event soil moisture | | | | |
|---|--|--|--|--|
| C User defined Cini for this event Cini (mm) | | | | |
| • Model soil moisture with antecedent rainfall | | | | |
| Antecedent rainfall series 20007_antecedent_rain 💌 Manage archive | | | | |
| Evaporation data | | | | |
| Annual mean daily evaporation (mm) (used as seed for sinusoidal series) C Use archived evaporation series | | | | |
| | | | | |
| Initial soil moisture 66.229 | | | | |
| Set pre-event rainfall: | | | | |
| ◯ Use pre-T0 event data to model Ciniat T0 | | | | |
| • Use fixed volume of rainfall between 9:00 am and event T0 | | | | |
| Rainfall volume (mm) between 9:00 am 4.76 and T0 | | | | |
| OK Cancel | | | | |

Figure 3.4 Options and setup for modelling of initial soil moisture content (*C*_{ini})

Examples of time series of the driving rainfall and evaporation are shown in Figure 3.5 plotted together with the resulting soil moisture content.

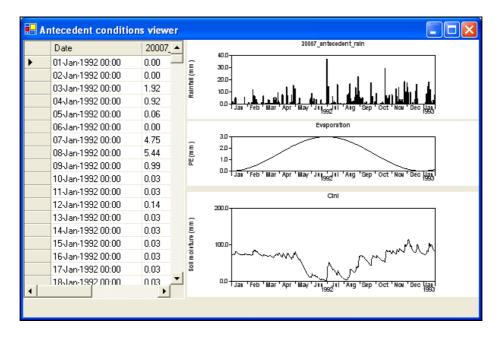


Figure 3.5 Daily average rainfall, evaporation and the resulting soil moisture content

Good estimates of C_{ini} are important when modelling the actual flood events as the soil moisture content plays a significant role in determining the percentage runoff. A rainfall event imposed on a catchment that is initially dry will result in a smaller percentage runoff than a similar rainfall event imposed on a wet catchment.

Optimise ReFH model parameters

The main screen for controlling the estimation of the ReFH model parameters is shown in Figure 3.6. For each parameter, the user is given a choice of estimation procedure. Each

Dissemination of the revitalised FSR/FEH rainfall-runoff method (SC040029)

parameter can be estimated either as (i) a user-defined value, (ii) using catchment descriptors or (iii) through a parameter optimisation procedure. For some parameters, a fourth option for using ReFH design standard values is available and should preferably be chosen where possible. Having chosen to estimate a particular parameter through optimisation, it is necessary to define an upper and lower limit of the search interval as well as an initial value. Details of the optimisation procedure are described by Kjeldsen (2006).

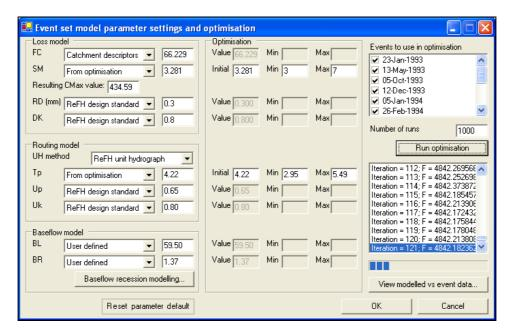


Figure 3.6 ReFH model parameter estimation functionality

To carry out the optimisation, a version of the hill-climbing multivariate optimisation routine (Rosenbrock, 1960), has been implemented in the software. The optimal solution is defined in terms of the mean square error (MSE) defined as the mean squared difference between observed and simulated runoff added up over all considered flood events. In principle, there is no limit to the number of model parameters that can be included. However, Kjeldsen *et al.* (2006) found that, in practice, the search for an optimal parameter set should be limited to two parameters, C_{max} and Tp, controlling the loss and routing models, respectively. For each optimisation run, the software has to reestimate the initial soil moisture content (C_{ini}) as the maximum soil depth (C_{max}) is likely to have changed, hence the link between the modelling of the antecedent soil moisture modelling and the ReFH model parameter estimation in Figure 3.1.

The two baseflow parameters (*BL* and *BR*) should ideally be estimated through explicit modelling of the recession part of the observed hydrographs as described below.

Baseflow parameter estimation

The baseflow parameter estimation functionality is activated from within the *ReFH model parameter optimisation* menu, but has to be considered before estimating the remaining two model parameters C_{max} and Tp. An example of the functionality is shown in Figure 3.7.

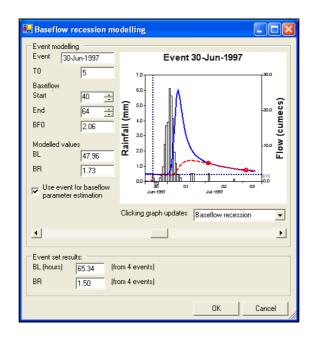


Figure 3.7 Baseflow parameter estimation module

For each event, two points on the recession have to be selected, defining end-of-directrunoff and end-of-recession. Combined with an estimate of initial baseflow, the software will estimate the two baseflow parameters *BL* and *BR* as outlined by Kjeldsen (2006) for the particular event under consideration. For each observed event it has to be decided if the recession is considered sufficiently long for enabling a reliable estimate of the baseflow parameters. The final estimates of catchment values of the parameters are derived as an average of the estimates from the selected events.

3.2.3 Event modelling

Having obtained a fully calibrated ReFH model for a specific catchment, the next step is to simulate the catchment response to a particular rainfall-event combined with a specific value of the initial soil moisture content (C_{ini}) and initial baseflow (BF_0). The software enables the simulation of the catchment response to both observed rainfall events and design rainfall events. The two options are shown in Figure 3.8.

| Cot input minfall | | Est input minfall |
|---|---|--|
| Model run set [2007_26_04_00] Input rainfall series / Model run | Model run name Use rain series name Design Read Rainfall series Data series Data series Data series Data series Data date Duration Cini Set initial sol moisture method. Vew write-setent conditions. | Model run set 20007_26_04_00 Input rainfall series / Model run Model run name Use rain series name Design Real Timestep (hours): Recommended design function = Return Peol (years): Recommended design duration = Return Peol (years): Season: Season: Season: Season: Season: Avail reduction factor Arail reduction factor (Abd design rainfall series) Arail reduction factor |
| Add observed rainfall series | View andoesen conditions | Add observed rainfall series |
| Remove selected rainfall series | | Remove selected rainfall series |
| | < Back Next> | < Beck. Next > |

Figure 3.8 Modelling of an observed or a design flood event

Modelling of an observed event requires specification of a rainfall series available on the database as well as specification of the initial soil moisture content (C_{ini}) and the initial baseflow value (BF_0) for the particular event under consideration. The options for specification of C_{ini} are similar to those described above as part of the ReFH model parameter estimation method.

Simulation of a design event requires a design rainfall event (depth-duration-frequency) to be specified as well as design values of C_{ini} and BF_0 . The procedure for simulating a design flood event is described in detail by Kjeldsen (2006) and is similar to the procedure implemented in the free EXCEL spreadsheet described in Section 2 of this report.

3.2.4 Reservoir routing

Within the ReFH software, the reservoir routing option has two main functionalities. First, it allows for a simple routing of a flood hydrograph through a reservoir and modelling the resulting outflow hydrograph and water level in the reservoir. Secondly, the reservoir Lag-time (RLAG) can be estimated for use in design flood reservoir routing. Each of the two functionalities are described below

Modelling reservoir routing

The reservoir routing routine implemented in the ReFH Flood Modelling Software has been adopted from IH Report 114 by Reed and Field (1992) and requires information related to basic reservoir geometry and reservoir operating rules as shown in Figure 3.9.

| 🔜 Reservoir | | | | | | | |
|-----------------------------|--------------|---------------|--------------|-----------|---------------|------------|--------|
| Reservoir name | Colt Crag | 3 | | | | | |
| Comment | From rep | port 114 | | | | | |
| Datum level (m) | 0 | | | | | | |
| Area at datum (km2) | 0.85 | | | | | | |
| Area growth rate (km2/m) | 0.1 | | | | | | |
| Rain area (km2) | 0.5 | _ | | | | | |
| Rating method | Rating e | quations | | | • | | |
| Add | HMin | HMax | B | c | D | E | |
| Delete | 0 0.307 | 0.307 9999 | 67.2 64.1 | 1 1 | 0 | 1.5 1.5 | 4 |
| | HMin HMax | 0 0.307 | B | 67.2 1 | D (m) E | 0 | Update |
| | | | | | | ОК | Cancel |

Figure 3.9 Specification of reservoir geometry and operating rules

Reservoir geometry essentially describes that rate of change of area as the water level increases. The following values are required:

- Datum level
- Area at datum
- Area growth rate
- Rain area: area of the reservoir that receives rainfall

The rating can be set up by one of two methods:

- Rating equations
- Rating table

Rating equations can be up to 20 parts, each defining the relationship between reservoir water level and reservoir outflow from water level H_{min} to H_{max} through the equation:

$$Q = B * C * (H - D)^{E}$$

where *H* is the reservoir level and *Q* the outflow. Within IH Report 114 many of the reservoirs are expressed with a single B^*C value, which should be stored within the B field, with C set to 1. Rating tables can also be up to 20 parts, each defining the flow at a given water level.

Estimation of reservoir lag

The effect on a flood hydrograph when routed through a reservoir is to lag and attenuate the resulting outflow hydrograph. The more that a reservoir attenuates the inflow hydrograph the longer the duration of the most critical storm becomes, which is reflected in the adjusted equation for the critical duration as

 $D = (RLAG + Tp)^*(1 + SAAR / 1000)$

where *RLAG* is the reservoir lag. The procedure for estimation of RLAG implemented in the ReFH software is described by Houghton-Carr (1999) and illustrated in Figure 3.11

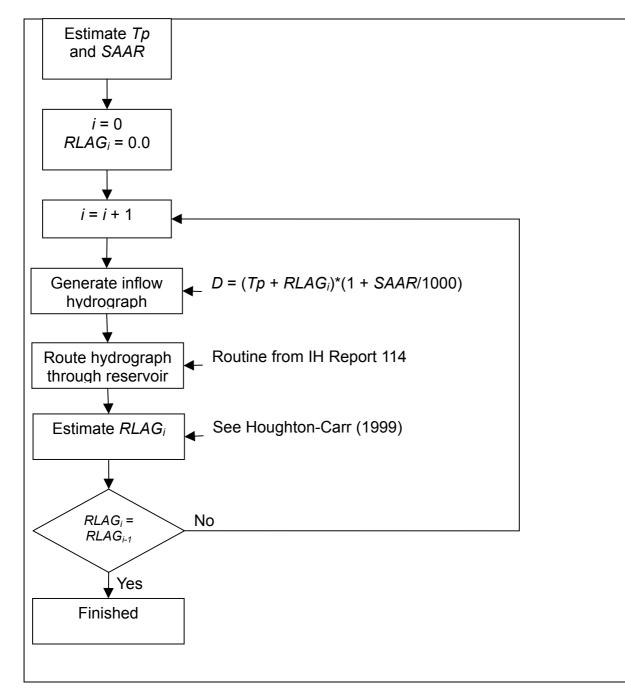


Figure 3.11 Procedure for estimation of reservoir lag RLAG

3.3 Computer requirements

The ReFH Flood Modelling software uses Microsoft's .Net framework, which is commonly installed on Windows PCs. If using an earlier version of Windows, or if the .Net framework is not installed already, the installation program will install the .Net framework on the PC, which may take some time. The minimum specifications for running the .Net framework, according to Microsoft, are:

Processor

Minimum: 600 megahertz (MHz) Pentium processor, or an AMD Opteron, AMD Athlon64 or AMD Athlon XP processor Recommended: 800 MHz Pentium processor, or an AMD Opteron, AMD Athlon64 or AMD Athlon XP processor

Operating system

Windows 98 or above

<u>RAM</u>

Minimum: 128 megabytes (MB) Recommended: 256 MB

<u>Screen size</u>

Minimum: 800 x 600 256 colours Recommended: 1024 x 768 High Colour — 16-bit

4 FEH Supplementary Report No. 1

4.1 Introduction

The final component of the dissemination strategy is the publication of an applicationoriented user guide to the revitalised FSR/FEH rainfall-runoff method in the form of a supplementary report to the existing five volume Flood Estimation Handbook (FEH). This report will be the first of a number of FEH Supplementary Reports that will be produced when significant changes to the FEH procedures are recommended following research.

4.2 Report contents

FEH Supplementary Report No. 1 consists of six chapters describing the ReFH model, model parameter estimation procedures, the accompanying design package for simulating design flood hydrographs and two examples of how to use the method. A description of the contents of the report is provided below:

Chapter 1: Introduction

This provides a brief introduction to the background of the revitalised FSR/FEH rainfallrunoff method and the historic development of rainfall-runoff based design flood hydrology in the UK. This chapter also provides a guide to the contents of the report.

Chapter 2: The Revitalised Flood Hydrograph (ReFH) model

This chapter provides a description of the structure of the ReFH rainfall-runoff model, which has been developed as an alternative to the FSR/FEH unit hydrograph and losses model described in FEH Vol. 4 (Houghton-Carr, 1999). The material in this chapter is intended as an overview, and more detailed descriptions of some of the model components can be found in the accompanying appendices.

Chapter 3: ReFH model parameter estimation

The ReFH model parameters can be estimated either through analysis of observed events at gauged sites or, at ungauged sites, through the use of catchment descriptor based predictor equations. A discussion on the use of donor sites offers assistance on estimating model parameters at ungauged sites through information transfer from gauged sites to ungauged sites.

Chapter 4: T-year flood estimation

The application of a procedure for generating design flood hydrographs using the ReFH model is described in this chapter. The method requires a design rainfall event to be specified along with a design value of the initial soil moisture content. Each input parameter in the design procedure is explained and examples of application are provided

for each step to guide users. The background and development of the procedure are outlined in Appendix D.

Chapter 5: Application - considerations and limitations

This chapter discusses practical aspects of applying the ReFH model and highlights issues where the revitalised FSR/FEH rainfall-runoff method is likely to be used but where no specific research has been conducted at present. The issues include: return period assessment of notable flood events, probable maximum flood estimation, reservoir routing, disparate subcatchments, and land use effects.

Chapter 6: Worked examples

This chapter contains two examples of how to apply the revitalised FSR/FEH rainfallrunoff method for analysing the flood hydrology of a catchment. In the first example, a 100-year design flood is generated and in the second example, a notable observed flood event is simulated.

References

Appendix A: The ReFH loss model

Appendix B: The ReFH antecedent soil moisture accounting model

Appendix C: ReFH model parameters for 101 catchments.

Appendix D: Calibration of the ReFH design method

5 Conclusions

The objective of this project was to disseminate the revitalised FSR/FEH rainfall-runoff method to the wider hydrological community through the production of three individual components: a free EXCEL spreadsheet implementation of the design method, a comprehensive software package supporting the ReFH model and, finally, a supplementary report to the existing five-volume Flood Estimation Handbook.

The ReFH design spreadsheet implementation of the design method was made available for download from a designated CEH website on the 19 January 2006. The interest in the free software has been very encouraging, with in excess of 250 downloads within the first months. The individuals downloading the software are affiliated to private companies, public authorities and regulators, and academic institutions.

The ReFH Flood Modelling software is a comprehensive modelling system supporting the analysis of observed flood events using the revitalised FSR/FEH rainfall-runoff method, in particular for estimation of the ReFH model parameters. The availability of a software package assisting in the parameter estimation will make it easier for hydrologists to follow best practise, i.e. to include information from relevant gauged sites when available.

Though the two remaining items, the comprehensive software and the supplementary report, have not yet been released into the public domain, it is believed that they will further facilitate the dissemination procedure. However, considering the success of the free spreadsheet, it is important to emphasis the need to adhere to best practise in flood risk analysis, i.e. to include and analyse local observed flood data where possible. This analysis cannot be carried out in the spreadsheet and access to the comprehensive software package (or another similar software implementation of the method) is necessary.

References & Bibliography

Centre for Ecology & Hydrology 2005 The revitalised FSR/FEH rainfall-runoff method – User guide to spreadsheet implementation of the revitalised FEH rainfall-runoff method v1.3. Centre for Ecology & Hydrology, Wallingford, UK.

Centre for Ecology & Hydrology 2006 *ReFH Flood modeling software – user guide v1.0.* Centre for Ecology & Hydrology, Wallingford, UK.

DHI Water & Environment 2003 *MIKE 11 A modeling system for Rivers and Channels – User Guide.* DHI Water & Environment, Hørsholm, Denmark.

Faulkner, D. S. and Wass, P. 2005 *Flood estimation by continuous simulation in the Don catchment, South Yorkshire, UK.* Water and Environment Journal, **19**, No. 2, 78-84.

Wallingford Software 2005 InfoWorks RS v.6.0, Wallingford Software Ltd, Wallingford, UK.

Institute of Hydrology, 1991 *Micro-FSR v2.1 – User Guide*, Institute of Hydrology, Wallingford, UK.

Institute of Hydrology, 1999 *Flood Estimation Handbook*, Institute of Hydrology, Wallingford, UK.

Kjeldsen, T. R. 2006 *The revitalised FSR/FEH rainfall-runoff method.* FEH Supplementary Report No. 1, Centre for Ecology & Hydrology, Wallingford, UK.

Kjeldsen, T. R., Stewart, E. J., Packman, J. C., Folwell, S. S. and Bayliss, A. C. (2006) *Revitalisation of the FSR/FEH rainfall-runoff method*. Technical Report FD1913/TR, Department of the Environment, Food and Rural Affairs, 133 pp.

Moore, R. J., 1999 *Real-time flood forecasting systems: Perspectives and prospects.* In: R. Casale and C. Margottini (eds.), Floods and landslides: Integrated Risk Assessment, Chapter 11, pp. 147-189, Springer.

Natural Environment Research Council, 1975 *Flood Studies Report*. Natural Environment Research Council, London, UK.

Reed, D. W. and Field, E. K. 1992 *Reservoir flood estimation: another look.* Institute of Hydrology Report No. 114, Institute of Hydrology, Wallingford, UK.

Rosenbrock, H. H. 1960 An automatic method for finding the greatest or least value of a *function*. Computer Journal, 4, 175-184.

List of abbreviations

FSR Flood Studies Report

ReFH Revitalised Flood Hydrograph

SAAR Standard average annual rainfall (mm)

Tp Time to peak (hours)