



Groundwater residence time in Malta

Marianne Stuart

With thanks to Manuel Sapiano, Miriam Micallef Sultana, Daren Gooddy, Louise Maurice, John Chilton, Tim Heaton and Peter Williams





© NERC All rights reserved

Project funded by EU Technical Assistance Programme

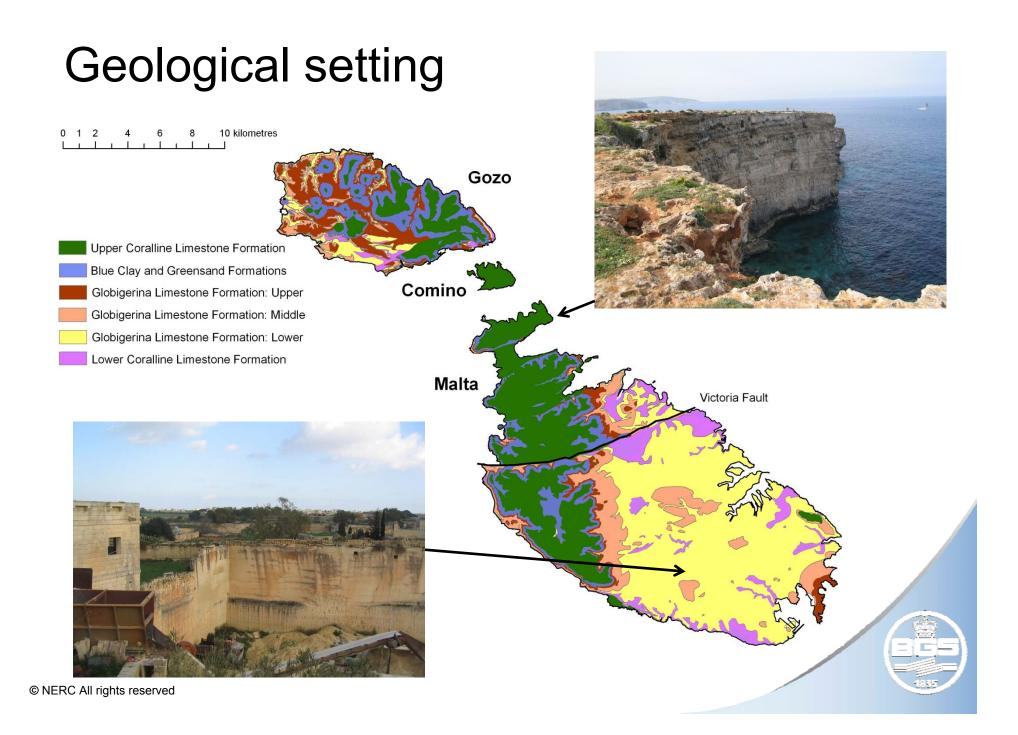
Malta: basic facts

- Area 316 km²
- Population 400k residents plus tourists
- >50% public supply from desalinated water
- 75k pigs, 20k cattle, 1 million poultry
- Main crops fodder, vegetables and flowers, potatoes, vines and orchards

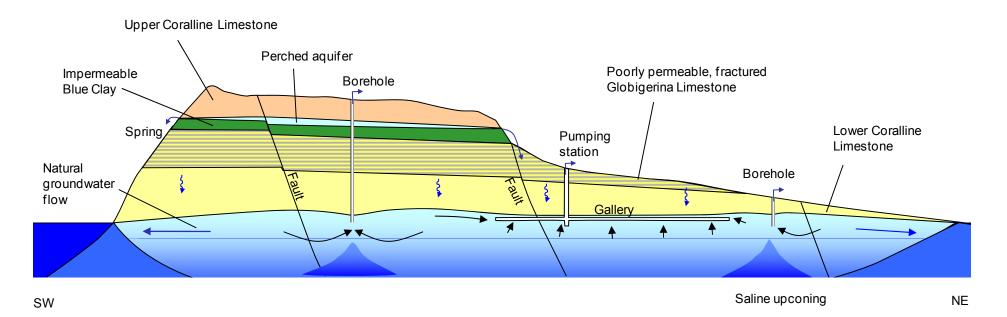








Conceptual cross-section



- Perched aquifers in Upper Coralline limestone supplying springs
- Sea level aquifers in Lower Coralline
- Water levels close to sea level due to pumping from boreholes and sea level galleries
- Saline upconing
- Gozo similar to western side but lower elevation

Hydrogeology

- Contrasts with many limestone islands:
 - low rainfall and high relief
 - complex hydrogeology with poorly permeable strata and perched aquifers
- Initially assumed to be rapidly responding karst limestone system:
 - surface karst features
 - enlarged fissures in quarry faces
 - rapid infiltration and water level response
 - reputedly ubiquitous coliforms
 - saturated nitrate varies spatially
- But some evidence of long residence time from:
 - relationship between volume of aquifer storage and annual recharge
 - tritium

Difficulties of dating water in island aquifers

- Understanding the flow regime

 water levels heavily influenced by abstraction
- ¹⁴C age indicator

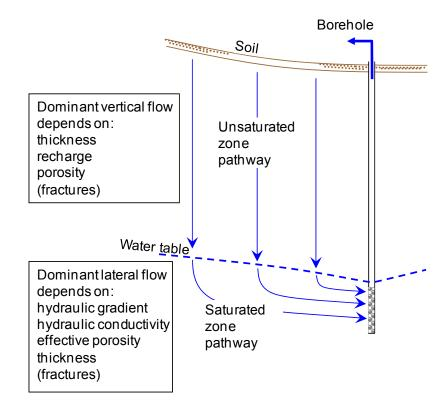
 compromised by carbonate dissolution
- Carbonate dissolution indicators (Mg, Sr and Li relative to Ca)
 – compromised by saline impact from coastal intrusion and upconing





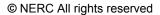
Determining the groundwater flow regime

- Groundwater age indicators:
 - CFC and SF₆
 - Tritium
 - Coliforms
- Geochemical processes:
 - Water and carbon stable isotopes
- Controls:
 - Water balance
 - Aquifer properties little available for Malta
 - Unsaturated zone thickness up to 100 m
 - Semi-permeable capping of MSL aquifers
 - Controls on water levels abstraction



Estimated water balance for 2002

Element of	water balance	10 ⁶ m ³ /year
Inflow	Precipitation	174
	Surface run off to sea	-24
	Evapotranspiration	-105
	Recharge from leaks	12
	Net inflow	57
Outflow	Public supply abstraction	16
	Private abstraction	15
	Subsurface outflow to sea	23
	Total outflow	54
Balance		3
Total aquifer storage		1.5 × 10 ⁹ m ³
Storage tin	ne (storage/inflow)	~26 years



Aquifer properties

Parameter	UCL	Globigerina	LCL	Chalk	Jurassic Limestone
Primary porosity (%)	41 – 45	32 – 40	7 – 20	34	14.5 – 19.1
Effective porosity (%)			10 – 15		
Matrix permeability (m/d)	9 × 10 ⁻⁴	9 × 10 ⁻³	<ucl< td=""><td>6.3 × 10⁻⁴</td><td>1 × 10⁻⁴ – 0.018</td></ucl<>	6.3 × 10 ⁻⁴	1 × 10 ⁻⁴ – 0.018
Aquifer hydraulic conductivity (m/d)			35		
Transmissivity (m²/d)			8 – 86	410 – 1800	139 – 318
Travel time unsaturated zone (m/year)	0.39 – 0.42	0.43 – 0.54	1.2 – 1.7	0.8-1*	1.1*


* Value estimated from porewater profiles

Groundwater sampling sites



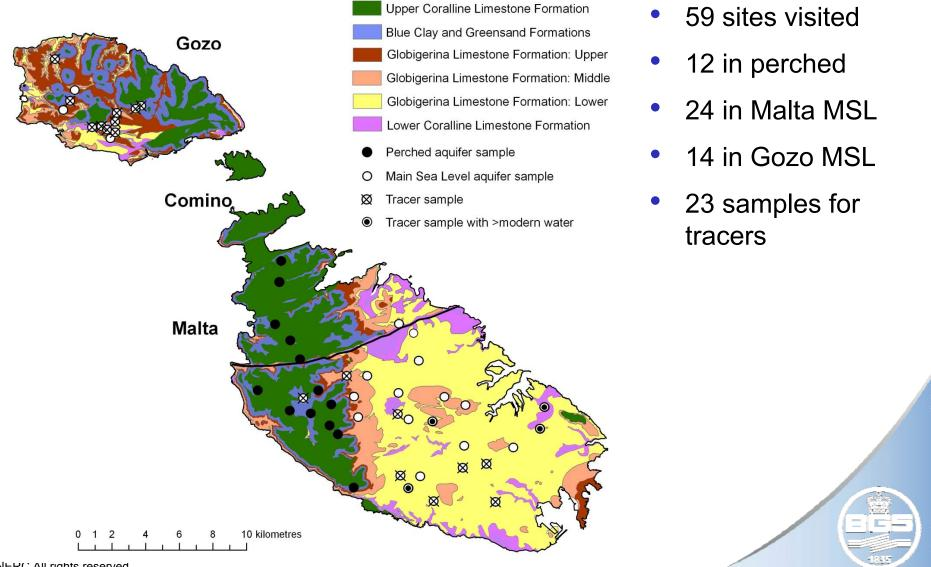




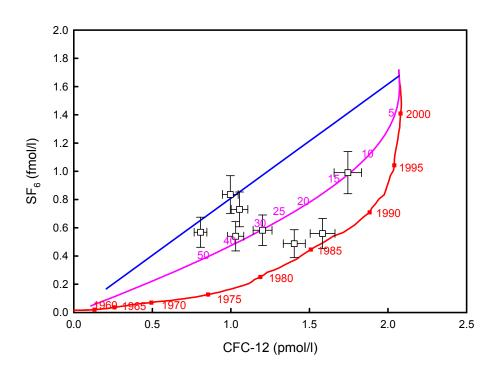


© NERC All rights reserved

Groundwater sampling sites and tracers



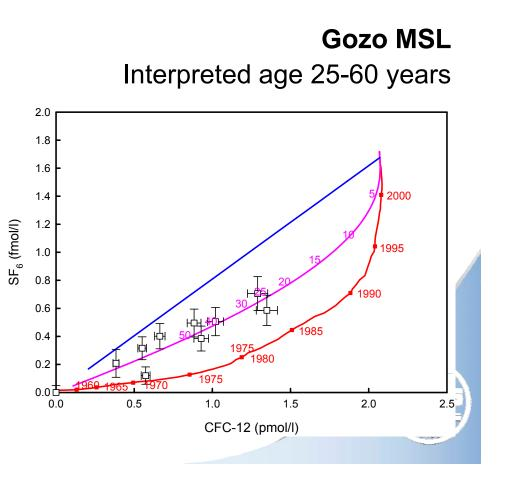
Saturated zone age from CFCs & SF₆



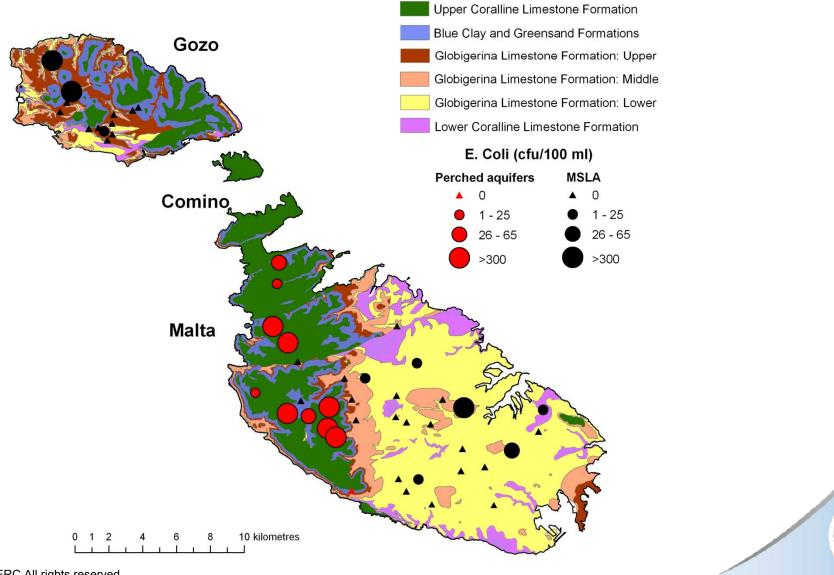
Tritium data suggested about 40 years in total

Malta MSL

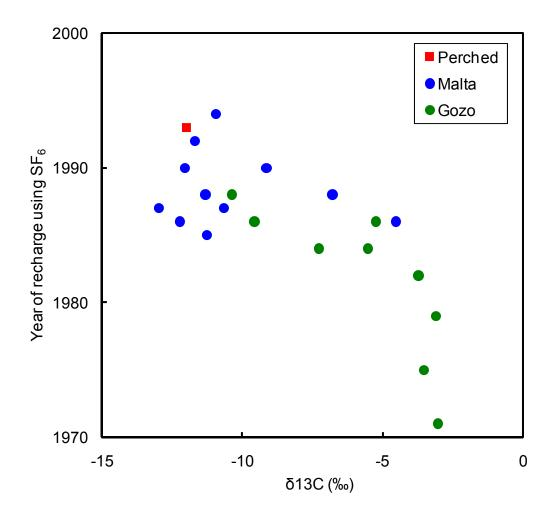
Interpreted age 15-40 years



Detections of coliforms



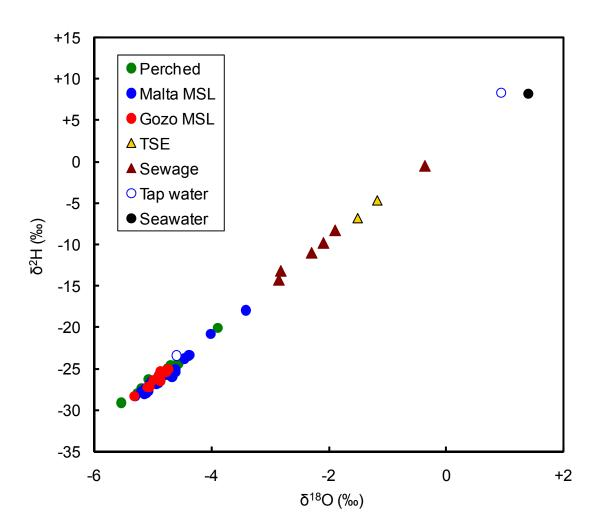
SF_6 age and $\delta^{13}C$



- Expect high ¹³δC in much older waters
- May indicate old, evolved component of water
- Indicates perched sample may be ~15 years old



Water stable isotopes

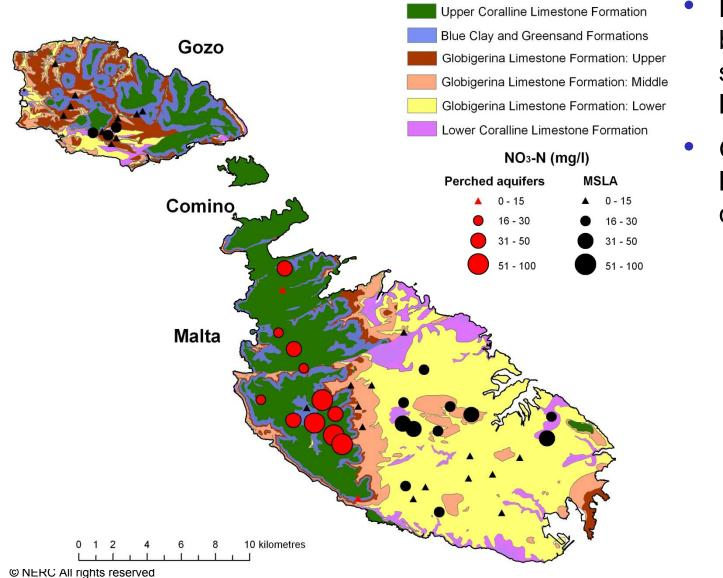


- Desalination peaked in 1995
- Some tap water is desalinated seawater
- Raw sewage and treated sewage effluent (TSE) show influence
- Evidence in groundwater
- Some groundwater <15 years old

Groundwater regimes

	Perched	Malta MSL	Gozo MSL
Semi-permeable cover	None	Part	Large part
Recharge	Direct	Direct & influenced by cover	Mainly influenced by cover
Depth to water table (m)	20 – 50	Variable – up to 190	Variable – up to 100
Unsaturated travel time	Days – years	Years – decades	Decades
Groundwater saturated zone age (years)	0 – 15	15 – 40	25 – 60

Nitrate-N distribution



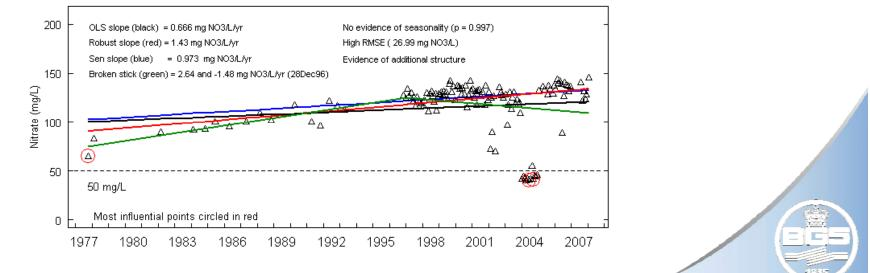
- Nitrate controlled
 by hydrogeological
 setting as well as
 landuse
- Gozo protected by low permeability cover

Conclusions

- Young water in perched aquifer in Upper Coralline limestone
- Water in the Lower Coralline sea level aquifers has a wide range of ages:
 - Residence time indicators, tritium and recharge/storage ratio all suggest saturated zone age of several decades
 - Aquifer properties data suggest possible unsaturated zone travel up to 100 years
 - Lack of coliforms suggest limited rapid routes from surface
 - Rapid water level response to rainfall and presence of modern desalinated water indicates some rapid routes
- Pollutant distribution influenced by hydrogeological setting

Implications

- Difficult to relate pollutants to present day land use
- Pollutants may be retained in porewater and moving slowly through the unsaturated zone providing a long-term source
- Management of water quality under the WFD difficult with these long timescales
- Studies of this type key to understanding future trends



From Stuart et al. 2010. Applied Geochemistry, 25, 609-620

