

G OPEN ACCESS

Citation: Mahony KE, Lynch SA, Egerton S, Cabral S, de Montaudouin X, Fitch A, et al. (2020) Mobilisation of data to stakeholder communities. Bridging the research-practice gap using a commercial shellfish species model. PLoS ONE 15(9): e0238446. https://doi.org/10.1371/journal. pone.0238446

Editor: Masami Fujiwara, Texas A&M University, UNITED STATES

Received: April 30, 2020

Accepted: August 17, 2020

Published: September 23, 2020

Copyright: © 2020 Mahony et al. This is an open access article distributed under the terms of the Creative Commons Attribution License, which permits unrestricted use, distribution, and reproduction in any medium, provided the original author and source are credited.

Data Availability Statement: Data has been deposited on Dryad. DOI <u>https://doi.org/10.5061/</u> dryad.x69p8czgd.

Funding: This work was funded by the COCKLES project (EAPA_458/2016 COCKLES Co-Operation for Restoring CocKle SheLfisheries and its Ecosystem Services in the Atlantic Area).

Competing interests: The authors have declared that no competing interests exist.

RESEARCH ARTICLE

Mobilisation of data to stakeholder communities. Bridging the research-practice gap using a commercial shellfish species model

Kate E. Mahony^{1*}, Sharon A. Lynch¹, Sian Egerton¹, Sara Cabral², Xavier de Montaudouin³, Alice Fitch⁴, Luísa Magalhães⁵, Mélanie Rocroy⁶, Sarah C. Culloty¹

 School of Biological, Earth and Environmental Sciences, and Aquaculture and Fisheries Development Centre (AFDC), and MaREI Centre, Environmental Research Institute (ERI), University College Cork, Cork, Ireland, 2 MARE–Centro de Ciências do Mar e do Ambiente, Faculdade de Ciências, Universidade de Lisboa, Campo Grande, Lisboa, Portugal, 3 Université de Bordeaux, CNRS, UMR 5805 EPOC, Station Marine d'Arcachon, Arcachon, France, 4 UK Centre for Ecology & Hydrology, Environment Centre Wales, Bangor, United Kingdom, 5 Departamento de Biologia & CESAM, Universidade de Aveiro, Aveiro, Portugal, 6 GEMEL Groupe d'Étude des Milieux Estuariens et Littoraux, Saint-Valery-sur-Somme, France

* katemahony@ucc.ie

Abstract

Knowledge mobilisation is required to "bridge the gap" between research, policy and practice. This activity is dependent on the amount, richness and quality of the data published. To understand the impact of a changing climate on commercial species, stakeholder communities require better knowledge of their past and current situations. The common cockle (Cerastoderma edule) is an excellent model species for this type of analysis, as it is well-studied due to its cultural, commercial and ecological significance in west Europe. Recently, C. edule harvests have decreased, coinciding with frequent mass mortalities, due to factors such as a changing climate and diseases. In this study, macro and micro level marine historical ecology techniques were used to create datasets on topics including: cockle abundance, spawning duration and harvest levels, as well as the ecological factors impacting those cockle populations. These data were correlated with changing climate and the Atlantic Multidecadal Oscillation (AMO) index to assess if they are drivers of cockle abundance and harvesting. The analyses identified the key stakeholder communities involved in cockle research and data acquisition. It highlighted that data collection was sporadic and lacking in cross-national/stakeholder community coordination. A major finding was that local variability in cockle populations is influenced by biotic (parasites) and abiotic (temperature, legislation and harvesting) factors, and at a global scale by climate (AMO Index). This comprehensive study provided an insight into the European cockle fishery but also highlights the need to identify the type of data required, the importance of standardised monitoring, and dissemination efforts, taking into account the knowledge, source, and audience. These factors are key elements that will be highly beneficial not only to the cockle stakeholder communities but to other commercial species.

1. Introduction

Knowledge does not transmit well [1], resulting in a gap between research and end users, with information not always translating from researchers to policy makers, the public and resource managers [2]. This has led to the study of knowledge mobilisation, which relates to the flow and application of information [3]. Such transfer of information improves outcomes in sectors such as health [4], education [5] and conservation [6]. However, obstacles to knowledge mobilisation and exchange exist, including difficulties such as secrecy of data by certain institutions [1], lack of open data [7] and a shortage of collaboration between all relevant stakeholder groups [3]. Such sharing of information should be intuitively easier on a well studied topic, due to an abundance of literature.

The common cockle (*Cerastoderma edule*, Mollusca: Bivalvia: Cardiidae) is an extensively studied species. Its populations have a large geographic range, being found along European Atlantic coasts from Norway to Senegal [8,9]. Cockles provide a wide range of services, including cultural and ecosystem services [10]. As an ecosystem engineer, it alters its habitat by bioturbation and influencing hydrodynamics [11,12]. Additionally, cockles are a valuable species to European fisheries, with capture production reaching over 100,000 tonnes per year in the 1980s and early 1990s. However, in similarity with other fisheries [13], the production of cockles has since reduced [14], coinciding with reports of changing fisheries policy, significant overfishing, variable recruitment and mass mortalities [15]. Some of these reported mortalities are a result of climate related events (e.g. high precipitation, storms and heat waves), which are anticipated to increase in frequency over the coming decades [16–18]. The cockle is also impacted on by a wide range of parasites and pathogens [19–21]. For instance, the recent discovery of the pathogen *Marteilia cochillia* is causing significant mortalities in Galicia, Spain [22].

The ecological niche of *C. edule* is predicted to narrow in response to climate change [23] and its range of distribution may shift northwards in response to increasing temperatures [24]. Global trends in cockle densities have been observed previously, such as densities increasing towards higher latitudes [25]. Decreases in abundance have also been documented at a regional level, for example in the Wadden Sea in the Netherlands [26], possibly due to overfishing and eutrophication [27]. Changes in reproduction of cockles have been observed at regional levels as a result of climate variability, with cold winters causing an acceleration of gametogenesis, as well as extending its duration [28]. At an estuary scale, in southern Portugal overfishing of cockles has resulted in disruptions to population structure due to the removal of larger individuals [29]. This highlights the importance of examining cockles temporally at a metapopulation level, as well as across their distribution in a single comprehensive study that can be communicated effectively to relevant stakeholders.

In order to understand the ecology and status of current and future marine populations, including cockles, an understanding of past events, such as mortality events, changes in population structure and dynamics, as well as health and disease related impacts, is required. Marine historical ecology "is an emerging field of study that uses historical data sets to describe what marine ecosystems might have looked like in the past" [30]. Pauly [31] raised the issue of the "shifting baseline syndrome" in which fishery scientists focus and generate data from their own career span to determine changes and baseline shifts across generations [31]. However, to get a longer, less biased perspective of marine resource status, it is important to familiarise one-self with the data and mobilise knowledge from a wide range of archival sources, including natural sources such as fossils and documentary records, including maps [32,33]. These techniques have been successfully incorporated into previous studies on commercially important species. In a study directed at the scientific community, fishers' logbooks were used as a

data source for cod biomass to understand the health of stocks prior to the industrialisation of the fishery [34]. With 64 citations it is valid to say that this study had substantial impact on the scientific audience. Historical studies have also been conducted on bivalve species, primarily oysters, to understand their historic distribution and abundance [35], as well as to examine potential causes for declines, such as disease and over harvesting [36].

In this study, a review was conducted of the available historical information on a commercially important species, the common cockle. Using this review, the aim was to gain an understanding of (1) the regional and national focus of past studies ("the knowledge"), (2) the sources of knowledge available on cockles, (3) the vested stakeholder communities ("audience") and (4) to identify some of the key drivers and inhibitors of cockle populations—both on a macro and micro level ("knowledge mobilisation"). Historical data are inherently fragmented and variable in size and quality, but with data cleaning techniques, these data can provide invaluable information on some of the previous factors that have influenced cockle population growth or decline. Factors such as differences in legislation, fishing intensity, level of protection, minimum landing size, disease, reproduction and environmental variables were examined in this study. Based on these differences, case studies (micro level) of three key production sites were also examined, to determine if trends varied at a local scale. Data was also analysed on a macro level to examine the impacts of climate on cockle populations. Findings from this study will contribute to knowledge mobilisation for a commercially and ecologically important species and will further reduce the research-practice gap in this sector.

2. Materials and methods

2.1. Rationale

To understand "the knowledge", i.e. the knowledge of cockles from past studies at both a regional and global scale, a review of secondary data (obtained from historic literature reporting original data) was conducted, as described in detail in Section 2.2. As this data was gathered for other purposes (e.g. to inform industry, for publication) it was deemed important to understand "audience", i.e. stakeholders this knowledge was intended for, as well as the stakeholder community providing the data, i.e. "the source". These sources provide records of cockle populations, which were examined on a macro and micro level to depict trends, as well as the efficiency of "knowledge mobilisation" in this sector.

2.2. Literature review, data set creation and standardisation

Data sets detailing density, biomass, spatial distribution, spawning duration and landing records were created by carrying out a web-based literature search. Searches of both grey and published literature were conducted through Google Scholar, using the synonyms "*Cardium edule*" or "*Cerastoderma edule*", as well as through individual search tools (ScienceDirect, JSTOR and Wiley). Literature was accessed to 2018 inclusive. Authors' personal libraries were also searched for relevant literature. Not all of this data was readily accessible on the internet due to pay walls, lack of digitisation and language barriers. It is important to set explicit criteria when creating data sets from multiple studies [37]. In the case of this study, key inclusion criteria were as follows: biomass and density minimum and maximum, biomass and density estimates, parasite records, spawning period, capture production, and presence data from museum records and newspapers. Efforts were taken to ensure data was clean, with studies excluded if they were experimental, lacked a stated time period or location or if the area that biomass was measured over was not clearly indicated. Each individual quantitative measure was referred to as a record, e.g. if two time periods were recorded in one piece of literature, this counted as two records. Care was taken to omit studies focussing on the lagoon cockle (*Cerastoderma glaucum*), also present in Europe, and studies were only included if *C. edule* was specifically stated.

Studies were classed according to the "stakeholder community" from which they originated (Fig 1). Literatures sourced from the "Science" community originated in the published literature or from scientific reports. The "Management/Industry" community was assigned if the literature originated from a body overseeing a fishery. Knowledge was classed as "Public" if it originated from public media and "Conservation" was assigned in cases where literature related to conservation objectives, such as protected areas. Literature was further classified according to its topic, e.g. ecosystems, fisheries, parasites (Fig 1, S1 Table). No ambiguous cases were noted, i.e. all studies were easily assigned to a community.

Additional data cleaning was conducted prior to interpretation, where abundance data (biomass and density) were converted and standardised, so all figures were reported as the same unit (g wet weight/m² and individuals/m² respectively). Biomass was reported in many ways in the literature. The principal units were ash free dry weight (AFDW) and wet weight. All biomass data were converted to wet weight. AFDW was converted using the following

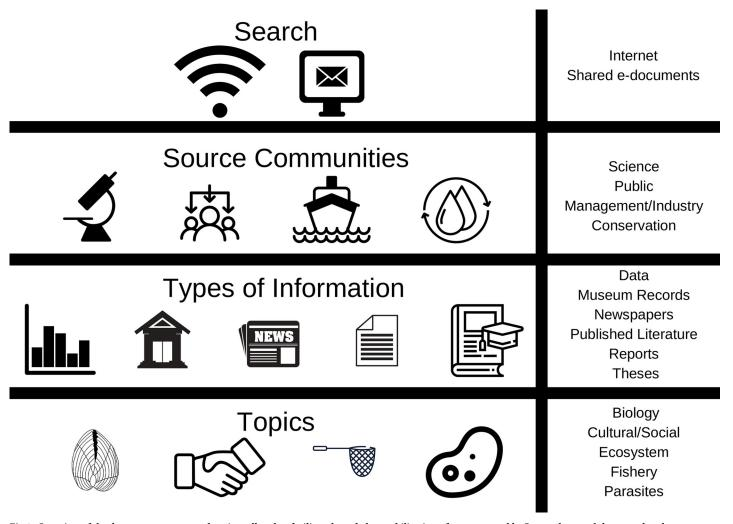


Fig 1. Overview of the data types, sources and topics collated to facilitate knowledge mobilisation of common cockle *Cerastoderma edule* research to key stakeholder communities. This figure illustrates the methodology used and provides a template for carrying out such a study.

https://doi.org/10.1371/journal.pone.0238446.g001

equation from Wijsman, Brummelhuis, & Smaal [38]:

$$WW = \frac{AFDW}{\phi AFDW_{ww}}$$

where WW = wet weight, AFDW = ash free dry weight and, $\phi AFDW_{WW} =$ conversion factor.

A conversion factor of 0.12 was used to convert ash free dry weight to wet weight [39].

For the climate analyses, Atlantic Multidecadal Oscillation (AMO) data, ranging from 1956 to 2018 were obtained [40]. The AMO is a cycle of variability of Atlantic climate over an extended timescale. A negative AMO index corresponds with a cooler Atlantic sea surface temperature, conversely a positive AMO corresponds with a warmer Atlantic sea surface temperature [41]. These data were averaged yearly to determine the annual AMO Index. Precipitation and maximum and minimum average temperatures were obtained from national weather forecasts, from nearest weather stations [42–44].

2.3. Analysis

Linear mixed effect models fit by restricted maximum likelihood were employed to investigate fluctuations in cockle densities. Models were generated in R [45] using the lme function in the nlme package [46]. The fixed factors included were AMO index, season, year, cockle age, sampling type and latitude (S2 Table) and the random factors were year and latitude (in order to account for the spatial and temporal variation in the reports). The final model was chosen according to top down selection [47], using a combination of AIC and *p* values to determine the most suitable model, and subsequently removing the over-specified fixed factors (S3 Table). Homoscedascity (homogenous variance of residuals) and normality (normally distributed residuals) assumptions were visually checked (S1 Fig).

Due to the variation of sampling techniques in the reported/detected cockle studies, as well as the infrequent reporting of density and biomass on a global scale, it was impossible to conduct a statistical analysis for the remainder of the study. Instead, data were analysed descriptively to determine potential trends across the distribution of the common cockle. Case studies (micro level) were also conducted on a regional scale (Dundalk, Ireland; Bay of Somme, France; Ria de Arousa, Spain) to determine the climate related factors influencing cockles. These sites were chosen from three latitudinal areas based on the amount of data available.

3. Results

3.1. Overview of results and sources

The total number of records obtained was 9,997 from 193 sources (e.g. museum records, published literature, reports etc.). Of these records, 2,814 were quantitative, detailing the abundance of cockles, harvest amounts or spawning duration. A total of 7,183 records were presence data, which were used in combination with the quantitative data to determine the spatial distribution of cockles. The oldest record of cockles was from a museum specimen from Lough Hyne, Ireland in 1859, the most recent record included was from 2018 harvest data in Galicia, Spain. Museum and newspaper records were only obtained from Irish sources, with the majority (7,105) of these records from Ireland (294) and the UK (6,811). The Irish sources also documented records from other countries, with remainder of these records obtained from Spain (43), France (29) and Portugal (6).

The majority of literature provided was obtained from the scientific community (Fig 2), covering a large range of topics. The least amount of literature was provided in the context of conservation. Management and industry provided literature regarding the fishery, primarily

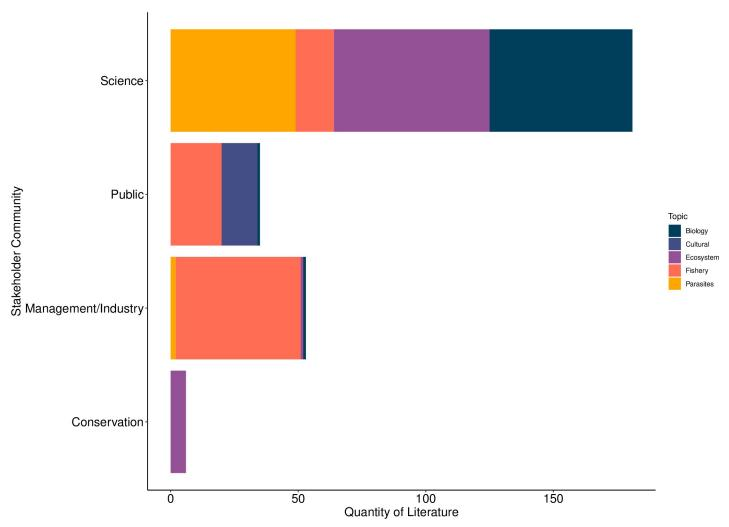


Fig 2. Stakeholder communities providing literature for this study, including the topic of the literature/dataset. Literature relating to cockles covered the areas of cockle biology, reproduction and distribution. The topic of "Biology" refers to the biology and natural history of cockles. The topic of "Culture" dealt with the relationship between people and cockles (e.g. gastronomy). "Ecology" related to the interaction between cockles and their environment (e.g. sediment) and other species (e.g. predators). The topic "Fishery" related to cockle harvest levels and "Parasites" was classified as literature reporting parasites in cockles.

https://doi.org/10.1371/journal.pone.0238446.g002

reporting landings statistics. However, small quantities of literature sourced from management and industry related to cockle biology and their parasites. No qualitative information was provided from the public realm, as fisheries related literature primarily discussed the dangers of cockle fishing, or simply the presence of a fishery in a specific area.

3.2. Cockle and stakeholder community distribution

All historical records were used to determine the documented distribution of *C. edule* (Fig 3), which also highlighted the regional/local geographic range of stakeholder communities/studies carried out. Cockles were recorded as far as Russia [48,49] and Iceland [50] in the north, to Senegal in the south [14]. *C. edule* was reported to be found on the Mediterranean coasts of Spain [51]. Whereas no reports of cockles came from the Mediterranean coasts of France, Italy or further eastern areas (Fig 3). No records were observed over a large distance between Morocco and Senegal, with the exception of one study [9].

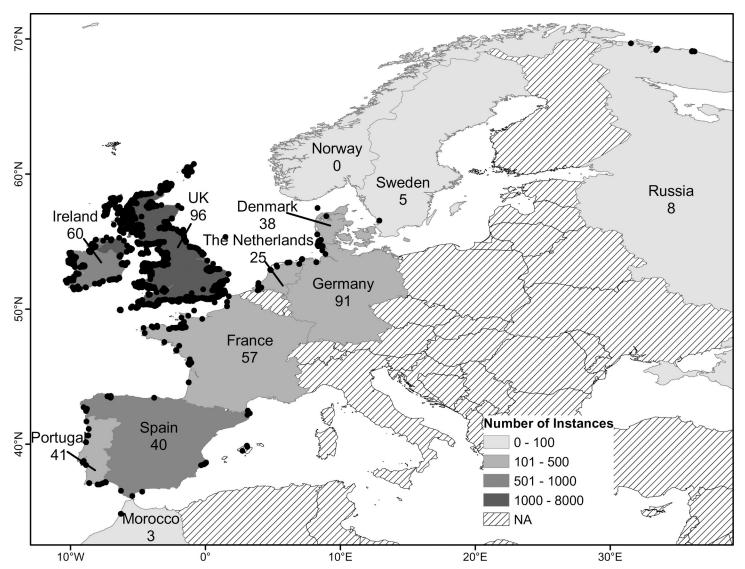


Fig 3. European distribution of cockles from all data gathered regarding *Cerastoderma edule*. The total number of reports (presence, production, abundance) are indicated by grey colour as seen in the legend. The number of reports including a quantitative measure of abundance (i.e. density or biomass) are represented by text within the map. Note: records were obtained from Iceland, southern Morocco, Mauritania and Senegal but omitted for clarity. Made with Natural Earth. Free vector and raster map data @ naturalearthdata.com.

https://doi.org/10.1371/journal.pone.0238446.g003

3.3. Historical abundance (macro level analysis)

Abundance (i.e. the number or weight of cockles per m^2) was recorded as either biomass or density and varied spatially and temporally in the analysed studies. The south coast of Ireland and the Wadden Sea were amongst the most frequently studied areas (Fig 4). The countries with the most records of cockle abundance were the UK (96 records), followed by the Germany (91 records) (Fig 3). Ireland (60), France (57), Portugal (41), Spain (40), Denmark (38) and the Netherlands (25) also had a significant number of reports on cockle abundance (Fig 4). Countries with small/no cockle fisheries had the lowest numbers of reports e.g. Russia (8), Iceland (1) and Senegal (0) (Fig 4).

Records of biomass (g Wet Weight/m²) varied spatially and temporally. The earliest biomass record (185 gWW/m²) was from Dublin Bay, Ireland, in 1971 [52]. Few records exist

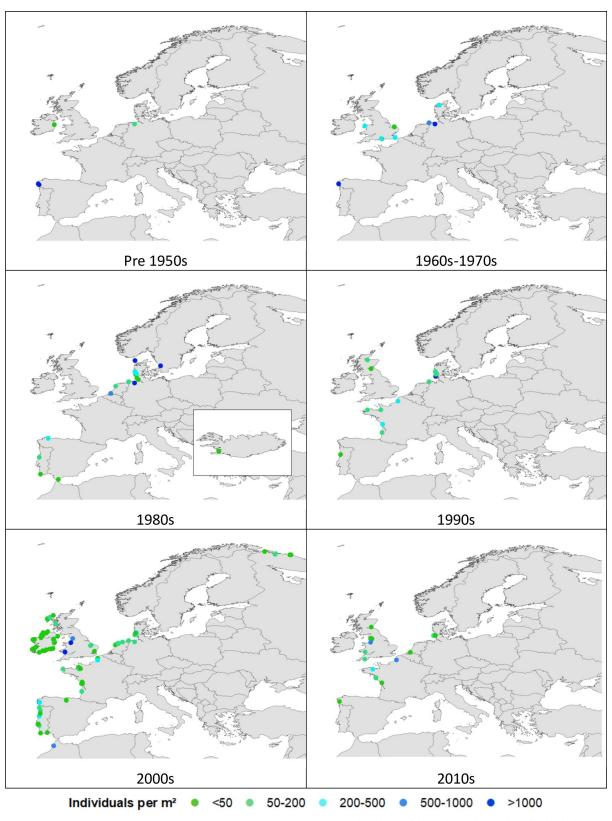


Fig 4. Density of cockles reported across Europe between the 1940s and 2010s. The colours of dots indicate the number of individuals per m². Made with Natural Earth. Free vector and raster map data @ naturalearthdata.com.

https://doi.org/10.1371/journal.pone.0238446.g004

from the 1970s, while many surveys detailed biomass in the 2000s. The south coast of Ireland and the Wadden Sea were amongst the most frequently studied areas, with no records from the south of Portugal. Biomass dramatically varied in certain locations, even within the same decade. For example, in the east of Ireland, where biomass ranged from 134 gWW/m² in 2008 to 30.59 gWW/m² in 2010 in a single bay [53], or in Arcachon Bay, France, where values ranged from 0 gWW/m² to 460 gWW/m² between 1997 and 2014, with no temporal trend [54]. Similarly, biomass in Wales was higher in the 2000s than the 1990s. The highest recorded biomass was in the UK, reaching 2,873.1 gWW/m² in the Burry Inlet in 2009 [55].

Examining the density of cockles by decade, most areas appear to have similar cockle densities temporally. However, spikes in reported densities appeared in the 1980s in the Wadden Sea and in the 2010s in the south of the UK. Density appeared lower in areas at the north of the cockles' range, including Ireland, northern UK, Iceland and Russia. The highest reported densities were in key fishing areas in the UK, the Wadden Sea, Galicia and southern Portugal (Fig 4).

In examining densities with respect to AMO fluctuations, the AIC of models one and two did not differ significantly (3795 and 3791 respectively, p>0.9). Therefore, the random intercept model was deemed the most appropriate, as it assumed that the strength of the relationship between density and the other variables changed randomly between years and latitudes (thus accounting for spatial and temporal variation of density reports). There was a negative correlation between density and the AMO index (p<0.001): in positive, warm phase years, cockle densities were lower (Fig 6). The sampling season also had an impact on the density records (p<0.01). In the summer, spring and autumn, the densities recorded were significantly lower (p<0.01 for each, Fig 5).

3.4. Historic reproduction patterns (macro level analysis)

Following the application of exclusion criteria, 20 records of cockle spawning times were obtained. These ranged in latitude from Trondheim in Norway (63° N, 10° E; [56]) to the Ria de Vigo, Spain (42° N, 8° W; [57]). The first record of spawning was in 1954 in the UK [58]. Few records were obtained from the 1950s to the 1960s (Fig 6). However, spawning duration appeared to vary greatly, with the longest spawning periods recorded from the 1980s onwards (Fig 6). Spawning was observed for most of the year in the case of cockles in the French Channel in 1987 [59], when the AMO Index was in a cold phase. One of the shortest spawning during the month of July in 1967 [56], during an AMO warm phase. A month-long spawning was also observed in south Wales in 1958 [60]. Periods of spawning also varied within sites [61]. For example, in south Wales complete spawning occured in spring and summer 1982. However, following a severe winter in the next year, partial repetitive spawning occurred between summer and autumn.

3.5. Case studies (micro level analysis)

Three case study sites were chosen from the northern, central and southern latitudes of the main distribution of cockles. Dundalk Bay (53°57'N 6°18'W), the Bay of Somme (50°13'N 1° 35'E) and the Ria de Arousa (42°35'N 8°52'W) were each chosen due to their importance as regional fisheries. The following factors were examined: fishing types, conservation, management, legislation, parasites, mass mortality and weather. Comparable data was not always available for each site (S4 Table).

3.5.1. Dundalk Bay, Ireland. Dundalk Bay, located on the east coast of Ireland, has 44.5 km² of fished cockle beds. In the 1970s, infrequent documents of landings from Dundalk Bay

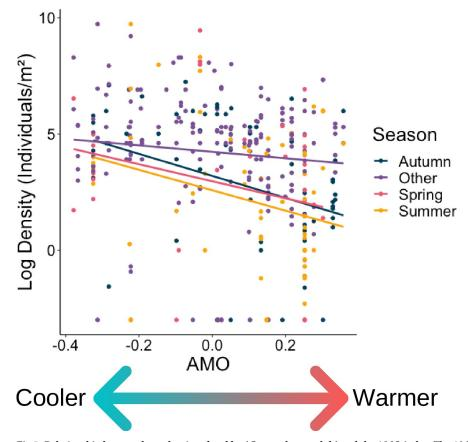


Fig 5. Relationship between log₁₀ **density of cockles** (*Cerastoderma edule*) and the AMO index. The AMO index and sampling season had a significant impact on cockle density.

https://doi.org/10.1371/journal.pone.0238446.g005

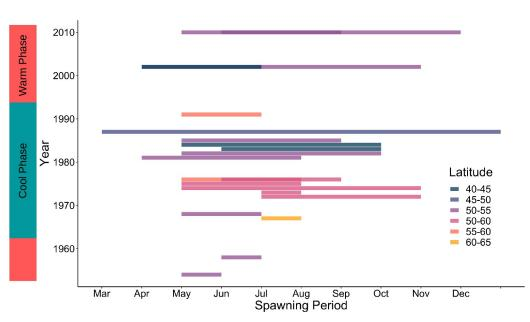


Fig 6. Historic spawning period of *Cerastoderma edule*, across various latitudes in Europe. AMO phase indicated in next to vertical axis.

https://doi.org/10.1371/journal.pone.0238446.g006

emerged [62], with hydraulic suction and non-suction dredging, as well as hand gathering, being used in the fishery [62,63]. Dundalk Bay has been the dominant source of cockles in Ireland since 2001 [64].

As a Special Area of Conservation (SAC) and a Special Protected Area (SPA), the bay is subject to an assessment, prior to the opening of the fishery [65]. Regulations (SI No 532) and a Total Allowable Catch (TAC) were first introduced in 2007. Subsequently, additional, more formal, legislation was introduced in 2011 as a result of the Fisheries Natura Plan, required under the EU Habitats Directive (HD, 92/43/EEC; [65]). The annual TAC was set according to the stock biomass, which was assessed prior to the fishery annually. This legislation also outlined details on minimum landing size and gear specifications (Table 1). In 2007, approximately 668 tonnes of cockles were commercially harvested, lower than the agreed 950 tonne TAC [64]. A TAC of zero was enforced in 2008, 2010, 2013 and 2014 due to small size or low density [65]. A second five-year Fishery Natura Plan is in place since 2016. Its principle aim is to ensure protection of the habitats within Dundalk Bay, particularly to protect the cockle beds as a food source for oystercatchers (*Haematopus ostralegus*) [65].

In Dundalk Bay, no mass mortalities have been observed and no studies have detailed the presence of parasites and disease in the area. However, a number of parasites were observed in the nearby Dublin Bay in 2005, including digeneans, which have been implicated in mortalities elsewhere in Europe [20].

Records show that climatic changes are influencing the health and biomass of cockles in Ireland. A severe cold spell was experienced in 2010 [66]. The entire year was generally cooler, with a mean temperature of 8.2 °C, compared with the average of 9.6 °C from 1942 to 2018 [42]. This coincided with lower precipitation and a decrease in cockle biomass (Fig 7). In general, years with higher minimum average temperatures, and years with lower precipitation, resulted in larger cockle harvests in Dundalk (Fig 7). However, an exception to this was noted in 2010. The highest biomass (and density) were observed in 2006, a year which was, on average, warmer than any other year between 2003 and 2011 [42].

3.5.2. Bay of Somme, France. The Bay of Somme estuary contains 72 km² of intertidal habitat and is the largest estuary in northwest France [67]. Cockles are gathered here by professional shore-fishers [67]. There are some discrepancies between data from different sources in the Bay of Somme. An absence of capture information was reported by the FAO between 1950 and 1977, while other reports state that cockle harvesting was occurring during this time [68]. For 2010, Thomas [67] reported a higher volume of cockles harvested than was reported by the FAO [14] (2855 vs 1496 tonnes). Despite the differences in data, the Bay of Somme accounted for a large proportion of French cockle harvests, both now and historically [14,68,69].

	Dundalk (Ireland)	Somme (France)	Arousa (Spain)	Sources
First Legislation	2007	2013	1973	[65,67,77]
Mortalities	No Data	Yes (Eutrophication, Parasites)	Yes (Parasites)	[22,67,70]
Pathogens	No Data	Vibrio aestuarianus	Marteilia	[22,70]
Average Temperature	9.55°C	10.31°C	13.79°C	[42-44]
Maximum Harvest	668 tonnes (2007)	20,000 tonnes (1913)	2671 tonnes (2008)	[65,69,77]
Area Harvested	44.5km ²	72 km^2	†230km ²	[62,67,73]
Max. Mean Density (ind/m ²)	36 (2009–2010)	27.74 (2014)	527 (1997-2004)	[67,78,79]
Max. Mean Biomass (g/m ²)	134.8 (2008)	34.62 (2014)	No Data	[67,78]

† Not all of this area is covered in cockle beds

https://doi.org/10.1371/journal.pone.0238446.t001

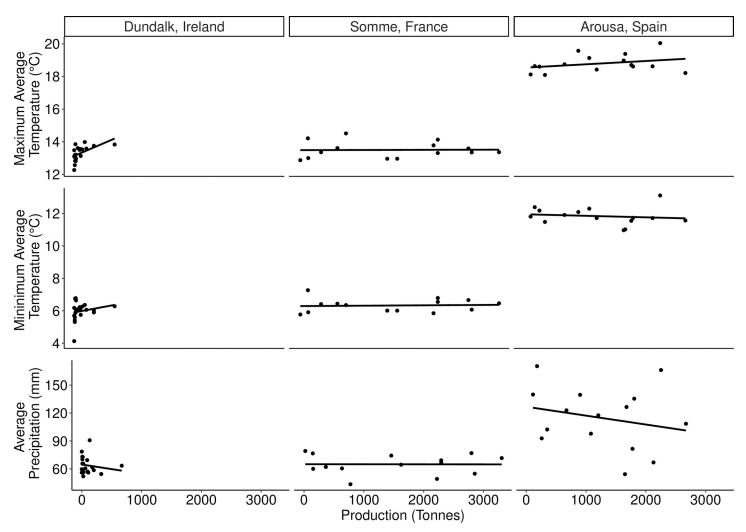


Fig 7. Relationships between climatic variables (minimum and maximum average temperature and annual average precipitation) and cockle production in the three key production areas in Ireland, France and Spain. Climate data was sourced from nearby weather stations [42–44].

https://doi.org/10.1371/journal.pone.0238446.g007

The bay is provided with a number of protections as an SPA, Marine Protected Area, Nature Reserve and Ramsar Convention site [67]. The first available record of legislation in the Bay of Somme exists from 2013, where the minimum capture size was 30 mm for cockles, and the fishery opened traditionally from September to December, with 339 fishers active. Since 2017, the legal fishing size was reduced to 27 mm for professional fishers, followed by recreational fishers in 2019.

Mass mortalities were reported in the Bay of Somme from 1981 to 1990, as a result of eutrophication [68], and further mortalities were reported in 2012, 2015 and 2018 due to the pathogenic bacteria *Vibrio aestuarianus* [70]. While some parasitological surveys have been conducted in France, these are primarily towards the south of the country and may not be representative [71,72]. The landings in the Bay of Somme did not appear to be influenced by any of the three examined variables.

3.5.3. Ria de Arousa, Spain. Ria de Arousa is one of the four largest estuaries in Galicia, Spain, covering an area of 230 km² [73]. It supported an MSC certified cockle fishery from 2013 to 2018 [74]. Cockles here are fished by hand and boat, while recreational fishing is not permitted [75]. Three types of exploitation are allowed under the management regime of

Galicia. Two are territorial concessions, which are leased to a fishers' guilds. There are also free access areas, which are directly managed by the government and require a license to operate in [75].

As the Ria de Arousa is a *Marteilia* impacted area, the free access fishery has a lower daily quota in comparison with other fisheries in Galicia. By 2018, cockle production had yet to recover following a *Marteilia* related mass mortality in 2012 [22]. This is unlike the recovery that followed a mortality in 2006, which occurred after the end of the fishing season, the highest year of production for the Ria de Arousa on record [22].

No apparent relationship was observed between the environmental variables (minimum/ maximum average monthly temperature or precipitation. However, decreased salinity was implicated in the mortality event of 2006, as a result of increased precipitation [76].

3.5.4. Comparison between the three sites. Comparable data was not always available from each site (Table 1). Mortality events were observed in both the Bay of Somme and Ria de Arousa, however of the three sites, only the Ria de Arousa was surveyed for parasites and pathogens [22]. A key difference evident between the sites was climate. Predictably, average temperatures were lowest in Dundalk and increased towards lower latitudes (Table 1). However, the increased temperatures did not result in obvious differences between cockle densities. Decreased precipitation (and increased salinity), lead to reductions in biomass in Dundalk. Conversely, increased precipitation and decreased salinity lead to reduced production in Ria de Arousa (Fig 7).

4. Discussion

The gathering of historical data can be a difficult endeavour for several reasons, as observed in this study: data gaps, complexity, or incomparable data collected for other purposes. This analysis of secondary data provides a holistic overview of cockle populations, however it is very difficult to examine detailed trends due to the complexity of derived datasets. A large amount of research was reactive, focussing on issues impacting fisheries at a particular time, e.g. mortality causes or recruitment issues. Data collected to-date on cockle populations has often been sporadic, disjointed and lacking in intra- and cross-border coordination. Studies focussed on one or only a few parameters and, understandably, were not carried out with the vision of future analysis. These findings of gaps in the dissemination of knowledge highlights the gaps that also exist between the research and practice communities.

It is important to evaluate the rationale used in this study. In terms of "the knowledge", a large volume of secondary data was obtained detailing cockle populations in the past. This knowledge however was limited in space and time, with some areas/times with greater detail than others. In terms of "the source", the scientific community was at the centre, with a large quantity of this presumably aimed at an industry or scientific "audience". At a macro level, it appeared that knowledge mobilisation was unsuccessful and this was further evidenced in the lack of choices for case study locations. At the micro level, which examined important areas for cockle fisheries, it was evident that knowledge mobilisation was sometimes happening at a local level, resulting in successful fisheries monitoring translating to management plans.

Many of the sources of data included in this study, such as newspaper articles are generally not considered in scientific studies [80] (Fig 1), despite such resources being accessible to a larger audience, across a range of disciplines and sectors. However, in this well studied species it was evident that a research-practice gap exists. Very little information was derived from conference proceedings or workshops, highlighting the lack of active engagement between all relevant stakeholders. This study was larger in geographical scope than other marine historical ecology studies [34, 81], which brings another issue to the fore. Lack of cross border

communication was evident with most studies only dealing with local issues, rather than a comparison across the range of the species. This highlights the requirement to improve knowledge mobilisation not just among local audiences, but across borders. However, the examination of the case studies highlights the benefit of bridging the gap between research and practice, as scientific monitoring in all three case study sites was shown to feed the management and policies there.

In many cases examined by this study, important factors such as gear type and sampling effort were not reported. Furthermore, sampling schemes (e.g. transect vs quadrats) varied between studies. It has previously been reported that sampling schemes can impact density estimates [82]. However, even when these confounding effects are not taken into account, estimates in changes of cockle abundance may still be determined [32], although should be considered cautiously when examining trends in species. A common approach to sampling, using similar equipment, time periods and reporting, would provide more informed robust data for decision making.

Typically, marine historical ecology is conducted not just through internet and electronic methods (as in this study), but through methods including physical searches and interviews [33]. Only using electronic means would be beneficial, reducing the costs, time and effort related to field work, particularly when examining the entire range of a species. When gathering data for this study, a lack of accessible data was discovered in the public realm. It would be more worthwhile to conduct more local scale case studies, and acquiring physical archival information and local knowledge, which would provide a more determinate overview of the factors impacting cockles. Such case studies would have more in-depth information than reported here and could be pooled to provide a holistic overview of fisheries. However, it must be noted that such a project would require greater financial investment.

In cockles, the study species, it appeared that climate had an impact on a global scale, with an overall increase in density in years with a negative AMO ("cooling" trend, Fig 1). There is currently an emerging trend of a negative AMO index in the northern Atlantic [83], which may lead to cooler sea surface temperatures and thus be beneficial to cockle populations. However, when examining local trends (micro level) using historical data, deriving a trend is much more difficult.

While it is known that environmental factors can play a major role in influencing cockle populations [17,18,84], it was found that management regimes and legislation also impact cockles at a regional level. It was evident that fishing methods vary across the range of cockles (S4 Table), some of which are more destructive than others (e.g. dredging vs hand picking). Conversely, management and legislation can have a positive impact on cockle densities and biomass. This was particularly evident in Dundalk, where a TAC was implemented (Table 1) [65]. This measure prevented uncontrolled fishing, even when biomass was very high, facilitating improved recruitment and population expansion. Acquiring information on legislation detailing fishing techniques and management regimes for historic populations was difficult, thus making it difficult to properly examine trends at specific fisheries.

In spite of some of the limitations, a number of unexpected findings were encountered during this study. Distribution of *C. edule* was well known along Atlantic coasts of European countries, evident of the established fisheries (Fig 3). However, modern reports of *C. edule* were recorded in the Mediterranean (Fig 3), despite the lack of reported fisheries in this region [14]. This is a difficulty encountered in other studies, where taxonomic issues have led to errors [85]. While it is possible that this was due to difficulty in differentiating *C. edule* from *C. glaucum*, this is an interesting finding that is undergoing investigation [86]. In addition, the findings concur with previous literature stating that densities of cockles tend to be higher towards higher latitudes (Fig 4) [25]. While Senegal (the southernmost record of cockles) has previously reported cockle fisheries [14], the dearth of reports from southern Morocco to Senegal (Fig 3) may be an indicator of low densities of cockles in this region [13], lack of funding for this research topic, or low interest in this fishery. Such findings highlight the advantages to carrying out secondary data analyses.

A number of further recommendations can be made to improve knowledge mobilisation in commercially important species like cockles. Searches in this study were conducted via electronic means and with other scientific researchers. However, collaborating with stakeholders, including fishers and managers would allow for access to "closed knowledge sharing networks" [3]. Open science is also a vital factor in examining the impacts of climate on species [87]. It is essential that information is open and easily sharable, particulary in the case of an important resource [1]. This study highlights the necessity of a "one stop" online resource where those gathering data (regardless of their community), can digitise new and pre existing information. Incentives for the sharing of data are widely lacking [2]. Such incentives should be provided (as demonstrated by the COCKLES Project [88]) to facilitate easier sharing and access to data. Further incentives to promote the impact of collaborations should be encouraged through publishing this impact or including a chapter in dissertations [2,89].

The knowledge and information compiled in this study offers an insight to knowledge mobilisation in commercially fished species. While the variability of cockle populations is affirmed in this study, a more in-depth analysis was not achievable due to the lack of access to concise data. Nonetheless, the knowledge and information compiled offers many opportunities for improved, evidence-based, fisheries management and conservation. It was apparent that, previously, studies were not conducted with the intention of large-scale comparisons. To allow for more accurate predictions in the future, it would be worthwhile to employ a standardised protocol for surveying cockle populations and create a common web portal for these results. Simplifying the delivery channel will enable a more reliable relay of cockle data (i.e. knowledge) to a broader audience of stakeholders, allowing more consistent reporting of results. These recommendations are necessary for fisheries management, conservation and science to support the future sustainability of not only this industry, but other fish and shellfish species, that many European coastal communities depend on for their incomes and culture.

Supporting information

S1 Table. Historical topics. Classification of topics in each data source in a study of historic populations of *Cerastoderma edule*. (DOCX)

S2 Table. Details of mixed effects model. Variables, variable types and factor levels included in the mixed effects model examining density in cockles (*Cerastoderma edule*). (DOCX)

S3 Table. Mixed effects models. Models examined by linear mixed effects model fit by REML, on the dependent variable, density. (DOCX)

S4 Table. Cockle harvesting details. Summary of available information on harvest and legislation relating to cockles across Europe. (DOCX)

S5 Table. Results of mixed effects models. Output of a the final linear mixed effects models examining variations in cockle density. (DOCX)

S1 Fig. Assumptions for mixed effects model. Assumptions for random intercept and slope model examining trends in density of cockles. (DOCX)

Acknowledgments

The authors would like to sincerely thank all project partners and industry partners in Ireland, France, Spain, the UK and Portugal, for valuable information and contribution of data to this study. Thanks are also due for all feedback provided at COCKLES Project meetings.

Author Contributions

Data curation: Sara Cabral, Xavier de Montaudouin, Alice Fitch, Luísa Magalhães, Mélanie Rocroy.

Formal analysis: Kate E. Mahony.

Funding acquisition: Sarah C. Culloty.

Investigation: Kate E. Mahony.

Methodology: Kate E. Mahony, Sharon A. Lynch, Sarah C. Culloty.

Supervision: Sharon A. Lynch, Sarah C. Culloty.

Writing – original draft: Kate E. Mahony.

Writing - review & editing: Kate E. Mahony, Sharon A. Lynch, Sian Egerton, Sara Cabral, Xavier de Montaudouin, Alice Fitch, Luísa Magalhães, Mélanie Rocroy, Sarah C. Culloty.

References

- Young N, Gingras I, Nguyen VM, Cooke SJ, Hinch SG. Mobilizing New Science into Management Practice: The Challenge of Biotelemetry for Fisheries Management, a Case Study of Canada's Fraser River. Journal of International Wildlife Law and Policy. 2013; 16: 331–351. https://doi.org/10.1080/13880292. 2013.805074
- 2. Shanley P, López C. Out of the loop: Why research rarely reaches policy makers and the public and what can be done. Biotropica. 2009; 41: 535–544. https://doi.org/10.1111/j.1744-7429.2009.00561.x
- 3. Young N, Nguyen VM, Corriveau M, Cooke SJ, Hinch SG. Knowledge users' perspectives and advice on how to improve knowledge exchange and mobilization in the case of a co-managed fishery. Environmental Science and Policy. 2016; 66: 170–178. https://doi.org/10.1016/j.envsci.2016.09.002
- Ferlie E, Crilly T, Jashapara A, Peckham A. Knowledge mobilisation in healthcare: A critical review of 4. health sector and generic management literature. Social Science and Medicine. 2012; 74: 1297–1304. https://doi.org/10.1016/j.socscimed.2011.11.042
- Levin B. Mobilising research knowledge in education. London Review of Education. 2011; 9: 15–26. 5. https://doi.org/10.1080/14748460.2011.550431
- 6. Cook CN, Hockings M, Carter RW. Conservation in the dark? The information used to support management decisions. Frontiers in Ecology and the Environment. 2010; 8: 181-188. https://doi.org/10.1890/ 090020
- 7. Cvitanovic C, Fulton CJ, Wilson SK, van Kerkhoff L, Cripps IL, Muthiga N. Utility of primary scientific literature to environmental managers: An international case study on coral-dominated marine protected areas. Ocean and Coastal Management. 2014; 102: 72-78. https://doi.org/10.1016/j.ocecoaman.2014. 09.003
- 8. Hayward PJ, Ryland JS. Handbook of the Marine Fauna of North-West Europe. Hayward PJ, Ryland JS, editors. Oxford: Oxford University Press; 1995.
- 9. Honkoop PJC, Berghuis EM, Holthuijsen S, S LMS, Piersma T. Molluscan assemblages of seagrasscovered and bare intertidal flats on the Banc d'Arguin, Mauritania, in relation to characteristics of sediment and organic matter. Journal of Sea Research. 2008; 60: 255-263. https://doi.org/10.1016/j. seares.2008.07.005

- Carss DN, Brito AC, Chainho P, Ciutat A, de Montaudouin X, Otero RMF, et al. Ecosystem services provided by a non-cultured shellfish species: The common cockle *Cerastoderma edule*. Marine Environmental Research. 2020; 158: 104931.
- Fernandes S, Sobral P, van Duren L. Clearance rates of *Cerastoderma edule* under increasing current velocity. Continental Shelf Research. 2007; 27: 1104–1115. https://doi.org/10.1016/j.csr.2006.08.010
- Ciutat A, Widdows J, Pope ND. Effect of *Cerastoderma edule* density on near-bed hydrodynamics and stability of cohesive muddy sediments. Journal of Experimental Marine Biology and Ecology. 2007; 346: 114–126. https://doi.org/10.1016/j.jembe.2007.03.005
- Kirby MX. Fishing down the coast: Historical expansion and collapse of oyster fisheries along continental margins. Proceedings of the National Academy of Sciences. 2004; 101: 13096–13099. https://doi. org/10.1073/pnas.0405150101
- 14. FAO. Global Production Statistics 1950–2017. 2018 [cited 18 Sep 2019]. Available: http://www.fao.org/ figis/servlet/TabLandArea?tb_ds=Production&tb_mode=TABLE&tb_act=SELECT&tb_grp= COUNTRY&lang=en
- Burdon D, Callaway R, Elliott M, Smith T, Wither A. Mass mortalities in bivalve populations: A review of the edible cockle *Cerastoderma edule* (L.). Estuarine, Coastal and Shelf Science. 2014; 150: 271–280. https://doi.org/10.1016/j.ecss.2014.04.011
- Beniston M, Stephenson DB, Christensen OB, Ferro CAT, Frei C, Goyette S, et al. Future extreme events in European climate: An exploration of regional climate model projections. Climatic Change. 2007; 81: 71–95. https://doi.org/10.1007/s10584-006-9226-z
- Domínguez R, Vázquez E, Woodin SA, Wethey DS, Peteiro LG, Macho G, et al. Sublethal responses of four commercially important bivalves to low salinity. Ecological Indicators. 2020; 111: 106031. https:// doi.org/10.1016/j.ecolind.2019.106031
- Peteiro LG, Woodin SA, Wethey DS, Costas-Costas D, Martínez-Casal A, Olabarria C, et al. Responses to salinity stress in bivalves: Evidence of ontogenetic changes in energetic physiology on *Cerastoderma edule*. Scientific Data. 2018; 1–9. https://doi.org/10.1038/s41598-018-26706-9
- de Montaudouin X, Thieltges DW, Gam M, Krakau M, Pina S, Bazairi H, et al. Digenean trematode species in the cockle Cerastoderma edule: identification key and distribution along the North-Eastern Atlantic Shoreline. Journal of the Marine Biological Association of the United Kingdom. 2009; 89: 543–556. https://doi.org/10.1017/S0025315409003130
- Longshaw M, Malham SK. A review of the infectious agents, parasites, pathogens and commensals of European cockles (*Cerastoderma edule* and *C. glaucum*). Journal of the Marine Biological Association of the United Kingdom. 2013; 93: 227–247. https://doi.org/10.1017/S0025315412000537
- Rowley AF, Cross ME, Culloty SC, Lynch SA, Mackenzie CL, Morgan E, et al. The potential impact of climate change on the infectious diseases of commercially important shellfish populations in the Irish Sea—A review. ICES Journal of Marine Science. 2014; 71: 741–759. <u>https://doi.org/10.1093/icesjms/</u> fst234
- 22. Villalba A, Iglesias D, Ramilo A, Darriba S, Parada JM, No E, et al. Cockle *Cerastoderma edule* fishery collapse in the Ría de Arousa (Galicia, NW Spain) associated with the protistan parasite *Marteilia cochilia*. Diseases of Aquatic Organisms. 2014; 109: 55–80. https://doi.org/10.3354/dao02723
- Singer A, Millat G, Staneva J, Kröncke I. Modelling benthic macrofauna and seagrass distribution patterns in a North Sea tidal basin in response to 2050 climatic and environmental scenarios. Estuarine, Coastal and Shelf Science. 2017; 188: 99–108. https://doi.org/10.1016/j.ecss.2017.02.003
- 24. Verdelhos T, Marques JC, Anastácio P. Behavioral and mortality responses of the bivalves *Scrobicularia plana* and *Cerastoderma edule* to temperature, as indicator of climate change's potential impacts. Ecological Indicators. 2015; 58: 95–103. https://doi.org/10.1016/j.ecolind.2014.11.022
- Bocher P, Piersma T, Dekinga A, Kraan C, Yates MG, Guyot T, et al. Site- and species-specific distribution patterns of molluscs at five intertidal soft-sediment areas in northwest Europe during a single winter. Marine Biology. 2007; 151: 577–594. https://doi.org/10.1007/s00227-006-0500-4
- Beukema JJ, Dekker R, Philippart CJM. Long-term variability in bivalve recruitment, mortality, and growth and their contribution to fluctuations in food stocks of shellfish-eating birds. Marine Ecology Progress Series. 2010; 414: 117–130. https://doi.org/10.3354/meps08706
- Kraan C, Dekinga A, Piersma T. Now an empty mudflat: past and present benthic abundances in the western Dutch Wadden Sea. Helgoland Marine Research. 2011; 65: 51–58. <u>https://doi.org/10.1007/ s10152-010-0200-9</u>
- Morgan E, O' Riordan RM, Culloty SC. Climate change impacts on potential recruitment in an ecosystem engineer. Ecology and Evolution. 2013; 3: 581–594. https://doi.org/10.1002/ece3.419

- Crespo D, Verdelhos T, Dolbeth M, Pardal MÂ. Effects of the over harvesting on an edible cockle (*Cerastoderma edule* Linaeus, 1758) population on a Southern European Estuary. Fresenius Environmental Bulletin. 2010; 19: 2801–2811.
- Campbell LM, Gray NJ, Hazen EL, Shackeroff JM. Beyond Baselines: Rethinking Priorities for Ocean Conservation. Ecology and Society. 2009; 14: 14. https://doi.org/10.1371/journal.pbio.0060054
- **31.** Pauly D. Anecdotes and the shifting baseline syndrome of fisheries. Trends in Ecology & Evolution. 1995; 10: 430. https://doi.org/10.1016/S0169-5347(00)89171-5
- Patton TM, Rahel FJ, Hubert WA. Using Historical Data to Assess Changes in Wyoming's Fish Fauna Using Historical Data to Assess Changes in Wyoming's Fish Fauna. Conservation Biology. 1998; 12: 1120–1128.
- **33.** Swetnam ThW, Allen CD, Betancourt JL. Applied Historical Ecology: Using the Past to Manage for the Future. Ecological Applications. 1999; 9: 1189–1206.
- Rosenberg AA, Bolster WJ, Alexander KE, Leavenworth WB, Cooper AB, McKenzie MG. The history of ocean resources: modelling cod biomass using historical records. Frontiers in Ecology and the Environmnent. 2005; 3: 84–90. https://doi.org/10.1890/1540-9295(2005)003[0078:THOORM]2.0.CO;2
- Zu Ermgassen PSE, Spalding MD, Blake B, Coen LD, Dumbauld B, Geiger S, et al. Historical ecology with real numbers: Past and present extent and biomass of an imperilled estuarine habitat. Proceedings of the Royal Society B: Biological Sciences. 2012; 279: 3393–3400. <u>https://doi.org/10.1098/rspb.2012</u>. 0313
- Gillies CL, McLeod IM, Alleway HK, Cook P, Crawford C, Creighton C, et al. Australian shellfish ecosystems: Past distribution, current status and future direction. PLOS ONE. 2018; 13: e0190914. <u>https://doi.org/10.1371/journal.pone.019091</u>
- Houlahan JE, Findlay CS, Schmidt BR, Meyer AH, Kuzmin SL. Quantitative evidence for global amphibian population declines. Nature. 2000; 404: 752–755.
- 38. Wijsman JWM, Brummelhuis EBM, Smaal AC. DEB model for cockles (*Cerastoderma edule*) in the Oosterschelde. 2009.
- **39.** van der Veer HW, Cardoso JFMF, van der Meer J. The estimation of DEB parameters for various Northeast Atlantic bivalve species. Journal of Sea Research. 2006; 56: 107–124. <u>https://doi.org/10.1016/j.</u> seares.2006.03.005
- 40. NOAA. Climate Timeseries: AMO (Atlantic Multidecadal Oscillation) Index. 2019 [cited 18 Sep 2019]. Available: https://www.esrl.noaa.gov/psd/data/timeseries/AMO/
- Enfield DB, Mestas-Nuñez AM, Trimble PJ. The Atlantic multidecadal oscillation and its relation to rainfall and river flows in the continental U.S. Geophysical Research Letters. 2001; 28: 2077–2080. https://doi.org/10.1029/2000GL012745
- Met Eireann. Historical Data [dataset]. 2019 [cited 18 Sep 2019]. Available: https://www.met.ie/climate/available-data/historical-data
- 43. Meteo Galicia. Datos de Estacións Meteorolóxicas estación De Corón, Concello De Vilanova de Arousa (Pontevedra) [dataset]. 2019 [cited 24 Oct 2019]. Available: https://www.meteogalicia.gal/observacion/ rede/redeIndex.action
- 44. Klein Tank AMG, Wijngaard JB, Können GP, Böhm R, Demarée G, Gocheva A, et al. Daily dataset of 20th-century surface air temperature and precipitation series for the European Climate Assessment. International Journal of Climatology. 2002; 22: 1441–1453. https://doi.org/10.1002/joc.773
- 45. R Core Team. R: A language and environment for statistical computing. Vienna, Austria: R Foundation for Statistical Computing; 2019.
- 46. Pinheiro J, Bates D, DeBroy S. nlme: Linear and Nonlinear Mixed Effects Models. 2019.
- 47. Zuur A, Ieno E, Walker N, Saveliev A, Smith G. Mixed Effects Models and Extensions in Ecology with R. New York: Springer; 2009.
- Genelt-Yanovskiy E, Poloskin A, Granovitch A, Nazarova S, Strelkov P. Population structure and growth rates at biogeographic extremes: A case study of the common cockle, *Cerastoderma edule* (L.) in the Barents Sea. Marine Pollution Bulletin. 2010; 61: 247–253. https://doi.org/10.1016/j.marpolbul. 2010.02.021
- 49. Nazarova SA, Shunkina K, Genelt-Yanovskiy EA. Abundance distribution patterns of intertidal bivalves Macoma balthica and Cerastoderma edule at the Murman coast tidal flats (the Barents Sea). Journal of the Marine Biological Association of the United Kingdom. 2015; 95: 1613–1620. <u>https://doi.org/10.1017/</u> S0025315415000624
- Ingólfsson A. The macrofauna of the tidal flats at Blikastaðir, south-western Iceland, during a 27-year period. Rit Fiskideildar. 1999; 16: 141–154.

- Carrasco N, Roque A, Andree KB, Rodgers C, Lacuesta B, Furones MD. A Marteilia parasite and digestive epithelial virosis lesions observed during a common edible cockle Cerastoderma edule mortality event in the Spanish Mediterranean coast. Aquaculture. 2011; 321: 197–202. https://doi.org/10.1016/j. aquaculture.2011.09.018
- West AB, Partridge JK, Lovitt A, Iascaigh AR. The cockle Cerastoderma edule (L.) on the South Bull, Dublin Bay: population parameters and fishery potential. Irish Fisheries Investigations. Dublin; 1979.
- 53. Marine Institute and Bord Iascaigh Mhara. Shellfish Stocks and Fisheries Review. 2011.
- Magalhães L, Freitas R, de Montaudouin X. Cockle population dynamics: recruitment predicts adult biomass, not the inverse. Marine Biology. 2016; 163: 1–10. https://doi.org/10.1007/s00227-015-2809-3
- Elliott M, Burdon D, Callaway R, Franco A, Hutchinson T, Longshaw M, et al. Burry Inlet Cockle Mortalities Investigation 2009–2011. Hull; 2012.
- 56. Rygg B. Studies on *Cerastoderma edule* (L.) and *Cerastoderma glaucum* (Poiret). Sarsia. 1970; 43: 65–80. https://doi.org/10.1080/00364827.1970.10411169
- 57. Martínez-Castro C, Vázquez E. Reproductive Cycle of the Cockle *Cerastoderma edule* (Linnaeus 1758) in the Ría De Vigo (Galicia, Northwest Spain). Journal of Shellfish Research. 2012; 31: 757–767. https://doi.org/10.2983/035.031.0320
- Creek GA. The Development of the Lamellibranch *Cardium edule* L. Proceedings of the Zoological Society of London. 1960; 135: 243–260. https://doi.org/10.1111/j.1469-7998.1960.tb05843.x
- 59. Guillou J, Bachelet G, Desprez M, Ducrotoy I, Madani I, Rybarczyk H, et al. Events in the reproduction of *Cerastoderma edule* L. along the French Channel and Atlantic coasts. Aquatic Living Resources. 1990; 3: 29–41. https://doi.org/10.1051/alr
- Hancock DA, Franklin A. Seasonal Changes in the Condition of the Edible Cockle (*Cardium edule* L.). Journal of Applied Ecology. 1972; 9: 567–579.
- Yankson K. Reproductive cycles of *Cerastoderma glaucum* (Bruguiere) and *C. edule* (L.) with special reference to the effects of the 1981–82 severe winter. Journal of Molluscan Studies. 1986; 52: 6–14.
- Fahy E, Carroll J, Murran S. The Dundalk cockle *Cerastoderma edule* fishery in 2003–2004. Irish Fisheries Investigations. 2004; 14: 1–16.
- Clarke S, Tully O. BACI monitoring of effects of hydraulic dredging for cockles on intertidal benthic habitats of Dundalk Bay, Ireland. Journal of the Marine Biological Association of the United Kingdom. 2014; 94: 1451–1464. https://doi.org/10.1017/S0025315414000630
- Hervas A, Tully O, Hickey J, Keeffe EO, Kelly E. Assessment, Monitoring and Management of the Dundalk Bay and Waterford Estuary Cockle (*Cerastoderma edule*) Fisheries in 2007. Fisheries Resource Series. Dublin; 2008.
- 65. Tully O, Clarke S. Review of the Dundalk Bay Cockle Fishery Natura Plan. 2016.
- Eireann Met. Exceptional Weather Events. 2010 p. 6. Available: https://www.met.ie/cms/assets/ uploads/2017/08/Winter2009-10.pdf
- Thomas S, David P, Marie L. Inshore fishing and governance (France). The case of professional shoregathering fishermen in the Bay of Somme. 2014.
- Desprez M, Ducrotoy JP, Elkaim B. Collapse in the Landings of Cockles (*Cerastoderma edule*) from the Bay of Somme: A biological synthesis. Revue des Travaux de l'Institut des Pêches Maritimes. 1987; 49: 215–230.
- Lambert L. La coque (*Cardium edule* L). Revue des Travaux de l'Institut des Pêches Maritimes. 1943; 13: 441–475.
- 70. ICES. ICES Report of the Working Group on Pathology and Diseases of Marine Organisms (WGPDMO). Copenhagen; 2013. Report No.: ICES CM 2013/SSGHIE:03.
- de Montaudouin X, Lanceleur L. Distribution of parasites in their second intermediate host, the cockle *Cerastoderma edule*: Community heterogeneity and spatial scale. Marine Ecology Progress Series. 2011; 428: 187–199. https://doi.org/10.3354/meps09072
- 72. Magalhães L, Freitas R, Dairain A, de Montaudouin X. Can host density attenuate parasitism? Journal of the Marine Biological Association of the United Kingdom. 2017; 97: 497–505. <u>https://doi.org/10.1017/S0025315416001107</u>
- 73. Otto L. Oceanography of the Ria de Arosa (N.W. Spain). Mededelingen en Verhandelingen. Netherlands; 1975. Report No.: 96.
- Marine Stewardship Council. Clams and cockle fishery from Ria de Arousa. Release of the public certification report. Spain; 2013.
- 75. Xunta de Galicia. Lei 11/2008, Do 3 de Decembro, de Pesca de Galicia. 2008 [cited 4 Nov 2019]. Available: https://www.xunta.gal/dog/Publicados/2008/20081216/Anuncio4C1EE_es.html

- 76. Parada JM, Molares J, Otero X. Multispecies Mortality Patterns of Commercial Bivalves in Relation to Estuarine Salinity Fluctuation. Estuaries and Coasts. 2012; 35: 132–142. <u>https://doi.org/10.1007/s12237-011-9426-2</u>
- 77. Pesca de Galicia. Plans de xestión. 2019. Available: https://www.pescadegalicia.gal/PlanesExp/index. htm
- Ruellet T, Pecquet A, Talleux J. Evaluation des gisements de coques de la baie de Somme sud en 2014. Saint-Valery-sur-Somme; 2014.
- 79. Parada JM, Molares J. Natural mortality of the cockle Cerastoderma edule (L.) from the Ria of Arousa (NW Spain) intertidal zone. Revista De Biologia Marina y Oceanografia. 2008; 43: 501–511. <u>https://doi.org/10.4067/S0718-19572008000300009</u>
- McClenachan L, Ferretti F, Baum JK. From archives to conservation: Why historical data are needed to set baselines for marine animals and ecosystems. Conservation Letters. 2012; 5: 349–359. <u>https://doi.org/10.1111/j.1755-263X.2012.00253.x</u>
- Connell SD, Russell BD, Turner DJ, Shepherd SA, Kildea T, Miller D, et al. Recovering a lost baseline: Missing kelp forests from a metropolitan coast. Marine Ecology Progress Series. 2008; 360: 63–72. https://doi.org/10.3354/meps07526
- Van Wynsberge S, Andréfouët S, Gaertner-Mazouni N, Wabnitz CCC, Gilbert A, Remoissenet G, et al. Drivers of density for the exploited giant clam *Tridacna maxima*: a meta-analysis. Fish and Fisheries. 2016; 17: 567–584. https://doi.org/10.1111/faf.12127
- Frajka-Williams E, Beaulieu C, Duchez A. Emerging negative Atlantic Multidecadal Oscillation index in spite of warm subtropics. Scientific Reports. 2017; 7: 11224. <u>https://doi.org/10.1038/s41598-017-11046-x</u>
- Malham SK, Hutchinson TH, Longshaw M. A review of the biology of European cockles (*Cerastoderma* spp.). Journal of the Marine Biological Association of the United Kingdom. 2012; 92: 1563–1577. https://doi.org/10.1017/S0025315412000355
- 85. Mackey AP, Atkinson A, Hill SL, Ward P, Cunningham NJ, Johnston NM, et al. Antarctic macrozooplankton of the southwest Atlantic sector and Bellingshausen Sea: Baseline historical distributions (Discovery Investigations, 1928–1935) related to temperature and food, with projections for subsequent ocean warming. Deep-Sea Research Part II: Topical Studies in Oceanography. 2012; 59–60: 130–146. https://doi.org/10.1016/j.dsr2.2011.08.011
- 86. Maroso F, de Gracia C, Iglesias D, Cao A, Díaz S, Villalba A, et al. A Useful SNP Panel to Distinguish Two Cockle Species, *Cerastoderma edule* and *C. glaucum*, Co-Occurring in Some European Beds, and Their Putative Hybrids. Genes. 2019; 10: 760. https://doi.org/10.3390/genes10100760
- Wolkovich EM, Regetz J, O'Connor MI. Advances in global change research require open science by individual researchers. Global Change Biology. 2012; 18: 2102–2110. <u>https://doi.org/10.1111/j.1365-2486.2012.02693.x</u>
- 88. COCKLES Project. 2020 [cited 23 Mar 2020]. Available: www.cockles-project.eu
- Brewer C. Translating data into meaning: Education in conservation biology. Conservation Biology. 2006; 20: 689–691. https://doi.org/10.1111/j.1523-1739.2006.00467.x