Mineral Reconnaissance Programme

Stratabound base-metal mineralisation in Dalradian rocks near Tyndrum, Scotland

Geology and mineralisation C G Smith, PhD, MIMM M J Gallagher, PhD, FIMM A Grout, BSc

Geochemistry J S Coats, PhD B P Vickers D Peachey, BA, BSc

Geophysics S F Pease, BSc M E Parker, BA, MIMM

Mineralogy N J Fortey, PhD

A report prepared for the Department of Trade and Industry

Bibliographical reference

Report No. 93

Smith, C G, Gallagher, M J, and others. 1988. Stratabound base-metal mineralisation in Dalradian rocks near Tyndrum, Scotland. *Mineral Reconnaissance Programme Report, British Geological Survey*, No. 93.

© Crown copyright 1988

.

BRITISH GEOLOGICAL SURVEY

The full range of Survey publications is available through the Sales Desks at Keyworth and Murchison House, Edinburgh. Selected items can be bought at the BGS London Information Office, and orders are accepted here for all publications. The adjacent Geological Museum bookshop stocks the more popular books for sale over the counter. Most BGS books and reports are listed in HMSO's Sectional List 45, and can be bought from HMSO and through HMSO agents and retailers. Maps are listed in the BGS Map Catalogue and the Ordnance Survey's Trade Catalogue, and can be bought from Ordnance Survey agents as well as from BGS.

The British Geological Survey carries out the geological survey of Great Britain and Northern Ireland (the latter as an agency service for the government of Northern Ireland), and of the surrounding continental shelf, as well as its basic research projects. It also undertakes programmes of British technical aid in geology in developing countries as arranged by the Overseas Development Administration.

The British Geological Survey is a component body of the Natural Environment Research Council.

Maps and diagrams in this book use topography based on Ordnance Survey mapping

Keyworth, Nottingham NG12 5GG

r Plumtree (060 77) 6111	Telex 378173 BGSKEY G
	Fax 🕿 060 77-6602
Murchison House, West Mains Road	d, Edinburgh EH9 3LA
a 031-667 1000	Telex 727343 SEISED G
	Fax 🕿 031-668 2683

London Information Office at the Geological Museum, Exhibition Road, South Kensington, London SW7 2DE

a 01-589 4090	Telex 8812180 GEOSCI G
01-938 9056/57	Fax 🕿 01-584 8270

64 Gray's Inn Road, London WC1X 8NG

19 Grange Terrace, Edinburgh EH9 2LF

***** 031-667 1000 Telex 727343 SEISED G

St Just, 30 Pennsylvania Road, Exeter EX4 6BX Exeter (0392) 78312

Bryn Eithyn Hall, Llanfarian, Aberystwyth, Dyfed SY23 4BY

a Aberystwyth (0970) 611038

 Windsor Court, Windsor Terrace, Newcastle upon Tyne NE2 4HB

 © 091-281 7078
 Fax © 091-281 9016

Geological Survey of Northern Ireland, 20 College Gardens, Belfast BT9 6BS

a Belfast (0232) 666595 and 666752

Maclean Building, Crowmarsh Gifford, Wallingford, Oxfordshire OX10 8BB

Telex 849365 HYDRO G

Parent Body

Natural Environment Research Council

Polaris House, North Star Avenue, Swindon, Wiltshire SN2 1EU Swindon (0793) 40101 Telex 444293 ENVRE G

DATA PACKAGE: DETAILED INFORMATION AVAILABLE FOR THE TYNDRUM AREA.

A detailed information package is itemised below, comprising a report with geological, geochemical and geophysical maps and sections. A charge of £250 will be made for a copy of this information, consultation with staff and examination of drillcores (held at BGS Edinburgh).

Report

Summary Scope of present investigation General geology Geology of the mineralised zones Geochemical surveys Geophysical surveys Petrography and mineralogy Drilling, including XRF analyses of 160 core samples for 13 elements Discussion and conclusions Acknowledgements, References

Appendices:

I Tabulated petrographic notes on 135 sample	S
--	---

- II Geochemistry of 120 surface rock samples
- III Analyses of Fe-rich seepage samples
- IV Geochemical results on soils and basal tills computer listings and 4 maps
- V Field methods of analysis of overburden samples for copper and zinc (Figures 1-4)
- VI IP, VLF-EM and magnetic profiles (Figures 1-21)
- VII Negative IP effects an interpretation
- VIII Logs of boreholes 1-4 (total drilling 367 m)
- IX Geochemical data on Auchtertyre drillcore samples

Geochemical listings in folder

Large maps in roll: Geological map at 1:10 000 scale Geochemical drainage maps (6)

Contact points are: Dr M J Gallagher British Geological Survey Murchison House West Mains Road EDINBURGH EH9 3LA

Dr J S Coats British Geological Survey Keyworth NOTTINGHAM NG12 5GG

CONTENTS

Summary 1

Introduction 1

Geology and mineralisation 1

Geochemical surveys 2

Geophysical surveys 2

Conclusions 3

Acknowledgements 3

References 3

Figures

- 1. Location of Tyndrum in the Dalradian belt of Scotland (after Figure 1 in Coats, Fortey, Gallagher and Grout, 1984)
- 2. (a) Stratabound mineralisation in the Dalradian of the Tyndrum-Ben Challum area and (b) its spatial relationship with the Loch Lyon horizons and the Tyndrum mines (after Figure 1 in Fortey and Smith, 1986). Reproduced with kind permission, Scottish Journal of Geology.
- 3. Allt Auchtertyre area east of Tyndrum (a) geology and minerisation; (b) results of geophysical and geochemical surveys (after Figure 4 in Smith, Gallagher, Coats and Parker, 1984). Reproduced with kind permission, Transactions of the Institution of Mining and Metallurgy.

Table

1. Middle Dalradian metalliferous stratigraphy. 2

•

SUMMARY

Stratabound zones of base metal enrichment in Middle Dalradian metasediments known from the Tyndrum district in the western Grampian Highlands are comprehensively documented in the accompanying data-package. The main zones lie in the Ben Challum Quartzite, a newly recognised horizon occurring between the Ben Lawers Schist, at the top of which there is a horizon of cupriferous pyrite, and the Ben Lui Schist, at the base of which a chromiferous horizon is developed.

The distribution of mineralisation over some 9 km of strike-length between Tyndrum and upper Glen Lochay has been mapped at a scale of 1:10 000 and integrated geophysical, geochemical and mineralogical studies carried out. Four boreholes were sited on selected anomalies and the resultant core analysed.

INTRODUCTION

Reconnaissance of the Dalradian strike-length westwards of Aberfeldy commenced after publication (Coats, Smith and others, 1979) of the results which led to the opening of Foss Mine (Gallagher, 1984). It was guided by a concurrence of favourable lithostratigraphy and geochemical drainage anomalies derived from the Regional Geochemical Reconnaissance Programme (1:250 000 Argyll-Tiree sheet). Three new stratabound metalliferous horizons (nos. 4-6 in Table 1) were found in the Tyndrum area and a thin, non-economic extension of the Foss Mine horizon (no. 2) located near Loch Lyon. Scientific interpretation of these new stratabound mineral discoveries is discussed elsewhere (Smith and others, 1984; Fortey and Smith, 1986; Coats and others, 1984).

Following the recognition of stratabound mineralisation east of Tyndrum, geophysical surveys of the accessible westernmost 4 km of strike-length, mapping at 1:10 000 scale of the full strike-length extending northeast over the mountain of Ben Challum (1022 m OD) and detailed geochemical sampling of stream alluvium, glacial overburden and soil, spring seepages and waters was completed in 1980. Four boreholes were drilled in Autumn 1981, and full lithological and analytical details are given in the data package itemised at the front of this report.

Subsequent research and exploration to the west of Tyndrum has revealed further new evidence of mineralisation. Scott (1987) has described stratabound copper-lead-zinc mineralisation from Creag Bhocan [NN 315 280], corresponding to horizon 5 (Table 1), and a significant gold-bearing structure has been reported from Cononish [NN 283 288] by Ennex International plc.

GEOLOGY AND MINERALISATION

The Tyndrum area is situated approximately midway along the Scottish Dalradian Belt which stretches for 300 km between Islay and Portsoy (Figure 1). East of Tyndrum metasedimentary and subordinate meta-igneous rocks of the Middle Dalradian (Argyll Group) include the newly recognised Ben Challum Quartzite Formation (Smith and others, 1984). This formation lies above the Ben Lawers Schist at the top of the Easdale Subgroup and beneath the Ben Lui Schist of the Crinan Subgroup (Table 1). Its lateral equivalent in the Aberfeldy area are the dominantly volcanic Farragon Beds in which no mineralisation has so far been detected. All of these rocks are considered to be late Proterozoic or early Cambrian in age.

Structurally, the metamorphic rocks investigated to the east of Tyndrum (Figure 2) lie on the lower limb of a N-facing recumbent syncline and young and dip consistently to the SE. The rocks have undergone epidote-amphibolite metamorphism but as at Aberfeldy (Coats, Smith and others, 1981) the distribution of the stratabound sulphide mineralisation has been unaffected except for recrystallisation. Faulting, most notably the NNE-trending Auchtertyre Fault, does however displace the lithostratigraphy and the mineralised zones.

Glacial deposits are widespread on valley sides but in stream sections and on precipitous mountain faces exposure is adequate to trace a detailed lithostratigraphy (Figure 2-3).

Two horizons within the Ben Challum Quartzite contain significant amounts of pyrite, together with variable amounts of sphalerite, chalcopyrite, galena and manganiferous garnet. The lower, the Auchtertyre horizon (no. 4, Table 1) extends for at least 8 km of the strike-length of the host formation the (Figure 2), and in Allt Auchtertyre-Allt a'Chaol Ghlinne section (Figure 3) it has a true thickness of about 80 m. The highest values of up to 1.6% Zn and 0.1% Cu occur over a zone of 3 m. In the upper Ben Challum horizon (no. 5, Table 1) the highest values are 3.0% Zn, 0.1% Pb occurring in a zone with a true thickness of 1 m. Within the

Subgroup	Formation	General lithology	Mineralised horizon
Crinan	Ben Lui Schist	Quartz mica-schist	6. Fuchsite, chromite
Easdale	e Ben Challum Quartzite Quartzite	5. Sphalerite, galena, chalcopyrite	
			4. Sphalerite, chalcopyrite
	Ben Lawers Schist	Calc mica-schist	3. Cupriferous pyrite
	Ben Eagach Schist	Graphitic schist and quartzite	2. Baryte, sphalerite, galena (Foss deposit)
	 Sphalerite, galena, baryte (Ben Eagach deposit) 		

Table 1. Middle Dalradian metalliferous stratigraphy

Adapted from Coats, Pease and Gallagher, 1984

investigated area east of Tyndrum the Ben Challum horizon is 10-20 m thick, extending for some 4 km of strike, but recent mapping by Scott (1987) has demonstrated its recurrence 5-7 km further to the SW at Creag Bhocan where the copper content is much higher.

Two other horizons of mineralisation are present in the Auchtertyre district east of Tyndrum but neither are of economic significance. A zone of pyrite schist up to 100 m thick is developed near the top of the Ben Lawers Schist, beneath the Ben Challum Quartzite. Above the quartzite formation, near the base of the Ben Lui Schist, are bands of chloritic and tremolitic schist containing chromite, fuchsite (chromium mica), chromian magnetite and traces of copper and nickel sulphide.

GEOCHEMICAL SURVEYS

Prior to the discoveries of stratabound baryte and base metals at Aberfeldy, some 60 km ENE of Tyndrum (Coats, Smith and others, 1979), copper anomalies arising from RGRP sampling had led to the identification of vein mineralisation on the northern side of Ben Challum and zinc-copper sulphides had been reported from the Allt Auchtertyre (Smith and others, 1977), 4.5 km to the SW. Cluster analysis based on regional stream sediment sampling at 31 sites is discussed.

On the basis of the Aberfeldy stratabound model, the Auchtertyre-Ben Challum district was re-examined in 1979 and rare outcrops and boulders of stratabound zinc, copper and lead mineralisation discovered. Detailed geochemical surveys in 1980 comprised (a) base metal analyses of 134 stream sediments and 124 panned concentrates; (b) copper and zinc determinations water samples and on iron-rich seepage on material from 45 sites; (c) deep overburden sampling and base metal analysis at 165 sites (after orientation work at 13 sites in 1979); and (d) analysis of shallow overburden samples from nearly 600 sites. It was concluded that after the use of drainage geochemistry to outline the stratabound metalliferous zones, deep overburden sampling was the most reliable method of depicting the subsurface extent of the zones at a detailed scale.

GEOPHYSICAL SURVEYS

Utilising VLF-EM, total magnetic field, IP and methods, 3.8 km of strike-length was SP investigated in the SW section of the zone of stratabound mineralisation. The best geophysical response to the projected position of the Auchtertyre horizon was by IP and the resultant anomaly is closely coincident with the main zone of zinc enrichment in overburden (Figure 3b). Both geophysical and geochemical anomalies are interrupted east of the Auchtertyre Fault (Figure 2) for some 400 m due to thick till (Figure 3a). However, some high chargeabilities at large dipole separations were noted in this section, suggesting continuity of the Auchtertyre horizon beneath the Bifurcation of the main chargeability till.

anomaly in the NE is possibly due to faulting.

The second main IP anomaly lies at the SE margin of a very strong, narrow, in-phase VLF-EM feature running for some 2 km within the Ben Lui Schist. The anomalies are tentatively attributed to the presence of graphitic schist units (g on Figure 3a) but require further investigation in view of the proximity of chromiferous rocks (Fortey and Smith, 1986). No geophysical response arises from the Ben Challum sulphide horizon, deduced in the area of Figure 3 from sparse outcrop and geochemical evidence. Weak IP anomalies in the northerly parts of the area correlate with the pyrite zone in the Ben Lawers features Schist and magnetic are due to Permo-Carboniferous quartz-dolerite dykes.

CONCLUSIONS

The two sphaleritic quartzite horizons in the Ben Challum Quartzite are thick and extensive. Some of the mineralised quartzites may be metacherts (Fisk, 1986) and the sulphides clearly formed before metamorphism. Feldspar enrichment in sulphidic laminae is also indicative of early diagenetic or exhalative formation. Zinc-lead bands of ore grade in the Ben Challum horizon may represent thin exhalites. Their presence will encourage further exploration of the Ben Challum Quartzite. The strong geophysical anomalies in the basal part of the Ben Lui Schist also require investigation.

ACKNOWLEDGEMENTS

This investigation was greatly facilitated by the close co-operation of the College Governors of the West of Scotland Agricultural College and especially by that of Mr E Innes, College Secretary and his staff. Gratitude is also expressed to Mr I Stewart of Ben Challum Estates. Numerous colleagues assisted at various stages in the work.

REFERENCES

COATS, J S, FORTEY, N J, GALLAGHER, M J and GROUT, A. 1984. Stratiform barium enrichment in the Dalradian of Scotland. *Economic Geology*, Vol. 79, pp. 1585-1595.

COATS, J S, PEASE, S F and GALLAGHER, M J. 1984. Exploration of the Scottish Dalradian *In:* Prospecting in areas of glaciated terrain (London: I.M.M.), pp. 21-34.

COATS, J S, SMITH, C G and others. 1979. Stratabound barium-zinc mineralisation in Dalradian schist near Aberfeldy, Scotland: Preliminary report. *Mineral Reconnaissance Programme Report, Institute of Geological Sciences*, No. 26, 43 pp.

COATS, J S, SMITH, C G and others. 1981. Stratabound barium-zinc mineralisation in Dalradian schist near Aberfeldy, Scotland: Final report. *Mineral Reconnaissance Programme Report, Institute of Geological Sciences*, No. 40, 116 pp.

FISK, Saffron. 1986. An oxygen isotope study of siliceous rocks associated with stratabound mineralisation in Scotland and Ireland. Ph.D. Thesis, University of Strathclyde, 270 pp.

FORTEY, N J and SMITH, C G. 1986. Stratabound mineralisation in Dalradian rocks near Tyndrum, Perthshire. *Scottish Journal of Geology*, Vol. 22, pp. 377-393.

GALLAGHER, M J. 1984. Barite deposits and potential of Scotland. Transactions of the Institution of Mining and Metallurgy (Section A: Mining Industry), Vol. 93, pp. 130-132.

SCOTT, Robert A. 1987. Lithostratigraphy, structure and mineralisation of the Argyll Group Dalradian near Tyndrum, Scotland. Ph.D. Thesis, University of Manchester.

SMITH, C G, GALLAGHER, M J, COATS, J S and PARKER, M E. 1984. Detection and general characteristics of strata-bound mineralisation in the Dalradian of Scotland. *Transactions of the Institution of Mining and Metallurgy (Section B: Applied earth science)*, Vol. 93, pp. B125-133.

SMITH, C G and others. 1977. Investigation of stratiform mineralisation in parts of central Perthshire. *Mineral Reconnaissance Programme Report, Institute of Geological Sciences*, No. 8, 83 pp.

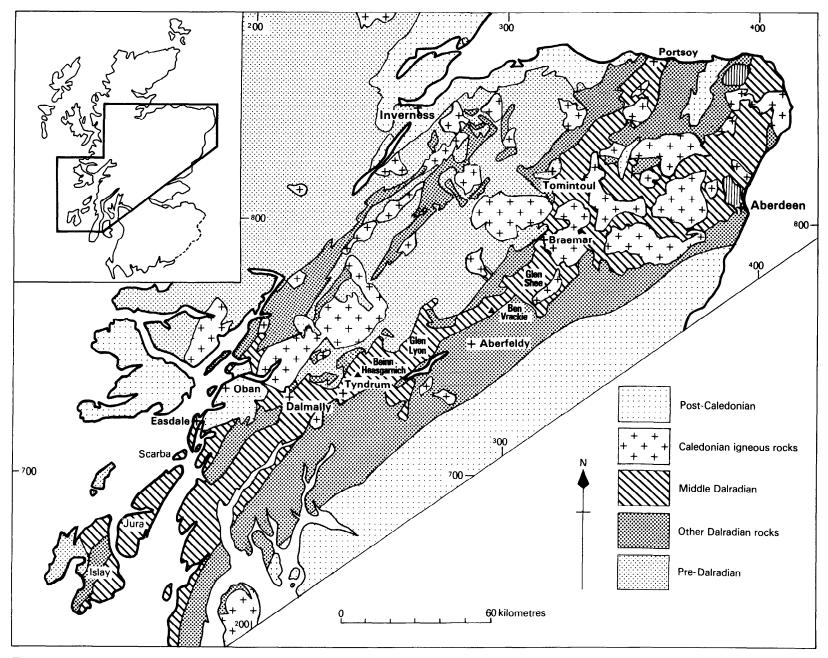


Figure 1 Location of Tyndrum in the Dalradian belt of Scotland

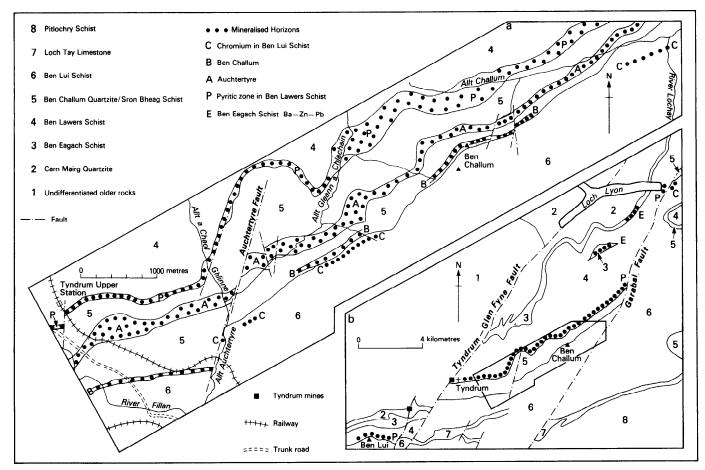


Figure 2 a Stratabound mineralisation in the Dalradian of the Tyndrum-Ben Challum area; and b its spatial relatonship with the Loch Lyons horizons and the Tyndrum mines

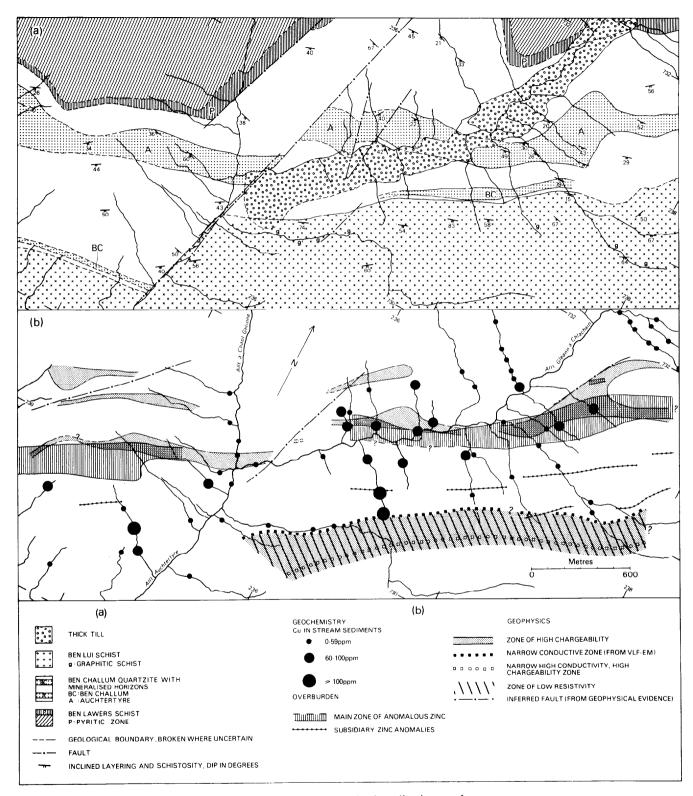


Figure 3 Allt Auchertyre area east of Tyndrum: a geology and mineralisation; and b results of geophysical and geochemical surveys