


HANNAH CULLEN-GOW, DR VANESSA BANKS & GABRIELLA WILLIAMS

Who Gives a Sink? – 3D Geological Modelling and Geophysical Investigations of the Sinkhole Prone City of Ripon, UK



Where is Ripon?



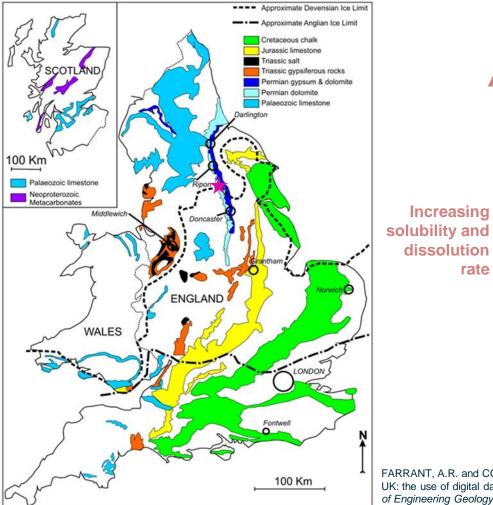


Crikey!

Ure Bank Terrace – April 1997

Photo and Human scale curtesy of Dr Tony Cooper



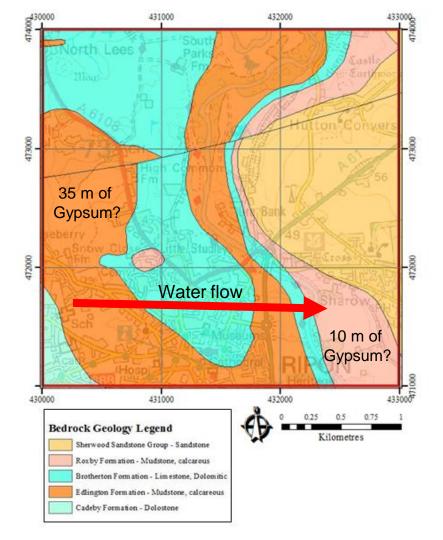


Karst

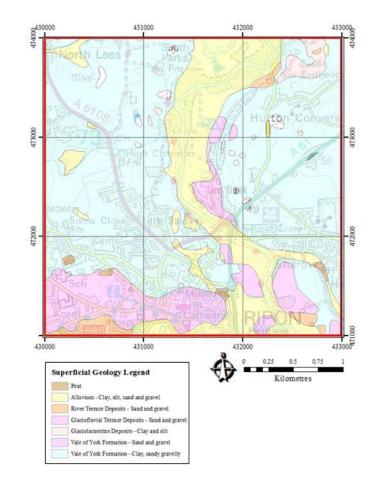
- Salt karst (Triassic) ٠
- Gypsum karst (Permian ٠ & Triassic)
- Chalk karst major • aquifer (Cretaceous)
- Limestone karst ٠ (Carboniferous & Jurassic)

rate





Geology in Ripon



BGS

Magdalen's Road – November 2016

• On November 10th 2016 a sinkhole appears in a residential garden

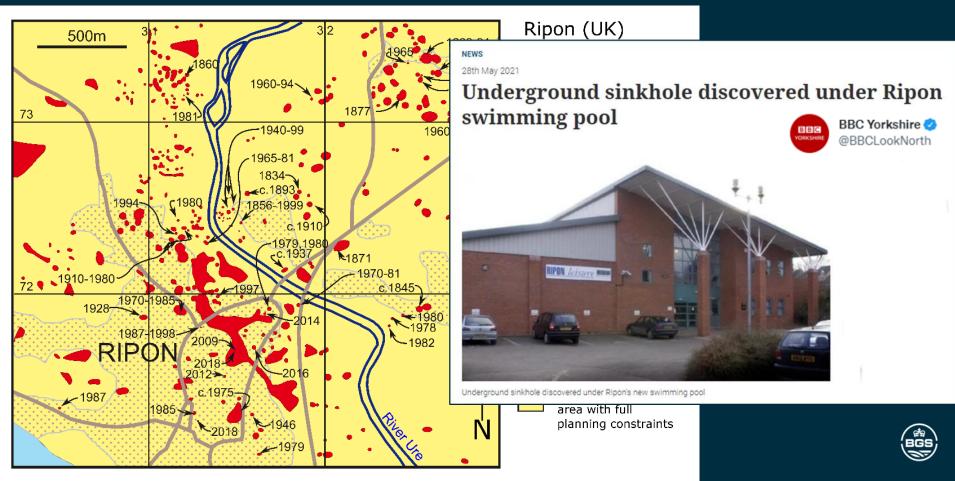


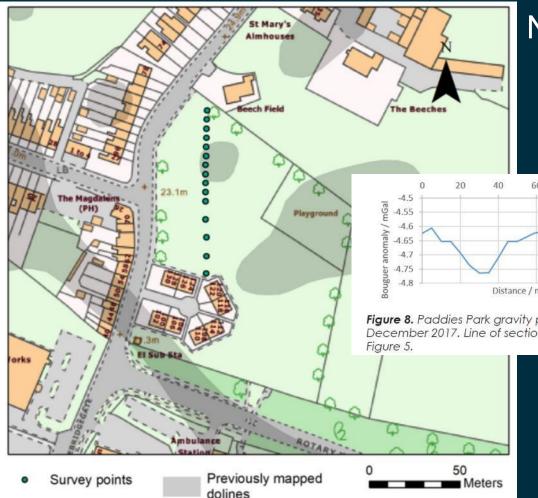


 BGS response team visit on the 11th November and estimate the sinkhole to be 5 m deep



Subsidence Planning Areas





NERC Urgency Grant - 2016

Paddies Park, Magdalen's Road Microgravity geophysics investigation



Figure 8. Paddies Park gravity profile -December 2017. Line of section shown in

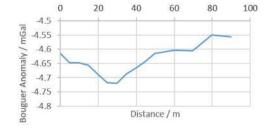
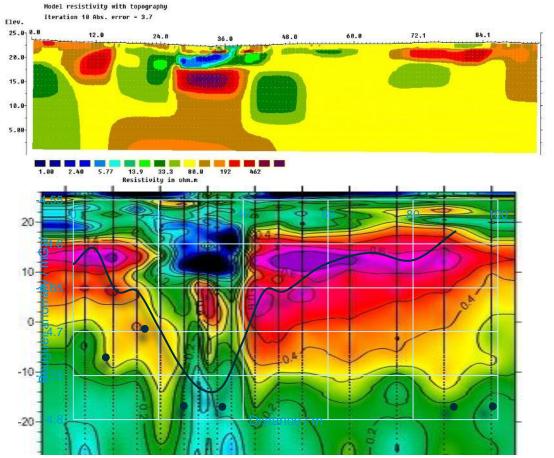


Figure 9. Paddies Park gravity profile - June 2019. Line of section shown in Figure 5.

Williams, G B; Banks, V J; Bowman, E T; Cooper, A H; Jones, L D; Kirkham, M P; Morgan, D J R; Shepley, P. 2020. Integrating monitoring techniques for a buried sinkhole in an urban environment, 110 -118 in Land, L., Kromhout, C. and Byle, M.J. Proceedings of the 16th Multidisciplinary Conference on Sinkholes and the Engineering and Environmental Impacts of Karst, NCKRI Symposium 8. https://doi.org/10.5038/9781733375313.1020



Geophysical investigation



Resistivity Tomography (top) Passive seismic (bottom) Line shows microgravity (bottom)



Williams, G B; Banks, V J; Bowman, E T; Cooper, A H; Jones, L D; Kirkham, M P; Morgan, D J R; Shepley, P. 2020. Integrating monitoring techniques for a buried sinkhole in an urban environment. 110 -118 in Land, L., Kromhout, C. and Byle, M.J. Proceedings of the 16th Multidisciplinary Conference on Sinkholes and the Engineering and Environmental Impacts of Karst, NCKRI Symposium 8. https://doi.org/10.5038/9781733375313.1020



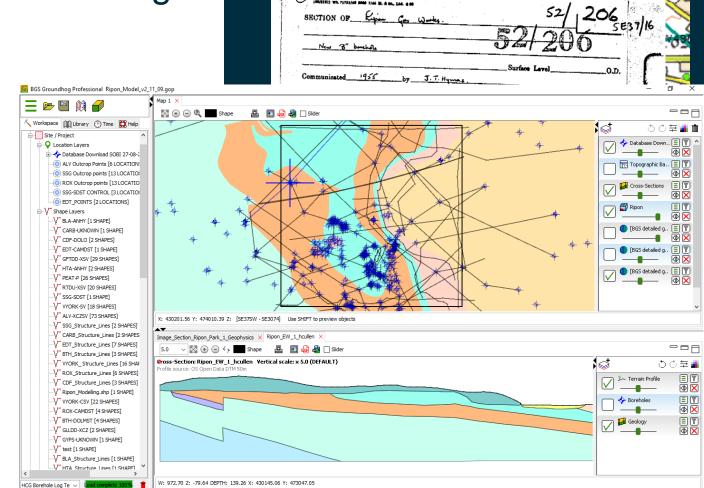
3D Geological Modelling

 GIS compilation and data collation

 "Coding" boreholes geological interpretation and assigning codes

Modelling software -Groundhog Desktop to construct crosssections and shapes

 Groundhog builds the model.....



SECTION OF R.

3D Geological Model of Ripon

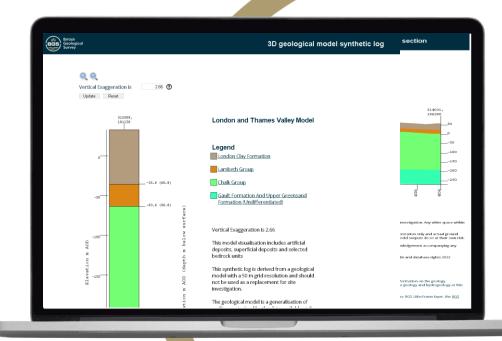






What's Next?

- Trialling 3D visualisation in alternative software engines
- Add model to BGS Onshore GeoIndex, create synthetic crosssections, boreholes and horizontal slices
- Further monitoring work and value added data
- Continuing communication with our stakeholders and the public









Thank you for listening!

Big thanks to:


- Dr Vanessa Banks for her continued encouragement and support
- Dr Anthony Cooper for the use of his images and brilliant brain and Gabriella Williams for her PhD studies in Ripon
- The (now disbanded) Hog Team, especially Ben Wood, Jon Atherley-Mercantas, Steve Thorpe, Tanya Richmond and Tom Fletcher, for technical assistance and being my A Team!
- Harrogate Borough Council and the residents of Ripon

• Anyone else that has had to listen to me go on and on and on about 3D modelling in Ripon!

Hannah Cullen-Gow Geoscientist and Spatial Data Specialist

British Geological Survey Keyworth, Nottingham, NG12 5GG, United Kingdom (UK) +44 (0)115 936 3194 hcullen@bgs.ac.uk





Any Questions?

