GEOLOGY

Lithium isotope evidence for enhanced weathering and erosion during the Paleocene-Eocene Thermal Maximum

Philip A. E. Pogge von Strandmann^{1,2}*, Morgan T. Jones³, A. Joshua West⁴, Melissa J. Murphy^{2,5}, Ella W. Stokke³, Gary Tarbuck², David J. Wilson², Christopher R. Pearce⁶, Daniela N. Schmidt⁷

The Paleocene-Eocene Thermal Maximum (PETM; \sim 55.9 Ma) was a geologically rapid warming period associated with carbon release, which caused a marked increase in the hydrological cycle. Here, we use lithium (Li) isotopes to assess the global change in weathering regime, a critical carbon drawdown mechanism, across the PETM. We find a negative Li isotope excursion of \sim 3‰ in both global seawater (marine carbonates) and in local weathering inputs (detrital shales). This is consistent with a very large delivery of clays to the oceans or a shift in the weathering regime toward higher physical erosion rates and sediment fluxes. Our seawater records are best explained by increases in global erosion rates of \sim 2× to 3× over 100 ka, combined with model-derived weathering increases of 50 to 60% compared to prewarming values. Such increases in weathering and erosion would have supported enhanced carbon burial, as both carbonate and organic carbon, thereby stabilizing climate.

Copyright © 2021
The Authors, some
rights reserved;
exclusive licensee
American Association
for the Advancement
of Science. No claim to
original U.S. Government
Works. Distributed
under a Creative
Commons Attribution
License 4.0 (CC BY).

INTRODUCTION

The Paleocene-Eocene Thermal Maximum (PETM) was a geologically rapid hyperthermal event that occurred around 55.9 million years (Ma) ago. It was associated with substantial release of carbon to the atmosphere, which caused up to 8°C surface ocean warming in high latitudes (1, 2). The environmental changes included rapid warming, ocean acidification, and perturbations to the hydrological cycle, which resulted in a major biotic turnover in the surface ocean and mass extinction in the deep ocean (1–3). While the sequence of temperature changes across the event is well studied, the mechanisms leading to the climatic recovery have received less attention.

The ultimate cause and duration of the carbon release is still debated, but the interpretation of several sedimentary records suggests that the negative carbon isotope excursion (CIE) had a rapid "onset phase" of around 1 to 5 ka, a "body phase" of around 70 to 100 ka characterized by stable but anomalously low δ^{13} C values, and a "recovery phase" of another 50 to 100 ka (4). The mechanisms responsible for the recovery from this carbon release and warming are poorly understood, but likely involved chemical weathering of silicate rocks and/or burial of organic carbon. Chemical weathering sequesters CO_2 by increasing the supply of dissolved cations (such as Ca and Mg) and alkalinity to the oceans (3, 5–8). This change in ocean chemistry, leading to marine carbonate precipitation and burial, is described as a carbonate preservation overshoot (9). Higher weathering inputs also increase the availability of dissolved nutrients (Fe, P, Si, etc.) that trigger organic carbon production in the

coastal oceans (10, 11). Although climate-forced changes in chemical weathering have been proposed as a potential feedback mechanism driving climatic recovery from the PETM (3), it is not clear whether the rate of weathering and consequent carbonate precipitation was rapid enough to explain the rate of recovery (12). Earth System models of intermediate complexity (EMICs) have suggested that chemical weathering can account for the entirety of carbon drawdown, although not the associated carbon isotope ratios (3).

Increased weathering (13-16) and organic carbon burial may have been driven not only by a warmer climate but also by increases in erosion and sediment accumulation rates, which are documented across the PETM (1, 4, 12). In addition to increased sedimentation rates, several localities show spikes in kaolinite abundance in sediments at the PETM, which have been attributed to increased erosion of terrestrial clays formed before the PETM, primarily by riverine incision (1, 17-19). Increased erosion may drive higher chemical weathering fluxes (and hence CO2 drawdown), as documented in modern river systems (20, 21). Furthermore, organic carbon burial is also greatly enhanced by the presence of clay particles, which inhibit reoxidation of the organic matter and are created on the continents through chemical weathering and delivered to the coastal oceans via physical erosion (10, 11). However, the links between an intensified hydrological cycle, enhanced erosion fluxes, and CO₂ drawdown at the PETM are not well understood. More generally, while there are widespread local records of changes in sedimentation rate, globally integrated changes in erosion or sedimentation rates across the PETM are lacking to date. New evidence is therefore needed to test the hypothesis of a major global increase in erosion rates during the PETM and its role in the carbon cycle recovery.

Here, we use Li isotope ratios to determine how silicate weathering rates and weathering regimes (i.e., the balance of chemical weathering to physical erosion) changed during this hyperthermal event. Unlike many other geochemical signatures, Li isotopes provide a global weathering proxy that is dominantly controlled by silicate weathering processes. Although evaporite weathering can affect the local composition of some surface waters, on a global scale these sources appear to have relatively little impact on the seawater Li

¹Institute of Geosciences, Johannes Gutenberg University, 55122 Mainz, Germany. ²London Geochemistry and Isotope Centre (LOGIC), Institute of Earth and Planetary Sciences, University College London and Birkbeck, University of London, Gower Place, London WC1E 6BS, UK. ³Centre for Earth Evolution and Dynamics (CEED), University of Oslo, Pb. 1028 Blindern, 0315 Oslo, Norway. ⁴Department of Earth Sciences, University of Southern California, 3651 Trousdale Parkway—ZHS 117, Los Angeles, CA 90089, USA. ⁵Centre for Permafrost, University of Copenhagen, Copenhagen, Denmark. ⁶National Oceanography Centre Southampton, University of Southampton Waterfront Campus, European Way, Southampton SO14 3ZH, UK. ⁷School of Earth Sciences, University of Bristol, Wills Memorial Building, Queens Road, Bristol BS8 1RJ, UK.

^{*}Corresponding author. Email: ppoggevo@uni-mainz.de

isotope compositions (22). In river water, Li isotopes are fractionated according to the ratio of primary rock dissolution (which does not fractionate Li isotopes, and hence drives riverine δ' Li to low values) to clay formation (driving δ^7 Li to high values), which is known as the weathering congruency (23, 24). This congruency can also be interpreted in terms of silicate weathering intensity W/D, which is the ratio of the chemical weathering (W) rate to the total [erosion (E) + chemical weathering (W)] denudation rate (D) (25). Note that, here, "erosion" represents the combination of erosion of bedrock, along with remobilization and net erosion of riverbank sediments, for example, in floodplains (8, 25). This is effectively the riverine sediment flux, but given that the definition of erosion (e.g., by the Geological Society of London) includes the movement of both rock and soil (20, 26), we use the term erosion throughout. Lowintensity regimes are characterized by high primary rock dissolution relative to clay formation, and hence low riverine δ^7 Li, but also high dissolved Li fluxes. Moderate intensity regimes exhibit increased clay formation (i.e., incongruent weathering), and hence high riverine δ^7 Li, but lower Li fluxes. In high-intensity regimes, there is little primary rock dissolution, and instead secondary clays dissolve, leading to a low δ^7 Li, but also a low Li flux (8, 25). Rivers make up ~60% of the Li inputs to the modern oceans (where Li has a ~1-Ma residence time), with the remainder from mid-ocean ridge hydrothermal solutions (27), which also agrees with overall ridge water fluxes (28). In this study, we analyzed Li isotope ratios from multiple global carbonate sections across the PETM (both bulk planktonic foraminifera and bulk carbonates), as well as detrital shale records. By identifying common trends across sections, as well as considering trace element ratios, we minimize artifacts associated with diagenesis or other local effects that may alter Li isotope ratios (29).

RESULTS

Carbonate sections

We report Li isotope ratios from three marine carbonate sections [bulk carbonate: Ocean Drilling Program (ODP) sites 865 and 1051; bulk foraminifera: ODP 1210; Fig. 1; see also the Supplementary Materials] and from two detrital shale sections (Svalbard and Fur, Denmark). In all three carbonate ODP sites, Al/Ca and Rb/Ca values indicate that insignificant amounts of leaching of silicate material occurred (see the Supplementary Materials). An initial consideration is whether the cores are affected by diagenesis. A recent detailed study has examined the effects of diagenesis on carbonate Li isotopes (29), proposing target elemental ratios that may indicate diagenetic alteration of the Li system. Our bulk carbonate Li/ (Ca + Mg) values (12 to 40 µmol/mol) generally fit within the suggested modern range for bulk carbonates of 20 to 40 µmol/mol, and our few samples with lower Li/(Ca + Mg) values are not associated with any difference in δ^7 Li values (fig. S5). Combined with Sr/Ca values of <2.6 mmol/mol, these observations suggest that our samples have not been significantly diagenetically altered. We note that there is typically a fractionation factor between bulk carbonate and seawater $\Delta^7 \text{Li}_{\text{carb-SW}}$ ($\delta^7 \text{Li}_{\text{carb}} - \delta^7 \text{Li}_{\text{SW}}$) of $-6.1 \pm 1.3\%$ (7), and we apply this offset to our data.

The diagenetically unaltered range of Li/(Ca + Mg) suggested for modern for aminifera is 12 to 16 $\mu mol/mol$ (29). Our for aminifera record exhibits values mainly between 2.5 and 23 $\mu mol/mol$, but also includes some higher values at the bottom of our sampling interval for one core. However, as for the bulk carbonates, there is no trend between foraminiferal $\delta^7 \text{Li}$ and Li/(Ca + Mg) (fig. S5). The suggested $\Delta^7 \text{Li}_{\text{carb-SW}}$ range for foraminifera is -4 to -0% (29), around 1 to 2% offset from bulk carbonates. The possibility of Li incorporation into Mn oxyhydroxides, which could bias the measured $\delta^7 \text{Li}$, can be discounted by the absence of any relationship between $\delta^7 \text{Li}$ and Mn/Ca in any of the cores (fig. S3).

While there is general agreement that there is no temperature effect on Li isotope fractionation in calcite (6, 7, 30, 31), a negative relationship between pH and calcite δ^7 Li has been reported for some epibenthic foraminifera (30) and inorganic calcite (32). However, other studies directly contradict this (31), leaving an uncertainty in the potential influence of pH on δ [']Li. No such effect has been documented for planktonic foraminifera or coccoliths (7, 24, 27, 29). Different planktonic foraminifera species have been reported to exhibit offsets in Li isotopic fractionation factors (27), although this is also disputed (33), and there is no covariation between $\delta^7 Li_{foram}$ and species diversity (see the Supplementary Materials). However, even if the reported pH effect on epibenthic foraminifera did affect bulk carbonates, we would anticipate a pH-associated positive δ^7 Li excursion (LIE) of ~0.9‰ for the PETM pH decrease (3, 30), which is opposite to the changes observed here, implying that the actual excursion in seawater would, if anything, have been larger than seen in our records.

Because three different carbonate sections from different locations reproduce similar values and temporal patterns (Fig. 2), based on both bulk carbonates (~95% coccoliths in these cores, where modern core-top studies also show no difference in δ' Li or Li/Ca in cores with different fractions of coccoliths versus foraminifera; fig. S6) (7) and separated foraminifera, we are confident that these records are reliably recording paleo-seawater δ^7 Li values. When compared to the two ODP bulk carbonate sections, the slightly higher absolute δ^7 Li values recorded by the foraminifera at site 1210 are consistent with a slightly lower isotopic fractionation factor in foraminifera compared to bulk carbonate (29). Therefore, identical seawater values are reconstructed from all sites, with $\delta^7 \text{Li}_{\text{seawater}}$ 26.4 to 26.8% before the PETM, which agrees with the fractionationcorrected Cenozoic foraminiferal record (24). All sections indicate a ~3 to 4% negative LIE in seawater during the PETM (Fig. 2). While the long-term Cenozoic Li isotope record (24) is sparse near the PETM (average resolution of one data point every 1.5 Ma), it does include ~60-ka resolution between 59.9 and 62 Ma, with a variability of $\pm 1.2\%$. Notably, the PETM δ^7 Li perturbation of 3 to 4‰ stands out from relatively uniform data during the preceding several million years.

Shale sections

Shale sections, especially those with a high detrital content such as those analyzed here, should record more local Li isotope compositions, i.e., the signal originating from weathering of the continents (34, 35). The Fur shale section was deposited in an epicontinental sea, with heavily restricted access to the open ocean (Fig. 1). The Svalbard section was deposited in more open water, but this area of the Arctic was still limited to exchange with other oceans at this time. Detrital clays are associated with weathering processes at the scale of individual river basins that delivered the detrital material to continental shelves. Absolute δ^7 Li values are subject to a secondary mineral fractionation factor, with a global average Δ^7 Li of ~15‰, although precise mineralogy-specific fractionation factors are not yet well known (27, 36, 37). Detrital clays have been used as a local

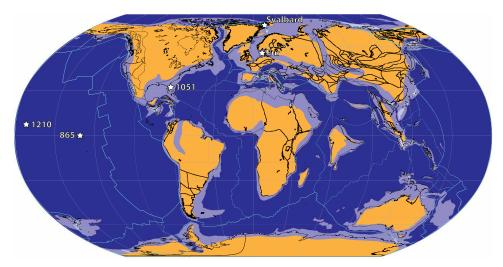


Fig. 1. Sample location map on a paleomap from the PETM. Sites 865, 1051, and 1210 refer to Ocean Drilling Program sites, from which we analyze carbonates. Svalbard and Fur are detrital shale sample sites. See the Supplementary Materials for sample details.

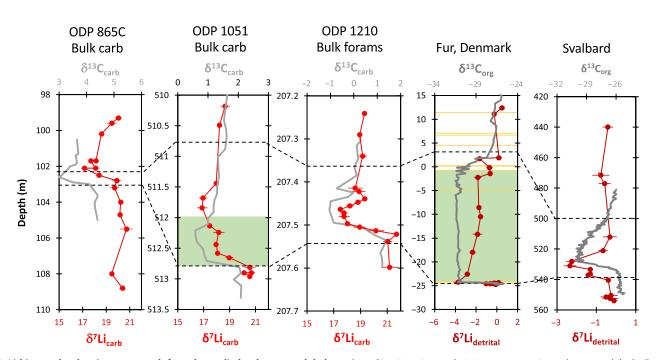


Fig. 2. Lithium and carbon isotope records from the studied carbonate and shale sections. Sites 865, 1051, and 1210 represent marine carbonates, while the Fur and Svalbard sections are shales (analyzed in bulk for Li isotopes). The dashed lines represent the onset and termination of the PETM. For the site 1051 and Fur sections, the green band is the duration of the reported enhanced organic matter burial (*79, 80*). For the Fur section, the yellow lines represent ash layers (*80*). The error bars on the Li isotope data represent the 2 SD precision on each analysis. External precision was ±0.4‰.

Li archive in several different paleo-settings (34, 35, 38), although the caveat is that the local Li signal recorded in clay minerals is likely to be diluted by previously formed clay minerals eroded from the continents. This means that any signal recorded in shales is likely to represent a minimum excursion. Nonetheless, the shale sections studied here also show a negative 2 to 3.5% LIE, similar to that seen in the carbonates in this study. In all shale and carbonate sections, the LIEs appear to start at the onset of the CIE (Fig. 2), and at Fur

also contemporaneously with the PETM sea-surface temperature increase (fig. S16) (39).

The δ^7 Li variability in shale sections could represent a change in river basin–scale water composition due to changes in weathering congruency or an indirect effect of a changing weathering regime or primary lithology via changing clay mineralogy (8, 19, 34, 35, 37, 38). In both sections, there is a PETM peak in kaolinite abundance that is interpreted to indicate enhanced erosion rates, transporting

previously formed clays from the continents to the oceans (fig. S16) (14, 17–19). However, there is no statistically significant correlation (P > 0.05, Spearman rank) between $\delta^7 \text{Li}$ and clay abundances (fig. S15) or between $\delta^7 \text{Li}$ and the chemical index of alteration (fig. S16) (19, 40). Therefore, the LIE was not simply caused by a change in clay mineralogy. Detrital osmium isotope ratios in the Svalbard section (40) also exhibit a different temporal pattern from the Li isotopes (fig. S17), which argues against a change in provenance as a cause of the $\delta^7 \text{Li}$ trend. These observations therefore suggest that the decrease in shale $\delta^7 \text{Li}$ at least partly represents a decrease in river catchment–scale water $\delta^7 \text{Li}$ compositions, indicating more congruent weathering.

Excursion timing

Our longest duration record is from site 865, which extends both ${\sim}450$ ka before and ${\sim}600$ ka after the CIE initiation (41). In the carbonate sections, the LIE appears to last considerably longer than the CIE, which reflects the long ocean residence time of Li. Two of the carbonate sections do not span a sufficient amount of time to show an LIE recovery. In contrast, at site 865, pre-excursion $\delta^7 \text{Li}$ values are reached again in the final two measured samples, ${\sim}500$ to 600 ka after the PETM initiation. This time scale is slightly shorter than the modern oceanic Li residence time for Li of ${\sim}1$ Ma. We note, however, that the Li residence time in seawater may have been shorter in the past, as suggested for both Li and Sr during Oceanic Anoxic Event 2 at ${\sim}94$ Ma (42), and discussed further below.

In contrast, in the shale sections, the LIE is shorter than the CIE, which provides a better indication for the duration of the weathering change, because Li isotope changes in detrital material are not buffered by the long oceanic Li residence time. Floodplain sediment transit could buffer the transmission of detrital weathering signals to sedimentary depocenters, although even for large floodplains in the present day, the transit time for fine-grained material is thought to be ~ 10 years to < 100 ka (43), so a detrital LIE response that is shorter than the 120- to 200-ka CIE is not surprising.

DISCUSSION

Our carbonate records suggest a pre-PETM seawater δ^7 Li value of \sim 26.6 ± 1.3% [where the uncertainty stems from uncertainty in the fractionation factor into carbonate (7)], in agreement with the longterm fractionation-corrected Cenozoic Li isotope record (24, 29), and a peak LIE δ' Li value of 23 to 24‰ during the PETM. While there is no known temperature effect on Li isotope fractionation during bulk calcite mineralization (6, 7, 30–32), there is a temperature effect on the fractionation factor imposed during Li uptake into secondary minerals (36). This fractionation would affect river water δ^7 Li (i.e., higher temperatures will cause river water δ^7 Li to be lower), as well as seawater δ^7 Li (i.e., during reverse weathering, higher temperatures will cause lower seawater δ^7 Li), independently from any change in chemical weathering. Combined, fractionation during weathering and reverse weathering give a temperature dependence of -0.25%/K for seawater Li (36). Thus, an overall 4° to 8°C continental warming (2) during the PETM would cause rivers to become 0.6 to 1.4% (average, ~0.9%) lighter and decrease the δ^7 Li of the overall ocean input by 0.5 to 1.2% (average, ~0.8%). Bottom ocean warming of 4° to 5°C (2, 44) would result in a muted fractionation between seawater and the clay Li sink, but this effect would be buffered by the ocean residence time. Overall, the warming would be expected to cause a δ^7 Li decrease of ~1 to 1.5‰ instantaneously in marine

carbonates (due to the riverine source composition) and 1.5 to 2% in marine carbonates overall. In detrital shales, the temperature effects from continental weathering and from the authigenic formation of secondary clays would approximately balance out. Therefore, the excursion exhibited by the shales is interpreted as a 2 to 3.5% decrease in $\delta^7 \text{Li}$ of the local catchment-scale solutions around Denmark and Svalbard. In contrast, of the ~3% LIE recorded in the marine carbonates, only ~1 to 1.5% likely represent an actual change in seawater $\delta^7 \text{Li}$ due to a shift in weathering, while the rest is interpreted to be a temperature-related effect. Together, we suggest that changes in silicate weathering are responsible for a shift in seawater $\delta^7 \text{Li}$ compositions from ~26% before the onset of the PETM to 24.5 to 25.0% during the PETM.

Modeling the Li isotope excursion

We model the seawater LIE using dynamic box models that have been used with varying complexity for modeling other time periods (34, 42, 45). As a starting point for modeling the seawater Li isotope evolution, we assume that the hydrothermal input can be constrained from mid-ocean ridge spreading rates, with the PETM hydrothermal input between 1.15× and 1.4× that of the present (46, 47). The maximum effect of this range in hydrothermal input on steady-state seawater $\delta^7 \text{Li}$ is 0.5%. For hydrothermal input to be the cause of the excursion would require a transient >2× to 3× increase in hydrothermal input (see the Supplementary Materials), which is unfeasible (40, 48). For the remaining models, we use an intermediate hydrothermal input of 1.25× present.

To model the isotope excursion, we use the silicate weathering outputs from two Earth System models that were previously run for the PETM: a GENIE EMIC model (3) and a LOSCAR box model (5) (Fig. 3 and the Supplementary Materials). Both provide a timeresolved output of seawater chemistry changes (which is what the Li isotope data are recording), as well as marine carbon isotope and PCO_2 (partial pressure of CO_2) values. The models differ in how they parameterize the silicate weathering response to climate warming. In cGENIE, weathering is controlled by the RoKGeM model, where the weathering rate is a function of both temperature and water-rock interaction time (reflected in continental runoff). In LOSCAR, the silicate weathering rate is parameterized directly as a function of Pco₂. The strength of the weathering feedback and the initial (steadystate) weathering flux are also controlled by the model (49, 50). This allowed initial testing of the feedback strength for the PETM in the original model (5, 9), effectively allowing parameterization of regolith thickness. Both models suggest an initial (steady-state) weathering flux similar to or slightly higher than the present day, which also agrees with modeled Cenozoic weathering patterns (36). Some interpretations of radiogenic isotope ratios in seawater have suggested that the global weathering flux was low before the PETM due to highly peneplained continents (47). Such a scenario is also tested here (see the Supplementary Materials), but it results in an insufficient control of riverine δ' Li on seawater δ' Li to be able to generate a seawater excursion of the observed magnitude.

The cGENIE model calculates a 60% increase in silicate weathering across the PETM, peaking at 50 ka after initiation (3). The LOSCAR model suggests a 55% increase, but peaking over a shorter time period of 10 ka (Fig. 3) (5). Both results are similar to estimates of increased weathering from both marine osmium and silicon isotope records (48, 51). Changes of this magnitude have been documented in both local and global modern rivers for a 3° to 4°C temperature increase

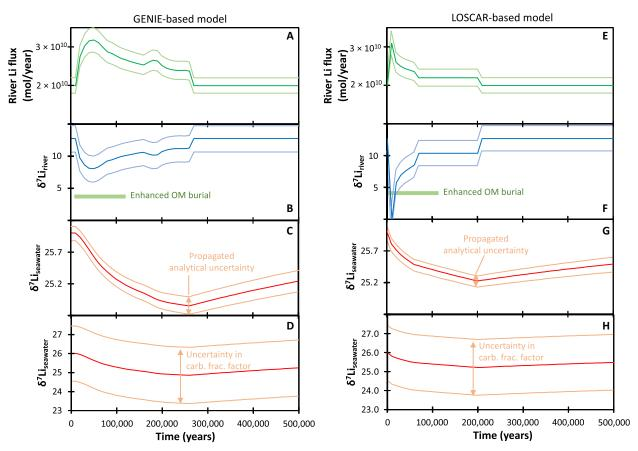


Fig. 3. Model inputs (river Li flux) and outputs (riverine δ^7 Li) required to cause a ~1% excursion in seawater. Different seawater δ^7 Li uncertainty bands are shown (C, D, G, H), based both on the uncertainty in the perturbed riverine δ^7 Li (B, F; effectively the analytical uncertainty on our measured data), and on the $\pm 1.5\%$ uncertainty in the carbonate fractionation factor in foraminifera (29). The uncertainty bands in the riverine δ^7 Li (B, F) show the uncertainty necessary to account for the variation in the carbonate fractionation factor. This is a maximum estimate in the uncertainty, as foraminifera assemblages were more constant in our samples (see the Supplementary Materials). The green bars in panels B and F indicate the period of elevated organic matter (OM) burial at site 1051 (79).

(20, 21, 52). An increase in chemical weathering at the PETM is also consistent with increased marine carbonate burial during the recovery period following the PETM (53).

Assuming that the global mean riverine δ^7 Li composition stayed constant during the PETM, a global weathering rate increase of ~50% would cause a 0.4% transient decrease in seawater δ'Li (Fig. 4), considerably smaller than the observed changes in our carbonate records. Driving a transient ~1% decrease in seawater δ^{7} Li (i.e., the minimum observed isotopic shift after accounting for the temperature-dependent isotope fractionation) requires an increase in the riverine Li flux of 55 to 60%, combined with a transient decrease in riverine δ' Li (Fig. 4). This behavior has also been invoked for oceanic anoxic events (42, 45) and may be a common feature of past warming intervals. Conceptually, a coupling between the rate of increase in the riverine Li flux and the rate of decrease in the Li isotope ratio makes sense given that clay formation will both decrease the riverine Li flux and increase its δ' Li, as observed in modern rivers (Fig. 5) (25). The cGENIE-based model can achieve the observed decrease in $\delta^7 \text{Li}_{SW}$ with a ~5% decrease in riverine $\delta^7 \text{Li}$, reaching its minimum after 50 ka (Fig. 3). In contrast, the LOSCARbased model achieves its weathering maximum after 10 ka, but

because of this shorter duration, requires a brief 12‰ decrease in river $\delta^7 \text{Li}$ (Fig. 3). This decrease would involve riverine $\delta^7 \text{Li}$ reaching the likely minimum possible value of rivers weathering primary silicates, equaling that of continental crust [~0‰ (54)], and yet still cannot cause more than a 0.8‰ seawater excursion. Uncertainty in the model's seawater $\delta^7 \text{Li}$ values is determined by analytical uncertainty in the measured carbonate $\delta^7 \text{Li}$ values (Fig. 3, C and G) and separately by the carbonate fractionation factor (Fig. 3, D and H) (7, 29). The latter larger uncertainty has been propagated backward to the riverine flux and $\delta^7 \text{Li}$ values (Fig. 3, A, B, E, and F).

In all cases, the initial downward limb of the PETM LIE is resolvable in both models and data, despite the long ocean residence time of Li, because the excursion is caused by Li inputs that increase the seawater Li concentration. The major effect of seawater buffering is to slow the Li isotope recovery after the perturbation (see fig. S9) (34, 42). Using a modern ocean residence time, seawater $\delta^7 \text{Li}$ would recover to within ~0.4 to 0.5‰ of pre-excursion values after ~600 ka (i.e., the apparent length of the LIE at site 865). This slight offset from pre-excursion values is within the analytical uncertainty on the carbonate data, and therefore, the data and model outputs are consistent (see fig. S9 for effects of changing residence times).

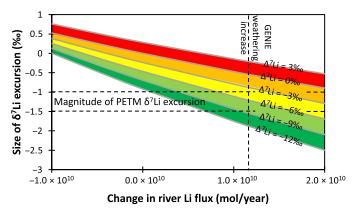


Fig. 4. Contour plot showing the change in riverine Li flux (x axis) and isotope ratio (contours) required to create a seawater Li isotope excursion of a given magnitude (y axis). The basic model parameters for this sensitivity study are those of our GENIE-based model (see text for details). The contours represent $\Delta^7 \text{Li}_{\text{during-pre}}$ (i.e., the change from before to during the PETM in rivers) such that a contour value of -12% is a decrease from 13% pre-PETM to 1% during the PETM, while +3% is an increase from 13% pre-PETM to 16% during the PETM. The horizontal dashed lines represent the observed magnitude of the Li isotope excursion that is attributable to weathering, while the vertical dashed line represents the weathering increase suggested by the GENIE model (3). The observed negative seawater LIE at the PETM can only be caused by both an increase in river flux and a decrease in river $\delta^7 \text{Li}$.

Changes in weathering regime across the PETM

The model results show that changes in weathering flux alone cannot explain the observed excursions in seawater δ^7 Li across the PETM, and substantial changes in the isotope ratio of the inputs to the oceans are also required. There are several obvious possible mechanisms for explaining such changes. One possibility is that erosion of Cretaceous laterites, which are thought to have been the source of abundant kaolinite in PETM sedimentary records (1), supplied a large amount of isotopically light clays to floodplains and the oceans. Dissolution of these clays would contribute isotopically light Li (i.e., the riverine δ^{7} Li becomes similar to the values observed in our detrital LIE), potentially driving the negative excursion. Unlike in modern rivers, where clay dissolution is accompanied by low Li fluxes (Fig. 5), in this case, Li fluxes from clay dissolution would have to have been high. Critically, for the clays to have affected seawater δ^7 Li during the PETM, they would have needed to dissolve or otherwise react in seawater to release their isotopically light Li. To cause the observed isotope excursion through dissolution of isotopically light clay, the cGENIE-derived model requires that dissolution increases by $>1.1\times$ (fig. S12). If this material was laterite as suggested [5 to 10 μg/g Li (55)], then clay dissolution would need to have reached values of ~8 to 15 Gt/year. If, for the sake of argument, the source material were saprolite [\sim 15 to 50 µg/g Li (56, 57)], then ~2 to 6 Gt/year of clay would need to dissolve in the oceans. For comparison, the pre-anthropogenic sediment flux (i.e., before dissolution) to the oceans is estimated at ~20 Gt/year (26). Normalized to surface area, clays such as kaolinite and smectite have dissolution rates that are one to three orders of magnitude lower than primary minerals such as olivine or plagioclase [e.g., albite: ~10⁻¹¹ mol g s^{-1} (58, 59); olivine: $\sim 10^{-10^{1}}$ mol g^{-1} s^{-1} (60); kaolinite: $\sim 10^{-12}$ to $10^{-13} \text{ mol g}^{-1} \text{ s}^{-1} (61-63);$ montmorillonite: $\sim 10^{-12} \text{ mol g}^{-1} \text{ s}^{-1} (61, 64)].$ This would then suggest that the PETM clay supply to the oceans was considerably higher (potentially by an order of magnitude or

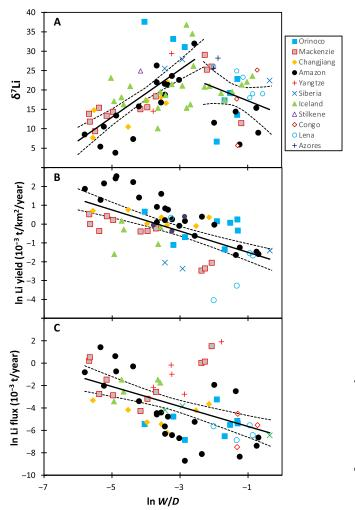


Fig. 5. Modern riverine Li isotope data. (See section S6 for references). (**A**) Shows riverine- δ^7 Li as a function of the natural logarithm of the weathering intensity (W/D). (**B**) Shows the natural logarithm of the weathering intensity versus the log of the Li yield and (**C**) shows the natural logarithm of the riverine Li flux as a function of the log of the weathering intensity. The solid lines are the regression lines, and the dashed lines represent the 95% confidence limits, which are also used to estimate uncertainty in Fig. 6. In (A), trends are shown separately for low-to medium-intensity and high-intensity weathering regimes (25). Combined, this figure suggests that an increase in Li flux (and Li yield) and a decrease in riverine δ^7 Li all imply lower weathering intensity (i.e., relatively higher erosion rates) (25).

more) than at the present day. While this is possible and cannot be discounted, given the sedimentation rate increases discussed below, we suggest that this would require a larger increase in the global erosion rate (river sediment flux) than the alternatives presented below.

An alternative explanation for the change in riverine $\delta^7 \text{Li}$ at the PETM, and one we consider more likely, is that weathering intensity and fluxes changed in response to the climatic perturbation during this event. In present-day rivers, weathering intensity, Li fluxes, and Li isotope ratios are related (Fig. 5) (8, 25), and mass balance suggests that similar relationships must have existed in the Cretaceous (42) and Hirnantian (34). Following the relationship seen in these rivers, coupled changes in riverine Li flux and $\delta^7 \text{Li}$ could result from an adjustment in the silicate weathering regime and intensity, i.e., the ratio of weathering rate to denudation rate (*W/D*), where denudation

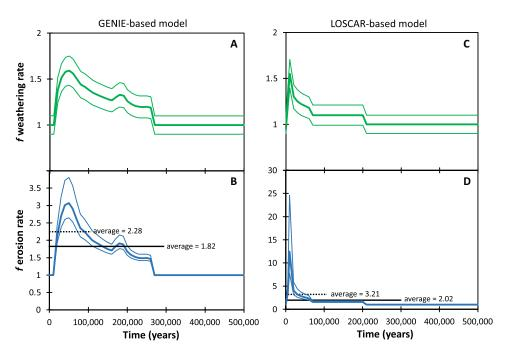


Fig. 6. Increase in silicate weathering rate, relative to pre-PETM values. Weathering rate estimates from the GENIE (A) and LOSCAR (C) models; the corresponding increases in erosion rates are shown in (B) and (D), respectively, based on those models and the modeled and modern riverine Li isotope ratios. The uncertainty in the erosion rate stems from the uncertainty in weathering rates in the model and the uncertainty in the modern riverine δ^7 Li versus W/D curve (Fig. 5). The dotted and thick black lines represent the averages for 100- and 300-ka intervals.

is the sum of the weathering and erosion rates. Presently, low riverine δ^{7} Li occurs either when W/D is very low [i.e., high erosion (sediment fluxes) relative to weathering rates] or when W/D is very high (i.e., supply-limited chemical weathering, where previously formed clays are redissolving) (Fig. 5). The latter situation is similar to the first scenario discussed above, in which clay dissolution was considered as a potential driver for the low riverine δ' Li at the PETM. However, if modern river trends are followed, the riverine Li flux and yield in a high W/D world would be up to two orders of magnitude lower than in a low W/D world (Fig. 5). Such a low Li flux to the oceans would lead to dominance of the hydrothermal input (considering the modern seawater mass balance, hydrothermal fluxes would then make up ~90% of the total inputs). In this case, seawater δ^7 Li would be difficult to perturb via weathering (23, 25, 65), and the observed excursion could not be replicated (Fig. 4 and the Supplementary Materials). We therefore consider a high W/D scenario (low $\delta^7 \text{Li}$ low flux) to be unlikely.

The more plausible explanation for the observed seawater LIE is a decrease in silicate weathering intensity to relatively low W/D values, whereby rock dissolution outpaces clay formation and dissolved δ^7 Li decreases as a result (25). Because weathering fluxes increased at the PETM [based on evidence from increases in clay in coastal sections (1), seawater Os isotope ratios (48), and Earth System models (3, 5)], a decrease in W/D would have required an even greater increase in erosion (sediment flux) rates than the weathering increase. This agrees with the modern global large river behavior, where increasing runoff causes erosion (sediment flux) rates to increase faster than silicate weathering rates (fig. S18) (20). Large increases in erosion rates are consistent with major local sedimentation rate increases observed in many global locations (1, 14, 66, 67), by over an order of magnitude in some cases, primarily due to fluvial incision as runoff

increased. While these increases are heterogeneous and cannot, on their own, be used to estimate global changes in erosion rates (68), local increases from pre-PETM rates are as high as ~19× increase [in California (69)] and are frequently on the order of a 4 to 8× increase [e.g., in Uzbekistan, Kazakhstan, Spain, Tunisia, and New Jersey; see summaries in (67, 69)].

On the basis of the best-fit trend from the modern global river data (Fig. 5 and the Supplementary Materials), we can estimate the increase in global erosion rates from pre-PETM to peak PETM needed to drive the inferred change in riverine δ' Li. On this basis, we calculate a $3.1^{+0.80}_{-0.42}$ times increase in erosion for the cGENIE model and a $12.5_{-4.7}^{+12.2}$ times increase for the LOSCAR model (Fig. 6). The uncertainty arises principally from the scatter in the modern river data (Fig. 5). For the LOSCAR model, the high erosion rate only persists for a very short period of time (<10,000 years), whereas during most of the CIE the erosion rates are slightly lower than in the cGENIE model. When averaged over 100 ka, the models generate increases in global erosion rate (i.e., the global riverine sediment flux) of 3.2× and 2.3×, respectively. The perturbation to the weathering regime lasts 200 to 300 ka, but this is largely determined by the Earth System models (3, 5), because the seawater Li reservoir buffers the signal recovery.

Overall, such large increases in erosion rates (which, per definition, includes the river sediment flux) appear surprising and beyond those likely to be forced by plausible changes in the mean annual precipitation. However, climate models for the PETM, based on our modern understanding of the link between warming and extreme precipitation (70), suggest marked changes in extreme precipitation events (67, 71, 72), which do strongly affect erosion. In modern systems, modeling studies suggest that erosion rates increase by 1.7 to 9.9% for every 1% increase in total rainfall, if rainfall amount and

intensity change together (73, 74). Observational studies report that modern local erosion rates increase by up to 15% for every 1% increase in winter rainfall (75). Geomorphic evidence from relatively early in the PETM suggests that water discharge increased by 1.4 to $14\times$ in Spain and that precipitation increased by at least $1.93\times(71)$. Climate models point to similar increases in other areas (76), with some models suggesting that the incidence of extreme precipitation increased by up to 70% during the PETM onset (67). Scaled to modern responses of erosion rate (sediment flux) to rainfall, these hydrological changes at the PETM could have increased erosion rates by up to 16× in Spain, in response to an approximate doubling of precipitation. In this region, PETM sedimentation rates were considerably lower than in other locations, implying that erosion rates may even have increased more elsewhere (1). These are local effects, and it is unlikely that globally averaged erosion rates increased by this magnitude, but they provide independent evidence for large changes in erosion and sedimentation. These records therefore suggest that at least the lower bounds of our calculated increases in erosion based on the Li isotope record are plausible for such an extreme climate perturbation as the PETM.

Sustaining increases in erosion rates over very long (Ma) time scales would require changes in the geodynamic forces controlling uplift, because over these long time scales the erosional system tends toward a steady state between uplift and erosion rates. However, the PETM reflects a clear disequilibrium state, in both climate and related surface processes such a fluvial incision. Our model results based on the Li isotope excursion suggest that erosional disequilibrium due to fluvial incision, whether of primary material or clays, persisted for several hundreds of thousand years. Independent models of the non–steady-state responses of erosion (riverine sediment flux) rates to changes in rainfall suggest that erosion perturbations can persist on time scales of 10^5 to 10^6 years (77), implying that the transient response of erosion rates to hydrological changes at the PETM could persist for long enough to explain the seawater Li isotope record.

In our Li isotope model results, weathering and erosion rates peak at between 10 and 50 ka after initiation of the perturbation. These time scales are longer than the estimated 1- to 5-ka (LOSCAR) and ~10-ka (cGENIE) time scale of peak CO2 release, reflecting the relatively long time scale over which weathering regulates the carbon cycle and $P_{\rm CO2}$ levels. In comparison, the climate perturbation at the Cenomanian-Turonian boundary (Ocean Anoxic Event 2) required a silicate weathering increase of ~1.5 to 2.5× for ~300 to 500 ka combined with a decrease in riverine $\delta^7 {\rm Li}$ of ~12‰ (42). Hence, it is perhaps not surprising that the comparable warming of the PETM could lead to a decrease in riverine $\delta^7 {\rm Li}$ of a similar magnitude.

In modern rivers, chemical weathering and physical erosion rates covary (20, 52, 78), and therefore, an increase in weathering would be expected to be accompanied by an increase in both nutrient input and erosion during the PETM would increase CO₂ sequestration by marine carbonate precipitation and burial (3, 53), but would also deliver more dissolved nutrients to the coastal oceans, potentially enhancing the PETM were different in coastal systems compared to the open ocean. Coastal regions experienced an increase in productivity, while records from the open ocean reflect increased oligotrophy due to enhanced surface water stratification in response to warming. At site 1051, the peaks of local organic carbon burial [as determined

from barium accumulation rates (79)] and modeled global erosion rates coincide (fig. S19). We also note that changes in Si isotope ratios from the same site can also be partially explained by a similar increase in weathering rates as modeled here, combined with a decrease in riverine δ^{30} Si (51), and exhibit a minimum close to the time of maximum erosion and weathering predicted by our model. The Si isotope data also require an increase in organic carbon burial. This observation supports the idea that clay particles and reactive iron delivered to the coastal oceans by erosion may have played a critical role in enhancing organic carbon burial rates, further sequestering CO₂ and promoting climatic recovery (10, 11).

Overall, therefore, the lithium isotope data suggest that the PETM warming caused a rapid acceleration of the hydrological cycle (including extreme precipitation events), which caused both an increase in silicate weathering and a marked increase in global sediment erosion rates. This, in turn, promoted not only CO₂ drawdown via carbonate burial but also organic carbon formation and burial, thus shifting the carbon sequestration pathway, as well as enhancing carbon sequestration rates.

METHODS

The carbonates were analyzed for Li isotope ratios (δ^7 Li) using several different methods. At sites 865 and 1051, bulk carbonates were analyzed using a weak leach of 1 M Na acetate buffered to pH 5 with acetic acid (34, 42). For site 1210, the sediment was sieved, bulk foraminifera were picked out, and two leaching methods were tested: One was identical to the leaching method described above for bulk carbonates, while the other was a traditional foraminifera cleaning method. The latter involved cracking the tests under glass slides and repeatedly ultrasonicating with deionized water and methanol to remove clay particles. These two cleaning methods yield the same Li isotope results (table S1).

In all cases, the leachates were analyzed by quadrupole inductively coupled plasma mass spectrometry (ICP-MS) to determine elemental ratios such as not only Li/Ca, Mg/Ca, and Sr/Ca but also Al/Ca and Mn/Ca, to determine whether any silicate particles had been leached. The methods are described in detail elsewhere (7). Briefly, samples were matrix-matched to Ca (10 µg/ml) and calibrated against a set of synthetic multielement standards (which were also doped with Na to match the addition of Na acetate). Reference material JLs-1 was run as an unknown standard to assess accuracy and precision, which was within $\pm 7\%$ for all concentrations. If sample Al/Ca or Mn/Ca ratios appeared too high, samples were releached and Li isotopes were reanalyzed. The use of weaker leaches systematically reduced Al and Mn concentrations, suggesting that care must be taken when leaching carbonates for Li isotopes (7). The shale samples were dissolved by a standard method of concentrated HF-HNO₃-HClO₄, followed by steps of concentrated HNO₃ and 6 M HCl.

Samples were purified for Li with a two-column method, using AG 50W-X12 resin and dilute HCl as an eluent (34, 42). Purified samples from site 865C were analyzed at Oxford University, using a Nu Instruments HR-MC-ICP-MS (high-resolution multi collector ICP-MS) and normalizing to the NIST 8545 LSVEC standard. The long-term precision of this instrument is ±0.6% (2 SD) (42). All other samples were analyzed using a Nu Plasma 3 MC-ICP-MS at the LOGIC group at University College London by normalizing to IRMM-016 bracketing standards. All samples were renormalized to LSVEC, and the analytical uncertainty was propagated to account for this.

Using Nu Plasma 3 and an Aridus II desolvator, a signal intensity of ~130 pA on ^7Li for a solution of 5 ng/ml was achieved (using 10^{11} -ohm resistors and an uptake rate of ~100 µl/min). Therefore, for a solution of 0.5 ng/ml, signal intensity was still 13 pA, making it easily possible to analyze samples at this low concentration. The results of several different rock standards analyzed by this method have been reported previously (7), and seawater gives $\delta^7\text{Li} = 31.2 \pm 0.4\%$ (2 SD; n = 19). Of particular relevance for low-concentration carbonate samples is that seawater analyzed at concentrations of 0.5 ng/ml (n = 6) yields a long-term analytical uncertainty of $\pm 0.4\%$ (2 SD).

SUPPLEMENTARY MATERIALS

Supplementary material for this article is available at https://science.org/doi/10.1126/sciadv.abh4224

REFERENCES AND NOTES

- M. J. Carmichael, G. N. Inglis, M. P. S. Badger, B. D. A. Naafs, L. Behrooz, S. Remmelzwaal, F. M. Monteiro, M. Rohrssen, A. Farnsworth, H. L. Buss, A. J. Dickson, P. J. Valdes, D. J. Lunt, R. D. Pancost, Hydrological and associated biogeochemical consequences of rapid global warming during the Paleocene-Eocene Thermal Maximum. *Glob. Planet. Chang.* 157, 114–138 (2017).
- T. D. Jones, D. J. Lunt, D. N. Schmidt, A. Ridgwell, A. Sluijs, P. J. Valdes, M. Maslin, Climate model and proxy data constraints on ocean warming across the Paleocene–Eocene Thermal Maximum. *Earth Sci. Rev.* 125, 123–145 (2013).
- M. Gutjahr, A. Ridgwell, P. F. Sexton, E. Anagnostou, P. N. Pearson, H. Pälike, R. D. Norris, E. Thomas, G. L. Foster, Very large release of mostly volcanic carbon during the Palaeocene–Eocene Thermal Maximum. *Nature* 548, 573–577 (2017).
- G. J. Bowen, J. C. Zachos, Rapid carbon sequestration at the termination of the Palaeocene–Eocene Thermal Maximum. Nat. Geosci. 3, 866–869 (2010).
- N. Komar, R. E. Zeebe, Redox-controlled carbon and phosphorus burial: A mechanism for enhanced organic carbon sequestration during the PETM. Earth Planet. Sci. Lett. 479, 71–82 (2017).
- C. S. Marriott, G. M. Henderson, R. Crompton, M. Staubwasser, S. Shaw, Effect
 of mineralogy, salinity, and temperature on Li/Ca and Li isotope composition of calcium
 carbonate. Chem. Geol. 212, 5–15 (2004).
- P. A. E. Pogge von Strandmann, D. N. Schmidt, N. J. Planavsky, G. Wei, C. L. Todd, K. H. Baumann, Assessing bulk carbonates as archives for seawater Li isotope ratios. Chem. Geol. 530, 119338 (2019).
- 8. P. A. E. Pogge von Strandmann, S. A. Kasemann, J. B. Wimpenny, Lithium and lithium isotopes in Earth's surface cycles. *Elements* **16**, 253–258 (2020).
- N. Komar, R. E. Zeebe, Oceanic calcium changes from enhanced weathering during the Paleocene-Eocene thermal maximum: No effect on calcium-based proxies. *Paleoceanography* 26, PA3211 (2011).
- K. Lalonde, A. Mucci, A. Ouellet, Y. Gelinas, Preservation of organic matter in sediments promoted by iron. *Nature* 483, 198–200 (2012).
- M. J. Kennedy, T. Wagner, Clay mineral continental amplifier for marine carbon sequestration in a greenhouse ocean. Proc. Natl. Acad. Sci. U.S.A. 108, 9776–9781 (2011).
- T. Dunkley Jones, H. R. Manners, M. Hoggett, S. Kirtland Turner, T. Westerhold, M. J. Leng, R. D. Pancost, A. Ridgwell, L. Alegret, R. Duller, S. T. Grimes, Dynamics of sediment flux to a bathyal continental margin section through the Paleocene–Eocene Thermal Maximum. Clim. Past 14, 1035–1049 (2018).
- G. Ravizza, R. N. Norris, J. Blusztajn, M.-P. Aubry, An osmium isotope excursion associated with the late Paleocene Thermal Maximum: Evidence of intensified chemical weathering. *Paleoceanography* 16, 155–163 (2001).
- B. Z. Foreman, P. L. Heller, M. T. Clementz, Fluvial response to abrupt global warming at the Palaeocene/Eocene boundary. Nature 491, 92–95 (2012).
- L. Handley, A. O'Hollaran, P. N. Pearson, E. Hawkins, C. J. Nicholas, S. Schouten,

 K. McMillan, R. D. Pancost, Changes in the hydrological cycle in tropical East Africa during the Paleocene–Eocene Thermal Maximum. *Palaeogeogr. Palaeoclimatol. Palaeoecol.* 329–330, 10–21 (2012).
- A. Bornemann, R. D. Norris, J. A. Lyman, S. D'haenens, J. Groeneveld, U. Röhl, K. A. Farley, R. P. Speijer, Persistent environmental change after the Paleocene–Eocene Thermal Maximum in the eastern North Atlantic. Earth Planet. Sci. Lett. 394, 70–81 (2014).
- H. Dypvik, L. Riber, F. Burca, D. Rüther, D. Jargvoll, J. Nagy, M. Jochmann, The Paleocene–Eocene thermal maximum (PETM) in Svalbard—Clay mineral and geochemical signals. *Palaeogeogr. Palaeoclimatol. Palaeoecol.* 302, 156–169 (2011).
- C. M. John, N. R. Banerjee, F. J. Longstaffe, C. Sica, K. R. Law, J. C. Zachos, Clay assemblage and oxygen isotopic constraints on the weathering response to the Paleocene-Eocene thermal maximum, east coast of North America. *Geology* 40, 591–594 (2012).

- E. W. Stokke, M. T. Jones, L. Riber, H. Haflidason, I. Midtkandal, B. P. Schultz, H. H. Svensen, Rapid and sustained environmental responses to global warming: The Paleocene–Eocene Thermal Maximum in the eastern North Sea. Clim. Past Discuss. (2020).
- J. Gaillardet, B. Dupre, P. Louvat, C. J. Allegre, Global silicate weathering and CO₂ consumption rates deduced from the chemistry of large rivers. Chem. Geol. 159, 3–30 (1999)
- A. J. West, A. Galy, M. Bickle, Tectonic and climatic controls on silicate weathering. Earth Planet. Sci. Lett. 235, 211–228 (2005).
- M. J. Murphy, D. Porcelli, P. A. E. Pogge von Strandmann, C. A. Hirst, L. Kutscher, J. A. Katchinoff, C. M. Mörth, T. Maximov, P. S. Andersson, Tracing silicate weathering processes in the permafrost-dominated Lena River watershed using lithium isotopes. *Geochim. Cosmochim. Acta* 245, 154–171 (2019).
- P. A. E. Pogge von Strandmann, P. J. Frings, M. J. Murphy, Lithium isotope behaviour during weathering in the Ganges Alluvial Plain. *Geochim. Cosmochim. Acta* 198, 17–31 (2017).
- S. Misra, P. N. Froelich, Lithium isotope history of cenozoic seawater: Changes in silicate weathering and reverse weathering. Science 335, 818–823 (2012).
- M. Dellinger, J. Gaillardet, J. Bouchez, D. Calmels, P. Louvat, A. Dosseto, C. Gorge,
 L. Alanoca, L. Maurice, Riverine Li isotope fractionation in the Amazon River basin controlled by the weathering regimes. *Geochim. Cosmochim. Acta* 164, 71–93 (2015).
- J. D. Milliman, J. P. M. Syvitski, Geomorphic/tectonic control of sediment discharge to the ocean: The importance of small mountainous rivers. J. Geol. 100, 525–544 (1992).
- E. C. Hathorne, R. H. James, Temporal record of lithium in seawater: A tracer for silicate weathering? Earth Planet. Sci. Lett. 246, 393–406 (2006).
- D. Vance, D. A. H. Teagle, G. L. Foster, Variable quaternary chemical weathering fluxes and imbalances in marine geochemical budgets. *Nature* 458, 493–496 (2009).
- M. Dellinger, D. S. Hardisty, N. J. Planavsky, B. C. Gill, B. Kalderon-Asael, D. Asael, T. Croissant, P. K. Swart, A. J. West, The effects of diagenesis on lithium isotope ratios of shallow marine carbonates. *Am. J. Sci.* 320, 150–184 (2020).
- J. Roberts, K. Kaczmarek, G. Langer, L. C. Skinner, J. Bijma, H. Bradbury, A. V. Turchyn, F. Lamy, S. Misra, Lithium isotopic composition of benthic foraminifera: A new proxy for paleo-pH reconstruction. *Geochim. Cosmochim. Acta* 236, 336–350 (2018).
- N. Vigier, C. Rollion-Bard, Y. Levenson, J. Erez, Lithium isotopes in foraminifera shells as a novel proxy for the ocean dissolved inorganic carbon (DIC). Compt. Rendus Geosci. 347, 43–51 (2015).
- C. C. Day, P. A. E. Pogge von Strandmann, A. J. Mason, Lithium isotopes and partition coefficients in inorganic carbonates: Proxy calibration for weathering reconstruction. *Geochim. Cosmochim. Acta* 305, 243–262 (2021).
- S. Misra, P. N. Froelich, Measurement of lithium isotope ratios by quadrupole-ICP-MS: Application to seawater and natural carbonates. J. Anal. At. Spectrom. 24, 1524–1533 (2009).
- P. A. E. Pogge von Strandmann, A. Desrochers, M. J. Murphy, A. J. Finlay, D. Selby,
 T. M. Lenton, Global climate stabilisation by chemical weathering during the Hirnantian glaciation. *Geochem. Perspect. Lett.* 3, 230–237 (2017).
- L. Bastian, M. Revel, G. Bayon, A. Dufour, N. Vigier, Abrupt response of chemical weathering to Late Quaternary hydroclimate changes in northeast Africa. Sci. Rep. 7, 44231 (2017).
- G. Li, A. J. West, Evolution of Cenozoic seawater lithium isotopes: Coupling of global denudation regime and shifting seawater sinks. *Earth Planet. Sci. Lett.* 401, 284–293 (2014).
- R. S. Hindshaw, R. Tosca, T. L. Goût, I. Farnan, N. J. Tosca, E. T. Tipper, Experimental constraints on Li isotope fractionation during clay formation. *Geochim. Cosmochim. Acta* 250, 219–237 (2019).
- S. Li, R. M. Gaschnig, R. L. Rudnick, Insights into chemical weathering of the upper continental crust from the geochemistry of ancient glacial diamictites. *Geochim. Cosmochim. Acta* 176, 96–117 (2016).
- E. W. Stokke, M. T. Jones, J. E. Tierney, H. H. Svensen, J. H. Whiteside, Temperature changes across the Paleocene-Eocene Thermal Maximum—A new high-resolution TEX86 temperature record from the Eastern North Sea Basin. *Earth Planet. Sci. Lett.* 544, 116388 (2020)
- R. Wieczorek, M. S. Fantle, L. R. Kump, G. Ravizza, Geochemical evidence for volcanic activity prior to and enhanced terrestrial weathering during the Paleocene Eocene Thermal Maximum. *Geochim. Cosmochim. Acta* 119, 391–410 (2013).
- C. J. Hollis, T. D. Jones, E. Anagnostou, P. K. Bijl, M. J. Cramwinckel, Y. Cui, G. R. Dickens, K. M. Edgar, Y. Eley, D. Evans, G. L. Foster, J. Frieling, G. N. Inglis, E. M. Kennedy, R. Kozdon, V. Lauretano, C. H. Lear, K. Littler, L. Lourens, A. N. Meckler, B. D. A. Naafs, H. Pälike, R. D. Pancost, P. N. Pearson, U. Röhl, D. L. Royer, U. Salzmann, B. A. Schubert, H. Seebeck, A. Sluijs, R. P. Speijer, P. Stassen, J. Tierney, A. Tripati, B. Wade, T. Westerhold, C. Witkowski, J. C. Zachos, Y. G. Zhang, M. Huber, D. J. Lunt, The DeepMIP contribution to PMIP4: Methodologies for selection, compilation and analysis of latest Paleocene and early Eocene climate proxy data, incorporating version 0.1 of the DeepMIP database. *Geosci. Model Dev.* 12, 3149–3206 (2019).

SCIENCE ADVANCES | RESEARCH ARTICLE

- P. A. E. Pogge von Strandmann, H. C. Jenkyns, R. G. Woodfine, Lithium isotope evidence for enhanced weathering during Oceanic Anoxic Event 2. Nat. Geosci. 6, 668–672 (2013).
- J. Pizzuto, J. Keeler, K. Skalak, D. Karwan, Storage filters upland suspended sediment signals delivered from watersheds. Geology 45, 151–154 (2017).
- A. Tripati, H. Elderfield, Deep-sea temperature and circulation changes at the Paleocene-Eocene Thermal Maximum. Science 308, 1894–1898 (2005).
- M. Lechler, P. A. E. Pogge von Strandmann, H. C. Jenkyns, G. Prosser, M. Parente, Lithium-isotope evidence for enhanced silicate weathering during OAE 1a (Early Aptian Selli event). Earth Planet. Sci. Lett. 432, 210–222 (2015).
- N. Coltice, M. Seton, T. Rolf, R. D. Mueller, P. J. Tackley, Convergence of tectonic reconstructions and mantle convection models for significant fluctuations in seafloor spreading. *Earth Planet. Sci. Lett.* 383, 92–100 (2013).
- G. Li, H. Elderfield, Evolution of carbon cycle over the past 100 million years. Geochim. Cosmochim. Acta 103, 11–25 (2013).
- A. J. Dickson, A. S. Cohen, A. L. Coe, M. Davies, E. A. Shcherbinina, Y. O. Gavrilov, Evidence for weathering and volcanism during the PETM from Arctic Ocean and Peri-Tethys osmium isotope records. *Palaeogeogr. Palaeoclimatol. Palaeoecol.* 438, 300–307 (2015).
- R. E. Zeebe, LOSCAR: Long-term Ocean-atmosphere-Sediment CArbon cycle Reservoir Model v2.0.4. Geosci. Model Dev. 5, 149–166 (2012).
- J. Uchikawa, R. E. Zeebe, Influence of terrestrial weathering on ocean acidification and the next glacial inception. *Geophys. Res. Lett.* 35, L23608 (2008).
- G. Fontorbe, P. J. Frings, C. L. De la Rocha, K. R. Hendry, D. J. Conley, Constraints on earth system functioning at the paleocene-eocene thermal maximum from the marine silicon cycle. *Paleoceanogr. Paleoclimatol.* 35, e2020PA003873 (2020).
- S. R. Gislason, E. H. Oelkers, E. S. Eiriksdottir, M. I. Kardjilov, G. Gisladottir, B. Sigfusson,
 A. Snorrason, S. Elefsen, J. Hardardottir, P. Torssander, N. Oskarsson, Direct evidence of the feedback between climate and weathering. *Earth Planet. Sci. Lett.* 277, 213–222 (2009).
- D. E. Penman, S. K. Turner, P. F. Sexton, R. D. Norris, A. J. Dickson, S. Boulila, A. Ridgwell, R. E. Zeebe, J. C. Zachos, A. Cameron, T. Westerhold, U. Röhl, An abyssal carbonate compensation depth overshoot in the aftermath of the Palaeocene–Eocene Thermal Maximum. Nat. Geosci. 9, 575–580 (2016).
- L. Sauzéat, R. L. Rudnick, C. Chauvel, M. Garcon, M. Tang, New perspectives on the Li isotopic composition of the upper continental crust and its weathering signature. Earth Planet. Sci. Lett. 428, 181–192 (2015).
- B. Kisakurek, M. Widdowson, R. H. James, Behaviour of Li isotopes during continental weathering: The Bidar laterite profile, India. Chem. Geol. 212, 27–44 (2004).
- C. Clergue, M. Dellinger, H. L. Buss, J. Gaillardet, M. F. Benedetti, C. Dessert, Influence of atmospheric deposits and secondary minerals on Li isotopes budget in a highly weathered catchment, Guadeloupe (Lesser Antilles). Chem. Geol. 414, 28–41 (2015).
- J.-W. Zhang, Z. Q. Zhao, Y. N. Yan, L. F. Cui, Q. L. Wang, J. L. Meng, X. D. Li, C. Q. Liu, Lithium and its isotopes behavior during incipient weathering of granite in the eastern Tibetan Plateau, China. Chem. Geol. 559, 119969 (2021).
- S. Gudbrandsson, D. Wolff-Boenisch, S. R. Gislason, E. H. Oelkers, Experimental determination of plagioclase dissolution rates as a function of its composition and pH at 22°C. Geochim. Cosmochim. Acta 139, 154–172 (2014).
- K. Maher, C. I. Steefel, A. F. White, D. A. Stonestrom, The role of reaction affinity and secondary minerals in regulating chemical weathering rates at the Santa Cruz Soil Chronosequence, California. *Geochim. Cosmochim. Acta* 73, 2804–2831 (2009).
- E. H. Oelkers, J. Declerqc, G. D. Saldi, S. R. Gislason, J. Schott, Olivine dissolution rates: A critical review. Chem. Geol. 500, 1–19 (2018).
- N. C. M. Marty, F. Claret, A. Lassin, J. Tremosa, P. Blanc, B. Madé, E. Giffaut, B. Cochepin, C. Tournassat, A database of dissolution and precipitation rates for clay-rocks minerals. *Appl. Geochem.* 55, 108–118 (2015).
- L. Yang, C. I. Steefel, Kaolinite dissolution and precipitation kinetics at 22°C and pH 4. Geochim. Cosmochim. Acta 72, 99–116 (2008).
- N. Vdovic, I. Jurina, S. D. Skapin, I. Sondi, The surface properties of clay minerals modified by intensive dry milling—Revisited. *Appl. Clay Sci.* 48, 575–580 (2010).
- F. Macht, K. Eusterhues, G. J. Pronk, K. U. Totsche, Specific surface area of clay minerals: Comparison between atomic force microscopy measurements and bulk-gas (N2) and -liquid (EGME) adsorption methods. *Appl. Clay Sci.* 53, 20–26 (2011).
- P. Maffre, Y. Godderis, N. Vigier, J.-S. Moquet, S. Carretier, Modelling the riverine δ7Li variability throughout the Amazon Basin. Chem. Geol. 532, 119336 (2020).
- G. J. Bowen, D. J. Beerling, P. L. Koch, J. C. Zachos, T. Quattlebaum, A humid climate state during the Palaeocene/Eocene thermal maximum. *Nature* 432, 495–499 (2004).
- M. J. Carmichael, R. D. Pancost, D. J. Lunt, Changes in the occurrence of extreme precipitation events at the Paleocene–Eocene thermal maximum. *Earth Planet. Sci. Lett.* 501, 24–36 (2018).
- P. M. Sadler, D. J. Jerolmack, in Strata and Time: Probing the Gaps in Our Understanding, D. G. Smith, R. J. Bailey, P. M. Burgess, A. J. Fraser, Eds. (Geological Society, 2015), vol. 404, pp. 69–99.
- C. M. John, S. M. Bohaty, J. C. Zachos, A. Sluijs, S. Gibbs, H. Brinkhuis, T. J. Bralower, North American continental margin records of the Paleocene-Eocene thermal maximum: Implications for global carbon and hydrological cycling. *Paleoceanography* 23 (2008).

- E. M. Fischer, J. Sedlacek, R. Knutti, Models agree on forced response pattern of precipitation and temperature extremes. *Geophys. Res. Lett.* 41, 8554–8562 (2014).
- C. Chen, L. Guerit, B. Z. Foreman, H. J. Hassenruck-Gudipati, T. Adatte, L. Honegger, M. Perret, A. Sluijs, S. Castelltort, Estimating regional flood discharge during Palaeocene-Eocene global warming. Sci. Rep. 8, 13391 (2018).
- V. Pujalte, J. I. Baceta, B. Schmidtz, A massive input of coarse-grained siliciclastics in the Pyrenean Basin during the PETM: The missing ingredient in a coeval abrupt change in hydrological regime. Clim. Past 11, 1653–1672 (2015).
- M. A. Nearing, V. Jetten, C. Baffaut, O. Cerdan, A. Couturier, M. Hernandez, Y. le Bissonnais, M. H. Nichols, J. P. Nunes, C. S. Renschler, V. Souchère, K. van Oost, Modeling response of soil erosion and runoff to changes in precipitation and cover. *Catena* 61, 131–154 (2005).
- F. F. Pruski, M. A. Nearing, Climate-induced changes in erosion during the 21st century for eight U. S. locations. Water Resour. Res. 38, 34-1–34-11 (2002).
- D. Favis-Mortlock, J. Boardman, Nonlinear responses of soil erosion to climate change: A modelling study on the UK South Downs. Catena 25, 365–387 (1995).
- A. Winguth, C. Shellito, C. Shields, C. Winguth, Climate response at the paleocene–Eocene thermal maximum to greenhouse gas forcing—A model study with CCSM3. J. Clim. 23, 2562–2584 (2010).
- J. J. Armitage, A. C. Whittaker, M. Zakari, B. Campforts, Numerical modelling of landscape and sediment flux response to precipitation rate change. *Earth Surf. Dyn.* 6, 77–99 (2018).
- S. R. Gíslason, E. Oelkers, A. Snorrason, Role of river-suspended material in the global carbon cycle. Geology 34, 49–52 (2006).
- Z. Ma, E. Gray, E. Thomas, B. Murphy, J. Zachos, A. Paytan, Carbon sequestration during the Palaeocene–Eocene Thermal Maximum by an efficient biological pump. *Nat. Geosci.* 7, 382–388 (2014).
- M. T. Jones, L. M. E. Percival, E. W. Stokke, J. Frieling, T. A. Mather, L. Riber, B. A. Schubert,
 B. Schultz, C. Tegner, S. Planke, H. H. Svensen, Mercury anomalies across the Palaeocene-Eocene Thermal Maximum. Clim. Past 15, 217–236 (2019).
- T. J. Bralower, J. C. Zachos, E. Thomas, M. Parrow, C. K. Paull, D. C. Kelly, I. P. Silva,
 W. V. Sliter, K. C. Lohmann, Late Paleocene to Eocene paleoceanography of the equatorial Pacific Ocean: Stable isotopes recorded at Ocean Drilling Program Site 865, Allison Guyot. *Paleoceanography* 10, 841–865 (1995).
- D. C. Kelly, T. J. Bralower, J. C. Zachos, I. P. Silva, E. Thomas, Rapid diversification of planktonic foraminifera in the tropical Pacific (ODP Site 865) during the late Paleocene thermal maximum. *Geology* 24, 423–426 (1996).
- A. K. Tripati, H. Elderfield, Abrupt hydrographic changes in the equatorial Pacific and subtropical Atlantic from foraminiferal Mg/Ca indicate greenhouse origin for the thermal maximum at the Paleocene-Eocene Boundary. Geochem. Geophys. Geosyst. 5, Q02006 (2004).
- S. Bains, R. M. Corfield, R. D. Norris, Mechanisms of climate warming at the end of the Paleocene. Science 285, 724–727 (1999).
- K. Takeda, K. Kaiho, Faunal turnovers in central Pacific benthic foraminifera during the Paleocene–Eocene thermal maximum. *Palaeogeogr. Palaeoclimatol. Palaeoecol.* 251, 175–197 (2007).
- K. Kaiho, K. Takeda, M. R. Petrizzo, J. C. Zachos, Anomalous shifts in tropical Pacific planktonic and benthic foraminiferal test size during the Paleocene-Eocene thermal maximum. *Palaeogeogr. Palaeoclimatol. Palaeoecol.* 237, 456–464 (2006).
- T. Westerhold, U. Röhl, I. Raffi, E. Fornaciari, S. Monechi, V. Reale, J. Bowles, H. F. Evans, Astronomical calibration of the Paleocene time. *Palaeogeogr. Palaeoclimatol. Palaeoecol.* 257, 377–403 (2008).
- Y. Cui, L. R. Kump, A. Ridgwell, Initial assessment of the carbon emission rate and climatic consequences during the end-Permian mass extinction. *Palaeogeogr. Palaeoclimatol. Palaeoecol.* 389, 128–136 (2013).
- M. T. Jones, L. E. Augland, G. E. Shephard, S. D. Burgess, G. T. Eliassen, M. M. Jochmann, B. Friis, D. A. Jerram, S. Planke, H. H. Svensen, Constraining shifts in North Atlantic plate motions during the Palaeocene by U-Pb dating of Svalbard tephra layers. Sci. Rep. 7, 6822 (2017).
- K. Piepjohn, W. von Gosen, F. Tessensohn, The Eurekan deformation in the Arctic: An outline. J. Geol. Soc. Lond. 173, 1007–1024 (2016).
- 91. K. Svennevig, P. Guarnieri, L. Stemmerik, Tectonic inversion in the Wandel Sea Basin: A new structural model of Kilen (eastern North Greenland). *Tectonics* **35**, 2896–2917 (2016).
- J. Nagy, D. Jargvoll, H. Dypvik, M. Jochmann, L. Riber, Environmental changes during the Paleocene-Eocene Thermal Maximum in Spitsbergen as reflected by benthic foraminifera. *Polar Res.* 32. 19737 (2013).
- A. J. Charles, D. J. Condon, I. C. Harding, H. Pälike, J. E. A. Marshall, Y. Cui, L. Kump, I. W. Croudace, Constraints on the numerical age of the Palaeocene-Eocene boundary. Geochem. Geophys. Geosyst. 12, Q0AA17 (2011).
- 94. R. W. O. B. Knox, J. H. A. Bosch, E. S. Rasmussen, C. Heilmann-Clausen, M. Hiss, I. R. De Lugt, J. Kasinski, C. King, A. Köthe, B. Slodkowska, G. Standke, N. Vandenberghe, in *Petroleum Geological Atlas of the Southern Permian Basin Area*, H. Dornenbaal, A. Stevenson, Eds. (EAGE Publications, 2010), pp. 211–223.

 R. W. B. Knox, Tectonic controls on sequence development in the Palaeocene and earliest Eocene of southeast England: Implications for North Sea stratigraphy. *Geol. Soc. Spec. Publ.* 103, 209–230 (1996).

SCIENCE ADVANCES | RESEARCH ARTICLE

- O. R. Clausen, O. B. Nielsen, M. Huuse, O. Michelsen, Geological indications for Palaeogene uplift in the eastern North Sea Basin. *Glob. Planet. Chang.* 24, 175–187 (2000)
- C. Heilmann-Clausen, O. B. Nielsen, F. Gersner, Lithostratigraphy and depositional environments in the Upper Paleocene and Eocene of Denmark. *Bull. Geol. Soc. Den.* 33, 287–323 (1985)
- A. G. Mitlehner, Palaeoenvironments in the North Sea Basin around the Paleocene-Eocene boundary: Evidence from diatoms and other siliceous microfossils. *Geol. Soc. Spec. Publ.* 101, 255–273 (1996).
- J. A. Boyden D. R. Müller, M. Gurnis, T. H. Torsvik, J. A. Clark, M. Turner, H. Ivey-Law,
 R. J. Watson, J. Cannon, in Geoinformatics: Cyberinfrastructure for the Solid Earth Sciences,
 G. R. Keller, C. Baru, Eds. (Cambridge Univ. Press, 2011), pp. 95–114.
- M. Gurnis, M. Turner, S. Zahirovic, L. DiCaprio, S. Spasojevic, R. D. Müller, J. Boyden, M. Seton, V. C. Manea, D. J. Bower, Plate Tectonic reconstructions with continuously closing plates. *Comput. Geosci.* 38, 35–42 (2012).
- 101. R. D. Müller, M. Seton, S. Zahirovic, S. E. Williams, K. J. Matthews, N. M. Wright, G. E. Shephard, K. T. Maloney, N. Barnett-Moore, M. Hosseinpour, D. J. Bower, J. Cannon, Ocean basin evolution and global-scale plate reorganization events since pangea breakup. *Annu. Rev. Earth Planet. Sci.* 44, 107–138 (2016).
- P. Wessel, W. Smith, R. Scharroo, J. Luis, F. Wobbe, Generic mapping tools: Improved version released. EOS Trans. Am. Geophys. Union 94, 409–410 (2013).
- J. Golonka, Phanerozoic paleoenvironment and paleolithofacies maps: Cenozoic. Geol./ Akad. Gór.-Hut. Im Stanisława Staszica W Krakowie 35, 507–587 (2009).
- 104. C. S. Marriott, G. M. Henderson, N. S. Belshaw, A. W. Tudhope, Temperature dependence of δ⁷Li, δ⁴⁴Ca and Li/Ca during growth of calcium carbonate. *Earth Planet. Sci. Lett.* 222, 615–624 (2004)
- M. O. Clarkson, C. H. Stirling, H. C. Jenkyns, A. J. Dickson, D. Porcelli, C. M. Moy,
 P. A. E. Pogge von Strandmann, I. R. Cooke, T. M. Lenton, Uranium isotope evidence for two episodes of deoxygenation during Oceanic Anoxic Event 2. Proc. Natl. Acad. Sci. U.S.A. 115, 2918–2923 (2018)
- S. R. C. Remmerzwaal, S. Dixon, I. J. Parkinson, D. N. Schmidt, F. M. Monteiro, P. Sexton, M. A. Fehr, C. Peacock, Y. Donnadieu, R. H. James, Investigating ocean deoxygenation during the PETM through the Cr isotopic signature of foraminifera. *Paleoceanogr. Paleoclimatol.* 34, 917–929 (2019).
- 107. M. R. Petrizzo, The onset of the Paleocene–Eocene Thermal Maximum (PETM) at Sites 1209 and 1210 (Shatsky Rise, Pacific Ocean) as recorded by planktonic foraminifera. *Mar. Micropaleontol.* 63, 187–200 (2007).
- P. Stoffyn-Egli, F. T. Mackenzie, Mass balance of dissolved lithium in the oceans. Geochim. Cosmochim. Acta 48, 859–872 (1984).
- 109. P. A. E. Pogge von Strandmann, S. Opfergelt, Y.-J. Lai, B. Sigfússon, S. R. Gislason, K. W. Burton, Lithium, magnesium and silicon isotope behaviour accompanying weathering in a basaltic soil and pore water profile in Iceland. *Earth Planet. Sci. Lett.* 339–340, 11–23 (2012).
- P. A. E. Pogge von Strandmann, K. W. Burton, S. Opfergelt, E. S. Eiríksdóttir, M. J. Murphy,
 A. Einarsson, S. R. Gislason, The effect of hydrothermal spring weathering processes and primary productivity on lithium isotopes: Lake Myvatn, Iceland. Chem. Geol. 445, 4–13 (2016)
- E. Lemarchand, F. Chabaux, N. Vigier, R. Millot, M. C. Pierret, Lithium isotope systematics in a forested granitic catchment (Strengbach, Vosges Mountains, France). *Geochim. Cosmochim. Acta* 74, 4612–4628 (2010).
- B. Kisakürek, R. H. James, N. B. W. Harris, Li and δ⁷Li in Himalayan rivers: Proxies for silicate weathering? *Earth Planet. Sci. Lett.* 237, 387–401 (2005).
- R. Millot, N. Vigier, J. Gaillardet, Behaviour of lithium and its isotopes during weathering in the Mackenzie Basin, Canada. Geochim. Cosmochim. Acta 74, 3897–3912 (2010).
- 114. L.-F. Gou, Z. Jin, P. A. E. Pogge von Strandmann, G. Li, Y. X. Qu, J. Xiao, L. Deng, A. Galy, Li isotopes in the middle Yellow River: Seasonal variability, sources and fractionation. *Geochim. Cosmochim. Acta* 248, 88–108 (2019).
- T. Elliott, A. Thomas, A. Jeffcoate, Y. L. Niu, Lithium isotope evidence for subductionenriched mantle in the source of mid-ocean-ridge basalts. *Nature* 443, 565–568 (2006).
- Y. Huh, L. H. Chan, J. M. Edmond, Lithium isotopes as a probe of weathering processes: Orinoco River. Earth Planet. Sci. Lett. 194, 189–199 (2001).
- 117. P. A. E. Pogge von Strandmann, K. W. Burton, R. H. James, P. van Calsteren, S. R. Gíslason, F. Mokadem, Riverine behaviour of uranium and lithium isotopes in an actively glaciated basaltic terrain. *Earth Planet. Sci. Lett.* 251, 134–147 (2006).
- P. A. E. Pogge von Strandmann, G. M. Henderson, The Li isotope response to mountain uplift. Geology 43, 67–70 (2015).

- N. Vigier, A. Decarreau, R. Millot, J. Carignan, S. Petit, C. France-Lanord, Quantifying Li isotope fractionation during smectite formation and implications for the Li cycle. *Geochim. Cosmochim. Acta* 72, 780–792 (2008).
- J. Wimpenny, C. A. Colla, P. Yu, Q. Z. Yin, J. R. Rustad, W. H. Casey, Lithium isotope fractionation during uptake by gibbsite. *Geochim. Cosmochim. Acta* 168, 133–150 (2015).
- J. Wimpenny, S. R. Gíslason, R. H. James, A. Gannoun, P. A. E. Pogge von Strandmann,
 K. W. Burton, The behaviour of Li and Mg isotopes during primary phase dissolution and secondary mineral formation in basalt. *Geochim. Cosmochim. Acta* 74, 5259–5279 (2010).
- J. S. Pistiner, G. M. Henderson, Lithium-isotope fractionation during continental weathering processes. Earth Planet. Sci. Lett. 214, 327–339 (2003).
- L. H. Chan, J. M. Edmond, G. Thompson, K. Gillis, Lithium isotopic composition of submarine basalts: Implications for the lithium cycle in the oceans. *Earth Planet. Sci. Lett.* 108, 151–160 (1992).
- L. H. Chan, J. M. Gieskes, C. F. You, J. M. Edmond, Lithium isotope geochemistry of sediments and hydrothermal fluids of the Guaymas Basin, Gulk of California. *Geochim. Cosmochim. Acta* 58, 4443–4454 (1994).
- 125. C. V. Ullmann, H. J. Campbell, R. Frei, S. P. Hesselbo, P. A. E. Pogge von Strandmann, C. Korte, Partial diagenetic overprint of Late Jurassic belemnites from New Zealand: Implications for the preservation potential of δ7Li values in calcite fossils. *Geochim. Cosmochim. Acta* 120, 80–96 (2013).
- E. E. Angino, G. K. Billings, Lithium content of sea water by atomic absorption spectrometry. *Geochim. Cosmochim. Acta* 30, 153–158 (1966).
- J. D. Hem, Study and interpretation of the chemical characteristics of natural waters. U.S. Geol. Surv. Water Supply Pap. 2254 (1985).
- Y. Huh, L. H. Chan, L. Zhang, J. M. Edmond, Lithium and its isotopes in major world rivers: Implications for weathering and the oceanic budget. *Geochim. Cosmochim. Acta* 62, 2039–2051 (1998).
- Q.-L. Wang, B. Chetelat, Z. Q. Zhao, H. Ding, S. L. Li, B. L. Wang, J. Li, X. L. Liu, Behavior of lithium isotopes in the Changjiang River system: Sources effects and response to weathering and erosion. *Geochim. Cosmochim. Acta* 151, 117–132 (2015).
- N. Vigier, S. R. Gislason, K. W. Burton, R. Millot, F. Mokadem, The relationship between riverine lithium isotope composition and silicate weathering rates in Iceland. *Earth Planet.* Sci. Lett. 287, 434–441 (2009).
- S. Henchiri, C. Clergue, M. Dellinger, J. Gaillardet, P. Louvat, J. Bouchez, The influence of hydrothermal activity on the Li isotopic signature of rivers draining volcanic areas. *Proc. Earth Planet. Sci.* 10, 223–230 (2014).
- P. A. E. Pogge von Strandmann, K. W. Burton, R. H. James, P. van Calsteren, S. R. Gislason, Assessing the role of climate on uranium and lithium isotope behaviour in rivers draining a basaltic terrain. Chem. Geol. 270, 227–239 (2010).
- R. A. Berner, GEOCARB II; A revised model of atmospheric CO 2 over Phanerozoic time.
 Am. J. Sci. 294, 56–91 (1994).
- G. Colbourn, A. Ridgwell, T. M. Lenton, The Rock Geochemical Model (RokGeM) v0.9. Geosci. Model Dev. 6, 1543–1573 (2013).
- R. L. Rudnick, P. B. Tomascak, H. B. Njo, L. R. Gardner, Extreme lithium isotopic fractionation during continental weathering revealed in saprolites from South Carolina. *Chem. Geol.* 212, 45–57 (2004).

Acknowledgments: We thank A. Ridgwell and M. Gutjahr for providing the cGENIE model weathering data, as well as N. Komar and R. Zeebe for the LOSCAR weathering data. We thank D. Penman and S. Misra, as well as several anonymous reviewers, for helpful comments. The Ocean Drilling Programme is thanked for sample collection. Funding: This study, as well as P.A.E.P.v.S., M.J.M., D.J.W., and G.T., were funded by ERC Consolidator grant 682760 CONTROLPASTCO2. M.T.J. and E.W.S. are supported by the Research Council of Norway's Centres of Excellence funding scheme (project number 223272) and the Norway Unge Forskertalenter project "Ashlantic" (project number 263000). DNS acknowledges a Wolfson Merit award. Author contributions: Writing, analyses, modeling, and interpretation: P.P.A.E.v.S. Interpretation and editing: A.J.W. Samples, local data, interpretation, and editing: M.T.J., E.W.S., C.R.P., and D.N.S. Analyses, methods, and editing: M.J.M., G.T., and D.J.W. Competing interests: The authors declare that they have no competing interests. Data and materials availability: All data needed to evaluate the conclusions in the paper are present in

Submitted 8 March 2021 Accepted 24 August 2021 Published 15 October 2021 10.1126/sciady.abh4224

the paper and/or the Supplementary Materials.

Citation: P. A. E. Pogge von Strandmann, M. T. Jones, A. J. West, M. J. Murphy, E. W. Stokke, G. Tarbuck, D. J. Wilson, C. R. Pearce, D. N. Schmidt, Lithium isotope evidence for enhanced weathering and erosion during the Paleocene-Eocene Thermal Maximum. *Sci. Adv.* 7, eabh4224 (2021).

Downloaded from https://www.science.org at University of Southampton on February 23, 2023

Science Advances

Lithium isotope evidence for enhanced weathering and erosion during the Paleocene-Eocene Thermal Maximum

Philip A. E. Pogge von Strandmann, Morgan T. Jones, A. Joshua West, Melissa J. Murphy, Ella W. Stokke, Gary Tarbuck, David J. Wilson, Christopher R. Pearce, and Daniela N. Schmidt

Sci. Adv., **7** (42), eabh4224. DOI: 10.1126/sciadv.abh4224

View the article online

https://www.science.org/doi/10.1126/sciadv.abh4224

Permissions

https://www.science.org/help/reprints-and-permissions

Use of this article is subject to the Terms of service

to original U.S. Government Works. Distributed under a Creative Commons Attribution License 4.0 (CC BY).