


A geological interpretation of the nearshore area between Belfast Lough and Cushendun, Northern Ireland, utilising a newly acquired 2D seismic dataset to explore for salt layers for possible gas storage within man-made caverns.

Marine Geoscience Programme Commissioned Report CR/10/069 Volume 2

Commercial-in-Confidence





Geological Survey of Northern Ireland

BRITISH GEOLOGICAL SURVEY

MARINE GEOSCIENCE PROGRAMME COMMISSIONED REPORT CR/10/069 Commercial-in-Confidence

The National Grid and other Ordnance Survey data are used with the permission of the Controller of Her Majesty's Stationery Office. Licence No: 100017897/2010.

Keywords

Gas storage, salt caverns, Northern Ireland.

National Grid Reference

SW corner 999999,999999 Centre point 999999,999999 NE corner 999999,999999

Мар

Sheet 999, 1:99 000 scale, Map name

Front cover

Detail from newly acquired high resolution 2D seismic profile.

Bibliographical reference

QUINN, M.F., SMITH, K. and BULAT, J. 2010. A geological interpretation of the nearshore area between Belfast Lough and Cushendun, Northern Ireland, utilising a newly acquired 2D seismic dataset to explore for salt layers for possible gas storage within man-made caverns.. British Geological Survey Commissioned Report, CR/10/069. 70pp.

Copyright in materials derived from the British Geological Survey's work is owned by the Natural Environment Research Council (NERC) and/or the authority that commissioned the work. You may not copy or adapt this publication without first obtaining permission. Contact the BGS Intellectual Property Rights Section, British Geological Survey, Keyworth, e-mail ipr@bgs.ac.uk. You may quote extracts of a reasonable length without prior permission, provided a full acknowledgement is given of the source of the extract.

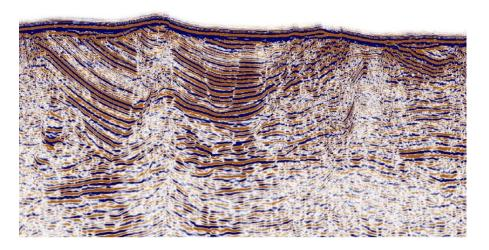
Maps and diagrams in this book use topography based on Ordnance Survey mapping.

NERC 2010. All rights reserved

A geological interpretation of the nearshore area between Belfast Lough and Cushendun, Northern Ireland, utilising a newly acquired 2D seismic dataset to explore for salt layers for possible gas storage within man-made caverns.

MF Quinn, K Smith and J Bulat

Contributors/editors H Johnson and D Reay **Volume 2**



British Geological Survey, Edinburgh 2010

BRITISH GEOLOGICAL SURVEY

The full range of our publications is available from BGS shops at Nottingham, Edinburgh, London and Cardiff (Welsh publications only) see contact details below or shop online at www.geologyshop.com

The London Information Office also maintains a reference collection of BGS publications, including maps, for consultation.

We publish an annual catalogue of our maps and other publications; this catalogue is available online or from any of the BGS shops.

The British Geological Survey carries out the geological survey of Great Britain and Northern Ireland (the latter as an agency service for the government of Northern Ireland), and of the surrounding continental shelf, as well as basic research projects. It also undertakes programmes of technical aid in geology in developing countries.

The British Geological Survey is a component body of the Natural Environment Research Council.

British Geological Survey offices

BGS Central Enquiries Desk

Tel 0115 936 3143 email enquiries@bgs.ac.uk

Kingsley Dunham Centre, Keyworth, Nottingham NG12 5GG

Tel 0115 936 3241 Fax 0115 936 3488 email sales@bgs.ac.uk

Murchison House, West Mains Road, Edinburgh EH9 3LA

Tel 0131 667 1000 Fax 0131 668 2683 email scotsales@bgs.ac.uk

Natural History Museum, Cromwell Road, London SW7 5BD

Tel 020 7589 4090 Fax 020 7584 8270 Tel 020 7942 5344/45 email bgslondon@bgs.ac.uk

Fax 0115 936 3276

Columbus House, Greenmeadow Springs, Tongwynlais, Cardiff CF15 7NE Tel 029 2052 1962 Fax 029 2052 1963

Maclean Building, Crowmarsh Gifford, Wallingford **OX10 8BB** Tel 01491 838800

Fax 01491 692345

Geological Survey of Northern Ireland, Colby House, Stranmillis Court, Belfast BT9 5BF Tel 028 9038 8462

Fax 028 9038 8461

www.bgs.ac.uk/gsni/

Parent Body

Natural Environment Research Council, Polaris House, North Star Avenue, Swindon SN2 1EU Tel 01793 411500 Fax 01793 411501 www.nerc.ac.uk

Website www.bgs.ac.uk Shop online at www.geologyshop.com

VOLUME 2

Enclosure 1. Location of study area showing new 2D dataset. Onshore boreholes are shown as red triangles.

Enclosure 2. Depth to Base Permian Variscan Unconformity in metres below mean sea level.

Enclosure 3. Depth to Top Magnesian Limestone Formation in metres below mean sea level.

Enclosure 4. Depth to White Brae Mudstone Formation halite in metres below mean sea level.

Enclosure 5. Examples of the quality of seismic profiles at the level of Top White Brae Mudstone Fm. halite unit in the area south-west of the Maidens Igneous Complex.

Enclosure 6. Thickness of White Brae Mudstone Formation halite in metres.

Enclosure 7. Depth to top Sherwood Sandstone Group in metres below mean sea level.

Enclosure 8. Depth to top Ballyboley Halite Member in metres below mean sea level.

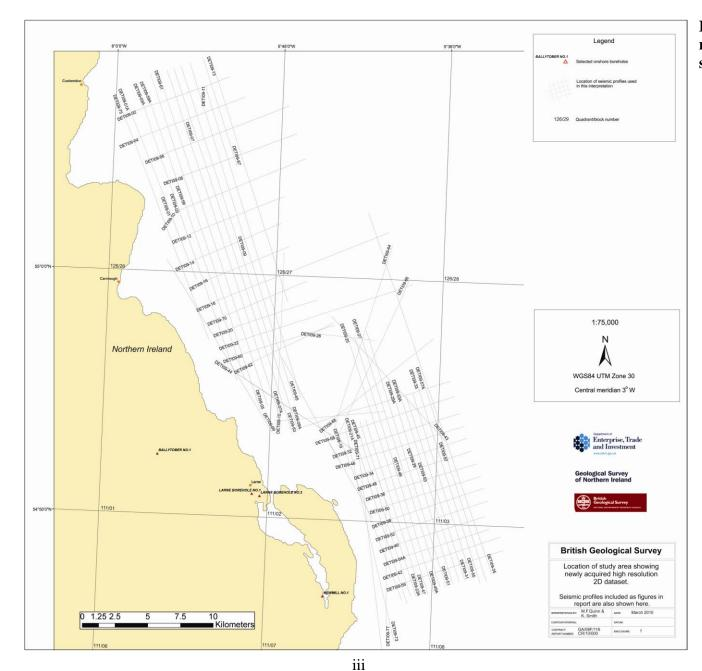
Enclosure 9. Depth to Carnduff Halite Member in metres below mean sea level.

Enclosure 10. Location 1, increased depositional thickness in eastern part of Larne sub-basin. White Brae Mudstone Fm. halite unit.

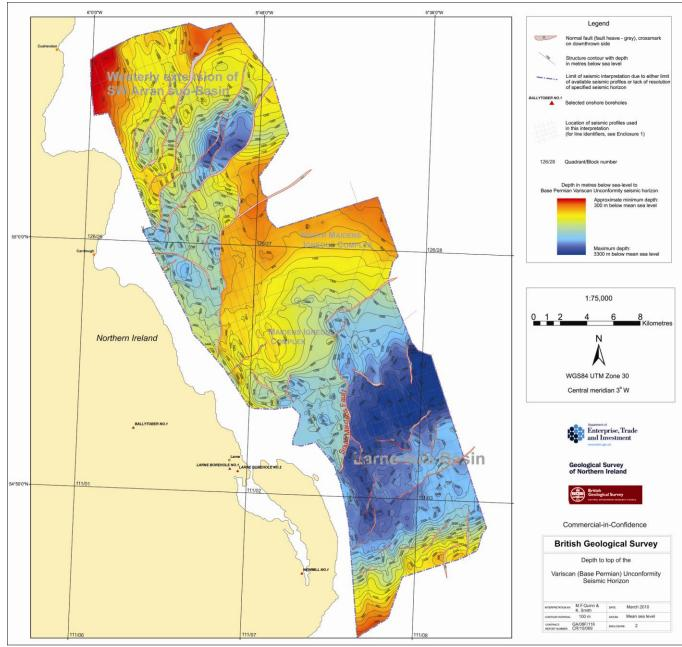
Enclosure 11. Location 2, on footwall at northern end of South Maidens Fault: Thickened salt within White Brae Mudstone Fm. halite unit.

Enclosure 12. Location 3, NNW-trending high in Block 111/02: Thickened salt within Mercia Mudstone Fm.

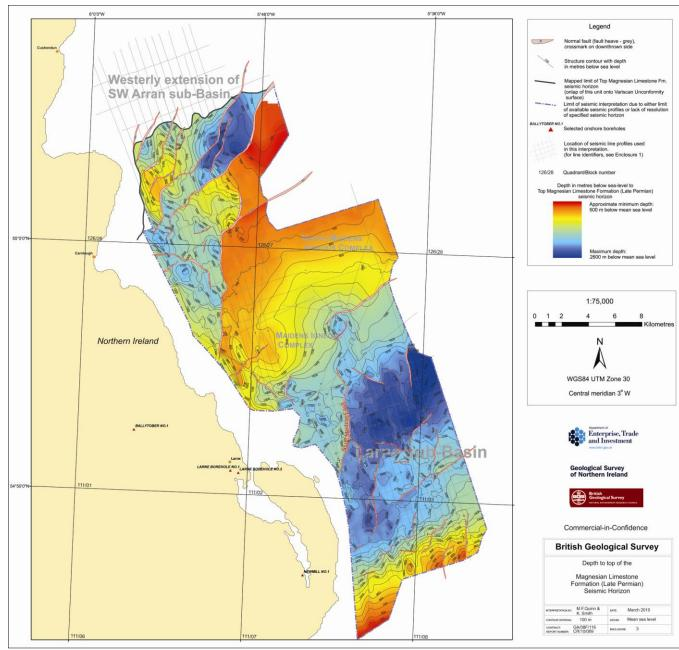
Enclosure 13. Location 4, curvilinear fault on southern edge of Larne sub-basin: Thickened salt within Mercia Mudstone Fm.



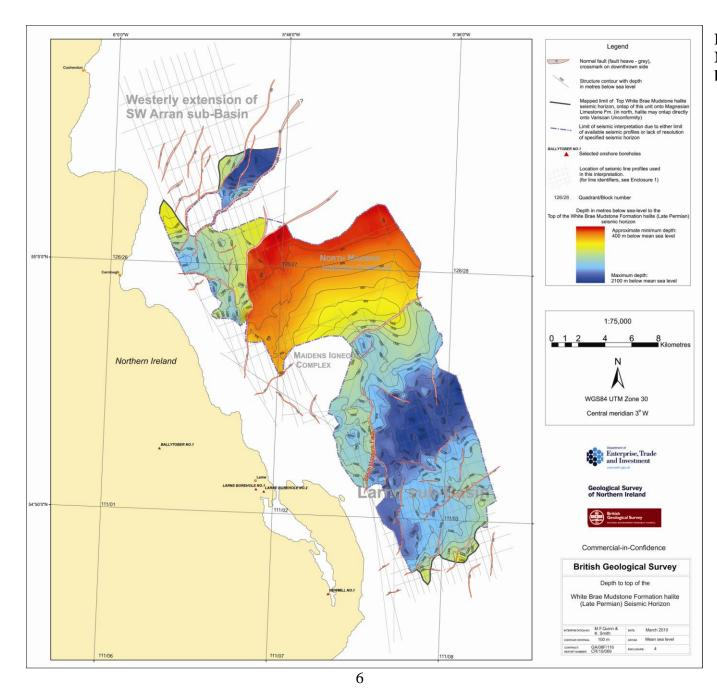
Enclosure 1. Location of study area showing new 2D dataset. Onshore boreholes are shown as red triangles.




Enclosure 2. Depth to Base Permian Variscan Unconformity in metres below mean sea level.



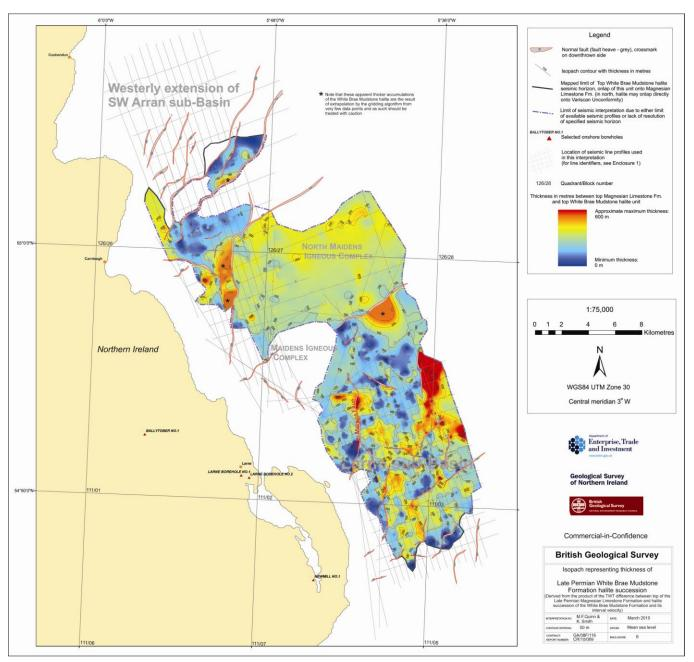
Enclosure 3. Depth to Top Magnesian Limestone Formation in metres below mean sea level.



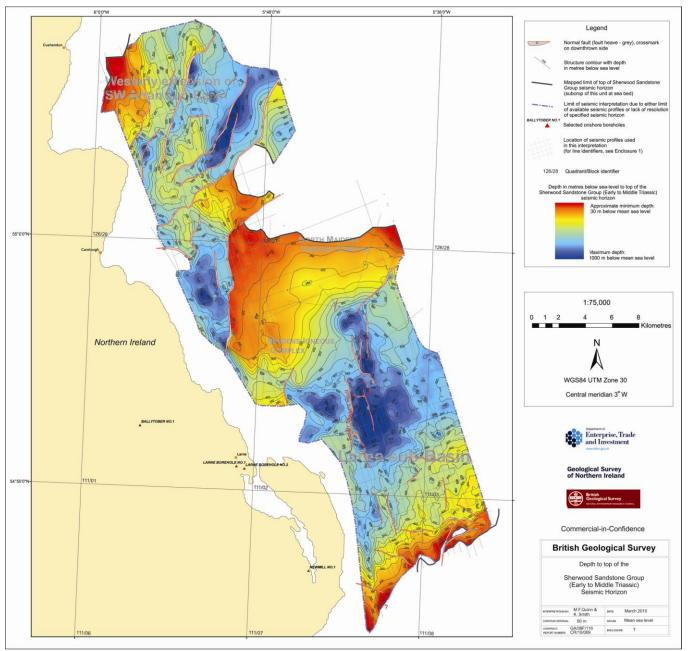
Enclosure 4. Depth to White Brae Mudstone Formation halite in metres below mean sea level.



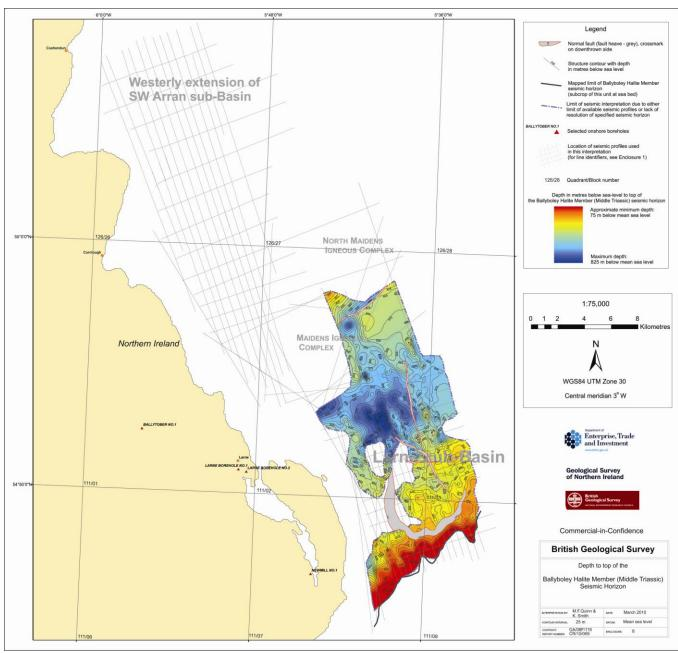
Enclosure 5. Examples of the quality of seismic profiles at the level of Top White Brae Mudstone Fm. halite unit in the area south-west of the Maidens Igneous Complex.



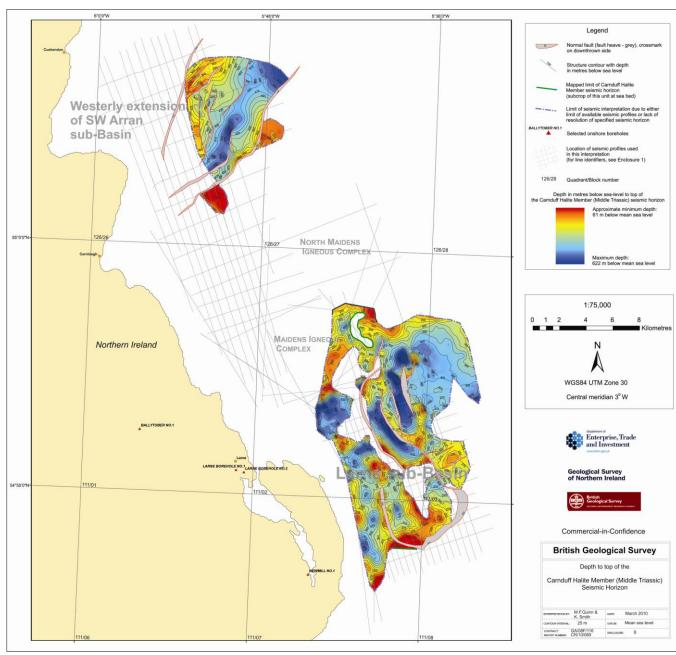
Enclosure 6. Thickness of White Brae Mudstone Formation halite in metres.




Enclosure 7. Depth to top Sherwood Sandstone Group in metres below mean sea level.




Enclosure 8. Depth to top Ballyboley Halite Member in metres below mean sea level.




Enclosure 9. Depth to Carnduff Halite Member in metres below mean sea level.



Enclosure 10. Location 1, increased depositional thickness in eastern part of Larne sub-basin. White Brae Mudstone Fm. halite unit.



Enclosure 11. Location 2, on footwall at northern end of South Maidens Fault: Thickened salt within White Brae Mudstone Fm. halite uni



Enclosure 12. Location 3, NNW-trending high in Block 111/02: Thickened salt within Mercia Mudstone Fm.

