REPORT



Hydrogeological typologies of the Indo-Gangetic basin alluvial aquifer, South Asia

H. C. Bonsor¹ • A. M. MacDonald¹ • K. M. Ahmed² • W. G. Burgess³ • M. Basharat⁴ • R. C. Calow⁵ • A. Dixit⁶ • S. S. D. Foster⁷ • K. Gopal⁸ • D. J. Lapworth⁹ • M. Moench¹⁰ • A. Mukherjee¹¹ • M. S. Rao⁸ • M. Shamsudduha¹² • L. Smith¹³ • R. G. Taylor¹⁴ • J. Tucker⁵ • F. van Steenbergen¹⁵ • S. K. Yadav⁶ • A. Zahid¹⁶

Received: 9 August 2016 / Accepted: 28 January 2017 / Published online: 23 February 2017 © The Author(s) 2017. This article is published with open access at Springerlink.com

Abstract The Indo-Gangetic aquifer is one of the world's most important transboundary water resources, and the most heavily exploited aquifer in the world. To better understand the aquifer system, typologies have been characterized for the aquifer, which integrate existing datasets across the Indo-Gangetic catchment basin at a transboundary scale for the first time, and provide an alternative conceptualization of this aquifer system. Traditionally considered and mapped as a single homogenous aquifer of comparable aquifer properties and groundwater resource at a transboundary scale, the typologies illuminate significant spatial differences in recharge, permeability, storage, and groundwater chemistry across the aquifer system at this transboundary scale. These changes are shown to be systematic, concurrent with large-scale changes in sedimentology of the Pleistocene and Holocene alluvial aquifer, climate, and recent irrigation practices. Seven typologies of the aquifer are presented, each having a distinct set of challenges and opportunities for groundwater development and a different resilience to abstraction and climate change. The seven typologies are: (1) the piedmont margin, (2) the Upper Indus and Upper-Mid Ganges, (3) the Lower Ganges and Mid Brahmaputra, (4) the fluvially influenced deltaic area of the Bengal Basin, (5) the Middle Indus and Upper Ganges, (6) the Lower Indus, and (7) the marine-influenced deltaic areas.

Keywords Indo-Gangetic basin aquifer · Aquifer properties · Groundwater resource · Groundwater quality · Recharge

H. C. Bonsor helnso@bgs.ac.uk

- ¹ British Geological Survey, Lyell Centre, Research Avenue South, Riccarton, Edinburgh EH14 4AS, UK
- ² Department of Geology, University of Dhaka, Dhaka 1000, Bangladesh
- ³ Department of Earth Sciences, University College London, Gower Street, London WC1E 6BT, UK
- ⁴ International Waterlogging and Salinity Research Institute (IWASRI), Water and Power Development Authority, Lahore, Pakistan
- ⁵ Overseas Development Institute, 203 Blackfriars Road, London SE1 8NJ, UK
- ⁶ Institute for Social and Environmental Transition-Nepal, Manasi Marga, Kathmandu Municipality-4, Chandol, Kathmandu, Nepal
- ⁷ Global Water Partnership, 25 Osberton Road, Summertown, Oxford UK OX2 7NU, UK

- ⁸ National Institute of Hydrology, Roorkee 247667, Uttarakhand, India
- ⁹ British Geological Survey, MacLean Building, Crowmarsh Gifford, Wallingford, Oxfordshire OX10 8BB, UK
- ¹⁰ Institute for Social and Environmental Transition-International, 948 North Street 7, Boulder, Colorado 80304, USA
- ¹¹ Department of Geology and Geophysics, Indian Institute of Technology, Kharagpur, India
- ¹² Institute for Risk and Disaster Reduction, University College London, Gower Street, London WC1E 6BT, UK
- ¹³ Filters for Families, 2844 Depew St., Wheat Ridge, Colorado 80214, USA
- ¹⁴ Department of Geography, University College London, Gower Street, London WC1E 6BT, UK
- ¹⁵ MetaMeta Research, Postelstraat 2, 5211 EA Hertogenbosch, The Netherlands
- ¹⁶ Ground Water Hydrology, Bangladesh Water Development Board, 72 Green Road, Dhaka, Bangladesh

Introduction

The Indo Gangetic Basin alluvial aquifer system (known as the IGB aquifer throughout the rest of this report) is one of the world's most important transboundary freshwater bodies (MacDonald et al. 2016). Groundwater abstracted from the alluvial aquifer system comprises approximately a quarter of the world's total groundwater abstraction (Wada et al. 2010; Siebert et al. 2007) and underpins the agricultural productivity of south Asia (Shah 2009). Formed from sediments which have been eroded from the Himalayas and redistributed by the Indus, Ganges and Brahmaputra rivers, across the Indo-Gangetic plain in Pakistan, northern India, southern Nepal and Bangladesh, the aquifer system (Fig. 1) is characterized in most parts by low topographic relief, unconsolidated alluvium and shallow depth to groundwater. Abstraction is widespread and prolific due to groundwater accessibility and low cost of development. The aquifer is often represented on hydrogeological maps as a single highly permeable homogenous aquifer (Struckmeier and Richts 2008; CGWB 2012; Mukherjee et al. 2015); however, in practice the aquifer system is highly variable with significant spatial variability in groundwater recharge, permeability, storage and water chemistry.

Differences in aquifer conditions control the response of groundwater systems to the pressures of abstraction and climate change (Foster and MacDonald 2014). In the IGB aquifer of today, the many challenges include groundwater depletion (Rodell et al. 2009; Tiwari et al. 2009); salinization of shallow groundwater (Quereshi et al. 2008); mobilization of natural occurring arsenic (DPHE and BGS 2001); and increasing nitrate concentrations (CGWB 2010). To continue to develop and use groundwater, while minimising undesirable impacts, will require a clear understanding of the IGB aquifer system. Recognition and characterization of different typologies across the aquifer forms an important part of this process.

Here, typologies have been developed for the transboundary IGB aquifer by assembling and systemising the large amount of disparate existing data and information for the aquifer. The typologies provide a new lens through which to view the aquifer system and delineate areas with distinct sets of challenges and opportunities for groundwater development. The seven typologies are presented, alongside descriptions of the major characteristics of each, and the implications for groundwater governance. New basin-wide maps developed in the process of delineating the typologies are also presented: alluvium geology, aquifer permeability and storage, groundwater chemistry and recharge processes.

Typologies have been used in Europe to govern groundwater in accordance with the European Water Framework Directive (Vincent et al. 2002; Moss et al. 2003; Borja 2004). Typologies are used to delineate areas of aquifer systems, or groundwater 'bodies' which require specific management practices according to the aquifer properties (UKTAG 2011). It is of particular relevance in the case of the IGB aquifer that typologies have proved useful at a variety of scales, from continental (e.g. Wendland et al 2008) to national (e.g. Ó Dochartaigh BE et al. 2015) and regional (e.g. Garduño et al. 2009; Raj 2011). Transboundary typologies can provide apolitical evidence to inform transboundary aquifer management (Struckmeier et al. 2006).

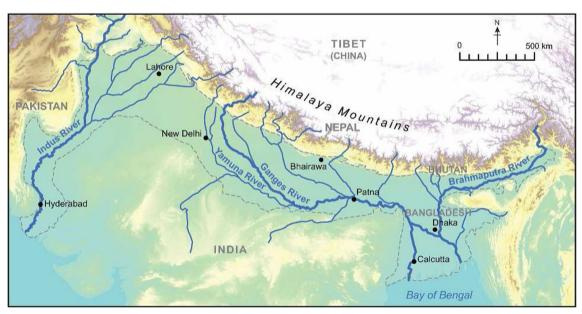
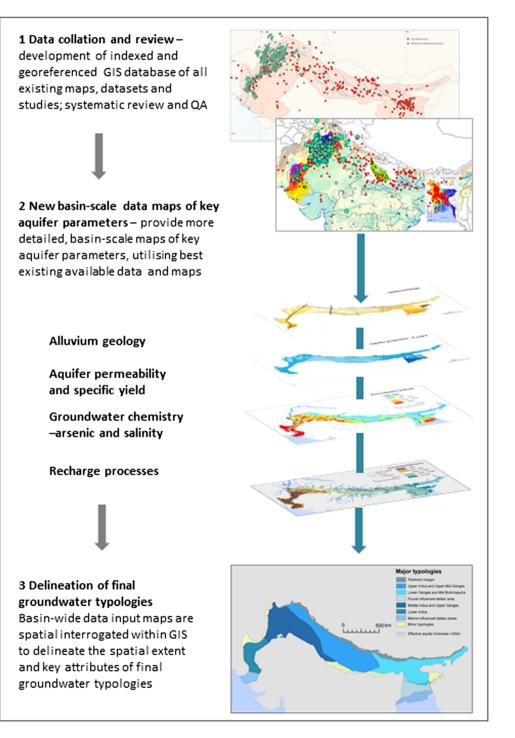


Fig. 1 Location map of the IGB aquifer (topography as background)

Methodology

The typologies were developed from the collation and integration of published studies and best-available national, regional and local-scale geological, sedimentological, hydrogeological, hydrochemical, hydrological and climatological datasets (Fig. 2). The work focused on the depths of the IGB aquifer in which groundwater exploitation is concentrated, which was taken to be the upper 200 m, except in the

Fig. 2 Framework and workflow through which the final typologies were developed. (*GIS* geographical information system; *QA* quality assurance)



Bengal Basin where the aquifer is exploited at depths up to 350 m. Over 500 studies were reviewed in total: 56 of these focused on geological information; 415 hydrogeological studies; and 42 relating to climate and hydrological studies. These data were amalgamated by systematic review. Associated datasets of a comparable quality were integrated to develop new transboundary maps of key hydrogeological properties: aquifer permeability, storage, recharge, and groundwater chemistry. These maps were used to delineate the framework

from which the final typologies were developed. The following section describes the systematic review process, the methods used to generate each of the basin-wide maps, and the final typologies in more detail.

Data review process

Data and studies included within the review were identified by two methods. Publically available data from published and grey literature studies were identified from a series of Boolean Internet searches. Over two thirds of the 523 studies reviewed were sourced by this method, providing the majority of the qualitative data reviewed on the IGB aquifer geology, sedimentology and hydrogeology. Quantitative hydrogeological datasets, particularly of any substantial time series or spatial extent, are not readily accessible for the region, although many exist; key datasets were identified and collated in a collaborative effort between regional research partners. Whilst forming a minority of the total number of studies reviewed, these quantitative datasets were an essential component of the review, and the collation of these data enabled hydrogeological properties of the IGB aquifer to be parameterized at a transboundary scale and at a greater quantitative resolution than previously possible.

All 523 studies, including the quantitative datasets, were indexed, georeferenced and stored in a Microsoft Access database. ArcGIS (10.1) was used to spatially interrogate the different types of information held within the database. Data were systematically reviewed to apply a confidence rank to the studies and the data contained. Such a review process was essential to ensure that the combined hydrogeological datasets and maps developed were based on data generated by comparably robust methods, scale and data quality, despite being of multiple third-party provenances. Key criteria used in assigning a confidence value were: (1) that the depth and aquifer unit for the study was well constrained; (2) the date was available for temporally dependent data (e.g. water levels, groundwater chemistry); (3) sufficient methodological description was available to assess the quality of the data; and (4) the methods used to generate the data were appropriate. Data which only partially satisfied these criteria were ranked to be of lower confidence. High-quality studies were used as the key inputs to develop and parameterize the new basin-wide maps of each aquifer parameter, and lower quality studies were used only in areas where there were few or no high-quality studies to use. The review process identified 80 key benchmark studies which provided the highest quality systematic regional data and these formed the key datasets for the typologies.

Development of new transboundary maps

Geological framework

Available regional and national geological maps, alongside the large number of published sedimentological studies, were used to develop a new geological map of the alluvium of the exploited IGB aquifer. This map provides higher-resolution information on the geological age and sedimentological characteristics of the alluvium of the effective aquifer across the IGB than previously available within transboundary geological maps of the aquifer system, which traditionally portray the aquifer alluvium as a single homogenous unit at this scale. Identifying this variability of the alluvium sedimentology at a transboundary scale provides a robust framework within which to consider changes in the hydrogeological properties of aquifer.

Existing available national and regional geology maps were used to develop the initial line work of the map, and were used to identify and demarcate the spatial extent of differing ages of alluvium across the aquifer. This line work was then validated and parameterized with information on modes of alluvium deposition, likely grain-size and sediment composition from the large amount of detailed information contained in the many high-quality georeferenced sedimentological studies across the IGB aquifer at local-scale. By combining these data, nine discrete units of alluvium characterized by key systematic changes in stratigraphy, were identified and mapped across the aquifer.

Variations in aquifer properties

Copious hydrogeological data are available at local-scales across the IGB aquifer. Over 400 hydrogeological studies and datasets were georeferenced and quantitative data used to identify spatial patterns in transmissivity, aquifer anisotropy and to develop a map of specific yield.

Spatial variations in transmissivity were mapped using a combination of primary data from pumping tests (mainly in Pakistan and India) and a review of local-scale hydrogeological studies and regional maps across the IGB aquifer. Values of transmissivity extracted from the studies were georeferenced and spatially interrogated in GIS. From this, broad areas of similar ranges in transmissivity were identified and delineated for both the Holocene and Pleistoceneaged alluvium. Due to the local-scale variability of the alluvium, areas of distinct transmissivity ranges were only delineated where transmissivity values varied consistently in comparison to an adjacent area by either >100% or <50%, and over a spatial area of \geq 2,500 km². Systematic patterns in aquifer anisotropy were identified from existing data and published studies within the Upper and Lower Indus basin (Bennett et al. 1969; Chilton 1986; Ahmed 1995), the main Ganges basin (Khan et al. 2014) and the Bengal basin (Michael and Voss 2009a, b).

A different approach had to be taken to map specific yield (Sy) across the basin due to the local availability of specific vield data. Grain-size distribution data available from sedimentological studies for the upper 200 m of alluvium (the effective aquifer) across the basin were used as a proxy for Sy and mapped across the basin. Values of specific yield were attributed to the different grain size ranges based on studies on specific yield for grain sizes within Bangladesh (BGS and DPHE 2001). This attribution and the spatial Sy distribution mapped was then validated against available published values of specific yield across the basin (Bennett et al. 1969; Sir Mott MacDonald and Partners Ltd. 1984; Chilton 1986; Ahmad 1993; CGWB 2010; Shamsudduha et al. 2011; Khan et al. 2014). Specific yield values, rather than storativity are mapped, in order to provide a quantitative estimate of the maximum potential volume of groundwater stored within the alluvium aquifer, assuming that any currently confined aquifers could potentially become unconfined and release more water. A similar approach was taken in calculating the volume of groundwater across Africa (MacDonald et al. 2012). Many of the boreholes currently accessing groundwater across the IGB experience unconfined conditions.

Groundwater chemistry

Salinity and arsenic are the two most significantly known water quality issues within the basin, and as such these were the foci of the review of groundwater chemistry (MacDonald et al. 2016). Groundwater salinity was mapped by compiling and georeferencing existing information from hydrogeological maps, and refining and validating this line of work with quantitative salinity estimates from specific local-scale data studies and literature. In Pakistan, the published hydrogeological maps and drainage atlas were used as a base map (WAPDA 2001; IWASRI 2005) and refined with specific information from additional studies and surveys. In India, the Central Ground Water Board (CGWB) survey of shallow groundwater quality (CGWB 2010) was used as the initial base map of saline groundwater within the effective aquifer, with further data from local studies used to validate and refine the final spatial demarcation. Within Bangladesh, a recent survey of specific electrical conductivity (Ravenscroft et al. 2009) and a national survey of water chemistry (BGS and DPHE 2001) were used as the main datasets to map areas of significant salinity variations. The suggested World Health Organization (WHO) and Food and Agriculture Organization of the UN (FAO) guidelines were used to map relevant categories of saline groundwater: the FAO classify water as non-saline where total dissolved solids (TDS) is <500 mg/L; slightly saline where TDS is 500–1,000 mg/L; saline where TDS is 1,000-2,500 mg/L; and moderately to highly saline where TDS is >2,500 mg/L (FAO 1992). The WHO suggest waters with TDS <1,000 mg/L are generally acceptable (WHO 2003).

Arsenic concentrations across the basin were mapped within India using available data and maps by state water resources agencies, the CGWB and available local datasets (e.g. Mahanta et al. 2012). Within Bangladesh the BGS and DPHE (2001) national hydrochemical survey data were augmented by large-scale studies by Ravenscroft (2007) and Amini et al. (2008). Due to the variable amounts of available data which exist across the basin, areas of elevated arsenic within groundwater (>100 μ g/L) were mapped to be 'known' where identified in detailed regional studies, or 'likely' where indicated in quantitative data available from georeferenced local studies.

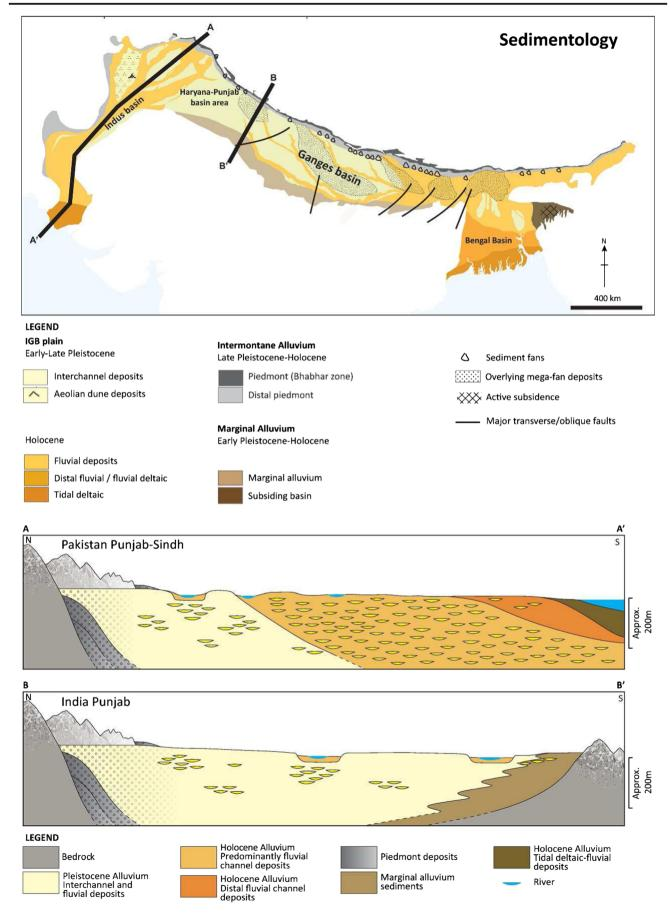
Information on other water quality issues, such as naturally occurring elevated concentrations of fluoride, iron, manganese and uranium, and anthropogenic pollution from urban and agricultural activities, are not available over a sufficient extent of the aquifer for basin-wide maps to be developed, but these issues can be locally important. The typologies do however provide a basis for predicting where these other water quality issues may occur, based on the information assimilated in the data review.

Recharge

Recharge to the IGB aquifer occurs through several main mechanisms: rain-fed recharge, leakage from rivers, and leakage from canals. Other mechanisms can also be important in some areas, such as direct irrigation returns, and recharge induced by groundwater abstraction. A map was developed to show where each of the different recharge mechanisms could occur, but no attempt was made to estimate the average annual recharge across the basin collectively from these processes, or the significance of the different recharge processes within any one area. Rainfall for the basin was taken from the Climatic Research Unit (CRU) datasets for the years 1950 to 2012 (Jones and Harris 2013) and maps of average annual rainfall and number of rainy days were developed. The extent of rivers and canal networks were mapped within GIS using a variety of different georeferenced regional map datasets sourced by in-country partners, and validated on Google® Earth. In areas of high rainfall (>1,000 mm) recharge can be dominated by rainfall. In areas of low rainfall, (<500 mm) the recharge will be dominated by irrigation returns and canal leakage. In areas of moderate rainfall (500-1,000 mm) recharge is likely to be met by a combination of canal leakage and rainfall recharge.

Developing the typologies

Seven main typologies were developed on the basis of key differences in hydrogeological properties across the aquifer



◄ Fig. 3 Sedimentology of the effective IGB alluvial aquifer. Crosssections A–A' and B–B' illustrate the systematic variations in the alluvium stratigraphy within the effective aquifer within the Indus and upper Ganges basin, respectively. (Coastline outline provided by ESRI)

system. Four accompanying minor typologies are delineated at the margin of the basin.

The typologies were demarcated by combining the maps of alluvium geology, permeability, storage, water chemistry and recharge processes within a GIS. Three distinct characteristics were used to delineate the final typologies: physical aquifer properties (based on the geological framework); groundwater chemistry (arsenic and salinity); and the dominant recharge process. Areas with similar properties were digitized to illustrate the extent of each typology.

The report provides a résumé of the new basin-wide understanding of the IGB aquifer developed from the review, new transboundary maps developed of the key properties and the deduced typologies. The major characteristics of each the typology are described alongside the implications for groundwater governance.

New basin-wide datasets of the IGB groundwater system

Geology of the alluvial aquifer

The Indo-Gangetic basin developed 15 million years ago in response to uplift of the Himalayan plateau with lithospheric loading and depression of the Indian continental plate (France-Lanord 1993; Kumar et al. 2014). The present day basin is an asymmetric trough, hosting vast sediment thicknesses (Singh 1996; Srivastava et al 2015) and the basin remains the world's largest area of modern alluvial sedimentation (Sinha et al. 2014).

The basin is a foredeep depression, which has formed in front of the Himalaya as a result of the orogenic uplift and loading, and contains two main basin systems: the Indus basin in the west which deepens longitudinally away from the Himalaya towards the coast; and the Ganges basin in the central and eastern part of the foredeep which deepens transverse to the Himalaya towards the Bay of Bengal (Valdiya 2002; Singh 2007; Fig. 3). The intervening Haryana-Punjab basin area represents a shallower, over-filled region of the foredeep (Singh 1996). Collectively these three basin areas form the IGB. Continued convergence of the Indian plate at a rate of 2-5 cm/year, has driven uplift of the basin floor in faultbounded blocks, generating basement highs in several areas of the Ganges basin where basin depth is now less than 1 km and it has affected the position of modern river courses (Singh 2007; Sahu and Saha 2014).

Sediment deposition has occurred since Late Cretaceous times with uplift and erosion of the Himalaya (Johnson and Alam 1991; Singh 1996; Alam et al. 2003). The bulk of the sedimentation which is relevant to the present-day aquifer has been deposited over the last 2 million years during the Pleistocene and Holocene (Singh 1996; Fig. 3). Groundwater exploitation is generally focused to the upper 200 m of these sediments across much of the basin, except in the Bengal Basin where the alluvial aquifer is exploited at depths up to 350 m.

Sedimentology

At local scales the alluvial aquifer is highly complex, composed of alternating coarse and fine sands, silts and occasionally clays, deposited within sequences of channel and interchannel deposits. These sediments form laterally discontinuous packages, each rarely more than a few kilometres across, and any one individual unit is generally less than 50 m thick (Sinha et al. 2005a; Samadder et al. 2011). At larger scales, distinct systematic changes in the sedimentology exist which are significant to the hydrogeology of the IGB aquifer. These differences in alluvium sedimentology have been largely driven by the proximal-distal changes in fluvial processes which have operated across the basin over time. Distinguishing between the Pleistocene and Holocene-aged alluvium, and where they form the effective alluvium aquifer within different parts of the IGB aquifer, provides a useful means of identifying the most significant of these changes and differences within the effective alluvium aquifer. The most important sedimentological variations within the IGB aquifer properties are: alluvium grain size; the ratio of channel to inter-channel deposits within the stratigraphy; and, the spatial and vertical distribution of the Pleistocene versus Holocene alluvium across the basin.

Alluvium grain size: Alluvium grain-size changes from generally coarse gravel and sands (85% sands and gravels), up to boulder-sized, close to the mountain margins of the IGB aquifer and within megafan deposits (Day 1971; Shukla et al. 2001; Singh 1996; Singhal et al. 2010), to medium sands (70% fine-medium sands) within the central parts of the Ganges and Indus basin plains (Singh et al. 1999; Saha et al. 2011), to finally silt dominated (70% silts) deltaic deposits in the coastal regions (Goodbred and Kuehl 2000; BGS and DPHE 2001; Acharyya 2005; Fig. 3). This distinct downstream fining of alluvium sediment grain size from proximal to distal parts of the IGB basin reflects the progressive reduction in energy of river systems depositing the Pleistocene and Holocene alluvium sediment with increasing distance from the Himalaya. **Ratio of channel to inter-channel deposits:** The ratio of channel to inter-channel deposits within the Pleistocene and Holocene alluvium also changes across the IGB aquifer from proximal to distal areas, and is highly significant to the proportion of higher permeability sand deposits, to lower permeability silts and muds, which comprise the aquifer in different regions, and the anisotropy of the alluvial aquifer system.

Within the upper and central parts of the IGB basin, rivers systems are incising and of lower lateral aggradation than further downstream (Singh 1996). As a result, coarser, higher permeability channel deposits in the effective aquifer within this part of the IGB are spatially clustered, both vertically and laterally, within the stratigraphy, and there are significant areas and sediment thicknesses of lower permeability inter-channel deposits which contain a higher proportion of finer sands and silts (Sinha et al. 2005a; Clift and Giosan 2013). Downstream, within the central and lower parts of the IGB, fluvial systems show greater lateral aggradation and braiding as a result of the reduced hydraulic gradients to the coast (Sinha et al. 2005). Within these central and lower parts of the IGB the effective aquifer is composed of a larger proportion of channel deposits but also exhibits an increasingly prevalent inter-layering of lower permeability finer sands and silt deposits as a result of the lower energy of the fluvial processes. Within the coastal regions of the IGB, these trends continue and the effective aquifer is of much higher anisotropy. Here the alluvial sediments are predominantly composed of very fine sands and silts as a result of the lower energy of the fluvial system, and the sediments are highly stratified with low permeability silts and clavs interbedded with fine sands on a 1-10s of metres scale.

Distribution of Pleistocene and Holocene alluvium: The Pleistocene and Holocene alluvium have a distinct distribution within the IGB aquifer, which underpins many of the systematic changes in aquifer properties from proximal to distal areas in the aquifer system. In the upper and central parts of the IGB the effective aquifer is predominantly composed of Pleistocene-aged alluvium, as result of the strongly incising nature of rivers. Recent-Holocene aged alluvium is only deposited within narrow terraces (km wide) adjacent to active rivers (Sinha et al. 2005a, b; Clift and Giosan 2013; Fig. 3). The Pleistocene sediment is also, therefore, comprised predominantly of inter-channel deposits (sand and silt dominated), with clustered (laterally and vertically) coarse channel deposits due to the lower lateral aggradation of the fluvial systems in this part of the basin (Singh et al. 1999, 2005a). The sediment contains mainly oxidized coarse sands and silt components (Saha et al. 2011). Within the central and lower parts of the IGB the river systems change to become of much greater lateral aggradation, with numerous sinuous channels active at any one time. Here a significant thickness (>100 m) of Holocene sediment overlies Pleistocene alluvium (Sinha et al. 2005b) so that the Holocene alluvium forms the effective aquifer unit (Fig. 3). As a result of the different fluvial geomorphology, the Holocene alluvium is comprised predominantly of channel (medium sand-dominated to silt) deposits and the alluvium sediment is generally unoxidized (Singh 1996). These sedimentological differences between the Pleistocene and Holocene alluvium, and their distribution within the aquifer, alongside proximal-distal changes in sediment size, and changes in recharge processes and groundwater chemistry underpin the large-scale systematic changes in hydrogeology of the IGB aquifer and the groundwater typologies.

Alluvium aquifer properties

The large-scale changes in alluvium sedimentology give rise to predictable and significant changes to the permeability, storage and anisotropy of the IGB aquifer at a basin-scale.

Permeability

A marked proximal to distal reduction in permeability in the basin aquifer system is clearly shown from pumping-test data within both the Indus and Ganges basins in Bangladesh, concurrent with fining of the alluvium sediment (Figs. 4 and 5). In the Indus, hydraulic conductivity decreases from >60 to < 10 m/d from the upper to lower basin. These data derive from pumping tests carried out in tube wells generally <100 m deep and data from previous studies by Bennett et al. (1969), Ahmad (1993), Khan et al. (2008) and additional data from WAPDA. In the Ganges basin, a similar systematic proximal to distal trend in permeability is shown from pumping-test data within Bangladesh with hydraulic conductivity reducing from >50 m/d close to the Himalaya to less than 20 m/d near to the coast (Shamsudduha et al. 2011).

Permeability variation within the alluvial aquifer in the upper and central Ganges, however, is more complex, with inputs of coarser sediment occurring along most of the length of the central part of the Ganges alluvial aquifer from the Himalayan front (Fig. 4). Transmissivity determined from pumping tests in successful tube wells from Uttar Pradesh to Bihar in this part of the aquifer vary from several 100 to >5,000 m²/d, with median values around 3,000 m²/d, and with little evidence of a consistent downstream trend. Such transmissivity values correspond to hydraulic conductivity values of 5–100 m/d reported by the CGWB (2010). A similar range in permeability values is also derived from pumping tests from the Brahmaputra alluvial aquifer system which runs transverse to the Himalayan mountain front further east within Assam.

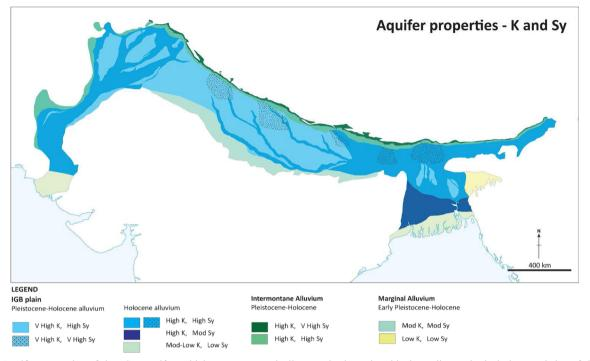


Fig. 4 Aquifer properties of the IGB aquifer, which vary systematically on a basin-scale with the sedimentological characteristics of the Plio-Pleistocene–Holocene alluvium. (Coastline outline provided by ESRI)

Specific yield

Fig. 5 Estimated permeability (*K*) from pumping tests in the

Indus

The general variation in specific yield for the top 200 m of the IGB aquifer is shown in Fig. 6. Specific yield declines by an order of magnitude from proximal to distal areas in the IGB alluvial aquifer system. Specific yield is highest in the piedmont and large megafans where grain sizes and porosity are high, although overall aquifer thickness here is often less than elsewhere in the basin. For much of the basin specific yield is in the range 0.1-0.15. In the delta areas, specific yield is <0.05 due to the increase in silt content. Greatest potential volumes

of groundwater stored within the alluvium aquifer are therefore indicated to be within the upper, middle and lower Indus and Ganges (Fig. 10), beyond the mountain margins.

Heterogeneity and anisotropy

Anisotropy in aquifer properties is an important control to the ratio of horizontal to vertical groundwater flow within aquifers. Following the trends in aquifer permeability and specific yield, the anisotropy of the IGB aquifer increases from proximal to distal areas, as a result of greater vertical heterogeneity

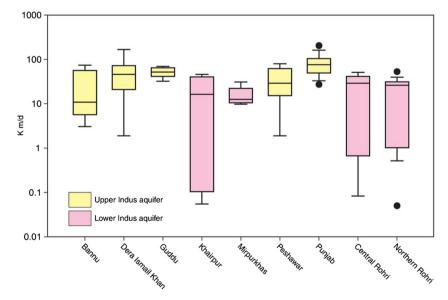
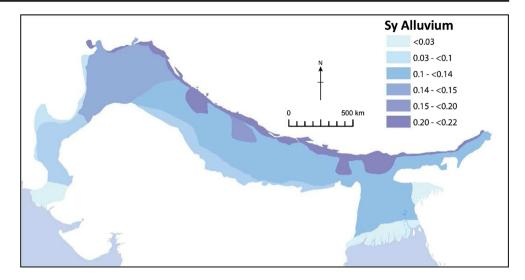


Fig. 6 Variations in average specific yield (*Sy*) across the IGB (figure modified from MacDonald et al. 2016). (Coastline outline provided by ESRI)



of the alluvium sediment, and increased proportion of low permeability horizons on a 10s-of-metres scale within the more distal aquifer basin areas.

Studies in the Upper Indus suggest a ratio of bulk horizontal to vertical permeability of approximately 25 (Bennett et al. 1969), rising to 50–100 in the main Ganges basin (Khan et al. 2014), and 200–500 in the Lower Indus (Chilton 1986; Ahmed 1995). Away from these main basin areas, the anisotropy ratio is much higher: estimated to be 10,000 in the southern Bengal Basin, and 20,000 in the coastal areas (Michael and Voss 2009a, b). Limited data from modern sediments close to the major rivers show a much lower anisotropy ratio of <10 (Ahmed 1995).

The anisotropy ratios across the main basin areas away from the coastal areas are supported by the high rate of drilling success across much of the alluvial aquifer system, with sufficient thickness of sand usually encountered in a 100-m-deep tubewell to provide a satisfactory yield. For example, within the main Ganges basin and the Upper Indus, lower permeability layers are common and encountered in most tubewells, but since they are laterally discontinuous, groundwater can still move deep within the sequence in response to vertical hydraulic gradients induced by pumping (Lapworth et al. 2015). Bulk permeability and specific yield are high in these areas, and pumping rates of 10–100 L/s are easily sustained. Closer to the coast, finer-grained sediments become predominant and more continuous so vertical hydraulic continuity is more restricted.

Groundwater chemistry: salinity and arsenic

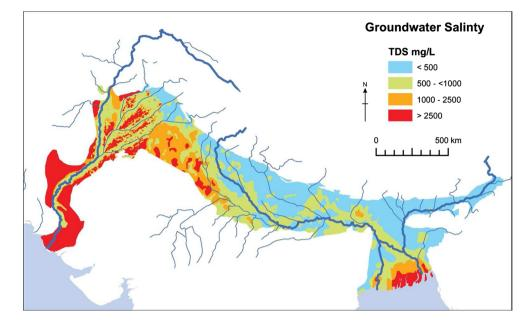
Two of the greatest constraints to the useable volume of groundwater in the IGB are the presence of saline water at shallow depths and elevated arsenic concentrations. Information on other water quality issues which can be important at local scales, such as naturally occurring elevated concentrations of fluoride, iron, manganese and uranium, and anthropogenic pollution from urban and agricultural activities, is not available over a sufficient extent of the aquifer and therefore is not discussed further here.

Groundwater salinity

The distribution of saline water in the top 200 m of the IGB aquifer is shown in Fig. 7. Saline groundwater at over 1,000 mg/L total dissolved solids (TDS) is present across approximately 28% of the aquifer area; the most-affected areas are located along the coastal margins and within the Indus and Upper Ganges basin areas of the aquifer system. For drinking water, the WHO suggests waters should have less than 1,000 mg/L TDS to be acceptable to consumers (WHO 2003). For agriculture uses, there are no strict definitions for the use of saline water: the FAO classify water as non-saline at less than 500 mg/L, slightly saline from 500 to 1,500 mg/L and moderately saline from 1,500 to 7,000 mg/L (FAO 1992). Different crops have different tolerances to salt and the use of water beyond 1,000 mg/L must be carefully managed to sustainably farm without damaging the soil.

The origin of the salinity is complex (Schroder 1993; Goodbred 2003; Quereshi et al. 2008). It can arise from a combination of natural processes and is exacerbated in some areas by centuries of irrigation. The IGB basin has not been subject to widespread marine transgression (Schroder 1993; Valdiya 2002; Goodbred 2003) and the salinity in the Indus basin and Upper Ganges is almost entirely due to terrestrial processes. Only in the coastal regions of the Bengal Basin and Pakistan is there evidence of historical and current marine influence (Schroder 1993; BGS and DPHE 2001).

Across much of the basin, away from the coastal areas, saline groundwater is a consequence of high evaporation relative to rainfall. Current shallow water tables, irrigation or Fig. 7 Distribution of groundwater salinity in the top 200 m of the IGB aquifer (figure modified from MacDonald et al. 2016). (Coastline outline provided by ESRI)



flooding can lead to high evaporation and consequent salinization of soil and groundwater. Pumping can also mobilize water from deeper in the sequence which can be saline due to the presence of evaporite sequences and rock-water interaction with the longer residence times of groundwater at depth. The distribution of evaporite deposits within the aquifer is largely governed by historical climate, with extended dry periods, or a succession of wet and dry periods, leading to their development (Valdiya 2002). The overall relative distribution of rainfall in the basin is thought to have remained relatively consistent (Goodbred 2003; Clift and Giosan 2013), with higher rainfall occurring closer to the Himalayas coupled with a west to east trend of increasing rainfall, there is therefore a greater likelihood of encountering evaporite sequences at depth in the currently drier areas of the basin, as evidenced by the presence of kankar deposits.

Modern irrigation practices have accentuated the natural patterns of saline groundwater in the IGB. Most of the Indus and upper and central parts of the Ganges basin aquifer are covered in a dense canal distribution network for agriculture irrigation. High rates of irrigation losses from these canals can lead to the development of small freshwater lenses in areas with generally saline groundwater; however, where the leakage and irrigation leads to very shallow water tables (such as in the Lower Indus), waterlogging and increased salinization can occur. Over-irrigation can also lead to degradation of groundwater quality (e.g. Ó Dochartaigh et al. 2010) where salts accumulated in the soil from evaporation are flushed through into the groundwater system.

Rivers also modify the distribution of the saline groundwater in the IGB aquifer. Rivers can flush out saline water to provide fresh groundwater close to the rivers. This dynamic is most apparent along the length of the River Indus and its tributaries where a buffer zone of 50 km alongside the rivers tends to have low saline groundwater (Fig. 7).

Arsenic

The distribution of elevated arsenic within the IGB aquifer is shown in Fig. 8. High concentrations of naturally occurring arsenic are most prevalent and widespread in the Bengal Basin, where it is commonly present at >100 μ g/L and it places a major constraint on the development of groundwater. The arsenic-rich groundwater occurs in the chemically reducing, grey-coloured, Holocene sediments in the uppermost 100 m of the effective aquifer across the floodplains in the southern Bengal Basin (Fig. 8). Arsenic is thought to result from a higher proportion of argillaceous material and organic matter associated with the fine-medium sands of the Holocene alluvium, which produces reducing groundwater conditions, and within which, historic flushing of groundwater has been limited (McArthur et al. 2004; Shamsudduha et al. 2015). Many millions of people have developed symptoms of arsenic poisoning from use of the shallow groundwater for drinking water supply since the 1980s in this region (Ravenscroft et al. 2004). Approximately half the shallow hand-pumped wells in Bangladesh provide groundwater with 10-1,000 µg/L As (BGS and DPHE 2001 2001; BAMWSP 2004; BBS/UNICEF 2011).

Less extreme arsenic concentrations, though still >10 μ g/L, occur in other parts of the IGB aquifer including Assam (India), southern Nepal, the Sylhet trough in eastern Bangladesh, and within Holocene sediments along the course of the Ganges in northern India, and also within the Indus

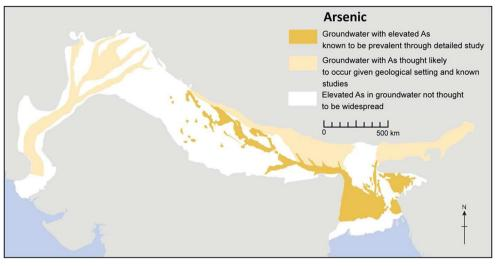


Fig. 8 Known areas with elevated arsenic in the IGB aquifer system. Very high arsenic concentrations (>100 μ g/L) are mostly restricted to groundwater in the uppermost 100-m alluvium in the southern Bengal Basin. Less extreme arsenic concentrations, though still >10 μ g/L, are known to occur in other areas of the aquifer, including: Assam, southern

Nepal, the Sylhet trough in eastern Bangladesh, and within Holocene sediments along the course of the Ganges and Indus river systems (figure modified from MacDonald et al. 2016). (Coastline outline provided by ESRI)

system (Fig. 8). Throughout the IGB aquifer, arsenic concentrations are generally <10 µg/L within the Pleistocene alluvium sediments. Groundwater deeper than 150 m within these sediments has become a popular target of development in response to the arsenic crisis in the Bengal Basin. Highyielding deep wells have been installed in many rural water supply schemes and provincial towns in southern Bangladesh and West Bengal, India. Indeed these are the only areas in the IGB where the deeper groundwater resource is widely exploited. Recent investigations have raised concern for the security of deep groundwater pumping against invasion by arsenic drawn down from shallow levels (Michael and Voss 2008). Modelling studies have highlighted the need for more measurements of groundwater head in the deep regions of the Bengal Aquifer System (Ravenscroft et al. 2004; Michael and Voss 2009b; Burgess et al. 2010) and further research is needed to ascertain the hydraulic connection between the shallow and deeper groundwater resource in these areas.

Recharge

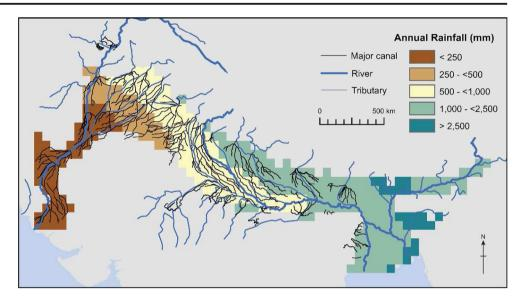
Recharge to the IGB aquifer is complex and often controlled by several factors in any one place including rainfall volumes and intensity, canal leakage, irrigation returns, river inundation and even abstraction. Three datasets relating to the main recharge processes of rainfall, rivers and canal leakage were developed to understand how groundwater recharge may systematically vary across the basin. Figure 9 illustrates the highly complex pattern of recharge processes across the IGB aquifer which results from the combination of these three key factors.

Rain-fed recharge

There is considerable evidence of high rates of groundwater recharge from seasonal rainfall within the aquifer. Where average annual rainfall is greater than 1,000 mm, such as along the northern, central, and eastern parts of the IGB basin, direct, rain-fed recharge generally dominates (Lapworth et al. 2015). Rain-fed recharge can, however, occur even where annual rainfall is as low as 250-500 mm due to the intensity of individual rainfall events and permeability of soils. Studies of groundwater-level variations and rainfall in India led to an empirical formula being developed relating rainfall to recharge (Chaturvedi 1973) which has been modified by others (e.g. Kumar and Seethapathi 2002) and tested using environmental tracers (e.g. Goel et al. 1977; Datta and Goel 1977). Groundwater recharge is found by these studies to be negligible in areas with average annual rainfall below approximately 350 mm, less than 10% for 350-500 mm and then increases to between 10 and 20% of rainfall above 500 mm. These local studies give significantly higher values of recharge than those estimated by global hydrological models (e.g. Döll and Fiedler 2008), particularly where rainfall is less than 1,000 mm. In areas with extensive clay soils (e.g. central Bangladesh), studies have indicated that groundwater recharge is lower than where the soil is more permeable (Goel et al. 1977; Shamsudduha et al. 2011, 2015).

Irrigation transport losses

Indirect recharge from irrigation canal leakage can be significant in areas with a high density of irrigation canals, giving annual recharge of up to 400 mm. This recharge is particularly Fig. 9 The distribution of factors affecting recharge processes across the IGB aquifer, including annual rainfall, river flows and irrigation canals (figure modified from MacDonald et al. 2016). (Coastline outline provided by ESRI)



important in the Indus where rainfall decreases significantly downstream, and in the Ganges, particularly during flood events (Fig. 9).

Across the Indus and Ganges canal systems there are more than 80,000 km of distributor canals overlying the alluvial aguifer system: 59,000 km on the Indus and approximately 25,000 km on the Ganges (Quereshi et al. 2008; FAO 2012, FAO Aquastat 2014) which distribute water to tertiary canals that, in turn, convey water to the fields. Detailed studies of conveyance losses in the tertiary canals in the Indus suggest that losses from the canals are in the range of 0.7–1.6 L/s per 100 m, with lined sections of the canals having slightly lower losses than unlined canals (Clyma et al. 1975; Arshad et al. 2009; Raza et al. 2013). However, the losses increase with the age of the lining and experiments have shown that within 10 years the conveyance losses can rise to the same as unlined canals (Raza et al. 2013). Studies in India (WWF 2015) indicate similar losses-up to 50% of irrigation water is lost through the entire canal network with the vast majority of this water becoming groundwater recharge, and a smaller proportion evaporating. The scale of the groundwater recharge provided by irrigation canals is corroborated by the widespread evidence of water table rise and subsequent waterlogging throughout the 20th century (Quereshi et al. 2008; Basharat et al. 2014; MacDonald et al. 2016).

Recharge by the major rivers

The Indus, Ganges and Brahmaputra major river systems form important water resources in the Indo-Gangetic region themselves, with large annual surface water discharges. Prior to development of widespread irrigation across the IGB aquifer, recharge through losses from the river system was a major source of recharge to parts of the aquifer, particularly in the lower Indus where rainfall decreases downstream. The influence of groundwater recharge from the Indus River is observed today by the presence of freshwater in a 50-km buffer zone around the major rivers. In some places the influence is wider due to migration of the river channels. Reducing river flows in the Lower Indus has arguably had an impact on the salinity of the groundwater in the Sindh and consequently the ecology of the mangrove swamps (Qureshi et al. 2010). During the monsoon season, groundwater recharge also occurs close to the Ganges River System, where extensive flooding infiltrates shallow horizons of the aquifer. For much of the year, however, the Ganges river system receives water from groundwater as baseflow, rather than providing recharge.

Irrigation field losses

Groundwater is also recharged in irrigated areas from application of excess water to the crops, leading to infiltration of water that cannot be taken up by the plants. Across much the IGB deficit irrigation is practiced (Jurriens and Mollinga 1996); however, some proportion of irrigated water is likely to return to the groundwater, particularly where flood irrigation is practiced. Although providing useful recharge, the returning water can have elevated nitrate concentrations and high salinity since the recharging water flushes out salts within the soil and, if sourced from groundwater, will be more mineralized in the first place (e.g. Ó Dochartaigh et al. 2010).

Induced recharge

There is growing evidence that increased pumping in areas with shallow water-tables and permeable soils induces groundwater recharge by creating significant vertical head gradients (Shamsudduha et al. 2011). This behaviour has led some to investigate the possibility of deliberately lowering groundwater levels in the dry season to increase infiltration during the monsoon to help control flooding and increase the water available for irrigation. These ideas were first published in the 1970s within an idea called the *Ganges Water Machine* (Revelle and Lakshminarayana 1975) and have recently been revisited (Khan et al. 2014).

Hydrogeological typologies

Rather than being a single homogenous aquifer unit, the aquifer properties, hydrochemistry and groundwater recharge of the IGB aquifer vary significantly. Much of the large-scale spatial variation at the basin scale is systematically related to the large-scale changes in sedimentology of the alluvial aquifer, climate, and irrigation practices. The new basin-wide maps illustrate the variability in key aquifer properties within the aquifer system. The systematic changes in the aquifer system which result from these properties are highlighted and described by seven major typologies. Four minor typologies at the margin of the basin accompany the overarching major typologies.

The seven major typologies of the IGB alluvial aquifer system are: (1) the piedmont margin; (2) the Upper Indus and Upper-Mid Ganges; (3) the Lower Ganges and Mid Brahmaputra; (4) the fluvially influenced deltaic area of the Bengal basin; (5) the Middle Indus and Upper Ganges; (6) the Lower Indus; and (7) the Marine influenced deltaic areas. The distribution of the typologies is presented in Fig. 10, and the major characteristics of each of the seven typologies are summarized in Table 1. Each of the typologies is described and illustrated in the proceeding section.

Typology 1: the Piedmont

The Piedmont is split into three sub-typologies: the main piedmont margin of the IGB aquifer along the edge of the Himalayas; the lower piedmont plain; and the inner valleys.

1A: main piedmont margin

The main piedmont margin forms a distinct narrow band of very high permeability coarse deposits of variable thickness that extend tens of km along the majority of the northern margin of the IGB aquifer in India and Pakistan at the edge of the Himalaya Middle Hills (Lovelock and Murti 1972; GDC 1994; Fig. 11). The hydraulic conductivity of the aquifer is variable, ranging from 1 to 50 m/d as a result of the poorly sorted sediment, but specific yield is high, typically 20-30% (Lovelock and Murti 1972; Geoconsult 2012). Much of the abstraction occurs from shallow tube wells up to 50 m deep, where yields can be 5-15 L/s; higher yields are common in deeper tubewells (50-80 m deep) where yields of up to 40 L/s are reported (Geoconsult 2012). On valley sides, and in higher elevation intermontane settings, there remains widespread reliance on diffuse hillslope springs. Generally, the sediments are often not more than 150 m thick, and span tens of kilometres north to south. In the context of the IGB aquifer, the effective thickness of this typology is, therefore, relatively thin.

There is high rain-fed recharge to the typology, and significant infiltration and subsurface flow through areas of higher permeability, which generate a distinct spring line at the southern edge of the typology at the junction to the lower terrace of piedmont deposits (typology 2; Narula and Gosain 2013). Groundwater quality is generally good, with little saline

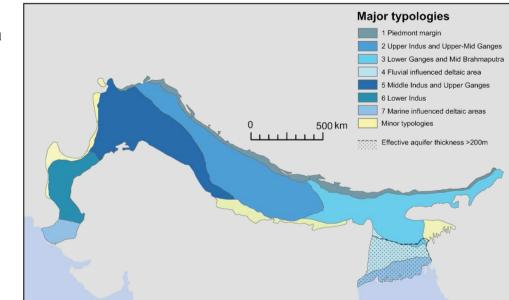
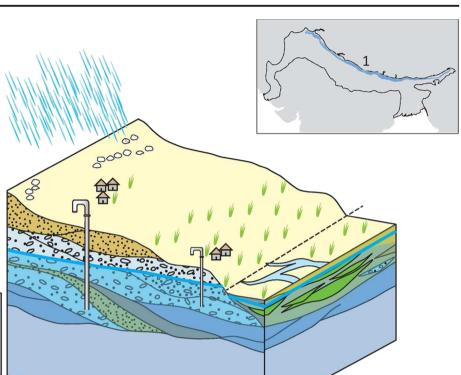


Fig. 10 The main groundwater typologies of the Indo-Gangetic basin. (Coastline outline provided by ESRI)

Fig. 11 Schematic illustration of the main piedmont margin typology and its distribution. (Coastline outline within inset provided by ESRI)



groundwater at any depth in the aquifer typology, but elevated As concentrations (>10 μ g/L) exist within some parts of the typology (Shrestha et al. 2004; Gurung et al. 2005; Pokhre et al. 2009). The controls of this arsenic contamination are thought to relate to the sediment provenance and the sediment size (relating to the depositional processes) as well as redox conditions. Depth to groundwater is very variable and often relatively deep away from rivers. Typically, the depth to groundwater is 10–30 m but occasionally over 50 m deep in some inter-montane valley systems and away from major rivers.

100m

1B: lower piedmont

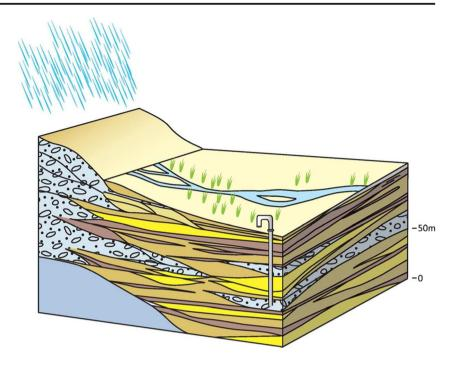
This lower piedmont alluvium (referred to as the 'Terai' in Nepal) is situated closer to the IGB plain and has distinct differences in hydrogeological properties from the upper piedmont typology (Fig. 12). The typology is characterized by a significantly higher proportion of finer alluvium sediments, with up to 20–30% silts and clays, as a result of the slightly lower energy of the fluvial systems which have deposited the alluvium stratigraphy, and the larger distances between active river channels at any one time on the lower piedmont terrace. The proportion of sands and gravels, to silts and fines, at any one place is variable and entirely dependent on the location of past and present channel deposits in the stratigraphy. Horizons of silts and clays relating to the inter-channel depositional

processes are present throughout, and laterally continuous for hundreds of metres. The permeability of the IGB aquifer in this sub-typology is therefore typically lower than in the upper main piedmont typology. Hydraulic conductivity is typically 5–30 m/d and shallow tubewells widely provide yields of 5–15 L/s, whilst deeper tubewells 50–80 m deep typically yield 10–40 L/s (Geoconsult 2012). Depth to groundwater in the typology is much shallower than in the coarser upper intermontane typology, generally 5 m below ground level (m bgl). Artesian groundwater is also common in deeper aquifer horizons as a result of silt and clay horizons producing semiconfined horizons, and mapped to occur across approximately 20% of typology.

1C: inner valleys

Enclosed valley settings in the lower piedmont, called 'inner valleys', are present in a few areas (e.g. in Bhairawa and Nepalganj, Nepal). The groundwater resource is of significantly lower potential in these small disconnected valleys, as a result of the limited spatial extent of the alluvial aquifer and the absence of a significant upper piedmont terrace (Fig. 13). The permeability of the alluvium is also significantly less as a result of the lower proportion of active river channels in the valleys, and the higher predominance of fine sands and silts. Shallow tubewells yields are typically only 1–10 L/s (Geoconsult 2012).

Fig. 12 Schematic of the lower piedmont typology. (Coastline outline within inset provided by ESRI)



Typology 2: Upper Indus and Upper-Mid Ganges IGB plain

This typology describes a major part of the IGB aquifer system, extending across the Upper Indus and Upper-Mid Ganges basin areas. The typology comprises an extensive highly permeable aquifer with good quality groundwater that runs from the Upper Indus through to the Upper Ganges and Mid Ganges Basin (Sinha et al. 2005b, c; Fig. 14). In total, it covers a spatial area of more than 390,000 km² and is over 200 m thick. The typology is highly exploited with many shallow tube wells (<100 m), hand dug wells and a growing number of deeper tube

Fig. 13 Schematic of the enclosed inter-montane typology environment. (Coastline outline within inset provided by ESRI)

wells (100–150 m; CGWB 2007). The relatively high groundwater recharge in the typology, from rainfall and canal leakage, mitigates some of the very high abstraction pressures in the typology.

The typology is composed almost entirely of older Pleistocene-aged alluvium, consisting of medium-to-coarsegrained oxidized sands with a high hydraulic conductivity: typically 30–50 m/d, but varying from 10–30 m/d (in the finer inter-channel deposits which contain a higher proportion of fine sands and silts) to 50–70 m/d (in sand dominated channel deposits). The typology has a high specific yield of 10–25% (Chaudhri 1966; Bennett et al. 1969; Niwas and Singhal 1985; Shukla et al. 2001; CGWB 2007).

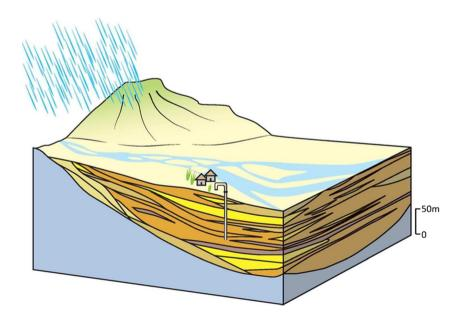
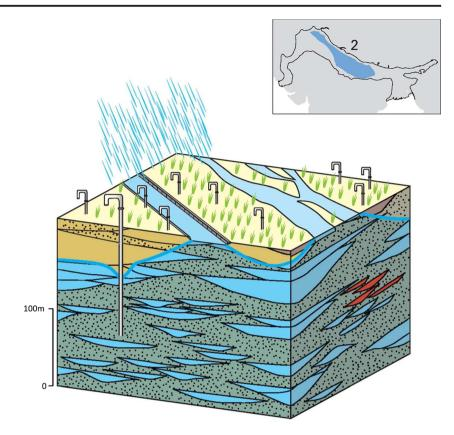


Fig. 14 Schematic of the Upper Indus and Upper-Mid Ganges IGB aquifer typology, with *red shading* depicting saline groundwater. (Coastline outline within inset provided by ESRI)



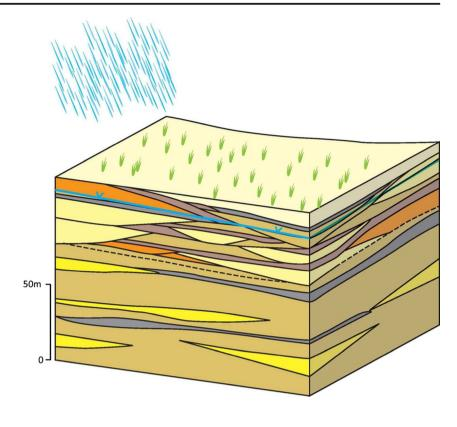
At a local scale, aquifer properties can vary significantly over short (100s of m to km's) distances and thicknesses. Low-permeability layers stratify the aquifer, but are rarely continuous over more than a few kilometres (Singh et al. 1999; Samadder et al. 2011; Srivastava et al. 2003), and the anisotropy ratio (i.e. the ratio of vertical to horizontal hydraulic conductivity, Kv/Kh) of the typology varies from approximately <25 in the Upper Indus to 50–100 in the Middle Ganges (Malmberg 1975; Grey et al. 1979; Srivastava et al. 2003). Depth to groundwater is very shallow within the upper alluvium horizons; artesian groundwater conditions are common in the lower aquifer units (more than 50 m below ground surface) with lower-permeability horizons generating leaky, semi-confined aquifer units at depth.

Relatively high recharge to the groundwater resource mitigates some of the high abstraction pressures in the typology. Groundwater recharge occurs through both rainfall and canal seepage (CGWB 2007). Rainfall is high, generally >750 mm, and there are many canals throughout this typology and much of the area is irrigated from both surface water and groundwater (Dhiman 2012).

The groundwater quality of this typology is generally good and it is characterized by substantial renewable groundwater resources. Natural elevated arsenic concentrations can occur in various localities and are usually associated with younger Holocene deposits which have been deposited by modern-day rivers. Groundwater can also be contaminated due to the intensive agriculture and urbanization (Lawrence 1985; CGWB 2007; Saha et al. 2011; Basharat 2012). The presence of saline groundwater is not a major problem but it may occur at shallow levels as a consequence of water logging or in pockets at depths associated with evaporite sequences deposits which developed during earlier periods of lacustrine (lake) environments in the IGB, during periods of drier climates and reduced rates of sediment input and river discharge (Goodbred and Kuehl 2000; Valdiya 2002; Basharat 2012). Elevated fluoride concentrations (>1.5 ppb) place some constraint on groundwater quality in the typology along the southern margin of the upper Ganges basin. Alternating horizons of low and high fluoride concentrations at depth in the aquifer are ascribed to originate from recharge processes in wetter and drier climatic phases, and preferential dissolution of fluoridebearing minerals from particular alluvium layers.

Along the northern margin of the typology, multiple coarse alluvial megafan deposits from the piedmont overlie the Pleistocene typology and form areas of notably higher bulk permeability, greater depth to groundwater (up to 30 m bgl) and greater groundwater potential (25–40 L/s in tubewells 10–60 m deep) than the surrounding typology of the Upper IGB plain (Fig. 15). The largest megafans (the Yamuna-Ganga, Sarda, Gandak and Kosi) are generally over 150 km long, 50–100 km wide, and 50–100 m thick.

Fig. 15 Schematic of the overlying megafan environment within typology 2. (Coastline outline within inset provided by ESRI)



Typology 3: the Lower Ganges and Mid Brahmaputra IGB plain

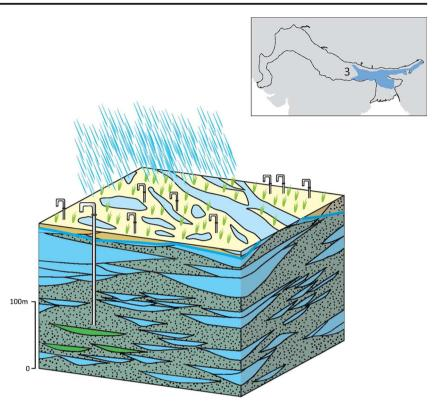
This typology forms the effective aquifer unit across a large part of the eastern part of the IGB aquifer, stretching across northeast India and north Bangladesh. The typology has notable differences in groundwater chemistry and recharge to that of typology 2 within the Upper Indus and Ganges IGB plain (Fig. 16).

The typology is formed of highly permeable, predominantly Holocene-aged fine-medium sand-sized alluvium (Singh 1996; Sarma 2005; DPHE 2007; Micheal and Voss 2009b). Hydraulic conductivities of the alluvium sediment within this typology are typically 40–80 m/d, and specific yields are generally in the range 10–20% (Bennett et al. 1969; BGS and DPHE 2001). Since the aquifer runs along the front of the Himalayas, it still receives sediment input along its length and the anisotropy ratio (Kh/Kv) of the aquifer is similar to that of typology 2, and in the range 25–100 (Michael and Voss 2009b). Similarly, low-permeability units are unlikely to be extensive, extending to only several kilometres areal extent (BGS and DPHE 2001).

Groundwater is widely used in the typology, particularly within Bangladesh. Across the typology, abstraction is widely focused to the upper shallow aquifer horizons 0-50 m bgl, as it is across the IGB, and shallow tubewells in the typology typically provide 20-70 L/s. Deeper tubewells, where employed, often provide higher yields, sometimes >100 L/s, and highlight the potential of the multi-layered aquifer.

There are important differences in the groundwater chemistry and recharge in this part of the IGB aquifer, compared to the Upper Indus and Ganges typology (typology 2). Saline groundwater is not as widespread but elevated arsenic concentrations (often >50 μ g/L) are common in localized areas throughout the typology (Harvey et al. 2006; Shah 2008; Kumar et al. 2010; Bhattacharya et al. 2011; Fig. 16). The majority of the soluble arsenic occurs in the form of arsenic (As) III. Highest arsenic concentrations occur where there is a continuous clay layer close to the surface of the upper aquifer and typically at depths of less than 30 m bgl.

Potential recharge to groundwater is high but predominantly from rain-fed recharge and seasonal flooding from rivers, in the absence of canal irrigation across much of the typology (CGWB 2010). Annual rainfall is >1,000 mm across the typology; therefore potential recharge is high and there is evidence that actual recharge is primarily limited by the availability of aquifer storage (Shamsudduha et al. 2011) and the permeability of surface geologies (Shamsudduha et al. 2015). Depth to groundwater is very shallow: typically 2–5 m bgl, or even at ground surface in local areas causing long periods of flooding. Lower aquifer units are often leaky and semiconfined with artesian groundwater, as in typology 2. Fig. 16 Schematic of the Lower Ganges and Mid Brahmaputra aquifer typology, green shaded areas depicting elevated arsenic concentrations. (Coastline outline within inset provided by ESRI)



Typology 4: the fluvially influenced deltaic area of the Bengal Basin

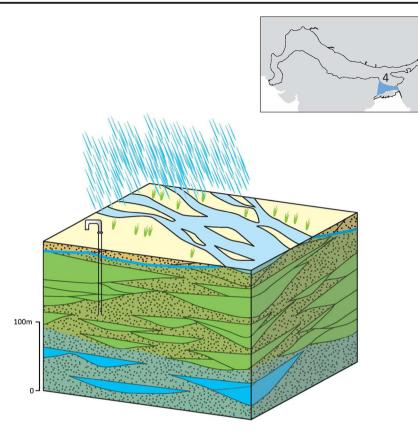
This typology of the IGB aquifer system is distinctive and extends across central Bangladesh. Extremely high concentrations of arsenic in the shallow groundwater resource (generally <100 m deep) mean that there is limited accessible and safe fresh groundwater in the shallower horizons of aquifer despite high rain-fed recharge (Fig. 17). As a result, deeper groundwater (>150 m) forms a strategic resource for water supply and economic development in the region (see section 'Deeper groundwater in the Bengal Basin').

The primary aquifer in the typology is formed from Holocene alluvium. Relative to upstream typologies, the Holocene alluvium is composed of a significantly higher proportion of silt and clay (50-70%), and the overall bulk hydraulic conductivity of the aquifer typology is lower, typically 5-35 m/d, and specific yield is <10%. The anisotropy ratio of the Holocene alluvial aquifer is high due to the greater prevalence of low-permeability units in the typology, which are continuous over tens of kilometres (Jones 1985; Allison et al. 2003; DPHE 2007; Michael and Voss 2009b). Mean horizontal permeability is modelled to be 10,000 greater than the vertical permeability (Michael and Voss 2009a, b). Yields from shallow tubewells 0-50 m deep are typically 10-30 L/s. Due to the arsenic contamination within shallow groundwater (0-100 m bgl), abstraction from deeper boreholes (80-200 m deep), which penetrate the underlying Pleistocene

alluvium, is increasingly being used for drinking supply. Yields of these deeper boreholes are often >50 L/s and up to 200 L/s indicating the significant potential of the Pleistocene alluvium which contains a higher proportion of coarse sands than the overlying Holocene sediments.

Elevated arsenic concentration in shallow groundwater is widespread and very high concentrations (>200 μ g/L) are common (BGS and DPHE 2001; Acharyya 2005; Harvey et al. 2006; Mukherjee et al. 2011). At depths of >150 mbgl, groundwater generally has lower arsenic concentrations. The limited vertical permeability of this highly anisotropic typology is thought to greatly impede vertical movement of the shallow, arsenic-contaminated groundwater. Greater research is nonetheless required to better understand the hydraulic connection between the shallow and deep groundwater and assess whether increased groundwater abstraction from the deep groundwater is able to draw down arsenic in shallow groundwater (Ravenscroft 2007; Michael and Voss 2009a; Burgess et al. 2010). Saline groundwater is also present in the typology extensively throughout the lower Ganges and within shallow groundwater along the margins of the Ganges, Meghna and Madhumati rivers, which suffer seasonal incursion of saline water from the coast.

Potential rain-fed recharge is high as annual rainfall is greater than 2,000 mm across the typology; actual recharge is limited by available aquifer storage and also by the presence of low-permeability soils in some places (CGWB 2007; Shamsudduha et al. 2011, 2015). Fig. 17 Schematic of the fluvial influenced deltaic area of the Bengal Basin, with *green-shaded areas* depicting elevated arsenic concentrations. (Coastline outline within inset provided by ESRI)



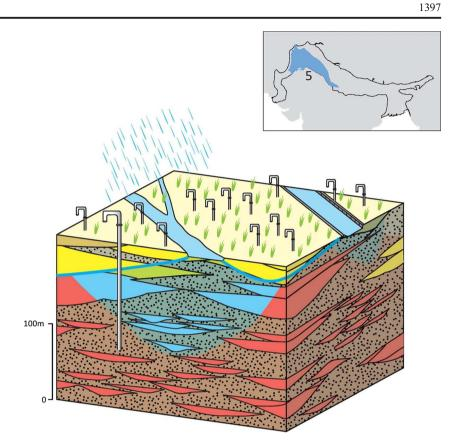
Deeper groundwater, which forms a strategic resource in this typology due to As-contaminated shallow groundwater, receives little modern groundwater recharge (BGS and DPHE 2001; Shah 2008; Hoque and Burgess 2009; Fendorf et al. 2010; Burgess et al. 2010).

Typology 5: the Middle Indus and Upper Ganges IGB plain

The Middle Indus and Upper Ganges typology comprises a highly permeable aquifer stretching across the drier area of the middle Indus and Upper Ganges basins (Fig. 18). The hydraulic conductivity of the aquifer is generally high, often 30-50 m/d and locally up to 50-60 m/d with a high specific yield (10-20%), and with a regional anisotropy ratio of 25-100, though this is much lower in the recent deposits next to modern river channels (Bennett et al. 1969; Sir Mott MacDonald and Partners Ltd. 1982). In contrast to typology 2 within the Upper Indus and the Upper-Middle Ganges, saline groundwater is pervasive in this typology, remote from rivers, and limits fresh groundwater storage available for domestic and agricultural abstraction (Fig. 18). Recharge to the typology is also lower and predominantly from canals and rivers in contrast to the Upper Indus and Upper-Middle Ganges areas, which are predominantly recharged by rainfall. Across the Middle Indus, rainfall is highly seasonal with often less than 25 wet days within a year and average annual rainfall is less than 500 mm; therefore, although rain-fed recharge can occur, it does not dominate. Historically, the aquifer was recharged from the rivers and thick (>100 m) freshwater lenses occur close to the rivers (Sir Mott MacDonald and Partners Ltd. 1985). At present, the aquifer is recharged both from the rivers and the extensive canal network (Basharat 2012; Fig. 18). River flow has diminished due to the high volume diverted to the canal network.

The typology is characterized by pervasive saline groundwater, which restricts groundwater use for abstraction and agriculture. In general, groundwater salinity is < 1,000 mg/L close to the rivers, and >2,500 mg/L away from the influence of the rivers (ISWASRI 2005). Recharge from seepage from the canals can lead to a partial flushing of the shallow groundwater but also to waterlogging and increased salinization in some areas. A complex array of freshwater lenses exists in the upper aquifer, which range from a few metres to tens of metres thick (although generally <30 m) and are laterally extensive over tens to hundreds of metres (Basharat 2012). Elevated natural fluoride and arsenic concentrations as well as nitrate from agricultural practices are common (Gupta et al. 2005). Evaporitic deposits are common within the alluvial stratigraphy and can produce saline groundwater. Groundwater is still extensively used in the typology but subject to greater quality constraints.

Fig. 18 Schematic of the Middle Indus and Upper Ganges aquifer typology, with *red shading* depicting areas of saline groundwater. (Coastline outline within inset provided by ESRI)



Typology 6: the Lower Indus

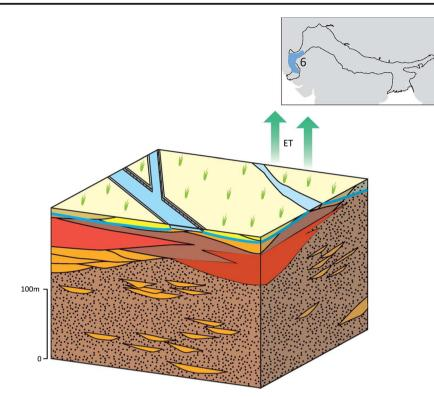
The IGB aquifer within the Lower Indus basin in Pakistan is dominated by the presence of pervasive saline groundwater (IWASRI 2005; Fig. 19). Salinity is especially widespread at depth, and the best probability of finding good quality groundwater is at shallower depths adjacent to existing rivers. The high proportion of fine sands and laterally extensive silt layers (Sir Mott MacDonald and Partners Ltd. 1985; Schroder 1993) in the alluvium stratigraphy within this more distal part of the IGB plain, also means the typology is characterized by lower regional vertical permeability and higher anisotropy ratio (Kh:Kv in the region of 100–500) compared to the Upper and Middle Indus-Ganges aquifer typologies (typologies 2 and 5). The hydraulic conductivity of the typology is generally in the range 1– 20 m/d, and specific yield ranges from 5 to 15% (Bennett et al. 1969; Sir Mott MacDonald and Partners Ltd. 1990).

In contrast to the lower Ganges (typology 4), which receives significant rain-fed recharge, average annual rainfall in the lower Indus typology is low, <250 mm, and evapotranspiration is high (IWASRI 2005). Groundwater recharge from rainfall is, therefore, negligible. Historically, a larger recharge volume came from the Indus River. This process led to thick lenses >50 km wide of freshwater around modern and paleo river channels (Basharat et al. 2014); however, river flow in the Lower Indus has significantly reduced over the last 40 years due to irrigation and surface-water diversions; recharge from the river now occurs to a more limited extent. Recharge to groundwater in the typology derives predominantly from the canal network and leads to extensive water logging (Sir Mott MacDonald and Partners Ltd. 1994). This indirect recharge has led to the development of thin freshwater lenses in some locations as well as increased phreatic salinization where the water table is very shallow. Groundwater salinity is mostly > 2,500 mg/L; however, next to the Indus, and in localized areas, freshwater lenses can exist and groundwater salinities can be <1,000 mg/L (Sir Mott MacDonald and Partners Ltd. 1985; IWASRI 2005). Evaporite sequences which are common throughout the alluvial aquifer, are a secondary source of saline groundwater locally at depth.

Groundwater is used much less extensively in this part of the basin, and the typology is characterized by an area of groundwater-level rise in the IGB aquifer, in strong contrast to other parts of the basin, where abstraction, groundwater storage potential and recharge are higher.

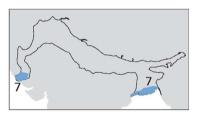
Typology 7: marine-influenced deltaic areas

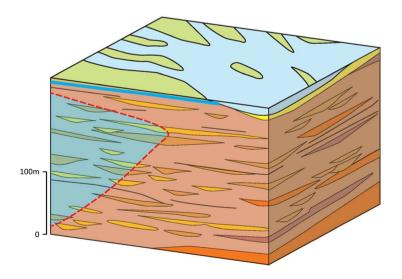
Both coastal margins of the IGB aquifer represent areas of relatively low fresh groundwater potential in the IGB aquifer system (Fig. 20). Salinity greatly limits the fresh groundwater potential of the Holocene alluvial aquifer within this typology along both the Bangladesh and Pakistan coastal margins. The alluvial aquifer in both coastal margins has the lowest Fig. 19 Schematic of the Lower Indus IGB aquifer typology, with *red shading* representing areas of saline groundwater. (Coastline outline within inset provided by ESRI)



hydraulic conductivity (<10 m/d) and specific yield (<5%) as well as the highest anisotropy ratio (20,000) in the IGB aquifer due to the highly stratified nature of the silt and clay sediments, which were deposited within deltaic or marineinfluenced settings. Fluvial channel deposits composed of fine sands are much less prevalent and spatially clustered so that individual channels are typically isolated, rather than connected to adjacent channel units. Whilst groundwater can still flow

Fig. 20 Schematic of typology 7: the marine influence deltaic areas of the IGB aquifer, with the *reddashed line* and *shading* representing the extent of saline groundwater in the typology. (Coastline outline within inset provided by ESRI)





between the channel units through the interbedded sediments, anisotropy is much greater. Overall, the effective aquifer is composed of approximately 70–80% muds and silts, with only 10–20% sands. Depth to groundwater is shallow, typically <3 m bgl. Yields of shallow tubewells, where they are present, remain around 10–30 L/s. Groundwater is not, however, used extensively in the typology, due to high salinity within the Holocene aquifer. The underlying Pleistocene alluvial aquifer horizons within the typology are typically composed of a higher proportion of coarse sands and can offer greater fresh-groundwater potential, but traditionally have not been extensively exploited.

Minor typologies

Four minor typologies describe important aquifer variations along the margin the IGB plain aquifer. These include: the deeper groundwater on the Bengal Basin, the southern marginal alluvium in the Ganges basin, the western Indus basin piedmont, and the Sylhet trough in Bangladesh.

Deeper groundwater in the Bengal Basin

Within the Bengal Basin, deeper groundwater (150-350 m mgl) is an important resource. Across the rest of the IGB alluvial aquifer system, groundwater is rarely used below 150 m mgl; hence, the restriction of much of this report to discussing the shallowest 200 m. However, due to the widespread contamination of shallow groundwater with arsenic and the evidence of low arsenic concentrations in groundwater > 150 m (BGS and DPHE 2001) in much of the Bengal Basin, deeper groundwater is routinely exploited (Fig. 17). The likely extent of this deeper groundwater is shown in Fig. 10 (DPHE 2007; Michael and Voss 2008; Burgess et al. 2010). The hydraulic properties of these deeper, older sediments are variable but as they are typically composed of a higher proportion of coarse sands, their permeability is higher than that of the overlying Holocene alluvial aquifer. Yields of deeper boreholes which penetrate down into the Pleistocene alluvium are often >50 L/s and up to 200 L/s, indicating the significant potential of deeper groundwater in the Bengal Basin. The aquifer here has been represented in models with an effective horizontal hydraulic conductivity of 40 m/d (Michael and Voss 2008).

Deep groundwater is not subject to recent recharge (Hoque and Burgess 2012) and therefore effective monitoring of abstraction is required to manage the resource, and to ensure that substantial groundwater abstraction from deep in the aquifer is sustainable for decades or centuries to come (Ravenscroft et al. 2013). Careful monitoring is also required to ensure the quality of the deep groundwater is sustainable in the long term since there is concern that intensive abstraction alters vertical hydraulic gradients within the aquifer and may locally draw down younger, relatively As-rich shallow groundwater.

The Southern Marginal Alluvium

The southern marginal alluvial aquifer is located south of the Yamuna River along the southern edge of the upper and central Ganges basin (Fig. 21). It is composed of genetically distinct (smectite-rich) sediment derived from basement and basaltic rocks south of the IGB within the Indian craton (Heroy et al. 2003; Saha et al. 2010; Sinha et al. 2014). The effective thickness of the aquifer within the typology can be significantly less than in central parts of the IGB aquifer north of the Yamuna River (typologies 2 and 3). Along the southern edge of the marginal alluvium plain, the effective aquifer thickness can be less than 200 m and as a result the potential groundwater storage is significantly less (Singh 1996; Heroy et al. 2003; Fig. 21). The permeability and specific yield of the marginal aquifer are, however, similar to that within the adjacent IGB plain typologies (hydraulic conductivity typically 20-60 m/d, and specific yield 10-15%). The natural groundwater quality of the typology is generally good. Shallow groundwater is locally saline (TDS >1,000 mg/L) at the western limit of the typology as a consequence of water logging, or in pockets at depth associated with evaporite sequences deposits under previous climates. Groundwater abstraction is much lower in the typology compared to within the adjacent IGB plain.

The Sylhet Basin

The Sylhet Basin forms a discrete typology in the IGB aquifer system which is of significantly lower aquifer hydraulic conductivity <10 m/d and specific yield <5%. The basin is a region of tectonic subsidence, located at the edge of the IGB aquifer in east Bangladesh (Fig. 22). Alluvium within the basin is composed of a high proportion of silts, muds and clays (>60%) deposited in a low energy fluvial and wetland setting (Johnson and Alam 1991; Fig. 22). Higher-permeability channel deposits are typically separated by significant thicknesses (tens of metres) of muds, and individual channel deposits have to be targeted in groundwater development (Johnson and Alam 1991). Depth to groundwater is very shallow (<3 m bgl), with water logging characteristic of the typology. Lower aquifer units are semi-confined or confined and typically have a piezometric head which is above the water-level in the upper aquifer units (BGS and DPHE 2001).

Groundwater abstraction is limited within the typology, as a result of elevated concentrations of methane within groundwater—the Sylhet Basin forming a major gas field in Bangladesh—and also local elevated concentrations of arsenic within shallow groundwater (BGS and DPHE 2001). Abstraction is also limited due to the abundance of surface water from high rainfall. **Fig. 21** Schematic of the southern margin alluvium typology environment. (Coastline outline within inset provided by ESRI)

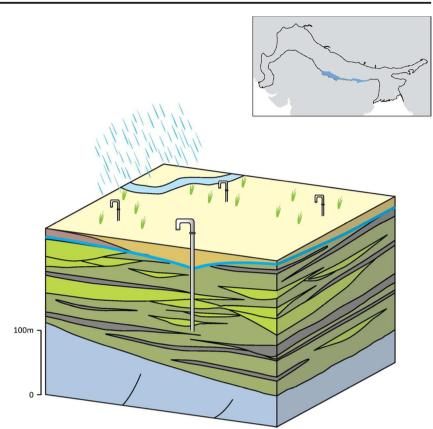
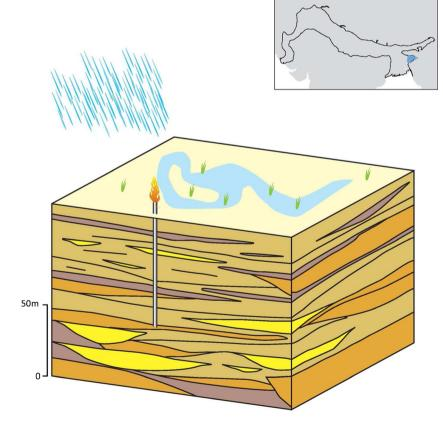


Fig. 22 Schematic of the Sylhet Basin typology environment. (Coastline outline within inset provided by ESRI)



Western Indus Basin piedmont

The Western Indus piedmont forms a relatively narrow band of coarse high permeability deposits along the western margin of the Indus basin comparable in many respects to the Himalaya piedmont along the northern margin of the IGB (typology 1; Fig. 23). In contrast to the Himalaya piedmont, however, average annual rainfall is less than 500 mm in the Western Indus and rain-fed recharge is more limited. Groundwater is generally saline but with local exceptions. Localized recharge occurs from rivers and spate irrigation systems along the piedmont. Depth to groundwater is variable but can be locally deep (>50 m).

Discussion

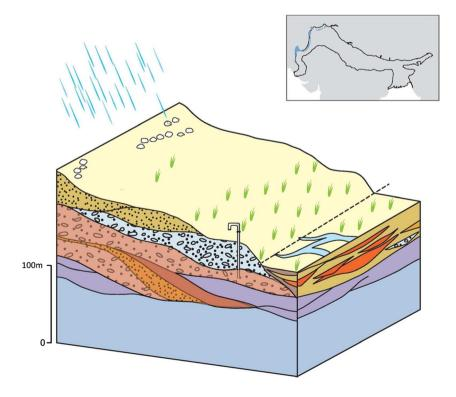
Each of the seven major typologies represents an area of the alluvial aquifer system with a distinct set of challenges and opportunities for groundwater development. The groundwater typologies clearly illustrate the heterogeneity of the IGB aquifer, with specific dynamics and resilience to future changes in abstraction and climate. From a policy perspective, this variability may necessitate a strengthening of scientific and management capacity at local and regional levels in order to mitigate risks and exploit opportunities.

The IGB aquifer system is among the most important water resources in South Asia. As the typologies indicate, parts of the system are highly resilient and, with appropriate

Fig. 23 Schematic of the Western Indus piedmont typology environment, with *red shading* representing areas of saline groundwater. (Coastline outline within inset provided by ESRI)

management, could serve as a sustainable source of water for domestic, agricultural and environmental uses despite on-going changes in climate variability, land-use, and groundwater abstraction. At the same time, other areas of the basin are susceptible to over-extraction and/or major water quality issues. As the typologies indicate, aquifer characteristics vary substantially but in ways that generally do not coincide with political or administrative boundaries. In addition to strong local scientific and management capacity, this suggests the importance of state or regional regulatory mechanisms and legal frameworks that enable tailoring of both surface and groundwater use, development, and management, to local conditions within the broader typologies. Policy considerations of this type will play a major role in, for example, the ability to take advantage of major conjunctive use opportunities in the highly resilient typologies 2 and 3, while avoiding the overdraft and water quality risks observed in other typologies.

Overall, by combining several datasets of aquifer storage, permeability, recharge systems and water quality, the typologies provide a new lens through which to conceptualize largescale aquifer properties, dynamics, and *resilience* of the aquifer system. The typologies can guide appropriate aquifer management strategies. As a starting point, the typologies could be used to help prioritize groundwater monitoring, investigation, and local capacity development as a precursor to policy changes and the eventual development of regionally specific management strategies. Some issues within the IGB aquifer that the typologies help to highlight are discussed further:



Differences in groundwater storage and permeability: resilience to abstraction The typologies intentionally do not include information about groundwater abstraction or pollution pressures, but are restricted to the hydrogeological properties which govern its development potential and make it resilient to changes in climate or abstraction (Foster and MacDonald 2015). The high specific yield of the IGB aquifer means that large volumes of groundwater are stored in the aquifer system-potentially, 20 times the annual flow of the river systems (MacDonald et al. 2016); however, the high permeability makes the aquifer vulnerable to over-exploitation. The typologies illustrate where the resilience to depletion is greatest. For example typology 2 (Upper Indus and Upper Mid Ganges) has a high resilience to change due to the high storage and recharge, which has buffered some of the high rates of groundwater abstraction. This resilience suggests opportunities for conjunctive management that would enable substantial storage and recovery of groundwater if the development of surface irrigation systems can be coordinated with areas of high groundwater use or demand. Typology 5, however (Middle Indus and Upper Ganges), is less resilient to change due to the lower long-term groundwater recharge as highlighted by the strong adverse groundwater response to intensive groundwater abstraction (Rodell et al. 2009; MacDonald et al. 2015). Management strategies within this typology will ultimately need to focus much more on management of the risks and consequences associated with high abstraction. Typology 3 (the Lower Ganges and Mid Brahamaputra) has a high resilience to change, and shows few side effects from over abstraction; therefore, there is potential here for further groundwater abstraction and possibly large-scale conjunctive management subject to further investigations.

Degradation of groundwater quality in the IGB aquifer Two of the greatest constraints to the useable volume of fresh groundwater in the IGB are the presence of saline water at shallow depths and elevated arsenic concentrations. It is estimated that excessive salinity or arsenic occurs over 60% of the IGB aquifer area and four of the seven typologies are severely affected by these groundwater quality constraints (MacDonald et al. 2016). Specific groundwater management strategies are likely to be essential, based on the local conditions-for example, salinity in the Lower Indus requires a different management strategy to the growing issue of salinity in the Middle Indus and Upper Ganges, or salinity in coastal Bangladesh. Even where groundwater is largely of good quality (e.g. Lower Ganges) and much less vulnerable to salinization or the presence of widespread arsenic contamination (e.g. Mid-Brahmaputra), management measures are required to minimize the growing problem of anthropogenic pollution from industry, cities and agriculture. These challenges again highlight the importance of local scientific and management capacities in order to mitigate groundwater quality risks.

Recharge management in low rainfall areas The typologies provide a framework to understand how different management approaches might affect the distribution of recharge in the IGB aquifer and their implications for groundwater quantity and quality. Within areas of the IGB aquifer which receive low annual rainfall-for example, canal leakage dominates groundwater recharge; thus, while policies to line canals and reduce leakage may have a positive impact on water delivery and crop productivity, they often have a negative impact on the groundwater balance through water-logging and subsequent phreatic salinization. Resource management needs to be tailored at the local level to save water through channel linings and focus on areas where return flows are lost to further use, or threaten the quality of drinking water or key environmental flows. The typologies help identify these different impacts of management approaches, and how they relate. Where there is deeper saline water, high abstraction practices can also mobilize older, deeper groundwater into shallow depths, which is evident in the Mid Indus/Upper Ganges typology where high abstraction is being accompanied by increasingly saline water.

Monitoring programmes Changes in groundwater quality and groundwater storage within the IGB aquifer system will generally be gradual (multi-annular and decadal), and monitoring is essential for appropriate and timely policy frameworks to be established that enable a managed response. Continued exploration, testing and monitoring of shallow and deeper groundwater and their interaction with surfacewater sources across the aquifer system are needed to enable timely management systems to be developed to identify and mitigate further degradation. The typologies, which highlight the current status of the IGB aquifer groundwater resource, as well as the major hydrogeological differences across the system, provide a robust framework to inform different capacity development and monitoring requirements within the different parts of the aquifer, to develop effective management strategies at local and regional levels.

Conclusion

The hydrogeological typologies systemize groundwater knowledge of the Indo-Gangetic alluvial aquifer system, and assemble the information most relevant to understanding its resilience. The seven major typologies highlight significant spatial changes in recharge, permeability, storage and groundwater chemistry at a transboundary-scale across the IGB aquifer, and provide an alternative conceptualization of this aquifer system which is traditionally mapped as a single homogeneous highly permeable aquifer at a transboundaryscale. The typologies indicate different potential opportunities for management and sustainable development while also highlighting regions where mitigation is important to address depletion and degradation. Given that water quality degradation is likely to pose a greater threat than depletion for many of the typologies, systematic regular groundwater quality monitoring is fundamental to track changes and adopt appropriate management strategies. Strong scientific and management capacity at local levels, along with the legal and policy frameworks necessary to tailor management to local groundwater and surface-water conditions within typologies, will be essential in order to mitigate risks and take advantage of opportunities.

Acknowledgements This work was supported by the UK Department for International Development (Groundwater Resources in the Indo-Gangetic Basin, grant 202125-108); however, the views expressed do not necessarily reflect the UK Government's official policies. The report is published with the permission of the Executive Director of the British Geological Survey (NERC).

Open Access This article is distributed under the terms of the Creative Commons Attribution 4.0 International License (http://creativecommons.org/licenses/by/4.0/), which permits unrestricted use, distribution, and reproduction in any medium, provided you give appropriate credit to the original author(s) and the source, provide a link to the Creative Commons license, and indicate if changes were made.

References

- Acharyya SK (2005) Arsenic levels in groundwater from Quaternary Alluvium in the Ganga Plain and Bengal Basin, Indian subcontinent: insights into influence of stratigraphy. Gondwana Res 8(1):55–56
- Ahmad N (1993) Water resources of Pakistan. Shahzad Nazir, Lohore, Pakistan 355 pp
- Ahmed N (1995) Groundwater resources of Pakistan. Shahzad Nazir, Lohore, Pakistan 560 pp
- Alam M, Alam MM, Curray JR et al (2003) An overview of the sedimentary geology of the Bengal Basin in relation to the regional tectonic framework and basin-fill history. Sediment Geol 155:179–208
- Allison MA, Khan SR, Goodbred SL Jr, Kuehl SA (2003) Stratigraphic evolution of the late Holocene Ganges-Brahmaputra lower delta plain. Sediment Geol 155:317–342
- Amini M, Abbaspour KC, Berg M, Winkel L, Hug SJ, Hoehn E, Yang H, Johnson CA (2008) Statistical modelling of global geogenic arsenic contamination in groundwater. Environ Sci Technol 42:3669–3675
- Arshad M, Ahmad N, Usman M, Shabbir S (2009) Comparison of water losses between unlined and lined watercourses in Indus Basin of Pakistan. Pak J Agric Sci 46(4):280–284
- BAMWSP (2004) The distribution of arsenic in groundwater in Bangladesh under the Bangladesh Arsenic Mitigation Water Supply Project (BAMWSP). National Arsenic Mitigation Information Centre, Dept. of Public Health and Eng., Dhaka, Bangladesh
- Basharat M (2012) Spatial and temporal appraisal of groundwater depth and quality in LBCD command: issues and option. Pakistan J Eng Appl Sci 11:14–29
- Basharat M, Hassan D, Bajkani AA, Sultan SJ (2014) Surface water and groundwater nexus: groundwater management options for Indus

Basin Irrigation System. Pakistan Water and Power Development Authority, Publication no. 299, International Waterlogging and Salinity Research Institute (IWASRI), Lahore, 155 pp

- BBS and UNICEF (2011) Bangladesh national drinking water quality survey 2009. Bangladesh Bureau of Statistics, Dhaka, Bangladesh, 192 pp
- Bennett GD, Rehman AU, Sheikh JA, Ali S (1969) Analysis of pumping tests in the Punjab region of west Pakistan. US Geol Surv Water Suppl Pap 1608-G
- BGS and DPHE (2001) Arsenic contamination of groundwater in Bangladesh. British Geological Survey technical report WC-00-19, BGS, Keyworth, UK
- Bhattacharya P, Mukherjee A, Mukherjee AB (2011) Arsenic contaminated groundwater of India. In: Nriagu J (ed) Encyclopedia of environmental health. Elsevier, Amsterdam, pp 150–164
- Borja A (2004) The European water framework directive: a challenge for nearshore, coastal and continental shelf research. Cont Shelf Res 25(14):1768–1783
- Burgess WG, Hoque MA, Michael HA, Voss CI, Breit GN, Ahmed KM (2010) Vulnerability of deep groundwater in the Bengal Aquifer System to contamination by arsenic. Nat Geosci 3:83–87
- CGWB (2007) Ground water scenario, India. CGWB, Ministry of Water Resources, Government of India, New Delhi
- CGWB (2010) Groundwater quality in shallow aquifers of India. Central Groundwater Board, Ministry of Water Resources, New Delhi
- CGWB (2012) Aquifer systems of India. Central Groundwater Board, Ministry of Water Resources, New Delhi
- Chaturvedi RS (1973) A note on the investigation of ground water resources in western districts of Uttar Pradesh. Annual report, U.P. Irrigation Research Institute, Roorkee, India, pp 86–122
- Chaudhri AU (1966) Analysis of hydrologic performance tests in unconfined aquifers, MSc Thesis, University of Arizona, Tucson, AZ
- Chilton PJ (1986) Pakistan Scavenger wells pilot project: an introductory note for BGS staff. BGS technical report WD/0S/86/16, BGS, Keyworth, UK, 21 pp
- Clift PD, Giosan L (2013) Sediment fluxes and buffering the post-glacial Indus Basin. Basin Res 25:1–18
- Clyma W, Ali A, Ashraf M (1975) Watercourse losses. In: Proceedings of CENTO Panel Meeting of the Optimum Use of Water in Agriculture. Nuclear Institute of Agriculture and Biology, Faisalabad, Pakistan, March 15, 1975
- Datta PS, Goel PS (1977) Groundwater recharge in Panjab State (India) using tritium tracer. Nord Hydrol 8:236–255
- Day JBW (1971) A preliminary assessment of gw resources of the Tarai East of the Dauney Hills, Nawal Parasi District, Nepal. IGS report WD/71/7, IGS, Saint-Mandé, France, 19 pp
- Dhiman SC (2012) Aquifer systems of India. CGWB, Ministry of Water Resources, Gov of India, New Delhi, 111 pp
- Döll P, Fiedler K (2008) Global-scale modelling of groundwater recharge. Hydrol Earth Syst Sci 12:863–885
- DPHE (2007) Final Report on development of deep aquifer database and preliminary deep aquifer map. DPHE, Dahka, Bangladesh, 173 pp
- FAO (1992) The use of saline waters for crop production. FAO irrigation and drainage paper 48. FAO, Rome, 128 pp
- FAO (2012) Irrigation in Southern and Eastern Asia in Figs. AQUASTAT Survey 2011, FAO water reports 37, FAO, Rome, 512 pp
- FAO AQUASTAT (2014) Irrigation and drainage. Food and Agriculture Organization of the United Nations. http://www.fao.org/nr/water/ aquastat/main/index.stm. Accessed Feb 2015
- Fendorf S, Michael HA, van Geen A (2010) Spatial and temporal variations of groundwater arsenic in South and Southeast Asia. Science 328:1123–1127. doi:10.1126/science.1172974
- Foster S, MacDonald AM (2014) The 'water security' dialogue: why it needs to be better informed about groundwater. Hydrogeol J 22(7): 1489–1492

- France-Lanord C (1993) Evolution of the Himalaya since Miocene time: isotopic and sedimentological evidence from the Bengal Fan. Geol Soc London Spec Pub. doi: 10.1144/GSL.SP.1993.074.01.40
- Garduño H, Foster S, Raj P, van Steenbergen F (2009) Addressing groundwater depletion through community-based management actions in the weathered granitic basement aquifer of drought-prone Andhra Predesh – India. GW-MATE Case Profile Collection, Number 19, World Bank, Washington, DC
- Geoconsult (2012) Study of tube well inventory of 22 Terai and Inner Terai Districts, Nepal. Government of Nepal Ministry of Irrigation Groundwater Resources Development Board, Katmandu, Nepal, 69 pp
- Goel PS, Datta PS, Tanwar BS (1977) Measurement of vertical recharge to groundwater in Haryana State (India) using tritium tracer. Nord Hydrol 8:211–224
- Goodbred SL (2003) Response of the Ganges dispersal system to climate change: a source to sink view since the last interstade. Sediment Geol 162(1–2):83–104
- Goodbred AL, Kuehl SA (2000) The significance of large sediment supply, active tectonism and eustasy on margin sequence development: Late Quaternary stratigraphy and evolution of the Ganges-Brahmaputra delta. Sediment Geol 133:227–248
- Grey DRC, Bath AH, Oliver D (1979) Tubewell deterioration in salinity control and reclamation projects, Pakistan. IGS report, WD/OS/79/ 20, IGS, Saint-Mandé, France, 24 pp
- Groundwater Development Consultants (GDC) (1994) Reassessment of the GW development strategy for irrigation in the Terai, vol 6 maps, April 1994. GDC, Harare, Zimbabwe
- Gupta SK, Deshpande RD, Agarwal M, Raval BR (2005) Origin of high fluoride in groundwater in the North Gujurat-Cambay region, India. Hydrogeol J 13:596–605
- Gurung JK, Ishiga H, Khadka MS (2005) Geological and geochemical examination of arsenic contamination in groundwater in the Holocene Terai Basin, Nepal. Environ Geol 49:98–113
- Harvey CF et al (2006) Groundwater dynamics and arsenic contamination in Bangladesh. Chem Geol 228:112–136
- Heroy D, Kuehl SA, Goodbred SL Jr (2003) Mineralogy of the Ganges and Brahmaputra rivers: implications for river switching and Late Quaternary climate change. Sediment Geol 155:343–359
- Hoque MA, Burgess W (2009) Provenance and travel time of groundwater pumped from 'arsenic safe' depths in the aquifer of southern Bangladesh: aquifer representation to assess security of supply. University College London, London
- Hoque MA, Burgess WG (2012) ¹⁴C dating of deep groundwater in the Bengal Aquifer System, Bangladesh: implications for aquifer anisotropy, recharge sources and sustainability. J Hydrol 444–445:209–220
- IWASRI (2005) Drainage atlas of Pakistan. International Water Logging and Salinity Research Institute, Lahore, Pakistan
- Johnson YJ, Alam AMN (1991) Sedimentation and tectonics of the Sylhet Trough, Bangladesh. Geol Soc Am Bull 103:1513–1527
- Jones PH (1985) Geology and groundwater resources of Bangladesh. WB South Asian Region and P.H. Jones, Baton Rouge, LA, 60 pp
- Jones PD, Harris I (2013) University of East Anglia Climatic Research Unit; CRU TS3.21: Climatic Research Unit (CRU) time-series (TS) version 3.21 of high-resolution gridded data of month-by-month variation in climate (Jan. 1901–Dec. 2012). NCAS British Atmospheric Data Centre, Harwell Oxford, UK. doi:10.5285/ D0E1585D-3417-485F-87AE-4FCECF10A992
- Jurriens R, Mollinga PP (1996) Scarcity by design: protective irrigation in India and Pakistan. ICID J 45(2):31–53
- Khan S, Rana T, Gabriel HF, Ullah MK (2008) Hydrogeologic assessment of escalating gw exploitation in the Indus Basin, Pakistan. Hydrogeol J 16(8):1635–1654
- Khan MR, Voss CI, Yu W, Michael HA (2014) Water resources management in the Ganges Basin: a comparison of three strategies for

conjunctive use of groundwater and surface water. Water Resour Manag. doi:10.1007/s11269-014-0537-y

- Kumar CP, Seethapathi PV (2002) Assessment of natural groundwater recharge in Upper Ganges canal Command Area. J Appl Hydrol 15(4):13–20
- Kumar P, Kumar M, Ramanathan AL, Tsujimura M (2010) Tracing the factors responsible for arsenic enrichment in groundwater of the middle Gangentic Plain, India: a source identification perspective. Environ Geochem Health 32:129–146
- Kumar MR, Mishra DC, Singh B (2014) Lithosphere, crust and basement ridges across the Ganga and Indus basins and seismicity along the Himalayan front, India and Western Fold Belt, Pakistan. J Asian Earth Sci 75(5):126–140
- Lapworth DJ, MacDonald AM, Krishan G, Rao MS, Gooddy DC, Darling WG (2015) Groundwater recharge and age-depth profiles of intensively exploited groundwater resources in northwest India. Geophys Res Lett 42(18):7554–7562
- Lawrence AR (1985) The problem of the high nitrate groundwater in the phreatic aquifer of Delhi, India, IGS report, WD/OS/85/8, 18 pp
- Lovelock PER, Murti PK (1972) Results of the spring 1972 groundwater survey in Nawalur, South Central Nepal. IGS report, WD/72/7, IGS, Saint-Mandé, France, 44 pp
- MacDonald AM, Bonsor HC, Ó Dochartaigh BE, Taylor RG (2012) Quantitative maps of groundwater resources in Africa. Environ Res Lett 7:024009
- MacDonald AM, Bonsor HC, Taylor R, Shamsudduha M, Burgess WG, Ahmed KM, Mukherjee A, Zahid A, Lapworth D, Gopal K, Rao MS, Moench M, Bricker SH, Yadav SK, Satyal Y, Smith L, Dixit A, Bell R, van Steenbergen F, Basharat M, Gohar MS, Tucker J, Calow RC, Maurice L (2015) Groundwater resources in the Indo-Gangetic Basin: resilience to climate change and abstraction. British Geological Survey open report, OR/15/047, BGS, Keyworth, UK, 58 pp
- MacDonald AM, Bonsor HC, Ahmed KM, Burgess WG, Basharat M, Calow RC, Dixit A, Foster SSD, Gopal K, Lapworth DJ, Lark RM, Moench M, Mukherjee A, Rao MS, Shamsudduha M, Smith L, Taylor RG, Tucker J, van Steenbergen F, Yadav SK (2016) Groundwater depletion and quality in the Indo-Gangetic Basin from in situ observations. Nat Geosci 9. doi: 10.1038/NGEO2791
- Mahanta C, Sathe S, Bhattacharya P (2012) Grain size, mineralogy and sediment composition as factors controlling release and mobilisation of Arsenic in an aquifer regime of the Brahmaputra floodplains, northeastern India. JNU Indo-Australia Workshop 2013, New Dehli, February 2013
- Malmberg GT (1975) Reclamation by tubewell drainage in Rechna Doab and adjacent areas, Punjab region, Pakistan. US Geol Surv Water Supply Pap 1608-O
- McArthur JM, Banerjeeb DM, Hudson-Edwardsc KA, Mishrab R, Purohitb R, Ravenscroftd P, Cronine A, Howartha RJ, Chatterjeef A, Talukderf T, Lowryg D, Houghtona S, Chadhahet DK (2004) Natural organic matter in sedimentary basins and its relation to arsenic in anoxic groundwater: the example of West Bengal and its worldwide implications. Appl Geochem 19(8):1255–1293
- Michael HA, Voss CI (2008) Evaluation of the sustainability of deep groundwater as an arsenic-safe resource in the Bengal Basin. PNAS 105(25):8531–8536
- Michael HA, Voss CI (2009a) Controls on groundwater flow in the Bengal Basin of India and Bangladesh: regional modelling analysis. Hydrogeol J 17(7):1561–1577
- Michael HA, Voss CI (2009b) Estimation of regional-scale flow properties in Bengal Basin of India and Bangladesh. Hydrogeol J 17(6): 1329–1346
- Moss B, Stephen D, Alvarez C et al (2003) The determination of ecological status in shallow lakes: a tested system (ECOFRAME) for

implementation of the European Water Framework Directive. Aquatic Conserv 13(6). doi: 10.1002/aqc.592

- Mukherjee A, Fryar AE, Scanlon BR, Bhattacharya P, Bhattacharya A (2011) Elevated arsenic in deeper groundwater of western Bengal basin, India: extents and controls from regional to local-scale. Appl Geochem 26:600–613
- Mukherjee A, Saha D, Harvey CF, Taylor RG, Ahmed KM, Bhanja SN (2015) Groundwater systems of the Indian sub-continent. J Hydrol 4(A):1–14
- Narula KK, Gosain AK (2013) Modelling hydrology, groundwater recharge and non-point nitrate loadings in the Himalayan Upper Yamanu basin. Sci Total Environ. doi:10.1016/j.scitotenv2013.01. 022
- Niwas SRI, Singhal DC (1985) Aquifer transmissivity of porous media from resistivity data. J Hydrol 82:143–153
- Ó Dochartaigh BE, MacDonald AM, Fitzsimons V, Ward R (2015) Scotland's aquifers and groundwater bodies. British Geological Survey open report OR/15/028, BGS, Keyworth, UK, 76 pp
- Ó Dochartaigh BE, MacDonald AM, Darling WG, Hughes AG, Li JX, Shi LA (2010) Determining groundwater degradation from irrigation in desert-marginal northern China. Hydrogeol J 18:1939–1952
- Pokhre D, Bhandari BS, Viraraghavan T (2009) Arsenic contamination of groundwater in the Terai region of Nepal: an overview of health concerns and treatment options. Environ Int 35:157–161
- Quereshi AS, Gill MA, Sarwar A (2008) Sustainable groundwater management in Pakistan: challenges and opportunities. Irrig Drain 59: 107–116
- Qureshi AS, McCornick PG, Sarwar A, Sharma BR (2010) Challenges and prospects of sustainable groundwater management in the Indus Basin, Pakistan. Water Resour Manag 24:1551–1569
- Raj P (2011) Groundwater resource assessment, categories and typologies: case study, Andhra Pradesh, India. Environ Monit Assess 173(1–4):777–788
- Ravenscroft P (2007) Predicting the global extent of arsenic pollution of groundwater and its potential impact on human health. UNICEF report, INICEF, New York
- Ravenscroft P, Burgess WG, Ahmed KM, Burren M, Perrin J (2004) Arsenic in groundwater of the Bengal Basin, Bangladesh: distribution, field relations, and hydrogeological setting. Hydrogeol J 13: 727–751
- Ravenscroft P, Ahmed, KM, Samad MA (2009) Groundwater: quantity and quality issues affecting water supply. Working document 9. Sector Development Plan (FY 2011–25), Water Supply and Sanitation Sector in Bangladesh. Policy Support Unit, Local Government Division, Government of Bangladesh, Dhaka
- Ravenscroft P, McArthur JM, Hoque MA (2013) Stable groundwater quality in deep aquifers of southern Bangladesh: the case against sustainable abstraction. Sci Total Environ 454–456:627–638
- Raza A, Latif M, Shakir AS (2013) Long-term effectiveness of lining tertiary canals in the Indus Basin of Pakistan. Irrig Drain 62:16–24
- Revelle R, Lakshminarayana V (1975) The Ganges water machine. Science 188:611–616
- Rodell M, Velicogna I, Famiglietti JS (2009) Satellite-based estimates of groundwater depletion in India. Nature 460:999–1002
- Saha D, Dhar YR, Vittala SS (2010) Delineation of groundwater development potential zones in parts of marginal Ganga Alluvial Plain in South Bihar, eastern India. Environ Monit Assess 165:179–191
- Saha D, Sahu S, Chandra PC (2011) As-safe alternate aquifers and their hydraulic characteristics in contaminated areas of Middle Ganga Plain, eastern India. Environ Monit Assess 175:331–348
- Sahu S, Saha D (2014) Geomorphic, stratigraphic and sedimentologic evidences of tectonic activity in the Sone-Ganga alluvial tract in the Middle Ganga Plain, India. J Earth Syst Sci 123(6):1335–1347
- Samadder RK, Kumar S, Gupta RP (2011) Paleochannels and their potential for artificial recharge in the Western Ganga Plains. J Hydrol 400:154–164

- Sarma JN (2005) Fluvial process and morphology of the Brahmaputra River in Assam, India. Geomorphology 70:226–256
- Schroder JF (1993) Himalaya to the Sea: geomorphology and the Quaternary of Pakistan in the regional context. In: Schroder JF (ed) Himalaya to the sea: geology, geomorphology and the Quaternary. Routledge, New York, pp 1–28
- Shah BA (2008) Role of Quaternary stratigraphy on arseniccontaminated groundwater from parts of the Middle Ganga Plain, UP-Bihar, India. Environ Geol 53:1553–1561
- Shah T (2009) Climate change and groundwater: India's opportunities for mitigation and adaptation. Environ Res Lett 4. doi: 10.1088/1748-9326/4/3/035005
- Shamsudduha M, Taylor R, Ahmed KM, Zahid (2011) The impact of intensive abstraction on recharge to a shallow regional aquifer system: evidence from Bangladesh. Hydrogeol J 19:901–916
- Shamsudduha M, Taylor RG, Chandler R (2015) A generalised regression model of arsenic variations in the shallow groundwater of Bangladesh. Water Resour Res 51:685–703
- Shrestha SD, Brikowski T, Smith L, Shei T-C (2004) Grain size constraints on arsenic concentration in shallow wells of Nawalparasi Nepal. J Nepal Geologic Soc 30:93–98
- Shukla UK, Singh IB, Sharma M, Shamra S (2001) A model of alluvial megafan sedimentation: Ganga megafan. Sediment Geol 144:243– 262
- Siebert S, Döl P, Feick S et al (2007) Global map of irrigation areas version 4.0.1. Johann Wolfgang Goethe University, Frankfurt am Main, Germany; FAO, Rome
- Singh IB (1996) Geological evolution of Ganga Plain: an overview. J Palaeontol Soc India 41:99–137
- Singh IB (2007) The Ganga River. In: Gupta A (ed) Large rivers: geomorphology and management. Wiley, Chichester, UK, 689 pp
- Singh IB, Srivastava P, Sharma S et al (1999) Upland interfluve (Doab) deposition: alternative model to muddy overbank deposits. Facies 40:197–211
- Singhal DC, Israil M, Sharma VK, Kumar B (2010) Evaluation of gw resource and estimation of its potential in Pathri Rao watershed, district Haridwar (Uttarakhand). Curr Sci 98(2):162–171
- Sinha R, Gibling MR, Tandon SK, Jain V, Dasgupta AS (2005a) Quaternary stratigraphy and sedimentology of the Kotra Section on the Betwa River, Southern Gangetic Plains, Uttar Pradesh. J Geologic Soc India 65:441–450
- Sinha R, Jain V, Babu GP, Ghosh S (2005b) Geomorphic characterization and diversity of the fluvial systems of the Gangetic plains. Geomorphology 70:207–225
- Sinha R, Tandon SK, Gibling R, Bhattacharjee PS, Dasgupta AS (2005c) Late Quaternary geology and alluvial stratigraphy of the Ganga basin, Himalayan. Geology 26(1):223–240
- Sinha R, Kettanah MR, Gibling SK et al (2014) Craton-derived alluvium as a major sediment source in the Himalaya Foreland Basin of India. GSA Bull 121(11–12):1596–1610
- Sir Mott MacDonald and Partners Ltd. (1984) LBOD Stage 1 Project, Project Preparation. Annex 6. Mott MacDonald, Croydon, UK
- Sir Mott MacDonald and Partners Ltd. (1985) LBOD Stage 1 Project, Additional Preparation. Final report. Mott MacDonald, Croydon, UK
- Sir Mott MacDonald and Partners Ltd. (1990) LBOD Stage 1 Project, Mirpurkhas, pilot study: hydrogeology, special wells, preliminary well design, well numbers and spacing. Technical report annexes 1–6, Mott MacDonald, Croydon, UK
- Sir Mott MacDonald and Partners Ltd. (1994) LBOD Stage 1 Project. Assistance to SCARPS Monitoring Organisation (SMO). July 1994, Final report, Mott MacDonald, Croydon, UK
- Sir Mott MacDonald & Partners Ltd. (1982) Second Tubewell Project, Final report vol III, groundwater, Mott MacDonald, Croydon, UK, 53 pp

- Srivastava P, Singh IB, Sharma S, Shukla UK, Singhvi AK (2003) Late Pleistocene-Holocene changes in the interfluve areas of the central Ganga Plain, India. Geomorphology 54:279–292
- Srivastava P, Kumar Pal D, Manini Aruche K et al (2015) Soils of the Indo-Gangetic Plain: a pedogenic response to landscape stability, climatic variability and anthropogenic activity during the Holocene. Earth Sci Rev. doi: 10.1016/j.earscirev.2014.10.010
- Struckmeier W, Richts A (2008) Groundwater resources of the World (1: 25,000,000). World Wide Hydrogeological Mapping and Assessment Programme, UNESCO, Paris; BGR, Hanover, Germany
- Struckmeier WF, Gillrich WH, Gun JvD et al (2006) Groundwater resources of the world: transboundary aquifer systems 1—50, 000,000. Special edition of the 4th World Water Forum, Mexico City. Available from: http://www.whymap.org. Accessed 9 February 2015
- Tiwari VM, Whar J, Swenson S (2009) Dwindling groundwater resources in northern India, from satellite gravity observations. Geophys Res Lett 36:L18401. doi:10.1029/2009GL039401
- UKTAG (2011) UK Technical Advisory Group on the Water Framework Directive: defining and reporting on groundwater bodies. UKTAGE working paper, UKTAG, 10 pp. https://www.wfduk.org. Accessed February 2017

- Valdiya KS (2002) Emergence and evolution of Himalaya: reconstructing history in the light of recent studies. Prog Phys Geogr 26(3):60
- Vincent C, Heinrich H, Edwards A, Nygaard K, Haythornthwaite J (2002) Guidance on typology, reference conditions and classification systems for transitional and coastal waters. CIS Working Group 2.4 (COAST), Common Implementation Strategy of the Water Framework Directive, European Commission, Brussels, 119 pp
- Wada Y, van Beek LPH, van Kempen CM, Reckman JWTM, Vasak S, Bierkens MFP (2010) Global depletion of groundwater resources. Geophys Res Lett 37:L20402
- WAPDA (2001) Hydrogeological map of Pakistan (scale 1:250,000). Directorate of Hydrogeology, WAPDA, Lahore, Pakistan
- Wendland F, Blum A, Coetsiers M et al (2008) European aquifer typology: a practical framework for an overview of major groundwater composition at European scale. Environ Geol 55:77–85. doi:10. 1007/s00254-007-0966-5
- WHO (2003) Guidelines for drinking water quality: recommendations, 3rd edn., vol 1. WHO, Geneva, 366 pp
- WWF (2015) Problems and prospects of saving water and energy in agriculture in Upper Ganga River Basin. Executive summary, 9 pp. http://assets.wwfindia.org/downloads/water_and_energy_use_ efficiency_study.pdf. Accessed February 2015