

. .

Natural Environment Research Council

INSTITUTE OF FRESHWATER ECOLOGY River Laboratory, East Stoke, Wareham, Dorset BH20 6BB

Tel: 0929 462314 Fax: 0929 462180

An investigation of the control of Crassula helmsii by herbicidal chemicals (with interim guidelines on control) - final report

F.H. Dawson PhD, CBiol, FIBiol P. Henville

Project leader: Report date: Report to: F.H. Dawson September 1989 (revised Feb 1991) Chief Scientist Directorate Nature Conservancy Council - nominated officer (P J Boon previously Mrs M Palmer) HF3-03-374(38) RL/T11053a1/2 revision T11053g5 (T11053g1,T11003a1)

Library Farry House :

Contract No: IFE Report Ref: TFS Project No:

This is an unpublished report and should not be cited without permission, which should be sought through the Director of the Institute of Freshwater Ecology in the first instance.

The Institute of Freshwater Ecology is part of the Terrestrial and Freshwater Sciences Directorate of the Natural Environment Research Council.

Summary

Crassula helmsii is an aggressive alien aquatic or 'amphibious' plant which has invaded Britain and is rapidly increasing its distribution. It grows both as tall underwater stands and in shallow water or on damp soil, as a short dense mono-specific sward which smothers out native flora and markedly affects the habitat for fauna. By January 1991 it had invaded c 270 aquatic areas with the frequency of new sites being invaded still doubling about every two years. Many factors have influenced the rate of recording but the continuing enthusiasm of local botanists and environmentalists is important and must be maintained. The type of sites invaded are predominantly small ponds, (about a third of which may dry down seasonally), in agricultural areas although many are in private estates and c. 40 in nature reserves, the remaining sites are lakes, ponds and canals.

Primary introductions probably resulted a wide range of human activities associated with water including water gardening and fishing whereas secondary or local introduction may also involve transfer by local wildlife; the mechanisms of transfer need further study if a successful control stratagy is to be developed.

Tank and field trials to control C. helmsii compared the effectiveness of all available Approved aquatic herbicides and showed the high herbicide resistance of drying turves and emergent stands, for which only glyphosate producing any noticeable degree of control. The growth of submerged stands were however rapidly suppressed using diquat or diquat-alginate although buds on separated shoots started to regrow over subsequent weeks before finally dying; these 'propagules' may enhance spread of the plant and be a source of 'reinfection' of control areas and should therefore be contained by eg. a mesh fence. The commercial chemical hydrogen peroxide were also tested because the absence of toxic or long-term residues made it suitable for nature reserves but only scorching of plant material occurred ie direct control, and growth was therefore unfortunately only suppressed temporarily. Other chemicals, trials with approved additives or new user trials with manufacturers, should be undertaken. Field observations of other techniques were made such as shading material which was very successful for small areas whereas for example flame-throwers were laborious, expensive, and not effective. Suggested provisional guidelines have been produced for the control of Crassula helmsii at sites with differing degrees of dominance.

Proposals are given for improvements in control of emergent stands, for further full field trials on the elimination of this plant from sites at which it currently dominates, on the strategy for further monitoring and controlling invasive plants in nature reserves, on the development of herbicidal chemicals with minimal and non persistent by-products, but most importantly the assessment of the vulnerability of estuaries to invasion by this plant and an advisory leaflet. Firm measures are considered necessary to halt its further spread, particularly to vulnerable northern regions.

Table of Contents

.

		Summary	1
1.	1.1 1.2	0	3 4
2.	2.1 2.2 2.3	y	5 9 11
3.	3.3	Results Tank trials Site surveys Field control trials Current distribution and expansion rate	12 16 35 37
4.		Discussion, conclusion and recommendation	43
5.		Proposed guidelines for control of <i>Crassula</i> at sites of varying size and dominance	helmsii 47
6.		Acknowledgements	50
7.		References	50

Appendices

•

I	Photocopies of labels of Approved aquatic herbicides used in trials	51
II	Occurrence of Crassula helmsii by vice county	74
III	The Characterization of Water Chemistry of ponds	87
IV	Crassula Watch Nos 1, 2 and 3	95
v	Proposal for herbicide treatment of a field site	107

.

1. INTRODUCTION

1.1. Background

Crassula helmsii (T. Kirk) Cockayne, is expanding its distribution very rapidly in the UK but particularly from the South East half of the country. It is generally available from aquatic centres as an 'oxygenator plant' for ponds. It appears to be easily distributed to natural areas where it grows vigorously without an overwinter period of rest or die-back. It is found in a wide range of habitats from acid to alkaline waters of ponds and lakes; experimentally, it will grow well in flowing waters, and it is known from semi-saline sites and will tolerate intermittent or half- saline conditions. Its occurrence in the UK has been recorded in c_{1} 25 sites in 14 nature reserves or national parks. It does not appear to be just another invading aquatic plant because its vigorous growth, as a short dense sward, rapidly dominates aquatic areas. It has been recorded to date growing both on damp ground to 0.5 m above water levels and to depths of over 3 m depending upon conditions. Detailed data from one study site suggest that within four years of its invasion, 80% of native species are out-competed whilst another suggests that within ten years, all other species can be lost. No site once dominated has yet returned from near total domination, as would be expected by comparison to the invasion of previous aquatic species. From this evidence it is important that the spread of this plant should be restricted and stopped as soon as possible before it becomes a universal problem of nature reserves.

A full investigation of this plant would probably

- 1. confirm the distributional status, extent of invasion and suppression of native flora and fauna;
- 2. establish the dispersal mechanisms and vulnerability of sites at the local and regional level;
- determine the potential habitat range, genetic variation and seasonal cycle through extending the study of its biology;
- 4. develop effective control techniques and programmes compatible with the aims of nature conservation.

However with its continuing rapid expansion, it was thought necessary that extreme measures of control should be immediately considered, ie the use of herbicides in nature reserves, and that guidelines on control should be developed.

1.2. Objectives

The objectives of this report are to:

- 1. investigate a control technique using herbicidal chemicals,
- 2. make recommendations for their use in nature reserves and
- 3. to produce a preliminary version of guidelines for the general control of this plant.

The methods, experimental design and work programme include:

- (a) undertaking tank-trials on the control of emergent and submerged stands of *C*. *helmsii* using proprietary approved aquatic herbicides and other suitable herbicidal compounds;
- (b) undertaking field trials over a wide geographic range of sites and water levels (-3 m to +0.7 m) using the most suitable chemical(s) above;
- (c) coordinating control attempts by other field personnel (marked 'a' in Appendix II), synthesizing results and producing general control recommendations.
- (d) maintaining records of plant distribution and continuing to assess both the rate of expansion and the type of sites invaded.

Several field sites (c. 8) over a wide geographic and habitat range (Table 4.), were proposed for appraisal visits to assess their suitability for herbicide field trials. These took place after discussion with local NCC representative (eg. ARO), owner and, as necessary, with permission from the relevant Regional Water Authority (now the National Rivers Authority).

In fulfilment of the contract, the output included an interim report (in December 1988 (Dawson 1988a) and this final report which includes:

- (a) Results of tank and field herbicide trials with proposals for control recommendations and further studies.
- (b) A synthesis of results of field trials with current best recommendations (interim guidelines) for control. Verbal advice on control would continue to be given during the contract period.
- (c) Current distribution of plant occurrences, NGR site references, current status of plant at sites and possible year of invasion or first record i.e. records and an assessment of the rate of expansion to July 1989 (updated to January 1991).

In addition this commission is being supported by:

- continuing the production of the short bulletins 'Crassula Watch' (Appendix IV) and circulating it to those interested
- to maintaining distribution records and the scientific publication of results.

2. METHODS AND MATERIALS

2.1. Tank trials

Emergent (7) and submerged (7) stands of C. helmsii were grown in large domestic water tanks (0.6 x 1.0 x 0.55 m deep, 300 l). The latter were set out in an east to west line on grass in a light 'quadrangle' away from normal access and without direct drainage towards any water body. Plant material was collected as turves from shallow (emergent form) and deeper (submerged form) water in Mockbeggar Pond just outside the New Forest, Hampshire, in June 1988, January 1989 and Summer 1989. Turves were transported sealed in suitably sized thick polythene bags and placed in pairs in each of the tanks. Turves of the 'shallow water' or emergent stands were placed on wooden boards fitted half way down the tank and filled with 'hard' tap water to three quarters to create shallow water but not shaded conditions. Turves of 'deep water' or submerged stands were placed upon the beds of tanks which were then completely filled with water. Water levels were maintained weekly at the above levels by addition of tap water as necessary. Plant nutrients and total hardness were monitored and replenished to maintain good plant growth by the addition of c. 10 ml of a commercial general 8-4-4 fertilizer (Liquinure, Fisons, Ipswich) every ten days following additions of 'hard' tap water. Herbicides and chemicals were applied in an appropriate manner at the maximum permitted dose rates after growing for 6 - 20 weeks from collection from the field site (Tables 1, 2, 3, Appendix I). An additional tank trial using glyphosate at the increased dose rates of x5 and x10 were also undertaken. The dose rates were either calculated according to individual tank volumes i.e. 0.23 m^3 and 0.3 m^3 or surface areas of tank i.e. 0.58-0.62 m^2 and 0.60-0.65 m^2 for emergent and submerged plants respectively; this was necessary due to sagging of the 'deep water' tanks which were filled to above their normal working level, i.e. completely full.

Assessments of the effectiveness of herbicides were made regularly both visually and recorded photographically. Chemical characterization of the water from nutrient release in particular was initially undertaken every two days but subsequently at less frequent intervals (see field data collection techniques and Appendix III).

Plant material was carefully removed for assessment of fresh and dry weight (105°C); samples were sorted, by hand, to remove any stones, etc. originating from field collection sites. Water from the tanks was disposed of in a specially-constructed soakaway.

Table 1. The use and normal application time of chemicals and approved herbicides for the tank (T) or field (F) trials for the control of *Crassula helmsii* (see relevant data from product labels, Appendix 1) Key

/ = additional months to MAFF Guidelines - see label

? = months not included in label but in MAFF Guidelines

= additional months in special circumstances eg 'off-label' use (this may to apply to other herbicides

Chemical	Use						Mo	ont	th	oí	E 4	/bļ	21:	ica	at	ioı	n		• .	
	Terres- trial	Mar	ginal	Aquat	ic															
	bracken dock	mono	dicot	free floating	sub- merged	Algae	J	F	М	A	М	J	J	A	S	0	N	D	(Tai	nk
Herbicides																			o Fie	
asulam	x				• .						x	x	x	x					Т	
2,4-D amine (not oil ba		x	x								/	x	x	x	x				T	F
dalapon		x			. · ·					x	x	x	x	x	x				Т	
dichlobenil	L			-	x				x	x	x	?		,				•	Т	F
diquat				x	x	x	x	x	x	x	x	x	x	x	x	х	x	x	Т	F
diquat-algi	inate				x		x	x	x	x	x	x	x	x	x	x	x	x	Т	F
glyphosate	x	x	x		·		•	•		•		•	x	x	x	•		•	Ť	F
terbutryne				x	x	x				x	x								Ť	F
Chemicals		•		· .																
hydrogen pe	eroxide		(x)	(x)	(x)	(x)													Т	F

Footnotes

1. The herbicide chlorthiamid is no longer available.

- 2. Fosamine ammonium was considered unsuitable being used only for control of deciduous trees and shrubs near water.
- 3. Maleic hydrazide was considered inappropriate and is used as a growth retardant for bank side grasses.

Table 2. Dose rates of active ingredient and product for those approved herbicides and chemicals used in hand applicators in various trials for control of *Crassula helmsii* (see also relevant data from product label - Appendix 1)

(1 g m-3 = 1 mg L = 1 ppm) (* = see Dawson & Warman 1987)

Herbicides Product Used Dose Water with dose rate Manufacturers Rates Dilution of active formulation for Range ingredient (% as weight of Product and maximum active ingredient (Large area) in water per volume or weight) (Small area) 11 1 ha^{-1} asulam Asulox 4.5-18 $4.5 \text{ kg ha}^{-1}_{3}$ May & Baker 1.1 ml m < 1 g m 40% aqueous solution 4.5-9 l ha⁻¹ 0.4-0.9 ml m⁻² 2,4-D amine 2,4-D 11-22 2.2-4.5 kg ha⁻¹ Atlas < 5 g m 38% aqueous solution 20-66 kg ha⁻¹ dalapon Dalapon (85?) Not $19-47 \text{ kg ha}^{-1}$ 2-6.6 g m Atlas applicable < 30 g m 85% soluble powder dichlobenil $28 \text{ kg} (ha_{0.6 \text{ m}})^{-1}$ Casoron GSR Not 1-2 g m_3 ICI -50 kg ha applicable < 3 g m 3-5 g m 20% in granules diquat _-3 Reglone 25-50 1 > 00.5-1 g m $(ha.m)^{-1}$ ICI < 2 g m $2.5-5 \text{ ml m}^{-3}$ 20% in aqueous solution diquat alginate $< 100 \ l ha^{-1}$ Midstream Not 0.5-1 g m ICI < 10 m1 m[°] diluted < 2 g m 10% in viscous gel $5-6 \ l \ ha^{-1}$ glyphosate Roundup 18-55 $1.8-2.2 \text{ kg}_{3} \text{ ha}^{-1}$ -2 Monsanto 0.5-0.6 ml m < 0.2 g m 36% water soluble terbutryne Clarosan 50-100 kg Not 0.05-0.1 g₃m (ha.m)_3 - 3 Ciba Geigy applicable < 0.1 g m 1% in granules 10 g m Chemicals hydrogen peroxide commercial 670-3350 1 5-10 *20-250 g m (ha.m) 67 ml m^{-3} 100 volume -335 ml m⁻³ or c . 30% w.v.

Table 3. Maximum permitted dose rates and dilution ranges for those herbicides and chemicals used in tank and field trials for control of emergent and submerged stands of *Crassula helmsii*.

Emergent	Tanks	Field Tests 4 m ²
Asulam	0.66 ml in 3-12 ml (20 ml)	4.4 ml in 20-80 ml (50 ml)
2,4-D amine	0.54 ml in 6-12 ml (20 ml)	3.6 ml in 40-80 ml (30 ml)
dalapon	4 g	26 g (10% aqueous!)
glyphosate	.36 ml in 6-20 ml (20 ml)	2.4 ml in 43-130 ml (100 ml)
hydrogen peroxide		
20 g m ⁻³	15 ml in 75-150 ml (100 ml)	270 ml in 1.4-2.7 1 (2 1)
100 gm^{-3}	77 ml in 0.38-0.77 l (0.5 l)	1.3 1 in 6.7-13 1 (10 1)

Submerged	Tanks (4	Field tests f m ² by 0.5 m deep) (4	m² by 1 m deep)
dichlobenil	1.9 g	12 g	20 g
diquat	1.5 ml in 20 ml	10 ml in 20 ml	20 ml in 50 ml
diquat alginate	3 ml	20 ml	40 ml
terbutryne	3 g	20 g	40 g
hydrogen peroxide 20 g m ⁻³	20 ml in 100-200 ml (150 ml)	134 ml in 0.67-1.3 l	270 ml in 1.4-2.7 l
100 g m ⁻³	100 ml in 0.5-1 1	670 ml 3.3-6.7 l	1.3 l in 6.7-13 l

2.2. Site survey and field trials

Sites were selected and agreed upon with the NCC on the basis of a wide geographic spread and to cover the habitat range particularly of water depth and water chemistry (Table 4).

2.2.1. Site selection and appraisal visits

Site visits. Data on the area, relevant physical, chemical, and morphological features together with flora, were collected from a range of sites; previous management or changes in flora etc were assessed as far as possible from available data or verbal reports, for use in guidelines.

Field trials. Three types of site covering the habitat range of this plant were selected for the field control trials, firstly, on the basis of uniformity of plant stand and secondly, on permission being available from the landowner:

 drying stands of C. helmsii growing as a short turf were selected at Holmesley NR, Hampshire; and Corfe Common, Dorset

(single plots each of 2 m x 2m in area);

(ii) emergent stand at the margins of a lake at Stalbridge, Dorset from0.2 m depth of water to the moist margins

(single plots each of 10 m x 10 m in area); and on

(iii) submerged stands at water depths of $c \ 1 \ m$ also in the above lake (single plots each of 10 m x 10 m in area).

The herbicides were applied in September 1988 to these plots in a similar manner to the tank trials Table 1,2,3 & Appendix I). Results were assessed by regular observation over the subsequent months.

Q

Table 4. List of sites or areas visited as potential field control trials for Crassula helmsii or to assist in making preliminary guidelines, together with the original reasons for selection of the site. (NR = Nature Reserve; NNR = National NR).

reason for selection

(b) adjacent to stream

(b) previously studied

(c) studied previously

(a) a flowing channel

(c) geographic

(a) geographic

(c) deep water

(b) adjacent to NR

(a) possible semi-saline condition

(a) suitable local seasonal pond

(b) variety of growth habits

(b) nationally important sites

(b) possible semi-saline conditions

Australia (see Newtown site)

(- on National Trust land)

(a) permission for range of field trials

(a) variety of sites with developed or

developing dominance by C. helmsii

(d) possible second introduction site from

Site

1. pool, Gunver Head N. Cornwall

2. Decoy pond, Newton Abbot Devon

3. Townsend Pond. Corfe, Dorset

Lake, Stalbridge 4. Dorset

5. Shallow ponds, New Forest, Hampshire

6. drainage channel Sandown, IOW

- 7. Trout pond, Fingeringhoe (a) resurgence following apparent decline Wick NR, Colchester
- 8. pond, Ynyslas NNR, N. Dyfed, Wales

9. La Hague Reservoir St Peter's Valley, Jersey

10. Hooper Pool, Coverham W. Gloucestershire

(a) shaded pond (b) geographic

(b) geographic

(c) geographic

(a) possible dune slack ponds

(b) introduction and rapid spread possibly related to control

(a) annually drained and dried for 2 months (b) geographic

2.3. Current distribution and expansion rate

Records of the occurrence of *Crassula helmsii* continued to be collected from vice-county recorders, interested botanists, attendees at presentations on this plant and as a result of the continued production of the Bulletin 'Crassula Watch' (Appendix II & IV). Records obtained were classified according to the type of site and also by the date of their occurrence at sites. Predictions of the continued rate of expansion or its potential decline were made by linear and semi-logarithmic extrapolation from these data.

3 RESULTS

3.1 Tank trials

3.1.1. The environment of the tanks

The temperature of the water in the shallow and 'deep water' tanks varied through the day and with the seasons. For example in July 1988 the surface water of the deep-water tanks rose by $10-15^{\circ}$ C from morning to late afternoon on full sun days whereas the water at the bottom of the tanks only rose by $c \ 5^{\circ}$ C; the average morning temperatures were $15-20^{\circ}$ C. No plants died as a result of heat stress. Water chemistry was normally monitored before and after water changes or replenishment. Both pH and conductivity changed daily by up to c. 0.5 pH unit from c pH 8.5 to 50 μ S from 600 μ S respectively but these parameters also drifted as the plants grew actively between water changes by a rise of 1-2 pH units and a fall in conductivity of $c \ 200 \ \mu$ S. Nitrate was also monitored but was generally elevated to give 20 mg l⁻¹ on the day following water changes but then allowed to fall in order to avoid algal growth which could inhibit the growth of underwater shoots.

3.1.2. Autumn Trial 1988. Regular observations of the submerged growth of *C. helmsii* in the tanks following the herbicide application in autumn 1988, were confirmed in biomass measurements after the ten week trial (Tables 5 and 6). Diquat and diquat-alginate were immediately effective in killing the submerged form of the plant whereas dichlobenil and terbutryne were considerably slower as might be expected by their mode of action at this time of the year; at the completion of the trial submerged material treated with dichlobenil was brittle, easily fragmented and had a poor root system. Observation of the emergent material showed little lasting control, apart from direct scorching which rapidly regenerated; this confirmed observations at various field sites. However the final biomass in several of the treated tanks was lower than the control, particularly with glyphosate, indicating some degree of reduction in growth rates and therefore some control.

3.1.3. Spring 1989 Trial. Similar results were found for underwater stands in this trial to the previous autumn one is that emergent stands were not in general effectively controlled. A pre-treatment weighing showed that plant biomasses changed and that an erroneous result may have previously been obtained for the partial effectiveness of some herbicides but this must be balanced against the disruption caused to stands by removal for weighing as shown by the control.

3.1.4. Autumn Trial 1990.

A further autumn trial was undertaken in autumn 1990 using only glyphosate at normal and higher concentrations. Results indicate that the biomass could be more reliably reduced by nearly two-thirds at these higher concentrations than the normal application rate; this assumed that the biomasses in each tank were equal prior to treatment (Table 6). Further attempts at increasing herbicide concentration to match the ratio of biomass to herbicide during normal application were not undertaken as this ratio was already twice that normally applied for full control. Table 5. Observation of the state of growth of *C. helmsii* grown in tanks and treated with aquatic herbicides, September to December 1988.

Emergent stands		•			<i>.</i> .
Time asulam days	2,4-D	dalapon	glyphosate	Hydrogen peroxide 20 100 g m ⁻² g m ⁻²	control
+4 no change	e shoot	s less erec	t	white spots developing	green, stems
+10 " "	flattened reddish	l stems,	leaves pale	brown and dark green areas	pinkish
+20 3% brown	10% dead and decaying, some new buds	little further change	leaves pinkish, submerged leaves pale green	brown leaves now dead, some new growth	no chang
+65 good grow shoots	vth especially	submerged	some brown tips to shoots	some brown tips, remainder healthy	no change
percentage reduc in biomass from	ction				
control 66	55	51	82	c 0 c 0	-
Submerged stands	3				· .
Time dichlober days	nil diquat	diquat- alginate	Terbutryne	Hydrogen peroxide	control

+4	no change	looks dead	looks unhealthy	no change	n	o change	-	no chang
+10	emerging stems reddish	95% brown some new shoots green	looks dead	little change	a	s control		

+20	leaves dead tips regrowing	shoots mainly dead, some buds green, ('oily' bacterial film?)	as control	as control (some reddening of stems)	

+65	shoots healthy near surface	stems	dead decaying	many short green shoots	as control	·	
	ntage reductio omass from ol 66	n 100	97	48	c0 c0	 	

The biomass of *C. helmsii* in December 1988, June 1989 and October 1990, following tank trials of the application of Approved herbicides and herbicidal chemicals.

	Autumn Trial 1988	ial 1988-		Late Spring Trial 1989	'ial 1989				Autumn '	Autumn Trial 1990	06	
	post-treatment, December	itment, D	ecember	pre-treatment (Julv)	post-treatment (August)	tment			Post treatment	eatment		
Emergent)	•		in weight	fresh w	t dry wt	fresh wt dry wt reduction	:
	fresh vt kg	dry wt kg	reduction X	fresh wt kg	fresh wt kg	dry wt kg	actual %	growth corrected ?	% kg	kg	fresh wt o %	dry wt X
asulam	3.2	. 22	66	5.5	6.0	.61	6+	ဗို				
2.4-D amine	6.0	. 29	55	2.8	3.0	.30	-1	-4		•		
dalapon	5.9	. 32	51	4.4	4.9	.51	+11	.				
glyphosate dose				(L	ç	c		L (*	ò	C	ē
×1	1.6	. 12	82		۰ د د د	<u> </u>	7	1 4 7 7	c./I	. 20	c7-	זי-
EX X				/. 1	0.4	1	11-	07-	7.5	. 44	-68	-65
x10									9.8	. 52	-58	-58
hydrogen peroxide												
20 g m 2	10.6	. 77	л.е.	-							•	
100 g m 2	8.9	. 56	n.e.			ţ		e (
250 g m	1	1	1 (2.0	ר קינ ה	19.		-24			c	c
Untreated control	9°.3	. 65	0	7.2	8.2	1.19	+14	n.e.	23.3	I	.	5
Submerged											-	
dichlobenil	1.6	.10	66	2.8	1.0	11.	-65	-20				
diquat	0	0	100	3.7	. 0.5	. 11	-86	-72				
diquat alginate a	0.1	. 01	. 16	2.0	0.2	. 02	06-	-80				
ם	ı	ı	ı	4.6	0.1	10.	-97	-95				
terbutryne	2.6	. 15	48	1.9	0.75	.07	-60	-18			•••	
hydrogen peroxide			•				-					÷
208 12	9.9 1	. 24	л.е.	ı	ł		I	ı				
100 g m 2	4.0	. 32	л. е.		ı		1	1				
250 g m 2		I	1	2.8	1.95	. 18	-30	+45				
Untreated control	4.7	. 29	0	2.5	1.2	. 13	-48	0				

n.e. no effect
The pretreatment weighing adversely affected the growth of submerged plant stands.
assumes a 0.053 ratio of fresh to dry weight for the untreated control. Key

Table 6.

3.2 Site survey

A wide geographic and habitat range of sites with *Crassula helmsii* were visited to assess their suitability for field control trials (site reports 1-10, see below). During these field surveys *C. helmsii* was found at a variety of sites with a wide range of habitat, size of water body, water depth, water chemistry and flora (Figure 1, Tables 7 and 8). The dominance achieved at sites was variable but high nutrient and alkaline water sites were often those most dominated by *C. helmsii*. The rate of expansion of plant stands following invasion differed, however, and it was therefore difficult at some sites to assess the actual date of the initial invasion. It was apparent that the probability of further spread of the plant at some sites to adjacent water bodies was high and inevitable without control measures.

Water chemistry. C. helmsii was found to be more dominant over a wide range of sites with water of medium to high 'potential' productivity, i.e. those with significant levels of carbonate (Table 7). Plant macro-nutrients were not in general high but this was probably the result of the growth of water plants. One site was found to have an elevated salinity level (x 4-7) but other water plants were present in abundance; however, the water in this small pond was also the most acidic of the sites.

Flora. The variety of flora at sites at which *C. helmsii* became dominant, decreased significantly when the sites were uniform and shallow (0.5 to 1-2 m in depth, Table 8). *C. helmsii* did not invade deeper water sites but few other plants were present. The dominance of *C. helmsii* was lower in sites with clay bed or banks but it was apparent that the biomass of other aquatic plants was similarly low; this may relate to macro-nutrient capture, especially phosphate, by clay particles.

la or as time of	1011	S 8 8	₩ H	11.8 8.8 173	, 0 2 S .	63 5.0 8.9 8.9
	101	1001	30 30	9.3 7.5 142	1 0 33 42	35 23 6.3 3.8
field control sites for <i>Crassu</i> = <i>Crassula</i> being controlled by	6	300 60	50 M	18 6.7 623	255 25 70	125
sites Ng con	811	300 1 .3	υυ	- 8.0 405	1.5 150 22 39	100
a beir	81	30 15 (1)	00	- 9.2 475	1.5 150 22 0 64	100
field control = <i>Crassula</i> bei	711	200 100 1-3	5 (5)	25 9.1 350	- 0 22	107
as fie c = <i>C</i> ı	11	80 1	95 90	20 8.3 384	75 75	107
	60	30	2 12	27 7.8 495	1.5 5 5 5 7	40
suitability as Table 4,	6b	1 20	(5) (5)	22 8.6 538	1.5 - - 75	45 20 20
	6a	с с о . С	20 10	20 7.7 560	50 50 50	- - 95 40
s visited to assess their guidelines (Site numbers ntrol ie regrowth)	5c	250 150 0.8	15 15	25 8.6 280	770 70 0 45	0.9 35 90
to ass ; (Sito egrowt	Sb	25 20 1	(3)	1 ¹ 1	· · · · · ·	-
sited elines ie r	Sa	30 20 1.2	66 66	20 8.4 454	42 o 23 30.3	9.0 9.0 1 1 1 1
ces vi r guid contro]	4	400 250 3	95 95	17 7.9 310	2.3 230 0-3	55 7 11 4.4
of sit gy foi wing c	n	25 15 0.4	66 66	i. I.	с _т	
eters strate follo	Site number 1 2	280 170 30	20 3	20 8.1 350	0.60 0.60 34 34	0.7 28 70 36.2 4.45 14.4 12.3
l param opment ce cover	Site 1	~ ~ ~	20	17 6.8 1200	2.6 260 3 280	2.9 115 290 27.0 90 0.86
Table 7. Physical and chemical parameters of sites visited to assented to the development strategy for guidelines (Site visit; () = percentage cover following control ie regrowth)		Dimension Water area (estimated) length m width m depth m	Crassula cover % of water % of margin	Water - physical temperature at visit ^O C pH conductivity μS	Water - chemistry Anions carbonate hardness, mmol " as CaCO3, mg l ⁻¹ nitrate, mg l ⁻¹ nitrite, mg l ⁻¹ chloride, mg l ⁻¹	Cations Alkaline earth ions, mmol = as calcium mg 1 ⁻¹ = as calcium carbonate mg 1 ⁻¹ calcium,mg 1 ⁻¹ sodium, mg 1 ⁻¹ potassium, mg 1 ⁻¹

Table 8. General flora list with relative abundance of marginal (M) and aquatic (A) plants within whole site at sites visited for assessment of suitable sites for field control or as helpful to guidelines (a = abundant (ie dominant or codominant) c 70%; c = common c 40%; f = frequent c 20%; o = occasional c 5%; i = infrequent c 1%)

																•
Plant genera								Si	te							
		1	2	3	4	5a	5b	5c	ба	6Ъ	6c	7	8	9	10	I
	М	A ·	ΜA	ΜA	ΜA	ΜA	MA	ΜA	ΜA	ΜA	ΜA	ΜA	ΜA	ΜA	ΜA	L
Alnus																
Alisma			С	i							~					
Alisma Apium	_	£		T				0			f					
Azolla	а	0						0								
Callitriche		U										<i>c</i>				
Carex			•		i							f		f		
Eleocharis		с			Ŧ		•									
Elodea		C	o				0 0								00	
Epilobium	f	0	0		i		U	~							f	
Equisetum	-	Ŭ			1			ο.			_					
Eupatorium	0		0					-			· O	•				
Galium	i		U		i		_									
Glyceria	-			с	T		0									
Iris	f			C				•			• •					
Juncus	Ŧ				i.						د	c			0 0	
Lemna		f	-	•	1.			С			f	f			•	
Lythrum	o	Ξ.		o i												
Medicago	i			Ŧ				0						f		• .
Mentha		i							· .							
Myosotis	U	0						0	•			:				
Myriophyllum		0	i						•		•					
Nuphar			0	•			•	0	f			0				
Oenanthe	f		U				0		T							
Phalaris	-				i											
Phragmites					f											
Potamogeton					T			f			-				~	
Ranunculus						i i		0			o		<i>.</i>		f	
Rumex					i	* *		U					•		· f	
Salix			с		*				f			f	C		с [.]	
Solanum			-					0	T	<u>^</u>		T	f		f	
Sparganium					i			· 0								
Typha			o		f			сo			fo	~ ~				
Urtica			-		i			0			τυ	0 0			0 0	•
Viccia	i				-				•							
				•											•	
Other species	4	-		7" -		11	9	52	1(3)		23		,	1		
Dolotir-														·		
Relative											-					
Abundance of									,							
C. helmsii	0	Í	fi.	аa	a a	аa	o i	fo	o f	(0)(0)	a a	. .	fo	ff	
			·							.`	,		÷		- +	
Notes														•	,	

* see table 10.

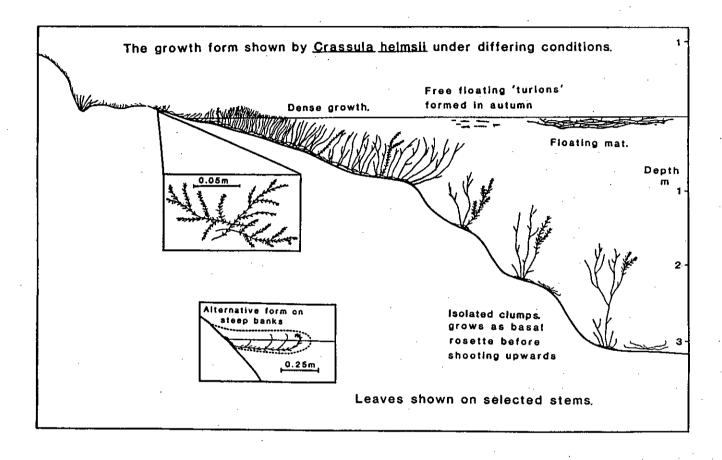


Figure 1. The habit of *C. helmsii* in relation to water depth based upon forms found at Site 4, Priors Down Lake, Stalbridge, Dorset 1986-1988.

Site 1. Pool (Treguddah Gorge), Gunver Head, Padstow, Cornwall. 10.8.88 Owner: Mr A L Olver, Trethillick Farm, Padstow. Contact: Dr J E Oliver, Lockeridge, Wilts. First recorded: 1988

A very small pool at the base of a small granite rock face situated one quarter the way down the shallowly sloping upper part of a gorge through which an adjacent small stream flowed to the sea. Emergent vegetation particularly species of *Oenanthe*, *Iris and Apium* dominated the outflow of the pond and the wet slope to the stream; free floating plant were present in the pool whilst deeper-water emergent plants surrounded it. The water- depth in the pool was fairly shallow but there was an underlying very deep layer of decaying vegetation; hydrogen sulphide could be smelt upon disturbance. The levels of sodium, chloride and conductivity were elevated above normal fresh waters. This could have resulted from either as a concentration effect through evaporation or by sea-spray which could be received directly on north-westerly winds. These levels are approximately equivalent to salinities of 2.3 ppth., 3.3 ppth. and 1 ppth. respectively and indicate a range from 3% to 9% of average seawater.

Source of plant. Inexplicable.

The plant is unlikely to have been introduced accidentally as the nearest recorded occurrence is 50 km away. However it is also unlikely to have been deliberately introduced as it is a long way from nearest houses (2 km) and not in an area designated of particular biological interest being surrounded by farm land; there is a National Coast Path within 200 m but this runs several kilometres from other fresh waters.

Status. Originally thought to be increasing but currently only a relatively small area exists.

Recommended control. None, monitor annually as interesting slightly saline pool.

Site 2.

Decoy Pond, Recreation Ground, Newton Abbot, Devon.

10.8.88.

Owner: Teignbridge District Council Contact: Andrew North, Planning Dept. T.D.C. First recorded: 1986

A clay pit disused since 1967 and filled with water; it is currently used for recreational purposes e.g. sailing, diving, fishing, within a local authority park. Adjacent, to the south west, is an area of particular botanical interest (SSSI?/Nature Reserve?). The pond itself is c. 4.5 ha in area, oval in shape with the longer axis north-south; there is a narrow and shallow marginal zone (2-4 m) which rapidly slopes to a depth of c. 30 m. The vegetation was observed to be limited to these shallow margins and consisted of stands of a cultivated variety of water lily and Typha spp in the north east corner; weed growth was not excessive and no management has been undertaken. Crassula helmsii was mixed throughout these plants and scattered around the remaining shallower areas. Another alien aquatic -Myriophyllum aquaticum (formerly referred to as M. brasiliense) was also present on the west bank by an iron-rich seepage. The conductivity, nitrate content and hardness were fairly low but the water was not as acidic as expected from this; a further analysis for cations is necessary. Submerged vegetation near the slip in particular was covered in a layer of fine particles probably clays; this may be a result of wind action but would chemically affect the ion balance of the water. A large quantity of decaying bread was observed by the boat slip.

Source of plant. The lake is used for many activities and *C. helmsii* could have been introduced in many ways eg during stocking with fish, by fishermen or by transfer of boats etc.; the presence of another alien plant suggests that it has been planted.

Status. This plant is probably increasing but may be nutrient limited. It is unlikely to become a general problem but could easily dominate the margins and therefore control is recommended. The depth to which *C. helmsii* has colonized is worth further investigation by divers (local club or IFE).

Recommended control. Herbicides.

Site 3. Seasonal pond, Higher pond, Corfe Castle, Dorset. regular visits and 19.9.88. Owner: National Trust Contact: A W Jones First recorded: 1984

A shallow seasonal pond situated adjacent to main Corfe Castle to Swanage road and on National Trust land. This land is grazed by locally-owned ponies and horses but is also at the end of the town of Corfe Castle and therefore has easy access for many people. The maximum water depth in winter is 0.4 m but the pond dries to <0.1 m or damp ground by late summer. The pond itself is currently almost totally dominated by *C. helmsii* although to the south of its centre there are bushes of *Salix* spp. There has been a significant reduction in the numbers of plant species present since the 1930s (-43%) and again since 1982 (-66%) following the invasion of *C. helmsii* (Table 9).

Source of plant. A pond with open public access at the southeastern limit of the town, a direct introduction is likely.

Status. Dominant in both margins and pool.

Recommended control. Removal and on-site composting or shade-material, followed by herbicide applications.

An open level area parallel to the main road was selected as a site for comparative herbicide field trials on emergent stands.

Table 9. A comparison of aquatic bank and submerged flora for Higher Pond, Corfe, before and after invasion by *C. helmsii* (1936 by R. Good; 1982 = part of list A.E. Newton & I. Cross, Dorset Environmental Record Centre (pers. comm.); 1986 = F.H. Dawson & E. Warman)

Higher Pond, Corfe

	1936	1982	1986
Alisma plantago-aquatica	x		x
Anagallis tenuis	x		
Apium nodiflorum	x	x	
Baldellia ranunculoides	x	x	x?
Callitriche agg.	х	x	
C. obtusangula			x
C. stagnalis			х
Caltha palustris	x		
Equisetum palustre			· , x
Glyceria fluitans	x		x .
Groenlandia densa			x?
Hydrocotyle vulgaris	x	· x	
Hypericum eloides	x .	· x	•
Juncus articulata	х	x	
J. bufonius	x	X .	•
J. bulbosus	х	×	
J. effusus	х	x	
Lemna minor			x
Lythrum portula	х		x
Mentha aquatica	x	x	
Menyanthes trifoliatus	x		
Potamogeton natans			x?
P. polygonifolius	x		
Ranunculus aquatilis			x?
R. flammula	х	x	
R. hederaceus			x?
Sparganium erectum	x		· · · · ·
Sphagnum spp		x	
Triglochin palustris L.	x		
Typha spp.			
Veronica anagallis-aquatica	x		
	21	12	7 (12?)
	100	51	33-57

-66?

23

-49

Site 4. small lake, Priors Down, Stalbridge, Dorset. regular visits since 1986 and 1.11.88 and subsequently for herbicide field trial assessments Owner and contact: N.G. Robinson of Priors Down First recorded: 1985 but known to exist since 1976

A 1 ha artificial fishing lake with two ornamental islands and clay lined; it was constructed in 1970s. Although the average depth is c. 2 m, there are areas of the lake which are relatively shallow c. 1-1.5 m and others which are c. 3 m in depth. Three quarters of the margins are steep sided whereas the remainder are shallow sloped and vegetated by *Phragmites* and *Typha*. A variety of forms of *C. helmsii* have been found at this site (Figure 1) (Dawson and Warman 1987). Apart from rain, the source of water was drainage from an adjacent wooded area. The chemistry of the water was approximately half the alkalinity of local waters; plant nutrients were generally low despite the presence of *C. helmsii* with the associated continuous uptake of nutrients (and clays in suspension?).

Source of plant. Not known but may have been introduced with aquatic plants into an adjacent ornamental pond and escaped to the main pool. *Elodea* spp. had previously been the dominant species but within 18 months of the initial appearance of *C. helmsii* it had become the dominant species. A regular and continual programme of management by both physical and herbicide techniques have not controlled *C. helmsii* at this site.

Status. Dominant in both margins and pool; the use of herbicides at less than recommended overall levels is considered to have resulted in maintaining the dominance of C. *helmsii* and not its eradication.

Recommended control. Intensive herbicide control programme with shadematerial in shallow marginal areas. Replanting with less vigorous species is probably desirable.

The open bay to the north was selected as a site for comparative herbicide trials on submerged stands and the margins of the east end of the lake were used for trials on emergent growth.

Area 5. Lakes and ponds within the New Forest and its perambulation, Hampshire.

Owner: under control of the Verderers of the New Forest and the Forestry Commission.

Contact: Andrew Byfield, Nature Conservancy Council, County Officer for mid and north Hampshire.

Background. The Forestry Commission has accepted the principle of using chemical control for *Crassula helmsii*, provided that areas were temporarily fenced, but required that alternative methods be tested first.

Trials on

(1) mechanical removal were resisted because it was ineffective, labourintensive and if the material was not composted on site then there was a high risk of further spread of the plant;

(2) use of a flame thrower by NCC was monitored and assessed;

(3) the use of shade material was advocated wherever possible, but in view of its non-aesthetic appearance, the time required for effective control and the perceived need to fence off areas to avoid problems with grazing ponies, the technique was rejected.

(Subsequently some herbicide trials are believed to have been undertaken.)

Site 5a.

Mockbeggar pond, Ibsley, Ringwood (on west margin of New Forest).

regular visits since 1986 and control trial on 20.8.88 with subsequent assessments for assessment of control. Owner: at cottage, adjacent Ibsley Garage, Ibsley. Contact: above and also Mr P Webster, Nut tree Cottage, Mockbeggar Lane, Ibsley. First recorded: 1982 but probably much earlier.

A shallow drying pond of 0.1 ha at the corner of open field grazed mainly by ponies, but shaded by trees to the North and East sides. The pond was last dredged to base gravel in mid-1970's and a small central island was formed; the bed is overlain by a thin layer of organic mud. In winter the maximum depth of the water is 1.2 m but it can dry to only 0.6 m in late summer. The pond and its broad margins are almost totally dominated by *C. helmsii* which grows in a variety of forms related to water depth or drying (see Figure 1). The flora includes *Ranunculus flammula* and occasional agricultural weeds.

Source of the plant. Not known but the site has open access and is wellvisited. It could have been transferred from (and to) adjacent well ditches and ponds by ponies etc.

Status: totally dominated at all seasons by C. helmsii.

Recommended control. Shade material eg rick sheet secured by pegs to the ground or by ropes through the eyelets.

Control Trials. Control of the plant around the drying pond margins was attempted in August 1988 by NCC staff using three-burner gas flame-throwers. Based upon the work rate achieved $(1 \text{ m}^2 \text{ in 5 min.})$, it was estimated that 3 person-weeks of effort would be required which, in addition to the gas used, would make a cost of fl000-1500 for this pond; this equates to fl0-15 000 per hectare at direct cost. The rapid regrowth of unburned lower shoots (assisted by release of nutrients from the ash?) together with the adventitious spread of stems across the moist mud led to the 'fired' areas becoming latticed by regrowing stems within a month. This method of control for marginal areas was not considered further as it was not possible in practice to kill stems buried in the moist mud particularly at the bottom of hoof marks.

Mockbeggar Lake - a former airfield site from which gravel had been extensively removed. *Crassula helmsii* was found in the N.E. corner (the closest to Mockbeggar pond) in shallow sloping margins. Other vegetation includes *Elodea nuttallii* with species of *Mentha*, *Lycopus*, *Alisma*, *Juncus* and *Potamogeton* growing on the gravel substratum.

[Contact: Patrick Webster, at Mockbeggar, Ringwood 4722079.]

Site 5b.

Little Hatchet Pond, East Boldre

regular visits since 1986 and 4.8.88 Owner Contact: A. Byfield, NCC Lyndhurst, New Forest First recorded 1978

Pond with adjacent shallow pools and wet depressions within a sunken area formerly a site of gravel extraction (?) and bounded by a triangle of minor roads raised on gorse-covered banks. The main pond c. 0.1 ha is open and has shallow wet margins with the rare plants Ludwigia palustris, Galium debile, Pilularia globulifera, Cicendia filiformis, Illecebrum verticillatum and other less common species such as Littorella uniflora, Eleocharis acicularis, Baldellia ranunculoides, Apium inundatum, Menyanthes trifoliata and Hypericum elodes; in deeper areas of the pond, (c. 1 m) stands of Nuphar are common. The substratum is mainly soft organic silts and muds, the margins show signs of trampling by ponies over the last 3 years. Crassula helmsii has gradually spread from the main pool to other areas in a sporadic manner.

Source of the plant: unknown but other aquatic plants have been introduced into ponds in this area e.g. *Pontederia* and the northern Floating Bur-reed *Sparganium angustifolium*.

Status: increasing despite control attempts and it is considered to be in direct competition with the rare *Galium debile*, but *C. helmsii* could out-compete many other species especially *Ludwigia palustris*, if the nutrient status became higher.

Recommended control. Attempts had previously been made to control *C. helmsii* by rolling up the plant stands as a carpet. This material was then composted on raised areas up to 1.3 m above the water level but although this was successful in reducing bulk, there were many shoots still growing from the top of the heaps even after many months. There was unfortunately regrowth from fragments of *C. helmsii* which remained in the margins.

Shading material applied in autumn combined with restricting all access to the site may be the only acceptable moderation of the growth of *C*. *helmsii* at this site. Trials on the use of the recommended herbicides may also need to be conducted in parallel to this.

Site 5c.

gravel pit lake, Holmesley Nature Reserve, near Bransgore

visited 8.8.88 (and subsequently for herbicide trials)
Owner: Hampshire and Isle of Wight Naturalists Trust Ltd (?)
Contact: R. Tyler, Field Officer, Hampshire and Isle of Wight
Naturalists Trust Ltd, Romsey, Hants

A shallow lake of c. 3 ha, formerly the site of gravel extraction and in which islands have been constructed to encourage nesting of water birds. Crassula helmsii has spread rapidly around the shallow and drying margins to form a sparse to dense short turf particularly on the south margins and the bay to the south west. It is the dominant vegetation in most of the gently sloping stony or sandy margins, but is currently less common on the steeper banks and amongst the tall emergent plants; the sandy central regions of the lake are dominated by *Potamogeton* spp. and filamentous algae. A variety of other aquatic vegetation was present including to the south Lycopus europaeus, Lythrum portula, Potentilla anserina, Epilobium hirsutum; Alisma plantago-aquatica, Lysimachia vulgaris, Typha angustifolia, T. latifolia and Juncus spp.; to the west a large stand of Typha together with C. helmsii both amongst it and in the adjacent water; in the main lake species of Myriophyllum, Chara, Littorella (?) and Ranunculus; in the north, meadows were vegetated by different but near- featureless plants including Eleocharis acicularis (?), and on the margins small broad leaved willow (S. caprea?), Gorse with Solarium dulcameria.

In addition, a local botanist and vice-county recorder, R.P. Bowman reports Typha glauca, Eleocharis palustris, Apium inundatum, A. nodiflorum, Mentha aquatica, Nasturtium officinale, Potamogeton natans, P. berchtoldii, Sparganium emersum and R. Tyler, Hampshire & Isle of Wight Naturalists Trust, also reports Littorella uniflora.

Source of plant. unknown; the site is just outside the New Forest Perambulation zone and is not open to grazing. Status: widespread and increasing to new wet areas (1-3 per year).

Recommended control: The nutrient concentrations were low which, combined with the relatively small amount of organic silts (except in the south west), suggest that dense stands of *C. helmsii* are unlikely to develop. However, the plant is likely to increase and become the dominant plant in the population. Control of the plant in the south and south west margin of the lake has been attempted firstly by manual removal and twice subsequently using glyphosate (1987, 1988) but the plant has always regrown and is spreading. An area to the south east of this site was selected for comparative herbicide field trials and for a follow-up large-scale trial.

Area 6. Ponds on the Isle of Wight

Background. Ponds at the west end of the island have been reported verbally as the site of another introduction of the plant possibly in association with sheep imports from Australia, also around the 1920's. However, the presence of the plant at the earliest site on the island was only confirmed in 1965. The plant was reported growing in drainage channels and in the River East Yar at the east end of the island but these sites were not located.

Site 6a. Small pond, Marsh Farm House, Newtown Owner and contact: Mr & Mrs Seabrook First recorded 1965 but could have been present since 1930's

A small nutrient-rich shaded pond formerly a stock-watering pond near a former farmhouse. *Crassula helmsii* was seen together with other plants introduced to the pond including *Stratiotes*, *Menyanthes* and *Nuphar*. The water level was maintained high during summer by the addition of chalk rich top water. *C. helmsii* was seen to be growing abundantly and required regular control to reduce its invasion of the pond.

An adjacent site, a pond in an adjoining field and from which the plant had previously been reported, was dry.

Source of plant: as above.

Status: the plant is regularly controlled by hand but could rapidly increase. There is an estuarine nature reserve within 300 m but without stream or ditches leading to it.

Recommended control: none, if present owner remains and no biota is transferred from the pool; otherwise herbicide control. The adjacent area must be regularly monitored for spread of the plant; the site is however within an area suitable for study of the plant's invasion of estuaries.

[Contact: Nature Reserve Warden, Richard Grogan, for access to reserve and especially Brickfield and East Point]

Site 6b. Pond, Army Range, Locksgreen, Newtown Owner: Ministry of Defence Contact: T.G. Rolf, Range Warden First recorded 1985

A small lunate pond excavated in c. 1984. Crassula helmsii had been found to be increasing in the margins amongst Typha but had recently been removed by mechanical scraper and dumped near banks of estuary (c. 10 m). It was advised that light should be excluded from the fragments of plant remaining viable and that the site be monitored for signs of regrowth.

A wet scrape dug for amphibians, in an adjacent wood but very close to the estuary was found to be dominated by a short emergent turf of *C. helmsii*.

Source of plant: not known, but could have been introduced with other native aquatic plants when pond was 'planted'. The scrape in the wood is of concern and indicates the ease of transfer within adjacent wetland sites.

Control: shade material suggested as trust managers want to avoid herbicides.

Site 6c. Pond, Shanklin and Sandown Golf Club, Sandown Owner: Shanklin and Sandown Golf Club Contact: G.A. Wormold, Club Secretary/Manager First recorded: 1976

A former turbine-pump balancing-pond richly vegetated with many aquatics including *Potamogeton natans*, *Menyanthes*, *Stratiotes* and *Equisetum* in water and surrounded by *Typha* and grasses on the banks. *Crassula helmsii* was noted as beginning to spread and thicken along one margin in association with *Hydrocotyle*.

Source of plant: not known.

Status: apparently increasing but reported as present for a decade; the extent of management of the pond was not investigated.

Recommended control: herbicide.

Site 7. Trout pond and others, Fingeringhoe Wick Nature Reserve visited 21.6.88 Owner: The Essex Naturalists' Trust Ltd, Fingeringhoe, Colchester Contact: Chris Miles First recorded 1976

(i) Trout Pool (0.3 ha) a small shaded lake of interest for its dragonflies was dominated (90% cover) by *Crassula helmsii* as rooted stands in the c .1.2 m of water to emergent stands just above the water level. One stand of *Typha angustifolia* (?) was present at one margin but this was co-dominated by a large floating mat of *C. helmsii*, whilst in the water there were occasional stands of *Myriophyllum spicatum* (1%), and filamentous algal mats. Species of *Juncus* and *Carex* previously dominated the margins.

(ii) Adjacent connecting ponds also contained stands of *C.helmsii* the largest 'main lake' of which was deeper than Trout Pool and still contained many other species. A small pool surrounded by trees, was found to have a dense raised emergent mound of *C. helmsii* growing in the central less shaded area in the moist conditions.

Source of plant not known; initially noted following the drying down of pool in 1976.

Status: dominant. This site has previously been hand-cleared (1986) and supposedly totally removed but regrowth was rapid.

Recommended control: shade material, but in view of the concern it was proposed as a site for comparative herbicide trials, using only some of approved herbicides (Appendix V). This was rejected by Conservation Committee on grounds that their 'show piece' site should not be used for experiments until proven elsewhere.

Site 8.

Small pond, Ynyslas Dunes, Dyfi National Nature Reserve,

River Dovey Estuary Visited 23.8.1988 Owner: NCC Contact: Paul Burnham, Reserve Warden First recorded 1986

(i) Paul Burnham reports:

'Crassula helmsii was found growing in 1986 in a small pond (and later in adjacent ditches), approximately 18 m x 6 m, situated in the eastern dune slacks. This pond had been excavated in 1978 to retain an area of open water during the summer period. In the winter months the pond fills with water and joins up with the flooded dune slacks creating a potentially larger area for the plant to colonize.'

Glyphosate was used to spot treat (21.9.87) *C. helmsii* on the northern bank of the pond $(1-1.5 \times 18 \text{ m})$. A month later (19.10.87) and with falling water levels, a clear division was observable between the dead plant material previously out of water and that previously in the water; this clear division did not seem to apply to plants in the shade of willow bushes. Diquat alginate was then applied (19.10.87) but although much was killed, floating and viable (?) fragments were still present in the pond. A further treatment was made in winter which killed almost all the remaining *C. helmsii* although very careful examination yielded a few diminutive live shoots.

(ii) *C. helmsii* was effectively controlled in the adjacent ditches by using weighted sheets of black polythene to cover the plants for several months.

Source of plant unknown, but 11 miles downstream of aquatic centre with *C. helmsii* but line of sites near or suggests introduction by man and/or followed by spread during winter flooding of dune slacks (the plant is known to have a tolerance to half sea water).

Status: probably eliminated, but requires monitoring at least still twice more, Spring 1989, Autumn 1989.

Site 9. small water supply reservoir, St Peter's Valley, Jersey

visited: 25.10.88 Owner: Jersey New Water Works Co. Contact: F. Le Sueur of Jersey National Trust First recorded 1985

An annually drained and dried water-storage supply reservoir of c. 1 ha in valley with maintained grass banks and surrounded by woods. The marginal aquatic vegetation is limited to a short turf of aquatic herbs including *Crassula helmsii* but also, *Lythrum portula*, *Callitriche stagnalis* and *Montia* fontana.

Source of plant not known, site downstream of stream site previously containing *C. helmsii* which was probably an escape from an ornamental pond (?).

Status: co-dominant, seem to be controlled by annual drying down of the reservoir.

Recommended control: extended period of desiccation followed by use of shade fabric to avoid herbicide contamination of potable water supply (or take reservoir out of service and treat with herbicide and flush before re-use as water supply. Site 10. Hoopers Pool, Coverham Enclosure, Coleford, West Gloucestershire
visited 3.10.1989
Owner: Forestry Commission (Site of Biological Interest of
G.T.N.C.).
Contact: Mrs S Holland, Gloucester Trust for Nature Conservation
M A Wilkinson, ARO Gloucestershire, NCC West Midlands
First recorded: 1983

(i) A small lunate shaped forest pool shaded mainly by oak trees and bushes of willow.

The aquatic vegetation included *Potamogeton natans*, *Elodea nutalli* (?), *Ranunculus flammula* and species of *Iris*, *Typha* and large a *Eleocharis* in addition to *C*. *helmsii* which was well distributed within the pond and in apparently increasing abundance.

(ii) Another open clay pond in the area, Jugshole Pool, Broadwell, near Coleford Dean, also contained a small quantity of *C. helmsii* in its shallow margins and *Lagarosiphon major* in addition to the above species. Characterization of the water chemistry shows a low level of macro-nutrients which in combination with the turbid clay water is likely to limit aquatic plant growth in general.

Source of plant: adjacent school?

Status: increasing and probable source of plant to adjacent sites.

Recommended control: Initially by use of shade material.

3.3 Field Control Trials

Field trials on small plots were inconclusive especially in the short drying turves at Corfe common and Holmesley and the emergent growth at Stalbridge (Table 10). Stands of *Crassula helmsii* were, however, killed in the deeper water trials at the latter site, but it was unclear if movement of the herbicides in the water had occurred and confused the result by creating a herbicide 'cocktail' (table 11). Table 10. Observation of the state of growth of emergent stands of *C. helmsii* at the field herbicide trial sites Corfe Common and Holmesley N.R. September 1988 to April 1989.

Emergent drying turf - Corfe

time herbicide

days	asulam	2,4-D	Dalapon	glyphosate	hydrogen 20 ppm	peroxide 100 ppm	Control
, + 6	no change	30% dead	40% dead	50% dead but new growth	little effect	scorched	no change
+30	pale shoots	shoots re	egrowing	pale shoots	shoots r	regrowing	no change
+105	no differ	ence		· .			· ·

+180 no difference, shoots greener in hoof marks than on raised tussocks by .lm

Emergent drying turf - Holmesley

+6	scorch lines	some scorching yellow	scorched lines	slight scorching 60% pink but	little change	some scorching tips green	no o	change
				·				

green

regrowing

pink stems

and some dead shoots little

change

no change

no change

+30	scorch	lines	some
	regrowt	h brow	m

+105 many shoots regrowing poor growth little change

+180 all marking sticks removed - but only one small area showing poor growth (probably glyphosate area)

Table 11. Observation of the state of growth of submerged and submergedstands of C. helmsii at the field site Priors Down, Stalbridge, September1988 to April 1989.

Submerged stands

time herbicide dichlobenil diquat diquat-alginate terbutryne hydrogen peroxide control days 20 ppm 100 ppm +20 red brown looks looks nearly little little little no stems unhealthy change change dead change change (some scorching)

+65	little bottom growth	dead many live floating fragments	dead many live floating fragments	little change some dead stems?	no change	no change
+92	bed near clear much floating debris	dead, some live rosettes on bed patchy	dead bed clear many floating live fragments	live roots some stems many live fragments	no change	no change

Emergent stands

time herbicide

days	asulam	2,4-D	Dalapon	glyphosate	hydrogen peroxide 20 ppm 100 ppm	Control
+7					browned all over	· .
+20	no change		some y unhealth		brown patches	no change
+65	no change	no change	e stems	some brown tips, leaves pale	some brown tips areas of dead leaves	no change
+92	no change	no chang	e little change	little change	e little change	no change some frost damage

3.4 Current distribution and expansion rate

Crassula helmsii has rapidly expanded its range in natural and semi-natural sites across Britain consolidating in the central south east. The plant which had been found in only a dozen sites by the end of the 1960's increased its abundance to c. 210 sites by September 1989 and is currently found in c 270 sites (late-1990); this total includes at least 40 nature reserves of varying status (Appendix II). The rate of invasion of new sites continues to double about every two years with little sign of any decrease in its rate (Figure 2, 3 and 4). There is a slight dip for 1988-89 in the histogram of new sites records, and this follows the effects of a year which included direct mailing to vice-county recorders, regular exhibitions, pamphlets and publicity in the various media requesting information and anticipating records normally delayed. The underlying trend in the cumulative graphs however shows a continuing near-exponential rise in the linear data and linear rise in the logarithmic graph assuming that those records attributable to only decades and not specific years was evenly distributed within those decades. This data trend suggests that c 1000 sites will be found to have been invaded by the year 2000 AD.

The true annual rate of increase relies to a major extent on the interest of botanists and recorders and, there are several factors which must be taken into account in determining this rate. Factors ensuring that records of the plant are notified include: the increased interest, particularly in the south during the 1970's, for a new plant and the associated interest in producing new vice-county records; concern expressed by particular recorders, and also pond owners, that the adverse effects of the plant were becoming evident; the availability of description and drawings for identification; and, the continuing publicity on the consequences of this plant to various habitats. Whereas on the negative side: reduced interest following the reporting of the first and second vice-county occurrences; the perception that invasions were not as bad as forecast particularly for deeper waters and for those with low nutrient levels; and, also the false optimism of loss of the plant from sites following supposed clearance; but also, difficulties of identification and confusion particularly with Callitriche spp.

Further investigation of records reveals several effects. For example, although it has been suggested in some reports that *C. helmsii* has been lost at some sites, investigation suggests that this is rare. Of the sites investigated, one pool had been filled in, whereas at another 'loss' resulted from three herbicide treatments within 12 months. A cautious approach is considered necessary as this plant has been reported lost from several other

sites but has recovered and rapidly reinvaded to cover even larger areas than previously reported. Considerable variation was found in the definition of occurrence at a 'site' eg from a single small patch to an area of several hectares with six ponds, a lake and the interconnecting channels; it was therefore necessary to define presence in a standard manner, thus presence of the plant in a lkm square was taken as a single occurrence.

Analysis of the types of site invaded indicates that the majority are small ponds of which about one third may dry-down; the majority of these are located in agricultural areas although there are many in private estates and nature reserves (Table 12). Such an analysis does not fully indicate the area of stands and thus some reservoirs in the south east of England have extensive areas but due to the large fluctuations in water level these are not the highest biomass: the latter are to be found in seasonal ponds particularly in the south (Table 12). No extensive analysis of the water chemistry of sites invaded has been undertaken although it would appear from a selection of c 25 sites that biomass is highest in slightly alkaline and nutrient-rich waters; although the plant grows better than nearly all native species in all but true acid waters ie.less than pH 5.5. (Table 7).

Following the finding of the first naturalized site in Essex in the mid-1950s there were several records for deliberate and accidental plantings during the 1960s and early 1970s in various types of pond mainly in the south of England but with two in Scotland although none in Wales (Figure 2). The plant was not recorded as becoming naturalized until the late 1970s. Subsequently there have been two main types of invasion: firstly that of new sites to a region or super county and secondly more local spread from established sites. This local or secondary invasion initially seems to take about 5-10 years to occur. Sites at which such spread is clearly seen include the New Forest in Hampshire in which c 17 pools of the c 200 potential sites have been invaded with increasing rapidity in c 25 years. In addition, spread or drift along the Basingstoke Canal has occurred, as has the transfer around the parks and commons around Greater London. Aquarists and aquatic plant suppliers have and continue to supply the plant both directly by name, or indirectly as an unnamed 'oxygenator', but more importantly passively with many named species of marsh plants native such as Typha spp.or introductions, eg Myriophyllum aquatica (M. braziliense), Scirpus zebraius. Observation indicates that other activities have caused the continued expansion of this plant including human activities such as associated with nets used for transfer of fish or other equipment (baskets and boots), emptying aquaria, biologists, pond clearance and replanting, and also by wildlife including ponies, but also passive drift along canals and drains.

Table 12. Occurrence of *Crassula helmsii* in sites in Britain by (a) type of water body and (b) adjacent land use for sites, in the years to mid 1988 (190 sites) and to Nov 1990 (270 sites)

(a) Occurrence by water body	Percentage	occurrence	Public
	mid '88	mid '90	Access
small ponds (30% temporary or drying) tanks shallow gravel sand or clay lakes large lakes or reservoirs Linear watercourses near static Linear watercourses, flowing (or on bank damp ground, marsh in cultivation	70] 6 11 5 s) 5 1 2	$ \begin{bmatrix} 62 \\ 4 \end{bmatrix} * 7 9 10 * 4 2 2 $	variable restricted variable open/closed open open variable closed

(b) Occurrence by adjacent land use	Percentage mid '88	occurrence mid '90	Public Access
Nature reserves, SSSIs, etc	15	16	restricted
Natural or semi natural areas	1 ⁵⁵		open
Common land (& woodland)	1	12	open
Parks, estates, country houses, moats	²⁸ ו	16	restricted
Agricultural land		21	restricted
Private gardens	1	12	closed
Industrial, extraction of gravel, clay		11	closed
Reservoirs, large tanks		6	closed
Fish & ornamental ponds		4	variable
in cultivation	· 2	2	closed

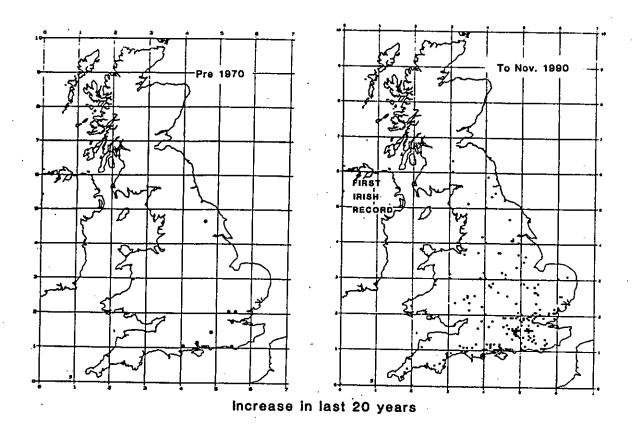
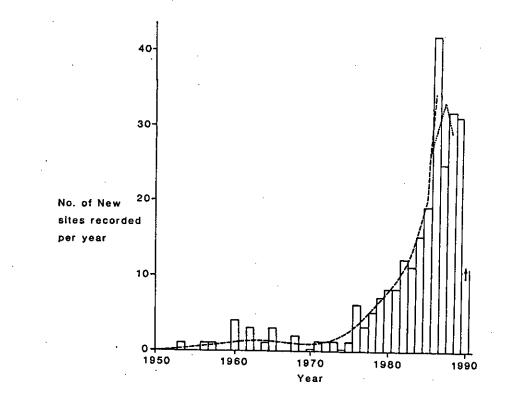
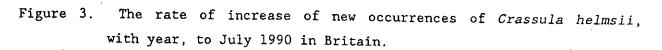
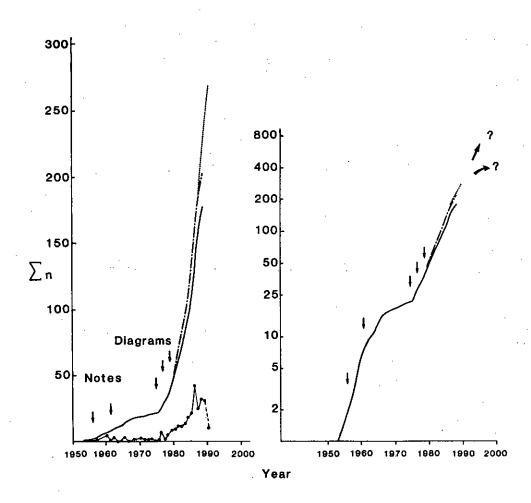


Figure 2. A comparison of the distribution of *C. helmsii* between the twenty year period 1970 and 1990, for the British Isles.







(b)

(a)

Figure 4.

The (a) arithmetic and (b) logarithmic number of actual year of new occurrences (solid line) of *Crassula helmsii* in Britain to July 1990 together with correction for those sites with only approximate year (dashed lines) eg. as 1980's. The possible rates of continued new occurrences are indicated by the extrapolation (bold arrows) on the logarithmic diagram (b).

(key - $\downarrow \downarrow$ notes = approximate date of notes on the presence of *Crassula helmsii* published in house journals, see Dawson and Warman, 1987; $\downarrow \downarrow$ Diagrams = approximate date of publishing of diagnostic figures of *C. helmsii*, see above; Irl = First Irish record)

4. DISCUSSION, CONCLUSION AND RECOMMENDATIONS

The objectives of the work reported were to:

- investigate a control technique for Crassula helmsii by comparing herbicides and a herbicidal chemical both in tank and field trials at suitable selected sites;
- synthesize tank and field trials with observations of other control attempts at sites over a wide geographical and morphological range, to produce some guidelines for the control of this plant;
- 3. assess the current status, distribution and increase of this plant in Britain.

The first objective of comparing the effectiveness of different aquatic herbicides was successful in tank trials but not in field trials on emergent stands. Comparison of both untreated emergent and underwater stands showed that the degree of control varied with herbicide. Underwater stands of *Crassula helmsii* were well controlled by diquat and diquat-alginate whereas emergent stands were only partially susceptible to one herbicide glyphosate. Hydrogen peroxide was apparently quite effective initially but was limited to a direct kill or scorching effect. By comparison with the normal requirements of weed control there are two problems in the attempted elimination of this plant;

1. the typical biomass of *Crassula helmsii* is considerably higher during the approved application period (eg 17 kg m⁻² fresh weight for emergent growth, Table 6) than normal weeds, thus giving an unusually low ratio of herbicide to 'weed' biomass, and,

2. elimination is desired not merely the firm control as required for most aquatic sites.

These problems are exemplified by the field trials on both drying turves and emergent stands, in which a single application at the approved dose produced little significant effect; underwater stands of typically lower biomass were for more successful. Multiple applications (eg 3 in 15 months) of herbicide at the approved dose rates seem to be required but this may not be possible because of the approved application periods and other constraints. The questions of dose rate and timing have been investigated with tank trials on glyphosate as part of 'off-label' trials at concentrations up to ten times the normal maximum dose but these were insufficient to give more than two-thirds control in a single application. Multiple applications were not attempted and both this and the effects of the addition of Mixture B, an approved mixture of two non-ionic surfactants, should be tested in further tank and field trials if eradication of this plant from nature reserves is to

be achieved; the plant may in addition be much more resistant than many others and further comparative trials may be required.

The second objective, to synthesize the results of herbicide tank and field trials with the variety of requirements and susceptibility of a range of sites to prevent or moderate the further continuing spread of Crassula helmsii, indicated that guidelines were required for sites with differing degrees of dominance or area of site invaded and that some techniques were ineffective or counter-productive. Manual or mechanical control was an example of the latter as it led to the increase in the number of viable fragments within the wet area, loss of local flora and an increase in the risk of spread to other sites on operators or machinery. The use of flame throwers was simply ineffective, laborious and expensive. Herbicides should be applied as effectively as possible on the first application as reduced or further applications only cause the loss of other more susceptible species and enhance the dominance of C. helmsii . Application of herbicide in winter when native species are less common may cause less effect and the natural seed bank can help to regenerate the local flora. The efficacy of diquat-alginate has often been suggested as suspect when calcium levels exceed 10 mg 1-1 due to competitive action at the cell surface. However no such effect was observed despite a variety of calcium levels in the trials.

The third objective of assessing the current status and any change, confirm that the previous assessments and predictions were correct ie the doubling rate for new sites reported is about every 2 years and the geographic distribution is increasing particularly for the south east of Britain. The current number of sites at which C. helmsii occurs is c. 270, of which 16% (c. 40 sites) are in nature reserves or SSSIs; there are, also, a number of sites (c. 18) in close proximity to nature reserves and to which the plant may spread in the near future. The definition of a site adopted by each recorder varied but is taken to mean presence within a one kilometre square in this report. Unfortunately, this definition has included up to seven ponds or wet areas as a single site in some localities; the number of site occurrences (c. 270) is therefore an underestimate. The dispersal of the plant between sites probably occurs by many mechanisms and although accidental transference with animals or plants (particularly amphibians to 'scrapes') and also directly by animals, was suspected, no convincing evidence was found. Other mechanisms compatible with the known tolerances and biology of the plant are likely to include transfer on equipment such as fishing nets, baskets, boats, boots. Thus it would appear that most British

British freshwaters are susceptible to invasion by this plant. Preliminary analysis of data collected in Australia indicates that Britain lies within the range of requirements for this plant when considered in terms of water chemistry, rainfall, dryness, altitude, frost and snow conditions, in addition to which the plant was found in protected estuaries within 0.05-0.1m above the sea water surface; the interpretation of the latter in a European context is difficult due to the reduced tidal range in the Southern Australia. There is an increase in the number of sites with elevated concentrations of salt and also in the number of sites near or on the banks of rivers. The extent to which the plant can grow in semi-saline water eg estuaries, salt marshes etc is not yet established but recent experiments indicate that shoots will both survive half sea water for some weeks and will recover from inundation by normal sea water (Dawson, Brock & Henville, in prep.). Recommendations for further work on the control of Crassula helmsii

1. Improvements in the control of emergent stands of Crassula helmsii either by using glyphosate in an off-label way or optimizing the concentration of surfactant additive or to undertake new user trials with the manufacturers of Glyphosate, to determine appropriate off-label dose rates and surfactant/adjuvent concentrations. Alternatively, further research to assess the herbicidal properties and by-products of simple chemical compounds for use in nature reserves (or by the use of other herbicides) could be undertaken. The use of hydrogen peroxide in these trials resulted in some control but this was not fully exploited and further investigation of 'peroxygen' generating compounds, in particular, is suggested.

2. Undertake or monitor whole site trials using the guidelines to test efficacy in eliminating *C. helmsii* from nature reserves and to determine floristic or faunal changes.

3. Formulate a strategy for monitoring and controlling the invasion of nature reserves by introduced plants including *C. helmsii* to wetlands. This would involve a study of the secondary or local invasion of sites and could result in a policy of containment to the South East of England with a policy of eradication elsewhere. This should reduce the chance of invasion of Scottish sites to which this plant is seemingly well adapted; the current trend of increasing eutrophication of freshwater lochs by fish ranching activities, etc, may well prove an ideal take off point for this plant especially in the absence of a native flora with both the potential to exist and to take full advantage of elevated nutrient levels.

4. Assess the vulnerability of semi-saline reserves (especially estuaries) to invasion by *C. helmsii*. Research funded in part by TERF and NERC indicates that this plant will tolerate saline conditions up to half sea water by a combination of tolerance and growth strategy.

5. Produce an advisory leaflet on the biology and control of *C*. *helmsii* with recommendations for notification of new introductions and monitoring.

6. Organize a central register to collect and collate records of the presence of *C*. *helmsii* and attempts at control.

5. SUGGESTED PROVISIONAL GUIDELINES FOR THE CONTROL OF Crassula helmsii

Crassula helmsii (Tillaea recurva to the water gardener or aquatic supplier) is identifiable in the field growing on damp soil near or in water by its short dense stands and mid- to yellowish-green succulent-like appearance. The pairs of unstalked opposite leaves (4-24mm) borne on rigid stems which also bear small white 4-petaled ariel flowers on short stalks singly singly in their axils in summer. The joining of the leaf bases into a c lmm collar is a distinctive character and allows the plant to be readily distinguished from other species, such as, *Callitriche spp*, especially in their underwater forms. The leaf shape is simple and varies from a long narrow near-parallel to very slightly elliptical with sharp or bluntish tip. The leaf tip allows the underwater form of the plant to be readily distinguished from *Callitriche spp* in particular which has notched leaf tips.

1. Identify and obtain confirmation of the plant together with its associated flora. Occurrences should be notified to a central register (eg Biological Record Centre, Monkswood or to F H Dawson, Institute of Freshwater Ecology). (Confirmation samples should be dried and stored on herbarium-style sheets.)

2. Obtain permission for access and control from the owner, discuss control strategy with local NCC office and inform the local National Rivers Authority as necessary that herbicidal control is to be undertaken.

Small areas - up to areas of 20 m² or larger if a drying turf (400 m⁻²). Cover with an opaque material eg geotextile, black polythene, rick sheet, old carpet etc, for 6-10 weeks as soon as possible following identification of plant. Such material may require to be weighted at corners and elsewhere, to keep it in position. (or spot treat with herbicides as below) Medium sized areas - 20 to 1000 m⁻²

Apply the following herbicides

diquat alginate to water at the rate on the label

(ie 0.5 litre per 100 m^2 of Midstream if less than 0.3m in depth

or 1 litre per $100m^2$ if greater than 0.3m)

at anytime but avoid times when water conditions are turbid.

glyphosate to emergent stands or drying turves at the rate on the label

(ie 5 litres per ha of Roundup, 0.5-2% of Mixture B may also be added) 'when plants are actively growing with a full emergence at the flowering and up to dieback stage'

Other Approved aquatic herbicides are less or not effective and should be avoided (asulam, 2,4-D amine, dalapon, dichlobenil and terbutryne).

Sections of the pond or margins should be enclosed by a fence of fine wire mesh surrounding an area of about twice that of the plant stand to entrap pieces of shoot released following herbicide application. The contained area should be monitored before removal of the fence or reapplication of herbicide (possibly to a significantly decreased area).

Large areas - greater than 1000 m^{-2} or 25% of water body as margin or area. 1. Remove as much *C. helmsii* to bank as possible, stack and compost under light proof cover eg rick sheet, 20 cm of soil close to the site

- do not transport material from affected site.

- 2. Apply herbicide, as above.
- Monitor 6 monthly and reapply herbicides to (possibly reduced) areas of regrowth of C. helmsii.
- 4. Reintroduce native flora from unaffected part of water body or adjacent area.

The time of application of the herbicide may be adjusted to suit regrowth of local flora from rhizomes or seeds. During the autumn, normal application in accordance with the label is legally acceptable for diquat-alginate but not after 'mid September' for glyphosate, however, as *C. helmsii* continues 'active growth' during this period and for the majority of the year 'off label use' should be considered. Care must be taken to avoid causing the death of autumn germinating seedlings of some temporary pool plant species which then rest overwinter before active spring growth.

A balance must also be determined between the use of the more effective herbicide recommended for underwater use (diquat) versus the reduced dispersion of that recommended for use on emergent stands of *C. helmsii* (glyphosate) during times of maintained high or low water level.

ALL AREAS

Remove fragments from boots and other equipment before leaving a site.

All areas must be carefully monitored by carefully examining several small areas for developing shoots or small buried rhizomes within the area previously occupied by the plant and also adjacent areas; this should be continued at quarterly intervals for up to 5 years following apparent elimination of *C. helmsii*.

Note. Pesticides may only legally be applied by operators with an appropriate certificate of competence (or by persons in their direct control) issued by the National Proficiency Test Council for Agriculture and Horticulture, under the Control of Pesticide Regulations, 1986 and in accordance with the appropriate Code of Practice under Food and Environmental Protection Act 1985, to avoid complications involving ownership and control of the land.

Plan -Pond margin

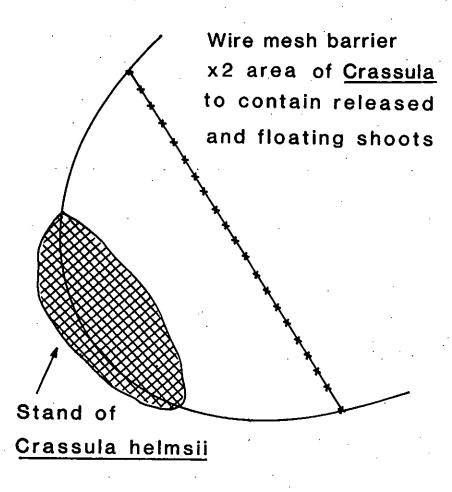


Figure 5. The preliminary proposal for containing fragments in the treatment of the smaller areas of *C. helmsii* in medium- to large-sized water bodies.

6. ACKNOWLEDGEMENTS

The chemicals diquat alginate ('Midstream') and diquat ('Reglone') were donated by ICI Agrochemicals and glyphosate ('Roundup') by Monsanto Agricultural Company for use in these trials; the remainder were purchased.

7. BIBLIOGRAPHY

Cooke A.S. (Ed.) 1986. The use of herbicides on nature reserves. Focus on Nature Conservation Series 14. Nature Conservancy Council, Peterborough. 80 pp.

- Dawson F.H. (1988a). An investigation of the control of *Crassula helmsii* by herbicidal chemicals (with interim guidelines on control) preliminary report. Report to Nature Conservancy Council. pp 64.
- Dawson F.H. (1988b) The alien aquatic *Crassula helmsii* continues to expand its distribution in Britain. *BSBI News* 49, 43.
- Dawson F.H. (1989) Some attempts at the control of the alien aquatic *Crassula* helmsii (T. Kirk) Cockayne. BSBI News 51, 46.
- Dawson F.H. & Warman E.A. (1987) Crassula helmsii (T. Kirk) Cockayne; is it an aggressive alien aquatic plant in Britain? Environmental Conservation 42, 247-272.(Abstract in BSBI News 45, 38-39, April 1987)
- Dawson F.H. (1990) The spread of *Crassula helmsii* (Kirk) Cockayne in Britain. BES Industrial Ecology Group proceedings of a meeting on the biology and control of invasive plants, University of Wales, College of Cardiff, 20-21 September 1990)
- Dawson F.H., Brock M.E. & Henville P. (in prep) The responses to salinity of the alien aquatic *Crassula helmsii* (T. Kirk) Cockayne and its potential for invasion of estuaries. (Abstract in *BSBI News* 45, 38-39, April 1987)

also (see Appendix IV)

Crassula Watch 1, Nov. 1987 4 pp, Crassula Watch 2, Nov. 1988 4 pp, Crassula Watch 3, Nov. 1990 4 pp

APPENDIX I

Photocopies of the labels of Approved aquatic herbicides and some product safety sheets as used in trials.

(appropriate aquatic sections marked by vertical bars)

Asulox

BRACKEN CONTROL

TIMING

Bracken should be treated IN FULL FROND. Spray on a dry day when fronds are fully expended, soft and bright green and before the onset of senescence. Normally this will be within the period early July to late August (early August in N. Britain). Senescence begins with the fronds turning a darker green, becoming glossy and hard to the touch with subsequent treasing.

DIRECTIONS FOR USE For bracken control, ASULOX may be applied in water with or without "Agraf" or in mixture with "Actipron". These additives increase the rate of uptake of ASULOX by the bracken fronds thereby improving reliability under adverse climatic conditions. Additives should not be used in forestry situations.

Preparation (a) ASULOX and water: Half fill the spray tank or container with water and then pour in the required amount of ASULOX. Top up with water then add "Agret" where this is being used. Ensure thorough mixing before commencing to spray.

(b) ASULOX and "Actipron". Mix ASULOX and "Actipron" thoroughly before filling the

Always adjust the sprayer or direct the appliance to give uniform coverage of the bracken fronds.

HILL LAND, AGRICULTURAL LAND AND NON-CROP AREAS 1. HILL

APPLICATION RATES AND METHODS

(i) Aerial application by helicopter. Conventional water based system.
 With water and "Agral". Mix 11 litres of ASULOX with 44 L/ha water (8 pt with 4 gel/ac) and "Agral" at rate of 100 ml per 100/L of spray solution. Application can be made with either conventional or Delavan "Raindrop" nozzles.

"Raindrop" nozzles give larger droplets which lessen the risk of drift evaporation.

Low volume oil based system; With water and "Actipron": mix 11-litres of ASLULOX with 7 litres of "Actiron" and 2 L/ha of water 18 pt with 5pt and 1 ½ pt/ac). Delavan "Raindrop" nozzles are necessary.

In both cases it is essential to determine swath width before spraying. Ground markers should be used to aid swath matching.

Fixed wing aircraft are not recommended for the application of ASULOX to

bracken. (ii) Tractor mounted sprayer - use ASULOX at 11 L/ha in 400 to 500 L/ha of water. (8 pt with 35 to 45 gat/ac).

- (iii) Hand-operated knepsack sprayer or motorised mist-blower mix 11 L/ha of ASULOX with 50 to 200 L/ha of water. (B pt with 4 ½ to 18 gal/ac) and "Agral" at the rate of 10 ml per 10 L of spray solution. Do not use where bracken exceeds waist height, as coverage and ultimately control will be made and the second secon
- (iv) Spot treatment with knapsack or hand-lance -- mix 10 parts ASULOX and 1 p. with 1000 parts water (see Guide to Dilution Retes). Apply to the point of run-of rt Agral Extra care is required with lower volume application to ensure coverage is complete and even
- (v) Low volume drift-spraying with "Micron Ulva" use ASULOX at 11 L/ha with "Actipron" at 7 L/ha (8 pt with 5 pt/ac). A total of 18 L/ha (13 pt/ac). Spraying Procedure for the "Micron Ulva"

Spraying who a "Micron Ulva" requires close attention to detail and the method of spraying. The best results will be obtained when the work is carried out carefully, methodically and accurately.

In order to drift the spray mixture onto the bracken there must be a steady wind of 5 to 25 km/hr (3 to 15 mph) over the area to be sprayed. DO NOT treat when the wind is gusty or changuable in direction. For ease of spraying on steep hills spray along the contours. Therefore, the wind should be blowing up or down the slope.

Ineretore, the wind should be blowing up or down the slope. Accurate marking of the swaths with brightly coloured cares or flags should be carried out in every case. If the bracken is dense, it may be necessary to walk along the swath lines before spraving to establish a relatively free path. . Start spraving 3 metres (3 yards or 3 paces) inside the downwind edge of the bracken to be cleared. Walk through the bracken at right angles to the wind holding the head of the 'Micron Uha' approximately one metre above the top of the bracken. The spray head should always be held downwind of the operator with the face away from the operator. The faed bottle when using the grey feed nozale and 1 metre (1 yard or 1 pace) every 3 seconds when using the grey feed nozale and 1 metre (1 yard or 1 pace) every 3 k seconds when using the green feed nozale.

On reaching the far edge of the bracken move 3 metres (3 yards or 3 paces) into the wind and return across the area. Continue spraying in this manner using passes every 3 metres (3 yards or 3 paces) through the bracken and using the canes or flags as swath markers until the area to be sprayed has been covered.

Feed Nozzle	Nominal Flow Rate of Mixture		alking Speed Im swath		Takan Ipray
Colour	(ml/aec)	metres/minute	seconds/pace	1 acre	1 hectare
Grey	2.0	22	3	1 hour	2½ hours
Green	4.0	- 44	154	30 mins	1% hours

DO NOT USE the red feed nozzle for non-forestry application-

Note: 1 metre approx, equals 1 yard or 1 pace.

As a check on applications % bottle should be emptied in about 90 metres or paces. One full "Micron Ulva" bottle (1 litre or 1 % pt) will treat approximately 550 square netres (approx. 1/8th acre).

After use, the feed nozzle should always be washed out with water to prevent

subsequent blockard Batteries for the "Micron Ulva" should be replaced after five hours use.

FOLLOW-UP TREATMENTS

Because of the nature of bracken growth and the difficulty of spraying sheltered or uneven terrain, 100% control is rarely achieved. Any bracken surviving should be spraged as soon as it recovers to full green frond, (which may be the year following initial application but more likely the second year following initial application).

IF NO FOLLOW-UP TREATMENT OR LAND IMPROVEMENT PROGRAMME IS CARRIED OUT RESPRAYING MAY BE NECESSARY WITHIN 5 YEARS

AFTER CARE DO NOT cut the bracken or admit stock for at least 14 days after spraying and preferably leave it undisturbed until late autumn.

In order to qualify for A.H.G.S. or A.D.G.S. grants it may be necessary to undertake some form of altercare involving one or all of follow-up bracken treatments: liming, fertilizing or re-seeding. The requirements for grant aid vary locally therefore contact either your local A.D.A.S. or D.A.F.S. office about eligibility and requirements for grant aid before commencing work,

EFFECT ON SWARD

Some grasses and herbs will be damaged by the full dose in practice however, the bracken canopy protects the sward. Any check to these species is only temporary. The more sensitive species include Yorkstria-fog. Timothy, Cock's foot, bents, annual meedow-grass, daisy, docks, plantains and asxifrage.

EFFECTS ON TREES AND SHRUBS

Most species are unaffacted however, young specimens of the following may exhibit chlornsis and a slight check in growth if sprayed directly while actively growing:-

Beech	Grand fir	Scots pine
Birch	Japanese larch	Bilberry
Corsican pine	Norway spruce	Gorse
Douglas fir	Poplar	Heathers
Elm	Sitka spruce	

Mature specimens of the above, as well as Hawthorn, Hully and Rowan will be unharmed Western hemlock and Willows are more susceptible and thus should not be sprayed.

2. BRACKEN - IN FORESTRY AREAS

There are three main situations in which ASULOX may be used in forestry :---

- (i) Areas to be used for new plantings should be treated during the summer prior to planting, and then planted up in accordance with normal practice for the district.
- bit this particle of in sector and the internet particle of the sector of the secto

the following year is likely. (iii) Newly-planeta areas. Two methods of use may be employed the bracken may be "whipped" or cut early in the season and the ASULOX applied to regrowth later. This effectively means by the time the spraying is carried out growth has ceased on most tree species and the risk of any check removed Alternatively, ASULOX may be applied overall to the undisturbed canopy. In either case, due to the relatively insignificant effect of ASULOX on the frond growth during the season of application, the brack en will inevitably have to be cut before the end of the season to prevent collapse on to the young trees. An interval of at least fourteen days should elapse between spraying and cutting.

APPLICATION RATES AND METHODS: FORESTRY ONLY

The rate of ASULOX applied will depend upon the period of protection or release from bracken required. No additives are recommended.

- (i) Tractor mounted sprayer apply 5 to 10 L/ha of ASULOX in 200 to 300 L/ha of water. (3 ½ to 7 pt in 20 to 30 gal/ ac).
- Hand-operated knapsack apply 5 to 10 L/ha of ASULOX in 90 to 175 L/ha of water (3% to 7 pt in 9 to 17 gal/ac).
- (iii) Spot treatment with knapsack or hand-lance mix 1 part ASULOX with 100 parts water (see Guide to Dilution Rates).
- Low volume drift spraying with the "Micron Ulva" apply nest ASULOX at 5 to 10 L/ha using the red feed-nozzle and a walking speed of 1 pace per second. Use a swath of not more than 3 metres wide, or direct the spray cloud over the three rows.
- Asriel: helicopter apply 6 to 10 L/ha of ASULOX in a total volume, including water, of 55 L/ha 13% to 7 pt in total volume of 5 gal/ac). Use either Delavan "Raind:op" or conventional nozzles.

Planting Programmes Pre-planting: Leave bracken undisturbed until it dies back, then plant up in accordance with normal forestry practice.

normal forearry preview. Post-planting: See IEFFECT ON TREES AND SHRUBS) above. Allow at least 14 days between application and cutting or clearing bracken from small trees.

CAUTIONS

Spray ASULOX at or just before full frond extension (minimum 3 'pairs' of 'leaves') and before

Do make sure the bracken is actively growing, light green and soft to the touch before spraying.

Do not apply during or immediately after drought pariods or in conditions of high temperature and low humidity.

The use of the red feed nozzle for "Micron Ulva" application is restricted to forestry use where only bracken suppression is required.

The fronds must not be damaged by stock, frost or by cutting before treatment. Do not treat bracken affected by late frosts (bronzed and sturited fronds).

Herbicidal symptoms are virtually absent in the year of spraying but in the following season there is little or no frond re-growth. At least 6 weeks should elapse between applying ASULOX and sowing or planting any

subsequent crop.

TANK MIXING

The use of products other than those adjuvants or wetters listed for the various methods of application is not recommended.

GUIDE TO DILUTION RATES

FOR BRACKEN -- 1 PART ASULOX TO 100 PARTS WATER

	KNAPSACK	SPRAYER	
SPRAYER CAPACITY	AMOUNT OF ASULOX PER FILLING	SPRAYER CAPACITY	AMOUNT OF ASULOX PEF FILLING
L	ml	gal.	fl. oz.
5 7	50	1	1%
	70	1%	2 %
10	100	2	3%
12	120	2 %	4
20	200	4	6%
	STANDARD SPRAYER	WITH HAND-LANC	£
SPRAYER	AMOUNT OF	SPRAYER	AMOUNT OF
CAPACITY	ASULOX PER FILLING	CAPACITY	ASULOX PER FILLING
L	L	' gal	pt
200	2.0	40	3%
250	2.5	50	4
300	3.0	60	45.
400	4.0	80	6%
500	5.0	100	8

DOCK CONTROL (broad-leaved and curled) Docks (broad leaved and curled) For hest readits against outablished docks, treat when the plants are actively growing and in full tent but Lefore any signs of emergance of llower stems. If cutting, grazing or poaching has taken place, the docks must be allowed to receiver adequate follage before ASULOX is applied as us to ensure the ASULOX is completely absorbed into the plant system. Do NOT graze or mow for at least one week after spraying. APPLICATION RATES, METHODS AND TIMING

DIRECTIONS FOR USE Preparation Hall fall the spray tank or container with water and then poor in the required amount of ASULOX. Top up with water. Ensure thorough mixing before commercing spraying Always adjust the spray machine or direct the appliance to give uniform coverage at the height of the docks.

The case that we prove work to do or extra Due to a final the provide work to do or extra Due to a final the provide work to do or extra Due to a final the provide work to do or extra Due to a final the provide work to do or extra Due to a final the provide work to do or extra Due to a final the provide work to do or extra Due to a final the provide work to do or extra Due to a final the provide work to do or extra Due to a final the provide work to do or extra Due to a final the provide work to do or extra Due to a final the provide work to do or extra Due to a final the provide work to do or extra Due to a final the provide work to do or extra Due to a final the provide work to do or extra Due to a final the provide work to do or extra Due to a final the provide work to do or extra Due to a final the provide work to do or extra Due to the provide work to the provide to the provide to the provide Due to the provide work to the provide to the prov	Do nut treat Istablishmeni	asture and established leys.	STANDARD CROP SPRAYER: Apply 2.8 L/ha		between April and Septe		
The Let an Int Program Section 2014 and 2014 an		grassland or leys in the year of th	ASULOX in 200 L/ha of water 12 pt in 18 nal/act.	are IN FULL LEA Treat before the	F and when grassland m	anagement permits iso	a beiewit treat the leads
Carbon Definition Advances on the section of the s			Take care that the sprayed swaths do not overlap.	re-growth.			near maneery
by a standard during of parts from the sector of the sect			KNAPSACK SPRAYER (Spot treatment) See	Light Infestation A sincle application	ns of recently establish	ned docks.	
Heinist A statione A sta			Use a standard dilution of 1 part ASULOX in	Heavy or long a	stablished infestations	of docks.	
			200 parts of water. Avoid spraying to "run off".	TWO SPRAYS	re recommended.	ar the first touchment 3	the interval homeon
Publick A skow C C past set ASUO Notice a soving to Past A skow C				the first and seco	ind sprays must be at lea	st 10 MONTHS. Alway	
Audown	aylieids		As above.	Do not use ASU	LOX before mowing f	or hay.	e may be a short tensi
Apply Mys As allows Sport plate famous to adapt option more 70 to Carp point a control with a control of the plate option option of the control option opt				loss of bulk due t These include Be	o control of the ducks an ints (Agrostis spp), mea	nd the prosence of sens dow-grass (Poa-sppl, Y	alive filaza attecres
	ilaya luys		As above.	Spray fields dest	ined for silage productio	n within 7 to 10 days pr	
Cuting were delayed und after optique as delayed in a derivative of eages Link Adopti, Parr, Paur, Link Adopti, Paur, Pau			· · ·	final cut. Having	allowed adequate regro	with of the docks, but a	n any event inot later
				cutting were dela	ayed until after spraying,	or alternatively, avoid	ich would occur if s sward damage fran
	stablished u	orchards (Apple, Pear, Plum,	Use ASULOX as a directed soray around the base	spraying too soo	n after cutting for silage.	, 	
Production Produci	Charry).		of the plants where treatment adjacent to a crop is required.				
Chalding lime (uf). Constraints are used to deploy the lime (uf). Constraints are used to	stablished B	Blackcurrants and Hops.	Do not treat blackcurrant cuttings, hop sets or 'weak' hills.				
Display 2012 Display 2012			ASULOX in 200 to 400 L/ha of watur (3 pt in 18	growing well and	Fare in FULL-LEAF Inot	flowering). Always allo	w at least 3 weeks
Billing with same lance stacking in the bind with same lance structure is			to 36 gal/ac).	between mowing spraving.	g and application. Do no	t mow until one week l	nas elapsed after
Second and during of year of ASULOX to 200 FFECT ON CRASSES AND CLOVERS Output of Weak And Query of year of ASULOX. When ASULOX is used on boths, which is the during the presence of the during the during the presence of the during the durin			litted with hand-lance attachment (See Goide	Grassus may be	temporarily retaided, bu	it very few broad leave	d plants (except docks)
Parts of Water, Avoid sparying to "num aff". Get On GRASSES AND CLOVERS Juddividually guidess can subject with ASULOX. When ASULOX is used on bonk, maked is classes and Tionity work, with or with the glasses and Tionity work and the gravity and the set of the glasses and Tionity work and the gravity of a work of the set of the gravity of a work of the set of the gravity of a work of the set of t				are alfected.			
Indefinition register care softward is in tradiction work, which work work is work work work work work work work work							
				GUIDE TO DILUTION	N RATES	· · · · · · · · · · · · · · · · · · ·	
and and a humporty check in growth. Cack's four and Yorkable for may be severely innanced with a humporty. Cack and the severely innanced with a humporty check in a severely innanced with a humport check in a humport chec	stablished i escues ma	ye grasses can safely be treated with addw orasses and Timothy second	h ASULOX. When ASULOX is used on bents,			15 water	
Indust tablebled clovers are practicely unalitable by ASULOX but seadings may be assessed as more between grading or mowing and application of seating or mowing and application of the response to the response to the response to the dock roots. SPRAYER AMOUNT OF <	iccur and a	a temporary check to prowth. Co	k's loot and Yorkshire for may be severale				KNAPSACK SPRAND
CAPACITY ASULOX PER CAPACITY ASULOX PER CAPACITY ASULOX PER AnsSEAND MANAGEMENT 5 1 4 0 a sport Astrona racionary of 3 works or more between grazing or mowing and application of 5 5 1 4 SULUX Strand 1 5 25 1 4 SULUX Strand 1 5 25 1 4 SULUX Strand Strand 1 5 25 1 4 SULUX Strand WHEN TO TREAT 1 1 20 10 4 1 SYSTEM WHEN TO TREAT Character movel integrated with management systems in the much system strand system strand system ASLOX YER AMOUNT OF SPRAYER AMOUNT OF SYSTEM WHEN TO TREAT Character movel integrated works and the much system strand system s	inched to	tablished clovers are practically u	affected by ASULOX but seedings may be	SPRAYER		SPILAYER	
L ml gat. Basel RASSLAND MANAGEMENT e parage. Allow a nacewery of weeks or nore between grazing or mowing and application of superstandard of the sector of t					ASULOX PER		ASULOX PEH
AASSLAND MANAGEMENT 5 AASSLAND MANAGEMENT 5 BASSLAND MANAGEMENT 5 Bayers, Albox and convey of 3 weeks or more betwoon grazing or mowing and application of strategrade with management systems in the 10 weeks or more betwoon grazing or mowing metaprices 5 BOVIDED DOCKS ARE IN THE CORRECT STAGE FOR SPRAY TREATMENT is a described or out application may be best integrade with management systems in the 10 weeks or may be best integrade with management systems in the 10 weeks or may be best integrade with management systems in the 10 weeks or may be best integrade with management systems in the 10 weeks or may be best integrade with management systems in the 10 weeks or may be best integrade with management systems in the 10 weeks or may be best integrade with management systems in the 10 weeks or may be best integrade with management systems in the 10 weeks or may be best integrade with management systems in the 10 weeks or may be best integrade with management systems in the 10 weeks or may be best integrade with management systems in the 10 weeks or may be best integrade with management systems in the 10 weeks or may be best integrade with management systems in the 10 weeks or may be best integrade with management systems in the 10 weeks or may be best integrade with management systems in the 10 weeks or may be best integrade with management systems in the 10 weeks or may be best integrade with management systems in the 10 weeks or may be best integrade with management systems in the 10 weeks or may be best integrade with management systems in the 10 weeks or may be best integrade with weeks or management systems in the 10 weeks or may be best integrade with management systems in the 10 weeks or may be best integrade with management systems in the 10 weeks or may best best integrade with weeks or ma			•			14.53	
 a prove. Allow a receivery of 3 weeks or more between grazing or moving and application of 5010X. Do not page 2010X. The second power applying ASULOX application may be best integrated with management systems in the flowing ways: SYSTEM WHEN TO TREAT General systems TREAT AT ANY TIME SETVEEN. SYSTEM WHEN TO TREAT General systems TREAT AT ANY TIME SETVEEN. SYSTEM WHEN TO TREAT General systems TREAT AT ANY TIME SETVEEN. SYSTEM WHEN TO TREAT General systems TREAT AT ANY TIME SETVEEN. SYSTEM WHEN TO TREAT General systems TREAT AT ANY TIME SETVEEN. SYSTEM WHEN TO TREAT General systems TREAT AT ANY TIME SETVEEN. SYSTEM WHEN TO TREAT General systems TREAT AT ANY TIME SETVEEN. General systems TREAT AT ANY TIME SETVEEN. General systems AS ABOVE General systems AS ABOVE General systems AS ABOVE General systems AS ABOVE General systems General systems General systems AS ABOVE General systems AS ABOVE General systems General systems AS ABOVE General systems General systems General systems General systems AS ABOVE General systems General systems General systems Gene	RASSLAN	ID MANAGEMENT			····		
SULUX. 0 0 0 2 1/2 Rowine Downs Concerts Trade FOR SPARY TREATMENT is discribed avoid ASULOX SARE IN THE CORRECT STAGE FOR SPARY TREATMENT is discribed avoid ASULOX SARE IN THE CORRECT STAGE FOR SPARY TREATMENT is discribed avoid ASULOX SARE IN THE CORRECT STAGE FOR SPARY TREATMENT is discribed avoid ASULOX SARE IN THE CORRECT STAGE FOR SPARY TREATMENT is discribed avoid ASULOX SARE IN THE CORRECT STAGE FOR SPARY TREATMENT is discribed avoid ASULOX SARE IN THE CORRECT STAGE FOR SPARY TREATMENT is discribed avoid ASULOX SARE IN THE CORRECT STAGE FOR SPARY TREATMENT is discribed avoid ASULOX FOR SPARYER ANDUNT OF CARACITY ASULOX FOR TREATMENT is discribed avoid ASULOX FOR SPARYER ANDUNT OF CARACITY ASULOX FOR TREATMENT is discribed avoid av	re spray: A		between grazing or mowing and application of	7	35		
Jobs the humbridized to be translocated to the dock costs. Jobs	ASULOX.				50	2	1 %
Jone and SULDX application may be best integrated with management systems in the inforwing ways: STADARDSPATER WITHAND LAND in the inforward systems in the inforward system such as a such as	allow the her	rbicide to be translocated to the doc	k roots.			4	
Moving ways: SPRAYER ANDUNT OF SPRAYER ANDUNT OF Strate WHEN TO TREAT CAPACITY ASULOX PER CAPACITY ASULOX PER CAPACITY FILLING General systems IRAT AT ANY TIME BETWEEN April AND September: Class moving in devisable after stock nonnoval, three works dist atoms of three works stock nonnoval, three works as atoching may commerce even days after freatment. 200 1.0 40 1:- 200 1.25 60 2:- 200 1.25 60 2:- 300 1.5 60 2:- 2:- 100 4 400 2.5 100 4 2:- 2:- 300 1.5 60 2:- 2:- 100 4 400 2.5 100 4 2:- 2:- 400 2.5 100 4 2:- 2:- 1111 AS ABOVE 500 2:- 100 4 0111 Shuye SPHAY IN LATE SUMMER CUT INNG Fill AIRAT IN DATS BETORES CaUTIONS CaUTIONS CaUTIONS 0111 Or SHAY IN LATE SUMMER MINWIG 101 SHUKEN IN LATE SUMMER MINWIG 101 SHUKEN IN LATE SUMMER MINWIG 102 SHUKEN IN LATE SUMMER MINWIG 102 SHUKEN IN LATE SUMM						STANDARD SPHAY	ER WITH HAND LANC
SYSTEM WHEN TO TREAT FILLING FILLING General systems TREAT AT ANY TIME BETWEEN Anit AND September: Close moving is a dowable after stuck removal, firms works and a septiming. Commerce several days after freatment. 200 1.0 40 1- 200 1.0 40 1- 200 1.0 40 1- 200 1.0 40 1- 200 1.0 40 1- 200 1.0 40 1- 200 1.0 40 1- 200 1.0 40 1- 200 1.0 40 1- 200 1.0 40 1- 200 1.0 40 1- 200 1.0 40 1- 200 1.0 40 1- 200 1.0 1.0 40 1- 200 1.0 40 201 1.0 1.0 1.0 1.0 40 1- 200 201 1.1 1.1 1.0 1.0 1.0 1.0 1.0 1.0 201 1.1 1.1 1.1 1.0 1.0 1.0 1.0 1.0 1.0 1.0 1.0 201 1.1 1.1 1.0 1.0 <td></td> <td></td> <td>a</td> <td></td> <td></td> <td></td> <td></td>			a				
SYSTEM WHEN TO TREAT L L gal µ1 General systems TREAT AT ANY TIME BETWEEN And AND Systems balace moving is advantable drim stack removes balace spraying. Close moving is advantable drim stack removes balace spraying. And SABOVE 10 4 250 1.25 50 2:>>>>>>>>>>>>>>>>>>>>>>>>>>>>>>>>>>>				CAPACITY		CAPACITY	
General systems IREAT AT ANY TIME BETWEEN April AND September Close moving is advisatile at on stuck removal, three works barloe spring. RASS 200 1.0 40 1-:- RASS April AND September stuck removal, three works barloe spring. Ra attoching may commence seven days after toatment. The attoching may commence seven days after toatment. 200 1.0 40 1-:- RASS mann days after toatment. or fill animate amount days after toatment. or grant animation of the structure and barbone to the atternation of the structure and barbone to the atternation of the structure and barbone to the atternation of the structure and the structure and the structure and atternation of the structure and any regrowth as tide at and any regrowth as tide atternation of the structure and and any regrowth as tide at and atternation of the structure and and associated. Normally these symptoms do not appear of SHAY TIMELY INTER VIEKS AFTER CULLINGS OH UITING Mays SHAY TIMEL WIEKS AFTER MIDWING CROPS The structure atternation and atternation of the structure and and the atternation of the structure has ended) OLIOWING CROPS Toe structure atternation and structure and applicing partial and structure atternation and applications and any sequence and the addition atternation of the structure and and the structure atternation and atternation of the structure of structure atternation and applications and and the structure atternation and any regrowth at the fold the structure atternation and application atternatin atternation and any regrowth at the structure atternatio		SYSTEM		L		. gal.	
Application Application 300 1.5 60 2.5 Close moving is advisable atime stock remixed, three woulds balace syring. Ro stocking may commence seven days after fraatment. 300 1.5 60 2.5 ARASS Balace syring. Ro stocking may commence seven days after fraatment. 600 2.0 800 3.4 MAZING Intensive systems AS ABOVE 500 2.5 100 4 Maxing SPIAY IN LATE SUMMER THEAL RADDOCKS DEND FOIL SLACE to below in or SPIAY IN LATE SUMMER THEAL RADDOCKS DEND THEAL RADDOCKS DEND THEAL INFORMENT CUITING CUITING CUITING commence seven days after fraatment. Sdage SPIAY IN LATE SUMMER THA INFORMENT SPIAY IN LATE SUMMER THA INFORMENT CUITING commence seven days after fraatment. or SPIAY IN LATE SUMMER THA INFORMENT SPIAY IN LATE SUMMER THA INFORMENT SPIAY IN LATE SUMMER THA INFORMENT or SPIAY IN LATE SUMMER THA INFORMENT SPIAY IN LATE SUMMER THA INFORMENT SPIAY IN LATE SUMMER THA INFORMENT or SPIAY IN LATE SUMMER THA INFORMENT SPIAY IN LATE SUMMER THA INFORMENT SPIAY IN LATE SUMMER THA INFORMENT or SPIAY IN LATE SUMMER THA INFORMENT SPIAY IN LATE SUMMER THA INFORMENT SPIAY IN LATE SUMMER THA INFORMENT or SPIAY IN LATE SUMMER THA INFORMENT SPIAY IN LATE SUMMER THA INFORMENT SPIAY IN LATE SUMMER THA INFORMENT <td></td> <td></td> <td></td> <td></td> <td></td> <td></td> <td></td>							
ASS Closer moving is advisable aftern stock removal, three works before graving. As stocking may commence even days after treatment. 400 2.0 80 3.1 ARASS As stocking may commence even days after treatment. 500 2.5 100 4 ARASS As stocking may commence even days after treatment. 500 2.5 100 4 Arass As ABOVE When stock during the greent in a treated passion, the restored for a minimum of 4 weaksal or 500 2.5 100 4 Arass As ABOVE As ABOVE When stock during the winter mound access to treated areas for at heart 4 Or 5014 StLAGE to below! SPRAY IN LATE SUMMER THEAT PADOCKS DESTINED of CUTTING to truey of the CUTTING to truey of the commence of CUTTING to truey of the commence of SPRAY IN LATE SUMMER THEAT PADOCKS DESTINED of SPRAY IN LATE SUMMER CUTTING The action of ASULOX against duck is a relatively slow. Hubbickil symptoms are yethowing to entipe commence of SPRAY IN LATE SUMMER CUTTING The action of ASULOX against duck is a relatively slow. Hubbickil symptoms are yethowing to entipe commence of SPRAY IN LATE SUMMER CUTTING The action of ASULOX against duck is a relatively slow. Hubbickil symptoms are yethowing to entipe commence of SPRAY IN LATE SUMMER CUTTING The action of ASULOX against duck is a relatively slow. Hubbickil symptoms are yethowing to entipe commence of SPRAY IN LATE SUMMER CUTTING The action of ASULOX against duck is a relatively slow. Hubbickil symptoms are yethowing to entipe commence of SPRAY IN LATE SUMMER Movemence of SPRAY IN LATE SUMMER Mov		General systems					
BAZING 500 25 100 4 ASS Subcle straying. AS ABOVE Cuttons BAZING Intensive systems AS ABOVE Intensive systems AS ABOVE Cuttons Of draminuts against burrenoved for a minimum of 4 workal SPRAY IN LATE SUMMER THAI PADDOCKS DESTINDD FOR SULAX CE to below? SPRAY IN LATE SUMMER THAI PADDOCKS DESTINDD CUTING SPRAY IN INTO PAS BEFORE CUTING SPRAY IN INTO PAS BEFORE CUTING SPRAY IN INTO PAS BEFORE CUTING THAIR WILKS AFTER MIWWING SPRAY IN IN IN SERVICE SPRAY IN IN IN INSERVICE SPRAY IN IN IN INSERVICE SPRAY IN IN IN INSERVICE SPRAY IN IN IN SERVICE SPRAY IN IN IN INSERVICE SPRAY IN IN IN INSE			Close mowing is advisable after	400	2.0	80	
RASS Ru stocking may comments Seven days after treatment. Seven days after treatment. Intensive systems AS ABOVE Iff animate summa be removed for a minimum of 4 works1 SPHAY IN LATE SUMMER TREAT PADDOCKS DESTINED or TREAT PADDOCKS DESTINED or TREAT PADDOCKS DESTINED or SPHAY 2 to 10 DAYS BEFORE CUTTING Do not treat docks during the winter months. i.e. October to Match inclusive, during the works atomistion of all works1 Skuge SPHAY IN LATE SUMMER TREAT PADDOCKS DESTINED or SPHAY TIN ID DAYS BEFORE CUTTING har unit if date of CUTTING har unit if date of CUTTING har unit if date of CUTTING har unit if date of SPHAY IN INTER SUMMER TUTING har unit if date of SPHAY IN INTER SUMMER CUTTING The action of ASULOX sumises of all the flow on apparent unit if nouch to large or SPHAY IN INTER SUMMER CUTTING har unit if the second of SPHAY IN INTER SUMMER of SPHAY IN INTER SUMMER difference SUMWING or SPHAY IN INTER SUMMER after the criticing preparatione has entable Support SPHAY IN INTER SUMMER OF SPHAY IN INTER SUMMER after the criticing preparatione has entable OLLOWING CROPS SPHAY IN INTER SUMMER after the criticing preparatione has entable SUPAY IN INTER SUMMER CUTTING through preparatione has entable OLLOWING CROPS I treat 6 works should elapse between applying ASULOX and saving or planting any after the criticing preparatione has entable CONTAINER THOROUGHY CONTAINER THOROUGHY Is and the post of the section CONTAINER THOROUGHY CONTAINER THOROUGHY States of the section CONTAINER THOROUG			stock removal, three weeks			100	
DR Intensive systems AS ABOVE or SPRAY IN LATE SUMMER fill animate cannot be renerved for a minimum of 4 weeks at or SPRAY IN LATE SUMMER THEAT PADDOCKS DESTINED FOR SUACE Los below! Starge SPRAY IN LATE SUMMER THEAT PADDOCKS DESTINED FOR SUACE Los below! Starge SPRAY IN LATE SUMMER THEAT PADDOCKS DESTINED FOR SUACE Los below! Starge SPRAY IN LATE SUMMER THEAT PADDOCKS DESTINED FOR SUACE Los below! or SPRAY IN LATE SUMMER CUTING CAN BE SUMMER or SPRAY IN LATE SUMMER MOWING OF or SPRAY IN LATE SUMMER after the cutting group and the cutting group and after the cutting group and the cutting group and the server and head start at a set of start start after the cutting group and the cutting group and the server and head start at a set of start start after the cutting group and the cutting group and the cutting group and the cutting gr	CBASS		Re stocking may commence		tent in a booted of the	this and	
Or SPRAY IN LATE SUMMER TRRAT PADDOCKS DESTINED FOR SULACE tas below! Or SPRAY IN LATE SUMMER TRRAT PADDOCKS DESTINED FOR SULACE tas below! Suge SPRAY IN LATE SUMMER TRRAT PADDOCKS DESTINED FOR SULACE tas below! Suge SPRAY IN 10 DAYS BEFORE CUTING Or SPRAY IN 10 DAYS BEFORE CUTING in truth wild and or SPRAY IN 10 DAYS BEFORE CUTING in truth wild and and stored. Normally these symptoms are yellowing and service and any regrowth is red and distorted. Normally these symptoms do not apport in the leaves and any regrowth is red and distorted. Normally these symptoms do not apport in a service and any regrowth is red and distorted. Normally these symptoms do not apport in the service and any regrowth is red and distorted. Normally these symptoms do not apport in a service and any regrowth is red and distorted. Normally these symptoms do not apport in the service and any regrowth is red and distorted. Normally these symptoms are yellowing a weeks atter treatment, nave the service and any regrowth is red and distorted. Normally these symptoms do not apport to or SPRAY THILE WEEKS ATTER CUTING Or Or SPRAY THILE WEEKS ATTER MOWING or SPRAY THILE WEEKS ATTER MOWING or SPRAY THILE WEEKS ATTER MOWING and solution musical and biotoche and the work. OLLOWING CROPS to feat the during applicit as a tank mix with the following or planning and the out of other biotoche control may be applied as a tank mix with the following for the control of other biotoche control may be applied as a tank mix with the following for the control of other biotoche control may be applied as a tank mix with the following for the control of other bin and the andot discorder to the actin the actin and di	FOR			 patatable to grazing liv 	estock. They should be	donied access to treati	rood may become ma ed areas for at least 4 to
In a minimum of 4 worksh or SPRAY IN LATE SUMMER TIFAT PADDOCKS DESTINED of DESTINCE Stuge SPRAY IN LATE SUMMER TIFAT PADDOCKS DESTINED of DESTINCE CUITING have been and the full effect may not become apparent unit 6 mouths hare to criting can be predictemined of SPRAY IN LATE SUMMER CUITING ANY TIMET WELKS AFTER CUITING OF The accin of ASULOX and the full effect may not become apparent unit 6 mouths hare the searce and any regrowth is red and distorted. Normally these symptoms do not appear and the full effect may not become apparent unit 6 mouths hare the searce and any regrowth is red and distorted. Normally these symptoms do not appear and contained and regrowth is red and distorted. Normally these symptoms do not appear a series after treatment heavy integrations of dock sectors can spray and the sectors and any regrowth is red and distorted. Normally these symptoms do not appear and contained and the sectors and and the sector and the full effect may not become appearent work. KEEP LIVESTOCK OUT of treated areas out the hard of the constained. MAXS MILLES SPRAY IN LATE SUMMER CUITING and the two contained and the sector and distorted. Normally the sector and the contained and the sector and thease and and the sector and thease and the sector andot	JHAZING	or	A2 ABOVE	Do not treat docks do	vort has died and become ming the winter musthe	e unpalatable. Line October to Marc	h industria do not to
bit AT IN ALLE SUMMER bit AT INCLUE SUMMER bit AT INCLUE SUMMER cor CIT INCLINE SUMMER cor			SPHAY IN LATE CUMBERCO	once the flowering ste	in starts to emerge or at	the flowering stage.	
Siluge SPRAY 7 to 10 DAVS BEFORE CUT TING Siluge SPRAY 7 to 10 DAVS BEFORE CUT TING or SPRAY 1 in 10 produces the produce instanding or or SPRAY 1 INITE WILLS WILLS AFTER CUT TING or SPRAY 1N LATE SUMMEH UFTING SPRAY 1N LATE SUMMEH UFTING SPRAY IN LATE SUMMEH OF SPRAY IN LATE SUMMEH OLLOWING CROPS COLLOWING CROPS I class 6 weeks should clapso hetwoon applying ASULOX and soving or planting any chast endot SULOX To control may be applied as a tank mus with the following for entimated for dock control may be applied as a tank mus with the following for entimated for bank bank at and the source substant and should be and endots for and allows and allow and allows and allows and allow and allows and allows and allow and allows and allow and allows and allow and allow and allow and the source suband the and the and the and the and th			TREAT PADDOCKS DESTINED	The action of ASULO	Kagainst docks is relativ	vely slow. Herbicidal sy	
or CUTING The under if data of cutting can be predutemined of cutting can be predutemined base ended If over-grazing or poaching takes place after treatment heavy intestations of dock seedlar cutting can be predutemined of cutting can be predutemined base ended or SPHAY INTATE UNEX AFTER MOWING or SPHAY INTATE UNEX AFTER MOWING or SPHAY INTATE UNEX AFTER MOWING or DO NOT CONTAMINATE PONDS, WATERWAYS OR DITCHES with chemical of or continee." OLLOWING CROPS t least 6 works should elapso between applying ASULOX and sowing or planning any absequent crop ANK MIXING SULOX when applied for dock control may be applied as a tank mix with the following for ic control chepping bitstap, plantans clearing thistap, plantans clearing thistap, plantans To control chepping bitstap, plantans VPAY + ASULOX Approved formulations To control chepping bitstap, plantans To control chepping bitstap, plantans Approved formulations To control chepping bitstap, plantans To control chepping bitstap, plantans * Tapper of the straft * ASULOX Approved formulations To control chepping bitstap, plantans To control chepping bitstap, plantans * Tapproved		C.I		 Itie leaves and any region 3 weeks after matrixer 	rowth is red and distorte it, and the full effect non-	 Normally these symp sticl become an university 	ptoms do not appear un until 6 avantes tona
or SPRAY INTACE SUMMER or SPRAY INTACE SUMMER UITING Mays or SPRAY INTACE SUMMER UITING Mays or SPRAY INTACE SUMMER UITING Mays or SPRAY INTACE SUMMER uiting can be predictemined SPRAY INTACE SUMMER or SPRAY INTACE SUMMER or SPRAY INTACE SUMMER or SPRAY INTACE SUMMER differ the criting programme has ended bas ended Strate Summer OLLOWING CROPS T least 6 wreaks should elapse between applying ASULOX and sowing or planning any date state for dock control may be applied as a tank mix writh the following for is control dick weeds. SULOX when applied for dock control may be applied as a tank mix writh the following for is control dick plantance. CRAT (A SULOX To control cheeping bitisto, plantance. CRAPTOX PLUS + ASULOX To control cheeping bitisto, plantance. SUMOY X + ASULOX To control cheickweed. Approved formulations To control cheickweed. Approved formulations To control cheickweed. Approved for modulations To control chickweed. Approved fo		34396		If over-grazing or poa-	ching takes place after	treatment heavy infes	alions of dock southing
RASS or SPRAY IN LATE SUMMER UTTING Hays SPRAY IN LATE SUMMER or SPRAY IN LATE SUMMER differ the criticity programme bas ended! base ended! DO NOT CONTAMINATE PONDS, WATERWAYS OR DITCHES with cherne of one or contrainer." OLLOWING CROPS T least 6 weaks should elapso between applying ASULOX and sowing or planning any abaquent cop obsequent Cop SULOX when applied for dock control may be applied as a tank mix with the following for control of bab bread leaved weads. SULOX when applied for dock control may be applied as a tank mix with the following for criterion of the bread bab bab provide social tas aver and weat work or control tas aver and weat work or control tas aver and weat work or aver and weat work or aver and weat work. VCPA + ASULOX To control cheickweel. Approved formulations To control chickweel. washing in the source of the bread theorem and bababie control or aver and weat work. VPA + ASULOX To control chickweel. Approved formulations To control chickweel. Approved formulations To control chickweel. Approved			of cirtuing can be predutermined	can occur. They are su	sceptible to ASULOX.		
ITTING Get SPHAY IN LATE SUMMER UPTING Hays SPHAY IN LATE SUMMER Or SPHAY IN LATE SUMMER after the criticity programme has ended base ended STORE IN ORIGINAL CONTAINATE PONDS, WATERWAYS OR DITCHES with chemical on or container.** STORE IN ORIGINAL CONTAINER, tightly closed, in a safe place. base ended has ended OLLOWING CROPS SULOX and sowing or planting any control reginations should be practised. CULOWING CROPS To control closeping busines as a tank mix with the following for infinition of other bread leaved weats. SULOX when applied for dock control may be applied as a tank mix with the following for infinition of other bread leaved weats. To control closeping busines control may be applied busines control closeping busines control closeping busines control may busines and the work with the following for infinitions 'Wash of the bread action of closeping busines closeping busines control may busines at the following in the standard weats following weats down and the standard weats following weats down an		0r	SPRAY THREE WEEKS AFTER CUT ING				
UTTING Hays SPHAY THRT E WEEKS AFTER MOWING or SPHAY IN LAILS UMMER after the entring programme has ended To control regulations or SPHAY IN LAILS UMMER after the entring programme has ended To control regulations or SPHAY IN LAILS UMMER after the entring programme has ended To control regulations or SPHAY IN LAILS UMMER after the entring programme has ended To control regulations OLLOWING CROPS Least 6 weeks should elapso between applying ASULOX and sowing or planting any anx MIXING To control creaping bisto as a tank mix with the following for infinition of other bread heaved weeds. CIGRITOX 50 + ASULOX To control creaping bisto, planters, creaping thisto, planters, creaping thisto, planters, creaping thisto, planters, comprised weeds the following infinition of the bread heaved weeds. CIGRITOX FULLY To control creaping thisto, planters, creaping thisto, planters, creaping thisto, planters, comprised weeds the following in infinition of control creaping thisto, planters, contension of the bread heaved weeds. To control creaping thisto, planters, creaping thisto, planters, creaping thisto, planters, creaping thisto, planters, creaping thisto, planters, comprised the add the control means and add the control of the program of the should be active regulation to the intermediation of the control of the order of the should the control of the program of the should be active regulation the of the control of the control of creaping thisto, planters, control of other bread the control of the should be active regrand the conder the bread the contend the control of the		UI		KEEP LIVESTOCK O	UT of treated areas u	intil fuliage of any po	solious weeds, sin h
or SPHAY IN FAIL SUMMER after the criticing programme has ended container.** OLLOWING CROPS STORE IN ORIGINAL CONTAINER THOROUGHLY and dispose of safely Vision of the criticing programme has ended Wash out container.** OLLOWING CROPS STORE IN ORIGINAL CONTAINER THOROUGHLY and dispose of safely Vision of the criticing programme has ended Wash out container.** OLLOWING CROPS I least 6 weeks should elapso between applying ASULOX and sowing or planting any ANK MIXING SULDX kmit specific control may be applied as a tank mix with the following for in control of other broad heaved weats. CGRTOX 50 + ASULOX To control creeping battericity, creeping thistie, plantains CMPOTOX PLUS + ASULOX To control creeping battericity, creeping thistie, plantains To control creeping battericity, creeping thistie, plantains COMPITOX EXTRA + ASULOX To control creeping battericity, creeping thistie, plantains To control creeping thistie, plantains MAREMINIST To control creeping thistie, plantains To control creeping thistie, plantains Compositie + ASULOX To control creeping thistie, plantains To control creeping thistie, plantains Control creeping thistie, plantains To control creeping thistie, plantains To control creeping thistie, plantains Control creeping thistie, plantains		Haust		 ragwort, has died and 	bocomo unualatable *		
after the criticity programme has ended OLLOWING CROPS t least 6 weeks should leapso between applying ASULOX and sowing or planting any absequent cop ANK MIXING SUL 0X when applied for dock control may be applied as a tank mix with the following for information of other bread leaved weeds. SUL 0X when applied for dock control may be applied as a tank mix with the following for informatic complexity distantiations and allowing the store control creaping thistio, plantanos i (Ref 0X 50 + ASULOX to control creaping thistio, plantanos i (Ref 0X	FUH			container.**			φ −ettit cinaditisial (N 175
When using a hand farms, the following percentions should be practised. OLLOWING CROPS OLLOWING CROPS It least 6 weeks should elapse between applying ASULOX and soving or planting any becaute of percentions. Anx MIXING SUL OX when applied for dock control may be applied as a tank mix with the following for instrumture of the weeks. SUL OX when applied for dock control may be applied as a tank mix with the following for is structure. SUL OX when applied for dock control may be applied as a tank mix with the following for is structure. SUL OX when applied for dock control may be applied as a tank mix with the following for is structure. SUL OX when applied for dock control may be applied as a tank mix with the following for is structure. SUL OX when applied for dock control may be applied as a tank mix with the following for is structure. SUL OX when applied for dock control may be applied by platters. GRITOX 50 + ASULOX To control creeping thistio, plantains COMPIOX PLUS + ASULOX To control chickwood. Mixture is the blant inequalities. The applied for dock control may be applied to thistic. MIXIPOTOX PLUS + ASULOX To control chickwood. Approved formulations To control chickwood. Mixture is the blant inequality and the struct means and inductor is a structure. To control chickwood. Mixture is t	FOR				CONTAINED Boldback	osed, in a safe place.	
OLLOWING CROPS 1 least 6 weeks should elapse between applying ASULOX and sowing or planning any ubasquant crop ANK MIXING ANK MIXING SULOX when applied for dock control may be applied as a tank mux with the following for ic control of the breat fleaved weats. I o control cheeping hottocrup, C/PA + ASULOX I Control cheeping thistle, plantanes * IROPOTOX PLUS + ASULOX Creeping thistle, plantanes * Monor Sul Cox * To control chickweed. * Monor Sul Cox * To control chickweed. * Approved formulationas * ASULOX Approved formulationas * ASULOX	FOR		SPHAY IN LATL SUMMER after the criting programme	STORE IN ORIGINAL	NER THOROUGHLY	d distance of estate	
t least 6 works should elapso between applying ASULOX and sowing or planting any abaquent crop AnK MIXING . DO NOT BREATHE SPRAY MIST. BOONT BREATHER SPR	FOR		SPHAY IN LATL SUMMER after the criting programme	STORE IN ORIGINAL WASH OUT CONTAL When using a hand lar	NER THOROUGHLY an nee, the following addin	onal precautions shoul	d be practised
desequent crop ANK MIXING SULOX when applied for dock control may be applied as a tank mix write the following for accontrol of other breach leaved weats. SULOX when applied for dock control may be applied as a tank mix write the following for accontrol of other breach leaved weats. SULOX is a complex plant and the comple	FOH CUTTING	QI	SPHAY IN LATL SUMMER after the criting programme	STORE IN ORIGINAL WASH OUT CONTAL When using a hand la WASH HANDS AND	NER THOROUGHLY an nee, the following addin EXPOSED SKIN before	onal precautions shoul meals and after work	
SULOX when applied for dock control may be applied as a tank mix write the following for introdict of the thread leaved weats. SULOX is a control creeping hotterctp, the control creeping hotterctp, contained a control of the control of the thread leaved weats. SULOX is a control creeping hotterctp, contained a control creeping hotterctp, contained a control of the control of the control creeping hotterctp, contained a control of the control of the control creeping hotterctp, contained a control of the control of the control creeping hotterctp, contained a control of the	FOH L'U FTING FOLLOWIN At least 6 v	or IG CROPS wrets stronkt clapso terwoon app	SPHAY IN LATI. SUMMER after the cutting programme has index	STORE IN ORIGINAL WASH OUT CONTAI When using a hand la WASH HANDS AND WEAR PROTECTIVE DO NOT BREATHES	NER THOROUGHLY an nue, the following addin EXPOSED SKIN before OVERALLS, BOOTS AI PHAY MIST.	onal precautions shoul meals and after work ND GEUVES during ap	plication.
ine control of other broad leaved weads. (in control of other broad leaved weads. (in control of other broad leaved weads. (in control of cheapting battericity) (reeping bistle, plantans (reeping bistle, plant	FOH CUTTING FOLLOWIN At least 6 v	or IG CROPS weeks should elapso between app clop	SPHAY IN LATI. SUMMER after the cutting programme has index	STORE IN ORIGINAL WASH OUT CONTAI When using a hant la WASH HANDS AND WEAR PROTECTIVE DO NOT BREATHE S WASH ALL PROTEC This lay take for indiver	NER THOROUGHLY an nea, the following addin EXPOSED SKIN historic OVERALLS, BOOTS AT PHAY MIST. TIVE CLOTHING thorough A Stational Jacobia	onal precautions shoul meals and after work ND GCOVES during ap ightly after rise, especia supercentity initiation and	plication. Ny INE INSIGES of gloves familiara dia voala
ACPA* + ASULOX Creeping thistle, plantains ACPA* + ASULOX Be before the querying of an harder is undertain. The arge query deface Authority Cathere is the analysis of an harder is undertain. The arge query deface Authority Cathere is the analysis of an harder is undertain. The arge query deface Authority Cathere is the analysis of an harder is undertain. The arge query deface Authority Cathere is the analysis of an harder is undertained. The arge query deface Authority Cathere is the analysis of an harder is undertain. The arge query deface Authority Cathere is the analysis of an harder is undertained and the arge query deface Authority Cathere is the analysis of an harder is undertained and the arge query deface Authority Cathere is the arge query deface and is the arge query deface Authority Cathere is the arge query deface and is	FOR CUTTING FOLLOWIN At least 6 v solbsoquent TANK MIXI ASULOX wi	or IG CROPS wreks should elapso between app crop ING hen applied for dock control may b	SPHAY IN LATL SUMMER after the contring programme has ended lying ASULOX and sowing or planting any	STORE IN ORIGINAL WASH OUT CONTAL When using a hund la WASH HANDS AND WEAR PROTECTIVE DO NOT BREATHE S WASH ALL PROTEC This lay take build two The surg take solutions for	NER THOROUGHLY an nuce, the following addin EXPOSED SKIN turbre OVERALLS, HOOTS AI PRAY MIST. TIVE CLOTHING thorough the following generating the the construct has been and that	onal precautions shoul meals and after work ND GEUVES during app ightly after rise, especial generic mater indefinitions and a new meter investigations for	plication. By the insides of gloce's gradientics of the second
et 1ROPOTOX PLUS + ASULOX ACCOMPTOX PLUS + ASULOX ACCOMPTOX PLUS + ASULOX To constrol chickwool. ACCOMPTOX PLUS + ASULOX To constrol chickwool. The Provide the Value of the V	FOR CUTTING FOLLOWIN At least 6 v subsequents TANK MIXI ASULOX wi the control o	or IG CROPS weeks should elapso between app erop ING hen applied for dock control may b of other broad leaved weeds.	SPHAY IN LATL SUMMER after the curtiling programme has ended lying ASULOX and sowing or planting any expelled as a tank mix write the following for	STORE IN ORIGINAL WASH OUT CONTAI When using a hand far WASH HANDS AND WEAR PROTECTIVE DO NOT BREATHES WASH ALL PROTECTIVE This day faile service work The same of ASULO Kin Sofety Prin attems Sche Cutatementer it genome	NER THOROUGHLY an nice, the following addin EXPOSED SKIN before OVERALLS, BOOTS AI PRAY MIST. TIVE CLOTHING thereof as following internet, dependent the control of back for and don't the solution of back for an and don't the solution of th	onal precautions shoul meas and after work ND GEUVES during ap goperisting atternise, especia goperisting atternise, especial goperisting atternistic as he heaves can plender a may a sumamenter an as may	plication. In the markets of glove s ignitiation of the second mean density of the second mean density of the second
http://p.sift* + ASULOX #MAD285 Approved formulations #Argenet task mark of Imperial Chemical Industries, pttreptora Approved formulations #Argenet task mark of the Brock Performatives provide task Mercent Under the Argenet Task mark of the Brock Performatives provide task	At least 6 v subsequents TANK MIXI ASULOX with the control of AGRITOX 50	or IG CROPS weeks should elapso between app crop ING hen applied for dock control may b of other broad leaved weeds. 0 + ASULOX	SPHAY IN LATL STIMMER after the cutting programme has ended lying ASULOX and sowing or planting any e applied as a tank nex with the following for to control creeping bottercop,	STORE IN ORIGINAL WASH OUT CONTAI When using a hand ta WASH HANDS AND WEAR PROTECTIVE DO NOT BREATHES WASH ALL PROTEC WASH ALL PROTECTIVE The next fail for any series that the series of the series of the series of the series of the series of the series of the series of the series of the series of the series of the series of the series o	NER THOROUGHLY an nice, the following addin EXPOSED SKIN lightner OVERALLS, BOOTS AL PRAY MIST. TIVE CLOTHING thorough as biowing analog a bio- nal that here a water, advector the totals been agreent bud were the totals been agreent bud were the thorough advector advector the thorough advector advector to the thorough advector advector advector to the thorough advector advector advector to the thorough advector advector advector advector to the thorough advector advector advector advector advector advector to the thorough advector advector to thorough advector advecto	onal precautions shoul meals and after work. ND GEUVES (himny app ighly after use, especial specification in andress and specification in a statistical is near water waters has be also near waters and statistical taken is constructed in a water action mission and the water. Actionally	plication. By the machined gloves ignoritistage of the second mechanication shows the analysis of the second second and doing for the second second
Instruption with the ASULUX "Agat" is the hademark of imperced Chemical Industries plot, England Approved Tormelyticians "Argonal is the Registrand Ends with all the Britich Percenting starts of the Structure of Methods and the Britich Percenting starts of the Structure of Methods and the Britich Percenting starts of the Structure of Methods and the Structure of	FOLLOWIN At least 6 v subsequent TANK MIXI ASULOX wi the control c AGRETOX 5 MCPA: + A or TROPOTI	or IG CROPS weeks should elapso between app crop ING then applied for dock control may be of other broad leaved weads. 0 + ASULOX ASULOX OX PLUS + ASULOX	SPHAY IN LATL STIMMER after the cutting programme has ended lying ASULOX and sowing or planting any e applied as a tank nex with the following for to control creeping bottercop,	STORE IN ORIGINAL WASH OUT CONTAI When using a hand is WASH HANDS AND WEAR PROTECTIVE DO NOT BREATHES WASH ALL PROTECC "The law Law contained "The and the second was being the advanced of the second washing the second of the second of the second of the second of the second of the second of the second of the second of the second of the second of the second of the second of the second of the	NER THOROUGHLY an Ince, the following addite EXPOSED SKIN Interior OVERALLS, HOOTS AL PHAY MIST. THVE CLOTHING thuroug as following surgered that who will the been green that who will the been green that who will the been surgered that who will be been subject to the the unit the been subject to the the the other subject to the subject to the been subject to the subject to the the been subject to the subject to the subject to the been subject to the subject to the subject to the been subject to the subject to the subject to the subject to the subject to the subject to the tenden taken subject to the	onal preclations shoul models and altur work. NO GEOVES flamma ago species of the sister sectors and sectors of the sectors and of their sectors works for the states and should be altern a condensation as in a single manner coll for water. In the agreement for externer of	plication. Ily the markets of glocks s granticity of excession reconductor and to the treated containers to the mark dense procession of solar and dense procession at best for the part of the
Marten ' Ufaa'' wanad whate Merten Karasana hat jifa an aa hat jifa an	FOLLOWIN At least 6 Y TANK MIXI ASULOX wi TANK MIXI ASULOX wi TANK MIXI ASULOX WI TANK MIXI ASULOX Y TANFOL OF TROPOTI COMPITOX	or IG CROPS weeks should elapso between app crop ING then applied for dock control may b of other broad leaved weads. 0 + ASULOX ASULOX OX PLUS + ASULOX EXTRA + ASULOX	SPHAY IN LATL SUMMER after the cutting programme has ended lying ASULOX and sowing or planting any e applied as a tank nex with the following for to control creeping bottercop, creeping thistle, plantans	STORE IN ORIGINAL WASH OUT CONTAI When using a hand to WASH HANDS AND WEAR PROTECTIVE DO NOT BREATHES WASH ALL PROTECT "The use of ASULOS for both from adverse Side Comparing a band information both from adverse Side Comparing a band information be before the second of the second second Authority or Witcomeck Authority or Witcomeck Acknowled Bits print (KMI 075)	NER THOROUGHLY an Inco. Thus following architic EXPOSED SKIN Instance OVERALLS, INDUSTS AI PHAY MIST. TIVE CLOTHING thurous as following according works on that here agreed that are on the the second states to rearrange of this regardlates to rearrange of this second states are and at the second states are and at the the second states are and at the second states are and at the second states are a second states are and at the second states are a second states are a second states are a second states are a second states are and at the second states are a second states are a second states are a second states are a second states are second states are a second states are a second states are second states are a second states are a second states are second states are a second states are a second states are second states are a second states	onal preclations shoul models and altura work. NO GEOVES floring ago special storage special special storage special special storage storage special special storage storage special special storage storage special special storage special storage special special special storage special special storage special s	plication. Ily the markets of glocks s granticity of excession reconductor and to the treated containers to the mark dense procession of solar and dense procession at best to be of the containers.
	COH CULTING CULTING COLLOWIN At least 6 v pobsoquent CANK MIXI ASULOX wi the control 5 AGGHTOX 5 AGGHTOX 5 MCPA* + 2 wi TAOPOTI COMPITOX COMPITOX	or IG CROPS wreks should elapso between app cop ING of other broad leaved weads. 0 + ASULOX ASULOX ASULOX ASULOX EXTRA + ASULOX it' + ASULOX	SPHAY IN LATL SUMMER after the cutting programme has ended lying ASULOX and sowing or planting any e applied as a tank nex with the following for to control creeping bottercop, creeping thistle, plantans	STORE IN ORIGINAL WASH OUT CONTAI When using a hand bit WASH HANDS AND WEAR PROTECTIVE DO NOT BREATHES WASH ALL PROTECT "The new of ASULO Ke Sofety from astrong Store Usering almost of document Astrong the Vecucional A Astrong the Vecucional A Brangthen the Kaller and KNIO 7AS	NER THOROUGHLY an Intel of thorowing and the EXPOSED SKIN further OVERALLS, BOUTS AL PRAY MIST. TIVE CLOTHING through a following water, advantage of the topolarized of the topolarized of the topolarized of the topolarized	onal precountrons shoul mode and after work ND GLUVES throng any spenctomatic nucleon and spenctomatic nucleon and spenctomatic transformatic should be added a spence of the second model of the spence strangent and the spence for a meaning in the specific spectra meaning in the specific spectra strangent and the specific spectra strangent and the specific spectra (1974 are the property of Max- (Inspired	plication. Ily the markets of glocks s granticity of excession reconductor and to the treated containers to the mark dense procession of solar and dense procession at best to be of the containers.
	FOLLOWIN AT least 6 v sobsoquent TANK MIXI ASULOX will AGRITOX 50 MCIA' + 2 or 180POTI COMPITOX mescoprop * Approved	or IG CROPS weeks should elapso between app crop ING then applied for dock control may b of other broad leaved weads. 0 + ASULOX ASULOX ASULOX ISTRA + ASULOX it* + ASULOX formulations	SPHAY IN LATL SUMMER after the cutting programme has ended dying ASULOX and sowing or planting any e applied as a tank nux with the following for to control creeping hortercop, creeping thista, plantains To control chickweed.	STORE IN ORIGINAL WASH OUT CONTAI When using a hand be WASH HANDS AND WEAR PHOTECTIVE DO NOT BREATHE'S WASH ALL PROTECT "The new full serviced we belty from attents Stree constraints of service washed the service of the service of ASULO K between the service washed the service of the service of the service KNO 75' "Aged" in the hade negle of "An appoint" is the Regulated We ren't We's matched the	NERTHOROUGHLY an Internet Microwing and the EXPOSED SKIN futures OVERALLS, BOUTS AL PRAY MIST. IVE CLOTHING (Brough a following water, advanced on the book of general that are presented and the book of the presented of the state of the the block of general that are presented of the state of the block of the state of the state of the the block of the state of the presented of the state of the state of the state and a state of the s	onal preclations shoul models and altur work. NO GEOVES forming any spike state reactions are some senar reactions and some senar evaluates for the some senar evaluates for the some senar evaluates are as any manufacture to the water form manufacture to the water form manufacture to the water form manufacture to the water form manufacture to the some form manufacture to the some form manufacture to the some form manufacture of the some form of the some form of the	plication. Ily the markets of glocks s granticity of excession reconductor and to the treated containers to the mark dense procession of solar and dense procession at best to be of the containers.
For further submention alread of effective and unreality and is all May & Baker Distribution on May & Haker Representative No. 149	DH UTTING DLLOWIN Least 6 v Decomposition SULOX w a control c GRTOX 5 CPA + A TROPOTI OMPITOX mouphop is Approved	or IG CROPS weeks should elapso between app crop ING then applied for dock control may b of other broad leaved weads. 0 + ASULOX ASULOX ASULOX ISTRA + ASULOX it* + ASULOX formulations	SPHAY IN LATL SUMMER after the cutting programme has ended dying ASULOX and sowing or planting any e applied as a tank nux with the following for to control creeping hortercop, creeping thista, plantains To control chickweed.	STORE IN ORIGINAL WASH OUT CONTAI When using a hand be WASH HANDS AND WEAR PHOTECTIVE DO NOT BREATHE'S WASH ALL PROTECT "The new full serviced we belty from attents Stree constraints of service washed the service of the service of ASULO K between the service washed the service of the service of the service KNO 75' "Aged" in the hade negle of "An appoint" is the Regulated We ren't We's matched the	NERTHOROUGHLY an Internet Microwing and the EXPOSED SKIN futures OVERALLS, BOUTS AL PRAY MIST. IVE CLOTHING (Brough a following water, advanced on the book of general that are presented and the book of the presented of the state of the the block of general that are presented of the state of the block of the state of the state of the the block of the state of the presented of the state of the state of the state and a state of the s	onal preclations shoul models and altur work. NO GEOVES forming any spike state reactions are some senar reactions and some senar evaluates for the some senar evaluates for the some senar evaluates are as any manufacture to the water form manufacture to the water form manufacture to the water form manufacture to the water form manufacture to the some form manufacture to the some form manufacture to the some form manufacture of the some form of the some form of the	plication III the machine of stores is granulasing of the excel- in considered order of the the construction of the the the construction of the stores of the construction of the stores of the the stores of the stores of the stores of the the stores of the stores of the stores of the the stores of the stores of the stores of the the stores of the stores o

SCOTTIC OTTOOLOTION

DO NOT CONTAMINATE PONDS, WATERWAYS OR DITCHES with chemical or used container.**

STORE IN ORIGINAL CONTAINER, tightly closed, in a safe place.

WASH OUT CONTAINER THOROUGHLY and dispose of safely.

When using a hand lance, the following additional precautions should be practised.

WASH HANDS AND EXPOSED SKIN before meals and after work.

WEAR PROTECTIVE OVERALLS, BOOTS AND GLOVES during application. DO NOT BREATHE SPRAY MIST.

WASH ALL PROTECTIVE CLOTHING thoroughly after use, especially the insides of gloves.

This may take several weeks following spraying, depending upon climate conditions and growth stage of the weeds.


The use of ASULOX for the control of bracken and docks near surface waters has been considered under the Pesticides Safety Precautions Scheme. It has been agreed that, whilst every care should be taken to avoid contamination, the direct contamination of running or standing water, adventitious contamination such as may arise during the normal course of spraying should offer no harm to operators, to users and consumers of the water, to domestic and farm animals and to wild life. Before the spraying of such areas is undertaken, the appropriate River Authority Catchment Board, River Purification Au hority or Waterworks Undertaking should be notified.


ACKA DIAH EDGEARENITE



Contains 480g per litre (38% w/w) 2, 4-D as dimethylamine salt

Controls weeds in grassland, cereals and in water.





派がいるはない。したとうためにない。こことのなったのであった。

FOR THE CONTROL OF SOME FLOATING AND EMERGENT WATER WEEDS AND FOR MANY BROADLEAVED WEEDS GROWING ON WATERWAY AND DITCHEBANKS AND IN STILL OR SEQ VILY MOVING WATER. The Rivers Prevention of Pollution. Acts 1951 and 1961 the Rivers (Prevention of Pollution) Occiliand Acts 1951 and 1965 may apply to the act of applying this netricide for the control of weeds growing in or by reservoirs and water courses, were rivers streams difficies and drains. Users must discretione consult the appropriate water authority before applying this femicide for the consult the appropriate water authority before applying this femicide for the official. Guideline short net use of Record the official. Guideline short net use of Record to reveal in one and water courses and cakes apublished by the Ministry of Agriculture (Figher Band Food).

Recommendations

Atlas 2,4-D should be applied by spraver, spri y lance or knapsack sprayer interfeast 100 litres of water per hectare or 10 gallons per acre. Timing Apply when weeds are growing well between May and September. Rate of use *Low volume sprayer*: 4-5 or 9-litres Atlas 2,4-10 in at least 100 litres water per hectare or at 2 or 6 4 pints in 10 gallons per acre. Spontreament: 250 millions in 10 gallons per acre.

Weedsconnolled

4.2 Unesperchectare or 3:2 pints per acre Branched Burneed, Soft Rush and Water Mint, 9 Junes per hectare or 6-4 pints per acre Water-cress and Great Willowherb The best control of Soft Rush will be obtained where the rushes are cut and removed in early summer and the Atlas 2:4-D is applied 4 weeks later.

Compatibility

Atlas 2.4-D is compatible with Atlas CMPP and Atlas MCPA and Approved formulations of cypermethrin

HARMITUL IF SWALLOWED AND IN CONTACT WITH SKIN PRECAUTIONS

WHEN USING DO NOT EAT TORINK OR SMOKE WASH-CONGENTRATE from skin of eyes immediately WASH-HANDS AND EXPOSED SKIN before meals and after work KEEP AWAY FROM FOOD, DRINK AND ANIMAL FEEDING STUEFS KEEP OUT OF REACH OF CHILDREN

KEEP EINESTOCK out of treated areas until to liage of any poisonous weeds such as Reproteins died and become uneal atables HARMEULTOCHSH. DOINOT CONTAMINATE PONDS WATERWAYS OR DITCHES with chemicial or used container. Atlast 2, 4-D however MAY BESUSED for the control of a guard weeds in the presence of fish if used in struct accordance with the oriections for waterweed control and the original treatment of a guard use

MER IN ORCHNALCONTAINER/IDBRIDGESED In a Sate place WASH OUTCONTAINER THOROUCHLY and dispose of safety do not rease

IF YOU'FEENDSY/ELL seek medical advice (show the tabel) where the solution of the tabel where tabels are solution of the tabel where tabels are solution of the tabels where tabels are solution of the tabels where tabels are solution of tabels a

Precautions balticular to Aquatic use

Undestrable tains and odours can be caused by the use of Atlas 2, 410 m water, and care must be taken to avoid contaminating water extracted for domestic use. The maximum concentration of Atlas 2, 440 in the water containing or

associated with the weeds to be controlled must not exceed Spom at any point and point

chineatment AVOID DAMACEBY DRIFTONITO SUSCEPTIBLE CROPS Tomato crops available distance may be affected

WASH EODIPMENT THOROUGHLY with water and wetting agent munechaticly attendiscland sphay out Spirity outnessin before storing on an using (planother product)

Increadure texteriorent approximation increases and all estimates Regulations (986

Casoron G-SR

HOW IT WORKS J.

Casoron G-SR is a broad spectrum granular herbicide containing 20% dichlobenil. It is approved under the Control of Pesticides Regulations 1986 for use in water. It controls a wide range of broad-leaved emergents and most rooted floating and submerged species of water weeds.

After application to the water surface, Casoron granules sink down into the mud and disintegrate. The active ingredient is released and is absorbed by the mud. Once absorbed it is taken up by the plant roots causing the death of susceptible weeds. The dose of Casoron is thus not related to water volume as is the case with certain other aquatic herbicides. It is this particular mode of action which enables the partial treatment of submerged weeds.

HOW TO APPLY ∇

Apply by hand, air assisted motorised knapsack or other mechanical applicators direct to the water surface or exposed hydrosoil. Care should be taken to ensure the even distribution of granules.

Water depth		Rate	
mm	leet	kg/ha	lb/ac
300	1	-	-
600	2	28*	25*
900	3	40	37
900+	3+	50	45

 It is impracticable to apply this rate to water bodies less than 1.5 metres (5 feet) in width or 600mm (2 feet in depth). In shallow and narrow waterways use Casoron G.

WHERE TO USE

Casoron G-SR is intended for use either in still waterbodies such as ponds, lakes and reservoirs, or in sluggishly llowing water courses – drains, ditches etc – providing the flow rate does not exceed 90 metres/hour (25cm/10sec). Casoron G-SR is not recommended in faster flowing water unless the flow can be stopped for a minimum of seven days after application.

Use Midstream for the control of submerged aquatic weeds in flowing water.

If fish are known to be present in a waterbody intended for treatment, casoron G-SR and deeper and Sub Lemna trisulca lw-leaved Duckweed Sub. Myriophyllum spp Water-milfoils Sub Potamogeton crispus Curled Pondweed Potamogeton pectinatus Ranunculus spp Sub. Fennel Pondweed Sub. Water-crowfoots Em. Rumex hydrolapathum Water Dock Em. Sagittaria sagittifolia Arrowhead Stratiotes aloides* Water-soldier Sub. Zanichellia palustris Horned Pondweed Moderately Susceptible Em. Alisma plantago-aquatica Water-plantain Lesser Water-parsnip Berula erecta Em. Em. Oenanthe spp Water Dropworts FI. Potamogeton natans Broad-leaved Pondweed Em. Rorippa nasturtium-aquaticum Water-cress Moderately Resistant Nuphar lutea Yellow Water-lily FI Nymphaea alba White Water-lily Amphibious Bistort FI. Polygonum amphibium Potamogeton lucens Sub Shining Pondweed Em Sparganium erectum Branched Bur-reed Resistant Em. Butomus umbellatus Flowering-rush Marsh-marigold Em. Caltha palustris Em Carex spp Sedges Iris pseudacorus Em. Yellow Iris Em. Juncus ettusus Soft Rush FI Lemna minor Common Duckweed Em. Phalaris arundinacea Reed Canary-grass Phragmites australis Em Common Reed Em. Scirpus lacustris Common Club rush Em Typha latilolia Bulrush All filamentous algae (cott) Alg. KEY Alg = Algae Floating spp Em. = Emergent spp Sub. = Submerged spp In certain importance treatment areas this plant because of its ranty is of botanical interest and Where it is present local naturalists should be consulted before

Casoron G-SR

the following recommendation for partial treatment with Casoron G-SR should be adopted.

Partial Treatment

Partial freatment The uptake of dichlobenil by roots in the mud makes it possible to achieve localised control of submerged and emergent weeds. This is of particular value in amenity and recreational water to provide for example, weed-free bathing areas, or, in a fishery, weed free 'swims'. For the latter a minimum of 20 x 20 metres (20×20) ar(b) is instructed. suggested.

By ensuring the maintenance of adequate refuge areas needed by fish when lying up or spawning and which form the habitat of many aquatic invertebrates, partial treatment ensures the maintenance of adequate food chains with minimum disruption to the aquatic habitat. It also enables substantial reductions in the costs of treatment.

Partial treatment is most effective on weeds such as Equisctum spp Hippuris vulgaris, Myriophyllum spp. Potamogeton spp. Runarcados spp.etc, whose root systems within the mud are extensive. It is NOT effective for the control of detached or free floating species such as Ceratophyllum demersum or Lemna spp and may result in a lower level of control of Elodea canadensis whose root system is rather weak and not very extensive.

Although the recommended timing (see below) is in the early spring partial treatment can be made somewhat later, once it can be seen where localised control is required. As this may then increase the risk of de-oxygenation caused by weed die back, it is inadviscable to treat more than 10-20% of the waterbody.

WEEDS CONTROLLED Ner. Susceptible

- Sub. Callitriche stagnalis
- Sub. Ceratophyllum demersum
- Chara Alg.
- Sub. Elodea canadensis Em.
- Equisetum fluviatile Em.
- Equisetum palustre Sub. Fontanalis antipyretica
- Em. Glyceria fluitans
- Em. Hippuris vulgaris
- FI Hydrocharis morsus-ranae Sub.
 - Hottonia palustris

Common Water stawort **Rigid Hornwort** Stonewort Canadian Waterweed Water Horsetail Marsh Horsetail Willow Moss Floating Sweet grass Mare's tail Frogbit Water-violet

Sec. 21 State State Sec. 24

CERTITION REPORT

subsequent water deoxygenation due to die-back of heavy weed stands.

Residual Activity

One application will provide effective control of susceptible weeds for an entire season.



PRECAUTIONS

WASH HANDS before meals and after work. DO NOT DUMP surplus herbicide in water or ditch bottoms. KEEP IN ORIGINAL CONTAINER, tightly closed, in a safe place EMPTY CONTAINER COMPLETELY and dispose of safely. DO NOT USE TREATED WATER for irrigation purposes within TWO works of treatment.

OTHER INFORMATION *

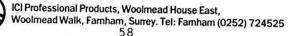
- Application of Casoron G-SR to water may lead to illegal pollution 1. Before using in or near watercourses and lakes therefore, read and follow the requirements set out in the "Guidelines for the Use of Herbicides on Weeds in or near Watercourses and Lakes", * and consult the appropriate Water Authority or River Punification Board.
- *Available from Ministry of Agriculture. Fisheries and Food (Publications), Lion House, Willowburn Estate, Alnwick, Northumberland NE66.
- Water Authorities in England & Wales and River Purification Boards in Scotland have legal responsibilities under the Control of the Pollution Act 1974. If it is intended to treat in or near a reservoir or water which either enters a river or is part of a river system, the appropriate Water Authority or River Purification Board must be consulted before such treatment is made
- 3. Treated water should not be used for imgation within 14 days of
- 4. Keep granules dry before treatment.

WHEN TO USE 瓜

Apply early in spring as soon as active weed growth commences usually in March to May. This overcomes the likelihood of

READ THE LABEL BEFORE YOU BUY: USE PESTICIDES SAFELY

'Casoron' is a registered trade mark and product of Duphar B.V., Weesp, Holland. 'Midstream' is a trade mark of Imperial Chemical Industries PLC.



•



Agrochemicals

Professional Products

Woolmead House East Woolmead Walk, Farnham

Surrey GU9 7UB

Product Safety Data Sheet

Product Name: 'CASORON' GSR

Use: Herbicide (Granules)

Chemical Group: Substituted nitrile

MAFF No: 00451

EMERGENCY TELEPHONE No. (0622) 814777 ANYTIME

ACTIVE INGREDIENT

Common Name: dichlobenil Chemical Abs Reg No.: 1194-65-6 Chemical Name: 2,6-dichlorobenzonitrile

FORMULATION

A granular product containing 20% w/w dichlobenil.

PHYSICAL AND CHEMICAL PROPERTIES

Greyish white granules. Flash point: not applicable Bulk density: 1.1 Water solubility: Insoluble

GENERAL HAZARD STATEMENT

NONE

PRECAUTIONS (from Product Label)

WASH HANDS before meals and after work.

DO NOT DUMP surplus herbicide in water or ditch bottoms.

KEEP IN ORIGINAL CONTAINER, tightly closed, in a safe place.

EMPTY CONTAINER COMPLETELY and dispose of safely.

DO NOT USE TREATED WATER for irrigation purposes within TWO weeks of treatment.

BEFORE USE read the requirements set out in MAFF 'Guidelines for the use of herbicides on weeds in or near water courses and lakes', and CONSULT WATER AUTHORITY.

PROTECTIVE CLOTHING

Refer to:a) Product label precautions for specific clothing requirements.

 b) HSE guidelines on handling of pesticides and protective clothing for use with pesticides.



'Casoron' GSR contd.

FIRST AID

INGESTION

Do not induce vomiting if medical attention can be obtained within a reasonable time (ie one hour); seek such attention immediately. If not, induce vomiting by tickling the back of the throat.

SKIN

Remove contaminated clothing at once. Thoroughly wash areas of contaminated skin with plenty of soap and water. Such immediate action is essential to prevent skin penetration. If feeling unwell, seek medical attention. Contaminated clothing must be re-used only after thorough washing.

EYES

If eyes are contaminated they must be washed out immediately by irrigating the eye for at least 15 minutes. This is done by holding the eye lids open under a steady, gentle stream of water so as to wash off as much of the contaminant as possible. Seek medical attention **after** the above procedure has been carried out.

INHALATION

No adverse effects are likely by this route.

GUIDE TO DOCTOR

If the product is swallowed, symptoms are likely to be non-specific and may include abdominal pain, vomiting and diarrhoea. No specific antidote. General supportive measures only.

STORAGE

Product should be stored in a secure place out of reach of children and pets.

TRANSPORT

Packing Group: Not applicable IMDG Class/Conveyance Class: Non hazardous for transport Proper Shipping Name: Not applicable UN No: Not applicable PackSize(s):25 kg No per outer: 1 outers per pallet: 40

EMERGENCY MEASURES

FIRE

If exposed to fire, keep containers cool by spraying with water.Extinguish preferably with dry agent, foam or water spray. Avoid if possible, the use of water jets.

The information in this Data Sheet is correct at the time of printing. Read the label before you buy: Use pesticides safely

©1988 Imperial Chemical Industries PLC England



SPILLAGE

If product has entered a water course or sewer or grossly contaminated soil or vegetation in a public place, advise police.

DISPOSAL OF UNWANTED PESTICIDE AND CONTAINERS.

Dispose of product concentrate, diluted product and empty containers according to the 'Code of Practice for the Agricultural and Commercial Horticultural Use of Pesticides' available from MAFF.Contact the Local Council Authority for advice on the disposal of pesticide waste or approved pesticide waste disposal contractor.

TOXICITY

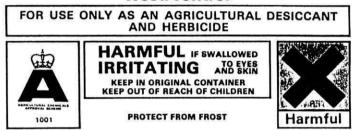
The acute oral LD50 to the rat of dichlobenil is greater than 3160 mg/kg. The acute dermal LD50 is 1350 mg/kg.



REGLONE

Contains 200 g diquat per litre as dibromide (16.7% w/w)

For desiccation of potato haulm, oilseed rape, laid barley and oats, peas harvested dry, field beans, clover for seed and water weed control



'Regione' is a trade mark of the manufacturers Imperial Chemical Industries PLC, Plant Protection Division, Fernhurst, Hastemere, Surrey, Tel: 0428-4061.

This product is approved under the Control of Pesticides Regulations 1986, for use as directed. (MAFF No. 01713).

PRECAUTIONS

General Precautions

WEAR SUITABLE PROTECTIVE GLOVES AND FACE PROTECTION (FACE SHIELD) when handling the concentrate.

TAKE OFF immediately all contaminated clothing and wash underlying skin. Wash clothes before re-use.

WHEN USING DO NOT EAT, DRINK OR SMOKE.

WASH CONCENTRATE from skin or eyes immediately.

DO NOT BREATHE SPRAY MIST.

WASH HANDS AND EXPOSED SKIN before meals and after work.

KEEP AWAY FROM FOOD, DRINK AND ANIMAL FEEDINGSTUFFS.

KEEP OUT OF REACH OF CHILDREN.

KEEP IN ORIGINAL CONTAINER, tightly closed, in a safe place. WASH OUT CONTAINER THOROUGHLY and dispose of safely.

IF YOU FEEL UNWELL, seek medical advice (show the label where possible).

Precautions Particular to Field Use

HARMFUL TO LIVESTOCK. Keep all livestock out of treated areas for at least 24 hours.

DO NOT FEED treated straw or haulm to livestock within 4 days of spraying. DO NOT CONTAMINATE PONDS, WATERWAYS AND DITCHES with chemical or used container.

Precautions Particular to Aquatic Use

DO NOT DUMP surplus herbicide in water or ditch bottoms. DO NOT USE TREATED WATER for human consumption within 24 hours or for overhead irrigation within 10 days of treatment. WASH OUT CONTAINER THOROUGHLY and dispose of safely

ASH OUT CONTAINEN THOROUGHET and dispose of sale

DO NOT RE-USE CONTAINER FOR ANY PURPOSE. WASH EQUIPMENT THOROUGHLY with water and 'AGRAL' at 50 ml per 100 litres (or 1 fl oz per 10 gallons) immediately after use.

DIRECTIONS FOR USE

'REGLONE' acts rapidly and is active on the green parts of all plants.

Application: Apply through a ground sprayer in good condition. Do not apply through mistblowers.

Volume of Water: Use only clean water. Apply 200-500 litres per hectare (or 20-50 gallons per acre), use higher volumes for dense growth.

Avoid Spray Drift: Do not spray in windy conditions.

Accuracy of Spraying: It is essential to spray accurately and to obtain complete cover of crop and weeds. Make sure jets are in good condition and that sprayer boom is set high enough to ensure complete coverage.

Use of 'Agral': Add 100 ml 'Agral' per 100 litres (4 fl oz per 25 gallons) of diluted spray. Do not use other wetters. DO NOT add 'Agral' for desiccation of potato haulm, peas (harvested dry) or water weed control.

RECOMMENDATIONS

POTATO HAULM DESICCATION

Rate of use: 4 litres per hectare (or 3 pints per acre). Only one application must be made to any one crop.

Volume of Water: 200-500 litres per hectare (or 20-50 gallons per acre). Use 500 litres per hectare (or 50 gallons per acre) where haulm is dense. DO NOT ADD 'AGRAL' OR ANY OTHER WETTER OR ADJUVANT.

Timing of Application: Apply when tubers are the desired size (In dry conditions see special note below). If tubers are to be stored leave 14 days after spraying to allow skins to set. Regrowth may occur if seed crops are desiccated early.

For Best Results: Spray in bright light and low humidity conditions. The ideal time is mid morning to mid afternoon.

SPECIAL NOTE: Application during or shortly after dry periods. Haulm destroyers may damage tubers if applied during or shortly after dry periods. Dry periods are defined as periods when soil moisture deficits, calculated by the MORECS scale, are in excess of 33–83 mm (1%-3% in) according to soil and crop type. (See Table below.)

Do not spray when soil is dry. When mist, light rain or heavy dew is present or imminent the risk of damage is increased. If 13 mm (% inch) of rain has fallen or the equivalent amount of irrigation has

If 13 mm (½ inch) of rain has fallen or the equivalent amount of irrigation has been applied in the previous five days on medium, heavy and organic soils or two days on sands and light soils and the soil is moist around the tubers any crop may be sprayed. Any variety can be sprayed but particular care should be taken to see that the above conditions are observed when spraying drought susceptible varieties, ie Drought Resistence 5 or below on NIAB list or Recommended Potato Varieties scoring over 5 are less liable to suffar damage. Local soil moisture deficit information is available from your local ICI Plant

Protection Representative.

The Maximum Soll Moisture Deficit for Safe Spraying (calculated from MORECS maincrop potato data on solls of medium available water capacity.)

		· · · · ·	
		Сгор Туре	
Soil Textural Group*	Ware**	Early or Seed	Canning
Sands Very light soils Light soils All stony soils (Including stony medium and heavy soils)	50 mm (2 in)	35 mm (1 ½ in)	DO NOT USE
Medium soils Heavy soils (for stony soils see above)	66 mm (2½ in)	50 mm (2 in)	DO NOT USE
Organic soils (over 10% OM) Peaty soils Peats	85 mm (3 ½ in)	66 mm (2¾ in)	50 mm (2 in)

*As given in MAFF Pamphlet 3001 'Soil Texture (85) System'.

*If the crop is immeture or the haulm is very vigorous at the time of spraying, treat the crop as an early or seed crop.

'Agraf', 'Gramoxone', 'Regione' and 'Sanspor' are trade marks of the manufacturers Imperial Chemical Industries PLC, Plant Protection Division, Fernhurst, Haslemere, Surrey

DESICCATION OF CROPS BEFORE HARVEST

Will not hasten crop maturity, if used on unripe crops immature seeds with poor * germination and low bushel weight will result.

OILSEED RAPE

Rate of Use: 3 litres per hectare (or 2 pints per acre) in 500 litres of water per hectare (50 gallons per acre). Add 'Agral' at 100 ml per 100 litres (4 fl oz per 25 gallons) of diluted spray.

Timing of Application: when the seed colour at each of the three sections of the stem is as follows:

Top third: More than half of the seed will be green, firm and pliable with a few early ripening seeds brown or black in colour.

Middle third: 90% of the seed will be reddish brown to dark brown with a few seeds black. The remaining 10% will be green, but must be firm and pliable. Bottom third: All the seed will be dark brown to black.

This is usually 2—3 days later than windrowing would normally have started. In crops which are leaning over, the seeds on the upper side of the stem will mature ahead of those shaded from the sunlight. In this situation, spray when all the seed in the exposed pods have turned reddish brown to dark brown. Do not wait for all the seeds in the shaded pods to reach this stage of maturity.

Wait for an the seeds in the shaded pous to reach this stage of matching. DO NOT apply when the crop is immature or past the recommended stage of maturity. Crops at an advanced stage of maturity will have 90% of the seed black in colour and pod shatter will be evident in early ripening pods at the base and top

AVOID desiccation with 'Regione' on thin, standing rape crops and exposed sites. Losses can occur in windy weather between spraying and combining. Normal or heavy leaning crops do not suffer in this way, such crops are ideal for desiccating with 'Regione'.

Harvesting: direct combining can normally begin 7 to 10 days after spraying. Check the moisture content of the seed in the standing crop fom the fifth day after treatment using a moisture meter calibrated for oilseed rape.

after treatment using a moisture meter calibrated for oilseed rape. Combine harvesting should commence when the seed is mature, black in colour and with a moisture level ideally between 12% and 15%. To ensure a sound, clean sample of seed, the manufacturers' instructions on setting-up the combine for harvesting oilseed rape should always be followed.

LAID BARLEY AND OATS (for stock feeding only)

Rate of Use: 2-4 litres per hectare (or 1 1/2 - 3 pints per acre)

Use 2 litres (or 1 ½ pints) for Common Chickweed.

Use 3 litres (or 2 pints) for cereal re-growth and broadleaved weeds. Use 4 litres (or 3 pints) when Cleaver and Common Couch are dominant.

Add 'Agraf' at 100 ml per 100 litres (4 fl oz per 26 gallons) of diluted spray. Time of Application: Spray when crop is mature for combining. Harvesting: As soon as desiccation is complete, normally 4–7 days. A delay in harvesting may result in re-growth of grass weeds.

Treated grain and straw may be safely fed to livestock from 4 days after spraying. PEAS (HARVESTED DRY)

Rate of Use: 2-3 litres per hectare (or 1 1/2 - 2 pints per acre). Use lower rate on less dense crops

DO NOT add 'Agral' or other wetter, as the addition of a wetter can cause staining of the peas.

Consult Processors before spraying any peas grown under contract

Consult Processors before spraying any peas grown under contract. Time of Application: Spray when crop is mature, ie when foliage is beginning to yellow and the top pods are fileshy, slightly pitted and green or starting to turn yellow and becoming parchment-like in texture. The seed is rubbery, ie can be squeezed between finger and thumb without splitting and the bottom pods are vellow/brown, parchment-like [page truth]. The seed are output bard yellow/brown, parchment-like (paper thin). The seeds are quite hard. Peas should have moisture content of 45% or less. Harvesting: Direct combining should be carried out 7 – 10 days after application

as soon as desiccation is complete. Treated haulm may be fed to livestock from 4 days after spraying.

FIELD BEANS (for pigeon and animal feed only)

Rate of Use: 3 litres per hectare (or 2 pints per acre). Add 'Agral' at 100 ml per 100 litres (4 fl oz per 25 gallons) of diluted spray.

Timing of Application: Spray when crop is mature to desiccate haulm and

Harvesting: 4-7 days after spraying.

CLOVER FOR SEED

Rate of Use: 2-3 litres per hectare (or 1 1/2 - 2 pints per acre). Use lower rate on less dense crops.

Add 'Agral' at 100 ml per 100 litres (4 fl oz per 25 gallons) of diluted spray.

Add 'Agral' at 100 mi per 100 litres (4 fl oz per 25 gallons) of diluted spray. Time of Application: Red and White Clover for direct combining: Spray when the crop is mature, 2-3 days before expected date of combining. White Clover combined direct from swath - spray 'Regione' 1-2 days before cutting. Harvesting: Direct combining: As soon as desiccation is complete. Delay in combining may result in regrowth. White Clover combined from the swath: Within a few hours of cutting. Clover straw and trash may be fed to livestock from 4 days after spraying.

from 4 days after spraying. LINSEED

Rate of Use: 3 litres in 400 litres of water per hectare (2 pints in 40 gal/acre). Add 'Agral' at 100 ml per 100 litres (4 fl oz/25 gal) of diluted spray.

Timing of Application: When 95% of bolls are brown, ripe and the seeds rattle inside the bolls

Harvesting: Direct combining can normally begin 7-10 days after spraying. *Use not approved under the Agricultural Chemicals Approval Scheme.

EVENING PRIMROSE*

Rate of Use: 4 litres in 200-400 litres of water per hectare (3 pints in 20-40 gal/acre). Add 'Agral' at 100 ml per 100 litres (4 fl oz/25 gal) of diluted spray.

gai/acrej. Add Agrai at too milliper too intes to to 0225 gair of diluted spray. Generally two sprays are required. Timing of Application: Spray when the crop is mature to desiccate haulm and weeds. Two sprays may be required 7-14 days apart. Harvesting: Combining can normally begin 7-14 days after spraying.

"Use not approved under the Agricultural Chemicals Approval Scheme.

WEED CONTROL IN ROW CROPS

'Regione' may be used in mixtures with 'Gramoxone' 100 to give improved control for certain broadleaved weeds, eg Common Chickweed, Cleavers, Knotgrass and Small Nettle.

Rate of Use: 1.5-2 litres per hectare 'Regione' (or 1-1% pints per acre) and 2-3 litres per hectare 'Gramoxone' 100 (or 1 ½ - 2 pints per acre).

Volume of Water: 200-500 litres per hectare (or 20-50 gallons per acre). Add 50 ml 'Agral' per 100 litres (2 fl oz per 25 gallons) of diluted spray. Use higher rates if weeds are dense or beyond the seedling stage.

Timina

......

Overall spraying: Sugar beet, bulbs, vegetable crops before crop emergence or transplanting.

Note: On sandy or peat soils allow 3 days between spraying and expected crop emergence or transplanting.

Potatoes: Early-crop up to 10% emergence, main crop up to 40% emergence provided no plant is more than 15 cm (8 in) high. Do not apply after emergence to crop growing from diseased seed or very small

tubers or under very hot dry conditions. Inter-row Spraying: Post crop emergence. Use sprayers designed to prevent

contamination of the crop follage by spray. Most effective control of weeds is obtained when application is made at the seedling stage. Common Funitory and Knotgrass should be treated at 1st true leaf stage. Cleavers when 2 whorts of leaves are present, Wild-oats and volunteer cereals from 2 leaf stage.

WATER WEED CONTROL

'Regione' may be used for the control of submerged and some floating weeds in still or slow moving water, is less than 90 metres per hour (300 feet per hour).

Rate of Use

Floating and submerged weeds and some algae: 50 litres per hectare of water surface per metre depth (1 ½ gallons per acre per foot depth). Main species controlled are Blanket Weed (Cladophera), Canadian Waterweed, Rigid Hornwort, Pondweed spp.

25 litres per hectare of water surface per metre depth (¾ gallon per acre per foot depth) for control of Curled Pondweed, Common Watercrowstoot, Spiked

Surface infestation of Duckweeds (Lemna spp): Use 3 litres per hectare (or 2 pints per acre) as a surface spray. Add 'Agral' at 100 ml per 100 litres (4 fl oz per 25 gallons) of diluted spray.

Timing: When weeds are actively growing in late spring and early summer. Blanket weed (Cladophera) is best treated before it floats to the surface. Due to the long growing season for many waterweeds and recolonisation from outside, more than one application may be necesary in a season.

Method of Application: 'Regione' may be applied undiluted or diluted. For small areas or narrow ditches apply at 1 litre (½ pint) every 10 metre (11 yard) intervals from the bank. For larger areas, injections below the surface by a spray nozzle trailed behind a boat is suitable. Where weed infestation is heavy treat only ½ of the total area at any one time, this will minimise the adverse effects of rapid weed destruction on fish, due to dissolved oxygen depletion by decaying plants. Successive sections should be treated at 14–21 day intervals. For similar reasons do not treat shallow fish bearing water, during or shortly after hot weather when dissolved oxygen levels are likely to be lower.

hot weather when dissolved oxygen levels are likely to be lower. SPECIAL NOTES

 Application of 'Regione' to watercourses may lead to illegal pollution. Before using in or near watercourses and lakes read and follow the 'Guidelines for the use of Herbicides on Weeds in Watercourses and Lakes' published by the Ministry of Agriculture, Fisheries and Food and consult the appropriate Water Authority.

Best results will be obtained when water is still or moving at not more than 90 2. m/hour (300 feet per hour). 3.

Muddy Water: 'Regione' is inactivated on contact with soil particles, do not treat muddy water and avoid stirring up mud during treatment.

HOP STRIPPING AND WEED CONTROL

'Regione' gives a good kill of hop leaves and basal regrowth of hop shoots and also controls broad-leaved weeds when present.

Application: High Volume: Use 2.5 to 3.75 litres per 1000 litres water (2 to 3 pints/100 gal). Apply at least 1120 litres per hectare (100 gal/acre). Use the higher rate where the shoot regrowth and weeds are especially dense. Do not apply above the banding-in string (approx. 3-4 feet).

Timing: Apply in July after the hops have reached the top wire.

Notes: Do not use 'Regione' for hop stripping in drought conditions. Where grass weeds are also present mixture with 'Gramoxone' 100 will give improved control. Use a tank mix of 1.8 to 2.5 litres of both 'Gramoxone' 100 and 'Regione' per 1000 litres of water (1.5 t 2.0 pints/ 100 gal).

Use not approved under the Agricultural Chemicals Approval Scheme.


COMPATIBILITY

'Regione' is compatible with 'Du-ter' 50 and 'Sanspor' for use in potatoes. 'Regione' is compatible with 'Gramoxone' 100 and 'Gramonol' Five for weed con

trol and with 'Gramoxone' 100 for hop stripping. When applying a tank mixture always consult and comply with the recommendation

tions of the partner product. 'Du ter' is a registered trade mark of Duphar B V Amsterdem, Hokand







HOW IT WORKS

1 :

'Midstream', a viscous formulation of diquat, forms gelatinous 'strings' when added to water. These cling to the foliage of submerged weeds to . enable the control of weeds growing in fast flowing streams and rivers.

.....

'Midstream' may also be used for the localised control of weed growth in static or sluggishly flowing water bodies – i.e. ponds, canals, drainage channels, etc.

HOW TO APPLY

'Midstream' should be poured undiluted and as supplied into the spray tank.

DO NOT DILUTE with water, either in the spray tank or in the original container to remove residual gel. DO NOT ADD any wetting agent or other adjuvant. DO NOT TANK MIX with any other herbicide.

CONVENTIONAL SPRAY EQUIPMENT CANNOT BE USED. Use only a Solo Jetpak 425 sprayer which has been specially modified. These are available from Claxton Engineering, Skillington, Grantham, Lincs. Tel. Grantham (0476) 860870. NO OTHER EQUIPMENT IS SUITABLE. WAT Apply 100 s conta

WATER LESS THAN 30 cm (1*ft*) IN DEPTH Apply at the rate of 0.5 litre/100 sq m (1*5 ll oz/* 100 sq yds) of water surface. At this rate, one 5 litre container will treat 1000 sq m (1200 sq yds).

WATER MORE THAN 30 cm (1ft) IN DEPTH Apply at the rate of 1 litre/100 sq m (1.5 pints/ 100 sq yds) of water surface. At this rate, one 5 litre container will treat 500 sq m (600 sq yds).

WHERE TO USE STILL WATER

As 'Midstream' is formulated to localise the effect of diquat, only those areas in which weed control is required need be treated. Apply evenly to the water surface over the area to be treated. If weed growth has not reached the water surface the gel 'strings' will sink onto the underlying weed. 'Midstream' does not have to be injected.

The localised effect of 'Midstream' may be used to advantage in heavy weed infestations by successively treating areas of weed at 14-21 day intervals. This will minimise the adverse effects on fish of oxygen depletion resulting from plant decay. For similar reasons, do not treat shallow fish-bearing waters during or shortly after hot weather when dissolved oxygen levels are likely to be low.

FLOWING WATER

When applied to the water surface, the gel 'strings' will be carried downstream as they sink. Depending on water velocity, treatment should commence an appropriate distance upstream of the weeds to be treated.

WHEN TO USE

Although 'Midstream' can be applied at any time, best results are obtained in late spring or early summer when weeds are actively growing. 'Midstream' is inactivated by mud and suspended solids and performance is reduced where plants are covered by mud or epiphytic algae. Avoid stirring up mud from the lake or river bed when applying 'Midstream'.

The degree and persistence of control will depend on the degree of initial kill, the growth habit of the weed species present and the rate of re-invasion from untreated areas. Full season control of susceptible species can generally be expected from one correctly timed application.

CONTINUED OVERLEAF



*

WEEDS CONTROLLED

SUSCEPTIBLE	
Callitriche spp	 Water-starworts
Ceratophyllum	 Rigid Hornwort
demersum	
Elodea canadensis	- Canadian Waterweed
Myriophyllum spicatum	- Spiked Water-milfoil
Potamogeton crispus	 Curled Pondweed
Ranunculus spp	- Water-crowfoots
Zannichellia palustris	 Horned Pondweed
MODERATELY SUSCE	PTIBLE
Potamogeton lucens	 Shining Pondweed
Potamogeton natans	 Broad-leaved Pondweed
	i uluweeu

Potamogeton pectinatus – Fennel Pondweed Sparganium emersum – Unbranched Bur-reed Cladophora spp Enteromorpha intestinalis Spirogyra spp 'Cott' or blanket weeds*

RESISTANT

- Mare's-tail	
- Yellow Water-lily	
- Amphibious Bisto	ort
	 Yellow Water-lily White Water-lily

*A further spray may be required if recolonisation occurs.

OTHER INFORMATION

It is not necessary to clean the sprayer after each and every use. Prior to storing or when the sprayer will not be re-used for a long period of time, follow the end of season cleaning instructions supplied with the sprayer.

The use of 'Midstream' is subject to the requirements set out in the "Guidelines for the Use of Herbicides on Weeds in or near Watercourses and Lakes". This document is available from the Ministry of Agriculture Publications Branch, Lion House, Willowburn Trading Estate, Alnwick, Northumberland NE66 2PF and should be read in conjunction with the label recommendations for safe use.

If it is intended to treat a reservoir or water which either enters a river or is part of a river system, the appropriate Water Authority or River Purification Board must be consulted before such treatment is made.

Water Authorities in England, Wales and Northern Ireland and River Purification Boards in Scotland have legal responsibilities with regard to the prevention of pollution in rivers and reservoirs under the Control of Pollution Act 1974 and The Food and Environment Protection Act 1985.

Use of 'Midstream' in waters not subject to the above Acts – i.e. ponds and lakes NOT discharging into a water course – is permitted providing the recommended application rates are not exceeded.

HARMFUL IF SWALLOWED IRRITATING TO SKIN

PRECAUTIONS

WEAR PROTECTIVE GLOVES AND FACE SHIELD when handling the product. TAKE OFF immediately heavily contaminated clothing and wash underlying skin. Wash clothes before re-use.

WHEN USING DO NOT EAT, DRINK OR SMOKE. WASH SPLASHES from skin or eyes immediately. WASH HANDS AND EXPOSED SKIN before meals and after work.

KEEP AWAY FROM FOOD, DRINK AND ANIMAL FEEDING STUFFS.

KEEP OUT OF REACH OF CHILDREN.

KEEP IN ORIGINAL CONTAINER, tightly closed, in a safe place.

EMPTY CONTAINER COMPLETELY and dispose of safely.

DO NOT RE-USE this container for any purpose. DO NOT DUMP surplus herbicide or containers in water or ditch bottoms.

DO NOT USE TREATED WATER for human consumption within 24 hours or for overhead irrigation within 10 days of treatment. IF YOU FEEL UNWELL, seek medical advice

(show label where possible). FIRST AID: If swallowed, induce vomiting and take

patient to hospital immediately.



ICI Professional Products, Woolmead House East, Woolmead Walk, Farnham, Surrey, Tel: Farnham (0252) 724525 'Midstream' is a trade mark of Imperial Chemical Industries PLC

0877/P1

IP 5607



Professional Products

Woolmead House East Woolmead Walk, Farnham

Surrey GU9 7UB

Product Safety Data Sheet

Product Name: 'MIDSTREAM'

Use: Herbicide (Liquid)

Chemical Group: Bipyridyl

MAFF No: 01348



EMERGENCY TELEPHONE No. (0622) 814777 ANYTIME

ACTIVE INGREDIENT

Common name: diquat Chemical Name :1,1'-ethylene-2,2'-bipyridilium dibromide. Chem Abs Registry No. : 85-00-7

FORMULATION

A viscous gel formulation containing 100 g/l diquat ion (8.8% w/w).

PHYSICAL AND CHEMICAL PROPERTIES

A black viscous liquid Specific gravity : 1.13 Water solubility : miscible

GENERAL HAZARD STATEMENT

HARMFUL IF SWALLOWED IRRITATING TO SKIN

PRECAUTIONS (from Product Label)

WEAR PROTECTIVE GLOVES AND FACE SHIELD when handling the product. TAKE OFF IMMEDIATELY heavily containinated clothing and wash underlying skin Wash clothes before re-use. WHEN USING, DO NOT EAT, DRINK OR SMOKE. WASH SPLASHES from skin or eyes immediately. WASH HANDS AND EXPOSED SKIN before meals and after work. KEEP AWAY FROM FOOD, DRINK AND ANIMAL FEEDINGSTUFFS.

KEEP OUT OF REACH OF CHILDREN.

KEEP IN ORIGINAL CONTAINER, tightly closed, in a safe place.

EMPTY CONTAINER COMPLETELY and dispose of safely.

DO NOT RE-USE this container for any purpose.

DO NOT DUMP surplus herbicide or containers in water or ditch bottoms.

DO NOT USE TREATED WATER for human consumption within 24 hours or for overhead irrigation within 10 days of treatment.

IF YOU FEEL UNWELL, seek medical advice (show label where possible).

January 1990

'Midstream' contd.

PROTECTIVE CLOTHING

- Refer to:a) Product label precautions for specific clothing requirements.
 - b) HSE guidelines on handling of pesticides and protective clothing for use with pesticides.

FIRST AID

INGESTION

Induce vomiting by tickling the back of the throat. To help vomiting drink 2 pints of water. Take patient to hospital as soon as possible for a complete stomach wash out to be done. Induce vomiting only if patient is conscious.

SKIN

Remove contaminated clothing at once. Thoroughly wash areas of contaminated skin with plenty of soap and water. Such immediate action is essential to prevent skin penetration. If feeling unwell, seek medical attention. Contaminated clothing must be re-used only after thorough washing.

EYES

Splashes in the eye must be washed out immediately by irrigating the eye for at least 15 minutes. This is done by holding the eye lids open under a steady, gentle stream of water so as to wash off as much of the contaminant as possible. Seek medical attention **after** the above procedure has been carried out.

INHALATION

Not applicable.

GUIDE TO DOCTOR

Nausea, vomiting, abdominal pain and diarrhoea may occur soon after ingestion, followed 24 hours later by burns in the mouth and throat. Kidney damage and shock may occur later, but lung damage does not occur in diquat poisoning. Give stomach washout and test urine and gastric aspirate for suspension of Fuller's Earth and 200 ml of 20% mannitol in for Doctors' (1985). Consult "The Treatment of Paraquat Poisoning" - a Quick Guide for Doctors(1985) (available from ICI Agrochemicals).

Contact nearest Poisons Information Centre for advice on further treatment.



Product Safety Data Sheet

Trade Name:

'MIDSTREAM'

STORAGE

Products must be stored in the original labelled container, tightly closed in a safe place away from children, pets and all food products and protected from extremes of temperature.

Refer to: HSE guidelines on the storage of pesticides.

TRANSPORT

Packing Group: III IMDG Class/Conveyance Class: 6.1 HARMFUL SUBSTANCE Proper Shipping Name: Bipyridylium pesticides, liquid, toxic, N.O.S., (contains diquat as dibromide salt) UN No: 3016 Pack Size(s): 10 litres No per outer: 2 Outers per pallet: 39

EMERGENCY MEASURES

FIRE

If exposed to fire, keep containers cool by spraying with water. Extinguish preferably with dry agent, foam or water spray. Avoid if possible, the use of water jets.

SPILLAGE

If product has entered a water course or sewer or grossly contaminated soil or vegetation in a public place, advise police.

DISPOSAL OF UNWANTED PESTICIDE AND CONTAINERS.

Dispose of product concentrate, diluted product and empty containers according to the 'Code of Practice for the Agricultural and Commercial Horticultural Use of Pesticides' available from MAFF. Contact the Local Council Authority for advice on the disposal of pesticide

waste or approved pesticide waste disposal contractor.


TOXICITY

The acute oral LD50 for the rat is greater than 2000 mg/kg and the acute dermal toxicity is greater than 4000 mg/kg. It is a moderate irritant to both skin and eyes.

HEALTH CONSIDERATIONS

Contamination when handling the concentrate may result in inflammation and in more severe cases blistering of the skin. Severe irritation and inflammation of the eye may follow accidental contact. Immediate and thorough irrigation is essential. Effects may be delayed by up to 24 hours.

January 1990





	Larget Weeds' Usage	Weed	L'HA PT'AC	PT'AC	Volume	Application Guidance
Couch grasses	2	0 to 25 shoots/m ²	2.0 (+)	1.4	1.4 Hydraulic Sprayers	Apply when the moisture content of the youngest crop
Black Bent	5	25 to 75 shoots/m ² 3.0	3.0	2.1	2.1 or Rotary Atomisers	grain is below 30 %, not less than 7 days before harvest.
an fiudaala	7	Over 75 shoots/m ² . In direct drilled crops	4.0	2.8	- 01110	Use night clearance tractors with narrow wheels and crop dividers. DO NOT TREAT CROPS GROWN FOR SEED. Straw may be used for all purposes except as an
Perennial Broad-leaved weeds Other perennial grass	Perennial Broad-leaved weeds Other perennial grasses	All levels of all species	4.0	2.8		norticutitual mulch. Ther harvest, chop/incorporate, burn or remove straw as required. Normal cultivations may be made after straw removal.
Annual grasses Cereal stems Cereal leaves	sses ts es	All levels of all species	1.0(+)	0.7	Hydraulic Sprayers 80-250 l/ha or Rotary Atomisers 40 l/ha*	Apply, when the moisture content of the youngest crop grans is below 30 %, not less than 7 days and up to 14 days before harvest for volunteer wheat and wheat crops.
leaved weeds leaved weeds	p sp	All levels of all species	1.5(+)	1		comp development of the control of t
Crop desiccation prior to direct	ation	1	3.0	2.1	£	broad-leaved weeds. Apply when crop seeds have under 30 % moisture content.
Couch grasses	Sec.	Up to 75 shoots/m ²			PULI 007-007	Appry to standing crops at these intervals before harvest :
Annual weeds	s	All levels of all species	3.0	2.1		oilseed rape - 14-21 days mustards - 8-10 days
Couch grasses	8	Over 75 shoots/m ²				Use high clearance narrow wheeled tractors using wide booms and crop dividers.
Perennial Broad-leaved weeds Other perennial grass	Perennial Broad-leaved weeds Other perennial grasses	All levels of all species	4.0	2.8		UD NOT I HEAT CHOPS GROWN FOR SEED. After harvest, chop/incorporate, burn or remove straw as required. Normal cutivations may follow after straw removal.

GENERAL INFORMATION

Mode of Action, Timing of Application and Weed Susceptibility: Roundup* is a foliar acting herbicide which controls annual and perennial grasses and most broad leaved weeds when used as directed. It is translocated from treated vegetative growth to underground roots, thromes or stolons, teal symptoms, being a reddening then yellowing of the foliage, are seen first on grass weeds but take longer to appear on broad leaved weeds the second tead second secon

PERENNIAL GRASS WEEDS MUST HAVE A FULL EMERGED OF HEALTHY, GREEN LEAF WHICH IS GROWING ACTIVELY AT THE TIME OF APPLICATION. COMMON COUCH REACHES THE SUSCEPTIBLE STAGE OF GROWTH WHEN THE HING AND NEW RHIZOME GROWTH COMMENCE WHICH USUALLY OCCURS WHEN PLANTS HAVE 4.5 LEAVES EACH WITH TO 15 CM OF NEW GROWTH. UNIONNE. THE MAJORITY OF PERENNIAL BROAD-LEAVED WEEDS ARE MOST SUSCEPTIBLE IF TREATED WHEN THEY ARE GROWING ACTIVELY AND AT, OR NEAR, FLOWERING STAGE.

ANNUAL WEED AND AT JUN MEAR, FLOWENING STAGE. ANNUAL WEEDS SHOULD BE GROWING ACTIVELY, WITH GRASSES HAVING AT LEAST 5 CM OF LEAF AND BHOAD TEAVED WEEDS AT LEAST 2 EXPANDED TRUE LEAVES WHEN SPRAYED. Weeds become less susceptible to Rounday when their growth is restricted by natural senescence or by drought, frost, high temperature or flooding. A reduced control will result is such conditions occur at, or imminediately after, spraying

temperature or mound, A reduced control war result in addit comprises occur at, or managed state apraying Breakdown and Following Crops: The product is of low toxicity, presenting little risk to operatives, wild-lite or the environment when used as directed. All eable or non-eable crops may be some or planted at specified intervals following the use of this product Occasionally, a slight check to crop prowth may occur, particularly after direct drilling when crop seeds germinate amongst a mass of decaying foliage, stolons, riticiones or roots. Thorough cultivations are necessary to disperse or bury the decaying organic matter. Consolidate loose soits and ensure crops are adequately fertilized and appropriate measures are taken to prevent insect and fungus damage to the following crop, especially where following grassland.

Associated Farming Practices: As Roundup takes a lew days to fully translocate throughout a weed, applications of lime, tertilizer, farm-yard manure and pesticides should be made 5 days or more AFTER application of this product.

Weather Conditions : A period of at least 6 hours and preferably 24 hours rainfree must follow spraying. Do not spray onto weeds suffering from drought stress as reduced control may occur. Oo not spray in windy conditions as drift onto other crops or vegetation can cause severe injury or destruction. Do not spray during frosty weather which prevents active growth and can induce weed senescence

Roundup may be tank-mixed with either Team* or Frigate surfactant or Mixture B only for specific areas of use as directed by Monsanto. Do not tank-mix this product with fertilizers or residual herbicides, EXCEPT when directed by Monsanto, as reduced level of weed

THIS PRODUCT MUST BE USED ONLY IN THE AREAS OF USE RECOMMENDED ON THIS LABEL AND APPLIED ACCORDING TO 'DIRECTIONS FOR USE'. ALL OTHER USES AND METHODS OF APPLICATION ARE EXCLUDED.

DIRECTIONS FOR USE

When used as directed Roundup may be applied to all crops to be used for feed, to wheat and oat crops intended for milling and to barley intended for malt for brewing. Consult your grain merchant before treating any crop being grown on contract and barley intended for malt for distilling.

All varieties of wheat, barley and oats may be treated to gain harvesting and grain storage benefits resulting from the reduction of green material in the crop.

Arable Application: Under certain conditions the performance of Roundup can be improved by the use of additional surfactant. Where Roundup is used atrates of 2.0 Uha (1.4 pts/ac) or less, Team or Frigate should be added to the spray solution. Where conventional hydraulic sprayers are being used Team or Frigate should be added to the spray tank solution at the rate of 0.5 litres (0.9 pints) for each 100 litres (22 gals) water volume. Do not add extra surfactant when using a rotary atomiser sprayer. Refer to the following table for those uses where the addition of either Team or Frigate is recommended

Forestry Application : Where conventional hydraulic sprayers are being used Mixture B may be added to the spray tank solution, at a rate of 2 % of the final water volume, for all pre-plant and post-plant directed sprays in forestry only. Do not add Mixture B when using rotary atomiser sprayers.

Area of Use	Targel Weeds/ Usage	Weed	Application Rate L/HA PT/AC	on Rate PT/AC	Water Volume	Application Guidance
PRE-HARVEST OF	Couch grasses	0 to 75 shoots/m ²	3.0	2.1	Hydraulic Sprayers	Apply when crop seeds have under 30 % moisture
HARVESTING	Couch grasses	Over 75 shoots/m ²			or Rotary Atomisers	
	Perennial Broad-leaved weeds Other perennial grasses	All levels of all species	4.0	2.8	40 I/ha	Instructurent cannot be used as a crop descant. Use high clearance tractors with narrow wheels and crop dwders. D0 NOT TREAT CROPS GROWN FOR SEED.
IN FLAX CROPS FOR WEED CONTROL AND	Retting aid	1	4.0	2.8	Hydraulic Sprayers	
RETTING AID	Couch grasses Perennial Broad- leaved weeds Other perennial grasses	All levels of all species	4.0	2.8	200-200 Vino	Neweng: The active timute state timute be used in 0/3 seasons. Flax crops may be pulled as normal but supplementary rething should be unnecessary.
STUBBLES OF ALL	Couch grasses	Up to 75 shoots/m ²	3.0	21	Hydraulic Sprayers	Do not cuttivate BEFORE spraying.
AUTUMN/SPRING	Couch grasses	Over 75 shoats/m²			anisers	Allow a minimum of 5 days to elapse between spraying and cultivations or drilling.
	Other perennial grasses Volunteer Potatoes (Autumn only)	All levels of all species	4.0	2.8	40 I/ha	or wounder posteops to make ample top growth before spraying A minimum period of 21 days weed growth in the spring should occur before spraying.
STUBBLES OR PRE-CULTIVATED LAND AUTUMN OR SPRING	Volunteer Cereals Other Annual grasses Annual Broad-leaved	All levels of all species	1.1 (+) 1.1		Hydraulic Sprayers 80-250 Uha or Rotary Atomisers 40 Uha*	Hydraulic Sprayers Cultivations may be made 24 hours after 80-250 tha sector and the provident of the spraying 40 that the provident of the spraying provident of the provident

							Area of Use	Usage	Intestation	L'HA PT AC	AC Volume	Application Guidance	Mance
Area of Use	Targel Weeds' Usage	Weed Infestation		Application Rate L'HA PT/AC	Water Volume	Application Guidance	GRASSLAND DESTRUCTION AND CONTROL OF ASSOCIATED WEEDS	Short-Rolation Ryegrass with Annual weeds				Treatment Timings : Refer to "Timing of Application 1. Regrowth after grazing or mi	
TOP FRUIT ORCHARDS - PRE-PLANTING	Perennial grasses and Broad-leaved weeds - In Arabie Studdles - In Pastures	d All levels of species	50.0	ສສັ	 Hydraukic Sprayers 200-250 Uha or Rotary Atomisers 	 Reter to "Timing of Application". All Top Fraut crops may be plaused from 7 days after spraying. 		Leys 2-4 years on with Perchnial Grass wreads Long leys - 4-7 years old with Perchnial Richard Jacond Jacond	Set Weed Table Page 7	40 20 35	Hydraulic Spray 150-250 Lina	 Before prarving or carbing. Apply between June-Octob Spray crops that are 30-60 are not dense and do not cu mature seeds. Grass Utilization : 	
- WITHIN ORCHARDS OF APPLE, PEAR, PLUM CHERRY OR DAMSON		d All levels of most species	50	3.5	3.5 Hydraulic Sprayers 200-400 Uha optimum 250 Uha			Permanent Pasture		6.0 4.2		 Grass may be utilized in the i way from 5 days after treatm 2. Cattle, Dairy Cows and Sheet graze of be led to treated to procrumers of airt concerner 	Ĩ, È è
	Root suckers (tate spring treatment only)	All species	5.0	35		Or eleving them clusters stage of apple and pear or white preen clusters stage of apple and Avid contact with the branches and tranks above 30 cm from the ground.		Select application rate to control the least susceptible larget weeds.		·		TURNOUS TOWN SPECIALS I OR BURIED BEFORM SOFT REGRAZIN Normal Cubryshors for the next may be made as usual once heat cleared of grass crops.	UST BE REMOVI G OR MOWING. Dop 5 are
A OUATIC AREAS - Emergent weeds	Common Reed, Soft Rush, Reed Canary Grass, Buirtrath, Reed Sweet grass, Sodges, Water Cress, Whort- prass, Creeding Bent	All levels of all species	5.0	. 35	3.5 Hydraulic Sprayers 200-400 l/ha optimum 250 l/ha		5			-		Lots and cover tray be direct data (sound) but as and cover tray be direct data (sound) without mat a surface tray sport of theys without mat all surface tray sport of the loog le before drilling, 5 days after sports of the loog le with some mat. Roundup should be applied in the actumn and direct drilling detayed until the tokow spring.	rified following ytar old teys build be removed ing or b) tong te be applied in th be applied in th d until the tollow
- FLOATING WEEDS	White Water-Lity Yellow Water-Lity	All levels of both species	6.0	42	100-200 l/ha optimum 100 l/ha	Tatori sprayers: Do not exceed 8 kph. Boat-mounted sprayers: Use as slow a Ioward speed as 5 practocabe. If may be necessary to re-trant floating lists: that are disturbed by a boat-mounted sprayer.	NON-CROP AREAS	Annual weeks All species Pernnal Crases All species Broad Haned weeds Refer to section "Hand-held Applications."	All species All species All species reid Applicators " page 9	11 11 11 11 11 11 11 11 11 11 11 11 11	Hydraulic Sprayer 80-200 Ma Rotary Atomisers 40 Ma	5 Use areas include: Desarrace of land prior to sowing. Elearance of land prior to sowing. In the case of stronger areas. Reads, paths and dath edges. Reads, paths and dath edges. Reads (RIN of RA, LINICSIDE FATS. ROBYOW in TOR RA, LINICSIDE FATS.	yards around tas. HFDGFROWS
FORESTRY - PRE-PLANTING	Arable Land Planting Replanting and Grassland Areas	Arable weeds Grassland weeds	4.0 s 5.0	2.8 3.5 o	2.8 Hydraulic Sprayers 80-250 Uha 3.5 or Rotary Atomisers 40 Uha*	All the species may be planted 7 days or more after treatment.	"Where Rotary Alomiser S	Where Rotary Alomiser Sprayers are used, their droplet size must be 200-300,	ze must be 200-3			DO NOT USE UNDER GLASS OR	POLYETHYLENE
Where Rolary Atomiser	Where Rotary Auomiser Sprayers are used, their drophet size must be 200-300µ	oplet size must be 2	200-300			Mal. Iso	w.*						
						3 1						di a	Mod
Area of Use	Usage	weed latestation	L/HA PT/AC	PT/AC	Volume	Application Goidance	No li o this he pu	Mon Than Tel. I	D M	K W D R	XXSDSSS	R VHVOL VT	[
FORESTRY - POST-PLWTING (DIRECTED)	Dean-up Automod Trees with Katopaca applications: Contrier release Control release	Grasses: Grasses: Brasses: Brasses: Brasses: Brassers: Brassers: Sramore/Oak Haather Haather Heather Robodendfron = 31 Robodendfron = 31) 4.0 5. 4.0 5. 4.0 1 10.0 1 10.0	2.8 5 2.8 5 2.1 50 2.1 2.1 2.1 2.1 2.1 2.1 2.1 2.1 2.1 2.1	Apply at a constitution of tarte fibourdup 50 parts water (2 %) 50 parts water (2 %)	Chear-up revoluting reserves Grasses: (avoid frees with presses. Constitution of presses. Is is ESSENTIAL to use a TREE GLANDD for all presses. applications: Broad-terred presses. 1 and of Roundury presses. 1 and	tor reformulation or repackaging. ence is granted under any U.S. Pate Read carefully the recomm led advice on the use and handling of a container. All users must ensure that roduct. In the event of the leaflet bein id contact his distributor for an addition ct from frost	product is approved under the Contro F.F. Registration N° 01828. santo p.I.c., Agricultural Division, nes Tower, Burleys Way, Leicester LE Leicester (0533) 532424 - Technical E Leicester (0533) 518758 - 24 hour an tes of emergency day or night, telepho for reformulation or repackaging.	Incl accordance with the section "Rec <u>PECIAL PRECAUTIONS FOR AQUA</u> O NOT DUMP surplus harbicide in wa aximum parmitted concentration in tre VESTOCK, however, need NOT BE E	EEP IN ORIGINAL CONTAINER, Ugh ASH OUT CONTAINER THOROUGH O NOT RE-USE THIS CONTAINER F OUNDUP DOWNER MAY BE USED F	Notime nozzies in a knapsack sprayer, VASH ALL PROTECTIVE CLOTHING VHEN USING DO NOT EAT, DRINK, VASH CONCENTRATE iron skin or VASH CONCENTRATE iron skin or VASH CONCENTRATE iron skin or VASH HANDS AND EXPOSED SKIN HANDS AND EXPOSED SKIN HEP AWAY FROM FOOD, DRINK AN EEP AUT OF REACH OF CHILDREN LARMFUL TO FISH. Do not contamina sontainer.	IRRITATING TO EYES PRECAUTIONS: WEAR SUITABLE PROTECTIVE GLC andling the concentrate. MEAR SUITABLE PROTECTIVE CLO SLOVES AND FACE PROTECTIVE (LO WEAR SUITABLE PROTECTIVE (LO WEAR SUITABLE PROTECTIVE (LO MEAR SUITABLE P	A
- POST-PLANTING (OVERALL DOMMANT SEASON) SEASON)		See Weed Table Page 7 All Invests of all species	1.5 2.0 2.0 3.0 3.0 3.0 60testivu	11 11 11 11 11 11 11 11 11 11 11 11 11	Hydrawic Sorayers 1.1 200-250 Una 1.4 ment - See Page 9 1.4 ment - See Page 9 1.4 2.1 2.1 2.1 2.1	Gass Weets See Hydrauld: Sprayers DO NOT OVERALL SPAY Threes being grown for Lowstand Amass Veel Table 1.5 1.1 200-550 Ma ORMAKHTAL PURPOSES: medialing CHRTSTAALS 0 - Lowstand Amass Weed Table 1.5 1.1 200-550 Ma ORMAKHTAL PURPOSES: medialing CHRTSTAALS 0 <	nendations for use attache of this product are contained it they have read this leaftet a 19 detached from the containe nal copy.	of of Pesticides Regulations (1 E1 3TP. Enquiries.). Wering service.	TIC USE alter or ditch bottoms.	ntly closed, in a safe place. HLY, emply washings into spr FOR ANY PURPOSE.	a thoroughly after use, especia OR SMOKE. Byes immediately. before meals and after work. ND ANIMAL FEEDINGSTUFF	DVES AND FACE PROTECTI OTHING (COVERALLS AND F FACE-SHIELD AND DUST M DTHING (RUBBER BOOTS, V	DRIFT. DUNDUP IN GALVANISED OF for long periods and make sur
- STUMP APPLICATION FOR CHEMICAL THINNING	• REAR 20	Aul species Aul species	10 % solut	10 % solution of Roundup in water 20% solution of Roundup in water	lup in water Lup in water	Apply the solution of Roundurg at letting a association with a suitably adopted destance saw (r.g.) the Enso attachment to oracly station of the surface of newly culteres as soon as possible after felling, in the period November (in district/April adoption to apply in the period of active sap flow in the stormprashy summer and	in the separate leafle	Teres and the second		ay lank and dispose o	r Mini. Illy the insides of glov S.	UBBER BOOTS), RU ASK) when spraying ii (ATERPROOF JACK	R UNLINED MILD STI • lanks are WELL VE
- CHEMICAL THINNING BY INJECTION OF TREE STEMS	Conterous and Deciduous species	1	2 mts neat 10 cm dian	2 mis neal Roundup per cut per 10 cm diaméter (or less) tree	1005	Use a hatchet to cut one notch m inters up to 10 cm duarnet and apply. 2 mils of the soundon to each cut Use two or finter notches in trees over 10 cm anmeter Do not treat in the berood of active sap how in the soung/early summe*.	e lhe user	Monsanto		used I sately	05	JBBER Wough the	EEL NTED

2

* Where Hotary Atomiser Sprayers are used, their drophet size must be 200-300 μ

!

RUN FINGER ALONG PERFORATED EDGE AND PULL OUT DIRECTIONS FOR USE

70

ġ

A unide to the Application Hate of Houndup Herbicide for Controlling Weed Species in Various Treatment Areas:

Application Rate - 3.0 U/ba : Dock Seedings Meadow Fescue Speedwell Common Chuckweed Italian Ryegrass Meadow Fescue Speedwell Common Mouse-ear Mayweed species Rough Meadow-grass Timothy Black Bent Common Mouse-ear Mayweed species Rough Meadow-grass Platains Black Bent Common Couch Creeping Soft-grass Platains Broad leaved Dock Common Couch Criefed Dock Soft Brom Cont S-toot Creeping Bent Perenait Rye-grass Yorkshie 1	
Black Bent Common Bent Creeping Soft-grass Plantains Broad-leaved Dock Common Couch Curled Dock Soft Bromy	l species
Application Rate - 5.8 L/ba: Bracken** Creeping Thistle Red Clover Spear This Common Nettle Daisy Sedges Tutted Hais Common Sorrel Dwarf Thistle Sheep's Sorrel Yarrow Creeping Burtercup* Perennia Sort Rush	stle
Application Rate - 6.0 L/hs ; Common Ragwort Jointed Rush Red Fescue Yellow Rat Hard Rush Mokina (Purple Moor-grass) Sheep's Fescue Heath Rush Nardus (Mat grass) White Clover*	tlie
* Correct stage of growth at treatment is important. ** At full frond expansion.	×

2. Forestry Treatments

1 Crareland Treatmenter

These recommended application rates refer to use in Forestry areas only. If used in agricultural or horticultural situations madequate weed control will result. Grass Weeds

Application rate - Lowland Britain - 1.5 l/ha

Uplane	eritain - 2.0 l/ha		
Black Bent Cock's-loot Common Couch Creeping Soft-grass	False Oal-grass Fescues Meadow-grasses Other Bent Species	Purple Moor-grass Sweet Vernal Tutted Hair-grass Wavy Hair-grass	Wood Small-reed (Bush grass) Yorkshire Fog

SPRAY APPLICATION EQUIPMENT AND TECHNIQUES:

OVERALL APPLICATION

Conventional Hydraulic Sprayers:

1. Sprayer and Nezzle Selection: All machines capable of applying accurately 80 - 250 l/ha within a pressure range of 1.5 - 2.5 bars using 80° or 110° nozzles may be used for application pre-harvest of crops it is essential to use a sprayer whose boom may be raised to the correct

- may be used for application pre-narves: or cross in a second provide the second provided to be application pre-narves or cross in a second provided to be application pre-narves or cross in a second provided to be application pre-second provided to be application and tractor forward speed. 3 Spray Pressures: Pressures must be related to tractor forward speed, desired water volume and nozzle type. A range of 1.5 2.5 bars must be used to ensure optimum results with minimum risk of drift. 4 Tractor Forward Speed: Speed of travel must be related to nozzle output characteristics. The typical range is from 4 9 kph. The slower speeds should be selected for applications pre-harvest of crops and where soil conditions could cause excessive boom bounce and aw at the faster speeds.
 - raster species. Recommended Nazzle Type, Pressure, Volumes and Tractor Speeds for the Application of 80 120 l/ha : 80° or 110° nozzles able to apply the required volume at pressures between 1.5 2.5 bars at between 4 9 kph are recom-mended. Examples of these nozzles are available in a separate handbook.

٩

HAND-HELD APPLICATORS: 1. Overall, Non-Selective Applications: Ulva and Mistblower:

These applications are recommended for use in FORESTRY areas ONLY. The principle of application is to drift the herbicide onto target weeds taking care to avoid contact between this product and all desired species. Apply in a total volume of spary liquid at 10-20 l/ha in the Uliva and 90-175 l/ha in the Mistblower using the correct dose of Roundup herbicide to control the particular target species.

2. Spot or Directed Application :

Spol or Directed Application : Knapsack Applicator : These may be used in Forestry. Orchards and Non-crop areas. Normal water volume is 200-300 l/ha but by litting very low volume nozzles it can be reduced to 100-150 l/ha.

To apply 4 0 Una Roundup in 200 Una in a Knapsack of 10 litres total capacity add 200 mls of Roundup to 9.8 litres of water. At a walking speed of 1 m/sec and with a 1 m wide swath, the area covered is 500 m². To apply 6.0 Una add 300 ml to 9.7 litres water to cover a similar area. Herbi :

Herai : This may be used in areas similar to the Knapsack. Select the blue nozzle normally to apply 10-20 l/ha spray volume. Calibrate before each use at a walking speed of about 1 m/sec. 3. Hand-beld Wipers :

Hand-held Wigers: Herbicide Glave; All tree-standing annual and perennial weeds in top fruit crops, wild oats in cereals and annual beel in sugar beet, can be treated with the Croptex Herbicide Glove. Measure 400 ml of Roundup herbicide and make up to 2 litres with water. Add 20 ml of Agral and scarted tye to obtain desired colour intensity. The dye may be obtained from Hortichem Ltd., Edison Road, Churchhelds Industrial Estate, Salisbury, Wiltshire, SP2 7NU. Tel. Salisbury (0722) 20133.

Churchheids Industrial Estate, Sensoury, rename, S. C. Standards and in Non-Crop and Aquatic areas only. Use a concentration This technique may be used in Forestry, Top Fruit Orchards and in Non-Crop and Aquatic areas only. Use a concentration of 1 part of Roundup herbicide plus 2 parts water and add scarlet dye if required.

Cut samp Application: Ense attachment la rotary saws: This technique is specific to scrub clearance in Forestry. The water soluble dye Methyl Violet 28 may be added to Roundup at a concentration of 0 01 % to help identify treated stumps. This is equivalent to the addition of 1 ml of dye to 10 hitres of spray liquid. The dye may be obtained from: BDH Chemicals Ltd., Freshwater Road, Dagenham, Essex, RM18 1RZ. Tel. Poole (0202) 745520 - BDH Technical Services.

TRACTOR MOUNTED WIPERS:

TRACTOR MOUNTED WIPENS: Treatment of Sugar Beet Bollers, Weed Beet and Other Weeds: For use in arable crops, grassland and forestry areas. Ensure there is at least 5 cm between the top of the tallest desired vegetation and the impregnated wiper. Two passes in opposite directions will be needed where weeds are dense and successive applications will be required to control weeds that were below the original wiping level. Treat before weed seeds have matured to reduce to a minimum seed return to the soil. Bolting beet should be treated by a series of three applications during early July to early August with two weeks between treatments. WEEDS MUST BE GROWING ACTIVELY TO BE SUSCEPTIBLE. DO NOT USE WIPER TECHNIQUES IN SOFT FRUIT CROPS.

Recommended Machines and Dilution Rates: Hectaspan Weedwiper Keenan Weed Licker Matrot Mobilcord Tecnoma Top Weeder

Tellord Homburg Chemical Applicator Vicon Wedge-Wik

The recommended concentration is 1 part of Roundup herbicide to 1 part water. Under hot, dry conditions a concentration of 1 part of Roundup herbicide to 2 parts water is preferred.

For Best Results with all Wiper Applicators: — Operate at speeds below Skph — Treat when weeds reach 10 cm above the desired vegetation. — Keep wiping surfaces were but prevent dropping. — Clean ropes several times a day to maintain optimum flow rate.

CAUTION

CAUTION Keep stock out of treated areas for 7 days to allow herbicide to become fully effective. TREATED POISONOUS PLANT SPECIES MUST BE REMOVED BEFORE REGRAZING OR CONSERVING.

Monsanto does not warrant that the purchase or use of the equipment mentioned i or trade mark registration. nent will not infringe any patent

- 0. 1
- rhing the sprayers. Half all the spray tank with water and start agitation. Add recommended quantity of Roundup herbicide, top, up tank with water to required level. 7. Calibratios:
- Caliarsions: Before using a sprayer and, especially, after nozzles have been changed, it is essential to calibrate the sprayer by checking the output of al least one nozzle for each separate boom section of the sprayer. Operation is the Field: Check the following before starting to spray: That the housing is level over its width. That be boom is level over its width. The boom height permits the correct pattern of spray overlap on the target weeds

Rolary Atomisers:

- 1. Sprayer Selection: The following rotary aprayer associations: The following rotany atomiser applicators may be used to apply this product : Horstine Farmery Microdrop C. D.A. Boom and C.D.A. Lightweight Lefy Hydraspin Cleanacres Dual-Option Sprayer Tecnoma Grojet

1

Technima surget 2. Droplet Size and Water Volume : Set the droplet size to 200-300 μ for each machine and the volume of application to 40 l/ha 3. Operation in the Field Apply at 4-9 kph having calibrated the sprayer accurately. Ensure that sprayer bouts are matched by using markers

Sprayer Mainleaance : Ensure that the sprayer is in good working order by paying particular attention to the condition of the pump, hoses, nozzles or disc assemblies and pressure gauge. Replace damaged, worn or mailunctioning parts Wash out sprayer thoroughly before and after spraying this product using an effective detergent cleaner and ensure fullers, straner and nozzle assemblies are tree of pesticide residues. If exita lititation or pressure damp valves have been litted for low volume work at 80 120 tha make certain this equipment is clean and functioning correctly. Carry out maintenance according to the instructions of the sprayer manufacturer This is of utmost importance when using low volume nozzles.

Hyglene when using all sprayers: It is essential to clean-out thoroughly sprayer tanks, pumps and pipelines and nozzle or disc assemblies between applying thus product and other pesticides. For example, alter spraying this product pre-harvest in cereals the equipment MUST be cleaned completely before it is used to apply a potato blight fungicide, particularly in seed crops

Applications Adjacent to Reservoirs and Water Courses: Recommendations apply only to the use of this herbicide for the control of weeds growing in or by water and must be read in conjunction with the Official Code of Practice entitled "Guidelines for the Use of Herbicides on Weeds in or near Watercourses and Lakes" obtainable from the Ministry of Agriculture, Fisheries & Food. The Department of Agriculture and Fisheries for Scotland, Department of Agriculture for Northern Ireland and the Weish Office of Department of Scotland 1905 and

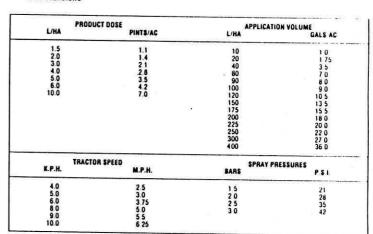
Scotland, uppartment or Agriculture for Northern reland and the Weish Unice Agricultural Department The Rivers (Prevention of Pollution) Acts 1951 and 1961, The Rivers (Prevention of Pollution) (Scotland) Acts 1951 and 1965 and the Northern Lettand Water Act 1972, may apply to the act of applying Roundup for the control of weeds growing in or by reservoirs and water courses, e.g. rivers, streams, diches, drains and pondsrikaes discharging into such water courses. Users must therefore consult the appropriate Water Authority or water services before applying Roundup for this purpose

The rate of application should be so adjusted that the maximum concentration of the active ingredient at any point in water containing or associated with weeds to be controlled, does not exceed 0.2 parts per million or such water concentration as the Water Authonity may require.

However, when used as recommended, under the terms of the Control of Pesticides Regulations (1986), any water subjected to spray drift with Roundup may be used immediately for irrigation purposes. Roundup is NOT in the Health & Salety (Ayriculture) (Polsonous Substances) Regulations.

METRIC CONVERSIONS

10



CONDITIONS OF SALE The following shall form part of any contract of sale of this product whether sold by the manufacturer or a subsequent owner ("The Seller") 1. The Seller warrants that the product complex with the product specification prevailing at the date of sale which is obtainable from the Seller on request provided that (except to the extent any claims is in respect of personal injury or death) the said Seller is labelity, for breach of this warranty is limited to the price of the products involved in the breach 2. Except as altoresaid all conditions and warranties stationary or otherwise and express or implied as to the quarky of the product or its litness for any purpose are expressly excluded. 3. Except as altoresaid neither Monsakin on (where different) the Seller shall be under any labelity fore than for personal injury or death whether in contract or in tori for any loss or damage anising out of or resulting from the use of the product . Monsanto shall in no even be label for any loss or damage caused by the failure of any person to use the product in au condance with the instructions for use given by Monsanto.

*ROUNDUP is a Registered Trade Mark of Monsanio Company Frigate is a Registered Trade Mark of SDS Biolech U.K. Lumied Appairs a Trade Mark of Imperial Chemical Industries pice CON Boom and Lightweight are Trade Marks of COA Limited Cropts as a Registered Trade Marks of Noticchem Limited Text as a Trade Mark of Monsanio Company Cropt and Dy Weeder are Registered Trade Marks of Tecnoma S.A. France Konget and Dy Weeder are Registered Trade Marks of Tecnoma S.A. France Hombino U.V.A. as Registered Trade Marks of Micron Sprayers Limited Hombino U.V.A. as Registered Trade Marks of Micron Sprayers Limited Hombino L. S. Frade Mark of Lety Limport U.K. Limited Microdina to Frade Mark of Lety Import U.K. Limited Microdina to Trade Mark of Porter Manufacturing Corporation. Weedge Wik is a Trade Mark of Porter Manufacturing Corporation. Weedge Wik is a Trade Mark of Richard Keema and Company Limited Weedge Wik is a Trade Mark of Hontark Weedge Wik is a Trade Mark Of Limited Text and Corporation. Weedge Wik is a Trade Mark of Hontark Keema and Company Limited Weedge Wik is a Trade Mark of Hontark Keema and Company Limited Weedge Wik is a Trade Mark of Hontark Keema and Company Limited Weedge Wik is a Registered Trade Mark of Hontichem Limited.

----Internationally patented Denns Brus Bury St. Edinands. C.K.

i.



Controls most algae, submerged and free floating weeds in static and slow-moving water



CIBA-GEIGY

CIBA-GEIGY

Ciba-Geigy Agrochemicals Whittlesford Cambridge CB2 4QT Tel: Cambridge (0223) 833621

Ciba-Geigy PLC 1986

EL945156/0605X

a 18

1

•

1

. .

- 1 a 1 - , , , , , , ,

.

.

ŗ

Conditions of Supply

Subject to the provisions of this clause CIBA-GEIGY PLC warrant the quality of their goods provided they are sold in original sealed packages. Unless specific recommendations in writing are made by the Company, CIBA-GEIGY PLC makes no representation as to the biological or physical compatibility of the goods when mixed or applied with other goods (whether manufactured by CIBA-GEIGY PLC or a third party) or to their efficacy when mixed with such goods. Accordingly, in the absence of such recommendations, goods are mixed and mixtures applied at the user's risk.

The goods supplied are of the description stated on the label and are believed to be suitable for the purpose for which supplied. Since the goods or their performance may be affected by factors beyond the seller's control (8.9, storage conditions, weather and soil conditions and incorrect applications; susceptible variaties of crops; realistant strains of pest organisms) no responsibility can be accepted for any damage, loss or injury whatsoever to persons or property howsoever arising and all warranties and conditions expressed or implied, by Statute or otherwise, are hereby excluded.

No liability shall attach to CIBA-GEIGY PLC or its employees, agents or distributors by virtue of their having supervised or assisted in the application or use of the goods.

 CLAROSAN is a registered trade mark of CIBA-GEIGY Limited, Basie, Switzerland.

١.

entan d San d

1000

...

Clarosan®

Clarosan is a granular formulation of terbutryne specially formulated to maintain a satisfactory dosage level in water for control of most algae and submerged and tree-floating weeds in static and slow-moving water, such as lakes, canals, ditches, farm ponds etc.

Pack size 10 kg paper sacks.

1

CAUTION

Reduced weed control may occur when Clarosan is used in water courses with peaty bottoms

This leaflet incorporates changes to the following sections:

CAUTION

General Information - weed control.

HOW TO USE

Timing

For best results apply Clarosan 1 FG when weed growth is active but before heavy infestations have built up. This is usually in April or May but may be as late as August.

Dose

	Quantity of (Clarosan 1FG
Situation	kg per 1000 m ³	lb/acre foot of water depth
Susceptible vascular plants and algae.	5 (5ppm)	14
Moderately resistant vascular plants and algae	10 (10ppm)	28

Application

Clarosan 1FG should be applied only to those areas of watercourses or lakes where there is, or is expected to be, an infestation of weeds of which control is both possible and necessary. The granules should be spread evenly, either from the bank using a machine with a long throw or from a spreader mounted on a boat. Any suitable machine such as the Fontan' air blast knapsack spreader or the 'Vicon' granule spreader may be used.

Clarosan 1 FG is for use in static or sluggishly-moving water. The flow in moving watercourses should be stopped for at least 7 days from the time of treatment, or weed control may be reduced.

If dense weed growth is to be controlled without de-oxygenation treat the area in sections at different times. Sections of approximately 400m (400yd) of watercourses or not more than a quarter of the total area of a lake are suggested, with an interval of at least 14 days between applications. This will allow fish to move into untreated sections should the dissolved oxygen content of treated areas fail to a critical level. areas fall to a critical level.

It is important that the entire area of lakes should be treated within a 6-8 week period or weed control may be reduced.

Clarosan 1FG may be used in water used for angling but it should not be used in trout farms or other situations where lish are intensively reared and where dissolved oxygen levels are critical

General Information

Weed control Clarosan is a granular formulation of terbutryne developed specifically for the control of water weeds. The formulation permits early application so as to avoid de oxygenation caused by dying or dead vegetation, while continuing to release active ingredient to prevent later re-infestation.

Growth of the weeds ceases more or less immediately but It may be 2-4 weeks before obvious signs of death occur. The kill is much more rapid if the weather is warm, and the weeds are growing rapidly.

In static water, regrowth should not occur for at least 3-4 months. Where water movements occur for articularly during periods of heavy rainfall which cause 'flushing', this period can be much reduced.

Clarosan should not be used if the maximum water flow is more than 1 metre per 3 minutes.

Weeds controlled (susceptible) Algae Enteromorpha intestinalis (Bladder weed) (Blanket weed or Coti) (Blanket weed or Coti) (Blanket weed or Coti)

Spirogyra spp. Cladophora spp. Rhizoclonium spp.

Vascular Plants Ranunculus spp. Callitriche stagnalis Potamogeton crispus Potamogeton pectinatus Elodea canadensis Myrlophyllum spp. Ceratophyllum demersum Hottonia palustris Lemna spp.

(Water-crowloots) (Water-starwort) (Curled pondweed) (Fennel pondweed) (Canadian waterweed) (Water-milloils) (Rigid hornwort) (Water-violet) (Duckweeds)

Weeds suppressed (moderately resistant) aucheria spp. Potamogeton natans Hippuris vulgaris

(Coll) (Broad-leaved pondweed) (Mare's-tails) (only when fully submerged for at least three weeks after treatment) (Water-lilies) (White water-lily)

Nuphar spp. Nymphaea alba

Resistant weeds

Polygonum amphibium (Amphibious bistort) Emergent weeds such as reeds, sedges and rushes.

Under certain conditions Nuphar spp. (Water-lilies) and Nymphaea alba (White water-lily) may be damaged by Clarosan. Where these are desirable species the lower rate should be used, but this may still cause some damage.

Water for irrigation purposes Clarosan treated water may be used for irrigation purposes 7 days after treatment.

This product is cleared under the UK Government's Pesticides Safety Precautions Scheme for use as directed. MAFF00520.

FOR USE ONLY AS AN AQUATIC HERBICIDE MAFF00520

Precautions

Note

WASH HANDS before meals and after work.

DO NOT DUMP surplus herbicide in water or ditch bottoms. KEEP IN ORIGINAL CONTAINER, tightly closed, in a safe place.

EMPTY CONTAINER COMPLETELY and dispose of safely. Do not re-use for any purpose.

DO NOT USE TREATED WATER for irrigation purposes within 7 days of

KEEP IN A COOL, DRY PLACE.

The official 'Guidelines for the Use of Herbicides on Weeds in or near Watercourses and Lakes' should be read before Clarosan 1FG is used. Copies are obtainable from: Ministry of Agriculture, Fisheries and Food, Publications Branch, Lion House, Willowburn Estate, Alnwick, Northumberland NE66 2PF.

or Department of Agriculture and Fisheries for Scotland, Chesser House, 500 Gorgie Road, Edinburgh, EH11 3AW.

Under the Rivers (Prevention of Pollution) Acts 1951 and 1961 and the Rivers (Prevention of Pollution) (Scotland) Acts 1951 and 1965, River Authorities in England and Wales and Purification Authorities in Scotland are legally charged with the prevention of pollution in rivers. If the water which it is proposed to treat with Clarosan 1FG enters a river, or is part of a river system, consult the appropriate River or Purification Authority before treatment. For Northern Ireland the Ministry of Development, Conservation Division holds similar responsibilities to the River or Purification Authorities of England and Scotland.

Use of Clarosan 1FG in waters not subject to the above Acts (ponds and lakes not discharging to a watercourse) is permitted provided the concentration in the water does not exceed 10 ppm of product.

APPENDIX II

Occurrences of Crassula helmsii by vice county with numeric National

Grid References.

Occurrer and Irel Dorset (control	ices of and as furthe attemp	ces of <i>Crassul</i> and assembled further detail attempts were	Occurrences of <i>Crassula helmsii</i> by vice county with numeric National Grid References to Nov. 1 and Ireland assembled by F.H. Dawson, Institute of Freshwater Ecology, River Laboratory, East Dorset (further details available, 0929-462314 or Fax -462180) (v = sites visited by FHD; a control attempts were coordinated but not visited.)	nal Grid Rei Jogy, River ' = sites vi	<pre>ferences to Nov. 1989 for Laboratory, East Stoke, sited by FHD; a = site</pre>	· Britain Wareham, ss where
Vice- No.	Vice-County No. Na	ty Name	Site Waterbody/Name	UK NGR	Source/Ref/Collector Year	Year stat
א א א	Jersey	sey	damp ground, Valley S. St Mary's Church Supply Reservoir, St Peter's Valley	(3.7)	R.W.S. Knightbridge F le Sueur/FHD	1983 t 1985 c dr
	Guer	Guernsey	nr		B. Bonnard	
N	Alde	Alderney	Old stone water tank, Essex Hill, E. Ald. Ch. Etocq, Alderney Corblets quarry nr Chateau a L'Etoc	(3. /) (3. /) (3. /)	M. Long J.C. Fluck B. Bonnard	1983 c 1986 p 1986 p
1.	м. О	Cornwall	Heathland pool, Goonhilly Down (N.R.?)	10/719212	A. Byefield	1983 p?
1b	Scilly	lly	n. r.		R. Parslow	
, ,	ы ы	Cornwall	Morton Pound Fm, Bude Demo. ponds, Probus seepage pool, gorge, Gunver Head (salt spray?)	21/274087 10/89.47. 10/895770	VCR undated P. Henville J.E. Oliver/FHD	1980? p 1986 1986 p
ы. В	S.	Devon	ponds, Key Transport, Bovey, (SSSI?) pond, Newcott Fm, Townsgate ditch, Venn Ottery N.R.	20/862741 20/75.60. 30/061918	D.E. Bolton M. Newton (M.R. Hughes) Mur field meeting	1983 i? 1985 c 1980+ t
a v			Decoy Pond Rec. Newton Abbot	20/866704	A P C Witchelmore	1980+ i
ಸ			pond, Fardel Manor, Ivybridge g. pond, Axminster (from nursery, Honiton) g. pond, Caravan park, Clyst St George	20/609573) 30/30.98. 20/990910	D. Sharp S.N. Axford D.E. Bolton	1986 P 1988 1984 p
4.	N. I	Devon	muddy road-side pond, Instow	21/485295	M. Tulloh	1973 1
S.	ы. N	Somerset	pond, Clapton Court, W. Crewkerne garden pond, Knowle St Giles	31/419068 31/342113	J. Ounsted J.E. Keylock	1983 p 1985 p

74

ł

	6.	N. Somerset	fishponds, County Hall, Taunton ST	31/225243	E. McDonnel	1990 p	
a	7. 1	N. Wilts	g. pond, Winsley, Bradford moat, Liddington, Swindon pond, by R. Avon, S.E. Malmesbury	31/80.61. 41/209819 31/948844	J.L. Presland G. Domanievski M. & S. Storey	1978 p 1985 c 1989 p	i 1
	с ³	S. Wilts	(see Wiltshire Flora Mapping Project) g. pond, Lockeridge	41/14.67.	(A.M. Hutchinson) J.E. Oliver	1986 p	
Ø	9.	Dorset	in cult., Ferndown Weston M. Lake, Corscombe	41/08.01. 31/507059 30/65985/	(from M. McCW.) A.T.C. Beddow H.I.M. Rousn	1962? - 1981 c 1984 5	, • •
		BM	pond, common land N.R. Corfe Castle pond, Ose Frm, Sherborne	30/965810 31/67.08.	J. Bowyer/FHD B.M. Sturdy D.F.Meetlake/FHD	1984 p 1984 p 1984	σ
> ช			soil, Pamphill and, near Mars	31/997003 30/365983	H.J.M. Bowen/R.Leney P. Temple		
			garden pond, Netherbury Happy Island pond, Bridport	30/472993 30/479938	P. Temple P. Temple D. Temple		
			Sharpe's pond, Bridport pond, clay works, Creech, nr Wareham(toads)30/920830? ø bond Stoborough Wareham	30/920830? 30/920830? 30/930860?		1990 p 1990 p	•
			werstock Com	30/542973		1990 p	I)
a 1	10.	IOW BM BM [pond, Marsh Farm House, Newtown (near NR) [field pond. Newtown (peduncles 8-10 mm)	40/422908 40/42.90.	Buckle/Seabrook Seabrook	1965 p 1965 p	
а <		•	Sandown Golf Club (F Bowl age channel, R. East Yar,	40/588849 40/58.83.	A.W. Jones B. Shephard		ì
מ <			drainage ditch, Sandown Level new pond & scrape, MOD range, Newtown (NR)	40/608850 40/443909			
			water lily farm, Chickerell Pulham	30/650797 /71.08.	D. Pearman -	1990 c -	
a v 1	11.	S. Hants BM	¹ pond, Glen Eyre Hall, Southampton Sh. ponds. Buddle Green, N. Gorlev	41/42.15. 41/161118	Mrs Welch R.P. Bowman	1957?] 1976 c	
ъ С			ρ.	41/369013 40/090916	S.R. Davey/F. Rose R.C. Stearn	1978 i 1980 c	00
א מ מ			ponds, Mockbeggar, Ringwood Hill Top pond, nr Beaulieu (New Forest)	41/161099 41/401031	<u>а</u> . ч.	1982 d 1983 c	i cc
			Nursery Pond, Higherend Farm, Hale sm. pond, Whitley Ridge, Brockenhurst (NF)	41/179178? 41/314025	J. Ounstead R.P. Bowman	1983 p 1986 c	.ı
			Hatches Fm Pond,	41/298198	R.P. Bowman FHD	1986 c 1986 a	·

1989 d 1990 c 1989 j 1989 p 1989 d 1990 i 1990 i 1990 p	1953/4 p 1956 d 1960 p 1980	1980 d 1980+ p 1983 p 1984 p 1985 p 1986 d s 1986 d s 1990 c	1976 i cc 1976 p c 1986 p i?	1976 c i 1979 p 1982 p i 1982 p 1980+ 1989 p
ookes ge & J.E. Smith P. & J.F.L. odge irkinshaw ookes J.F.L. & J.E.S. 3. Robson Smith	3 ^{M.} Gregory, Snr ³ E.B. Bangerter,Hall J.L. Fielding K.J. Adams	K.J. Adams et al K.J. Adams F.J. Rumsey & HJM J. Skinner A.J. Wake T. Pyner/J. Adams R. Wilson	K.J. Adams KJA,J.L.Fielding/FHD KJA	A. Boucher A.C. Jeffkins A. Boucher/D. Beran A.B. & T.J. James (Herts Trust) A. Boucher
51/308556 41/945415 51/205427 51/191585 51/191585 51/228558 out)51/316565 51/228568 51/278568 51/278568 51/278568	52/786072 52/539029 52/505169 51/429980	51/395910 51/36.9 51/41.96. 51/38 52/77.03. 52/77.03. 52/90.94. 52/90.15. 52/90.15.	62/03.20. 62/046194 52/418062	51/253973 51/077924 51/246971 52/388088 52/428324 51/20.90. 52/3.00.
restored pond ('87), Chaldon Church pond, roadside, Milford clay pit margins, Newdigate pond, Ashtead Park pond (restored), Banstead Heath dug pond, Caterham (with aquatics, dried out pond, Cranleigh Elmore Pond, Chipstead Golden Spring, Simpsfield Common (SSSI?) lower pond, Univ. Bot. Gdn	<pre>garden pond, Little Baddow ****** pond, nr Greenstead Ch. Chip. Ongar garden pond, Little Hallingbury shallows, Goldings Hill Upper Pond reactions</pre>	Epping r. roadside pond, Oak Hill, Epping Forest Grav. pits, Nazeing, mead. Lee Val. Res. Hill Pond, U. Baldwins, Epping F. ?? pond, Woodford gravel pond, Bachwarden, Danbury Common NR stream and pond margins, north of Childerditch small pond, Canewdon pond, Pandgar Hills, NR	<pre>lake, Fingringhoe Wick N.R., Colchester (spreading) pond, Fingringhoe Wick N.R., Colchester pond, Broadley Common, Nazeing</pre>	pond, Monken Hadley Church (51/246971?) ponds, Batchworth Heath pond, Hadley Green, Barnet Common pool, Hoddesdon Power Stn pond, Measden Village Green ponds, Theobolds House, Barnet? g. pond, Warners Ave, Broxbourne
	S. Essex BM		N. Essex	Herts
	18.		а 19. аv	а 20.

	21.	Middlesex	in cultiv., Perry/Jacamor, Enfield	52/3.0.	Laundon, 1961	1960 p
ര		Ω	BM garden pool, Ruislip pond, Fryent Country Park, Brent pond, Dollis Mill Ind. Est. (margins) pond, Gillespie Nature Park, Islington Shortwood Pond, Staines ponds, Capel Manor, Enfield	51/104931 51/09.87. 51/20.90.? 51/223863 51/314861 51/30.90. 51/30.90.	Mat K.P. C.L.	1981 1987 1987 1987 1989 1989
	<i>د</i> .	Gt London	Pond, Hare & Billet Pond, Whitefields Mount pond, Folley Road Kenwood Pond, Hampstead Heath	51/392762 51/392762 51/390764 51/391767	A. Boucher R. Carter	1990 p 1989 d 1989 1989
თ თ	22.	Berks	pond, Silwood Park Garden pond U. Bucklebury pond, Mortimer Common (+ Crested Newts) Kennet & Avon Canal Little Witton Wood pond outlet,Finchhampstead by R.Blackwater pond, St Mary's School, Hendon	41/94.68. 41/53.69. 41/656646 41/6.7. 41/571928 41/775625	H.J.M. Bowen D.J.N. Hind H.J.M. Bowen (P.Marren) (BRC) (C.R. Hall) A.M. Andrews	1980 p 1983 p 1985 p 1986? p 1986 p 1989 p
თ	23.	Oxon	lakes, Sutton Courtney pond, Field End, (Oxon CC, educational) pond, Hill End Camp (Oxford - Farmoor Rd)	41/51.93. 41/	J.Killick c	1980+ p 1986 p 1985 i
	24.	Bucks BM	pond, Cholesbury Com. ponds, Gerrards Cross Common ponds, Gerrards Cross Common pond, North End pond, Bletchley ornamental pond, Amersham crematorium The Dyke, Rye, High Wycombe	42/932072 51/08 41/797886 41/735926 42/875339 41/781939 41/948967 41/872924	 A. Vaughan A. Byfield (1984) A. Showler H.J.M. Bowen R. Maycock A. Showler A. Showler 	1975 p i 1980+ d 1986 c 1986 p i 1980+ 1980+ 1989 1989
თ	25.	E. Suffolk	pool, Felixstow Spa Gdns gravel pit, Alderson Lake, Needham Market flooded pits, Barham	62/304344 62/097545 62/120514	E.M. & M.A. Hyde F.W. Simpson VCR	1979 l 1984 p 1980 d
	26.	W. Suffolk	n. r.		E. Hyde/F. Simpson	
	27.	E. Norfolk	marsh, Thorpe St Andrew, Norwich ditch, Whittingham	63/267083 63/26.08.	ETD/(A Spink'90) E.T. Daniels	1980+ p 1988 p

79.

1980+2	1970+ 1970+ 1980 p 1980+ c 1980 t 1988 j	d 00/1	1985 p 1985	1986? p 1980+	1980+ c	1983 p i 1988 r m2	4	1988 p i? 1988? i? 1988? i? 1988 i?	1979 c i 12	 	0.54423-5 (3404)
C.P. Petch	Swale & Belcher '81 S.M. Walters Swale & Belcher '81 Swale & Belcher '81 J. Bratton H. Belcher	R	J.H. Bratton (BRC)	VCR (BRC)	S.C. Holland/ D.S. Dudley-Smith	S.H. Bishop S.C. Holland	T.G. Evans	(S.E. Thompson)	. Cockerill	B. Davies J.C. Bowra (P. Copson)/P. Kirby 1 M. Walton FHD	B.R. Fowler 1 BRF∕J. Martin 1
63/13.79.	52/39.63. 52/45.55. 52/36631 52/36631 52/45.55. 52/479870 52/479870 52/479870		52/180772 52/388765	42/62.52. 52/091852	32/913215	32/582123 n 32/589108		32/545507 32/543505? 32/512463 32/551327 32/426437	32/75	42/193783 42/133815 ?42/379615 42/224887 42/27.67.	33/873002 33/978191
n.r. (Fish Farm, Diss?)	ponds, Hackers Fruit Fm pond, Highsett, Cambridge pond near A604 in cult. Cambridge U. Bot. Gdn N. Moore's pond, Swavesey damp, w side of Ouse Washes g. ponds, Girton, Cambridge	n.r. but expected	ornamental pond, Alconbury Weston pond? Colne	new pond Seawell Grounds N.R., Litchb. pond, Henington	Lake, Arle Court, Cheltenham	Hoopers Pool,Coverham Enc. Coleford (NR) Jugshole Pool, Broadwell, nr Coleford Dean	п. г.	g. pond, Bodenham Moor g. ponds, ?. field pond, nr Moreton-on-Lugg pond by road, Bolstone pond, Bishopstone	4 ponds, Purshall Green (32/90.71.)	<pre>****pond, Eastcote, Knowle Olton reservoir, Solihull gravel pool, Ufton fields, Leamington NR pool margin, Maxstoke golf course(379615?) artificial pond, Warwick Univ., Coventry</pre>	Garden pond, Tettenhall, Wolverhampton quarry pool, Milford, Cannock Chase, SSSI
W. Norfolk	Cambs	Beds	Hunts		E. Gloucs	W. Gloucs	Mons	Herefords	Worcs	Warks ***	Staffs
28.	29.	30.	31.	a 32.	33.	av 34. av	35.	36.	37.	38.	39.

40.	Salop	Brown Moss		I. Trueman & G.M.Kay	1990 p cr
a 41.	Glam	Broadpool, Gower NR? g. pond, Millbrook Rd, Dinas Powys	21/51.91. 31/15.71.	R.S. Cropper J. Kilpatrick	1984 p 1? 1984 p
42.	Brecs	g. ponds, Talgarth	32/15.33.	R.G. Woods	1986 p i
43.	Rads	п. г.			
44.	Carms	farm pond, Wern Fendigaid ?	41/639453	I.K. Morgan	1987 p
45.	Pembs	SM ponds, Scolton C.P., Spittal, Haverfordwest	м t 12/989220	T. Theobold)	1983?p
av 46.	Cards	pool and ditches, Ynyslas, N.N.R., Borth pond, Plas Gogerddan	22/610939 22/63.83.	M. Wainwright∕FHD A. Jones	1986 i con 1989 i
a 47.	Monts	dug pool, Llangadfan	33/02.13.	M. Wainwright	1989 p
48.	Merioneth	n.r.		P.M. Benoit	
49.	Caerns	n. r.		M. Morris	
50.	Denbs	n. r.		J.A. Green	
51.	Flints	Farm pond, Pydew Farm, Rhyl	33/045816	G. Wynne	1979 p
52.	Anglesey	n. r.		R.H. Roberts	
53.	S. Lincs ****	<pre>dis. waterway, Metheringham Delph NR Denton manor nr. Grantham ****sand & gravel pit complex, Swanholme old sand pit, (SSSI) old sand pit, Lincs Trust N.R. field pond, East Rd, Sleaford</pre>	53/120620 43/86.33. 43/945683 43/941683 43/914674 53/073459	M. Fowler E. Pearce T. Smith I. Weston, VCR I. Weston, VCR T. Smith	1981 p 1981 p 1985 p i 1980+ 1980+ 1990 p
54.	N. Lincs	S. Engine (Double) Drain, nr Huist Priory pond, Crowle (?) fishing lake, Barton/Barrow Clay Pit SSSI fishing pits, Cleatham, nr Kirton Lindsey North Idle Drain, S. of br. N. of Sandtoft Hatfield Waste Drain,	44/777097 54/038229 44/935005 44/74.08. 44/76.10.	H.E. Stace H.E. Stace, N.F.S. V. Wilkin J Weston I.Weston CP, VW & VP I Weston CP, VW & VP	1986 p 1980+ 1987 p 1990 d 1990 p 1990 p

	55.	Leics	garden pond, Loughborough pond, Western Park (Leics. Ecology Trust) Blackbrook Reservoir small pond, Montsorrel pond, Parkfield School, Leicester other ponds	47/53.18. 43/563043 43/459176 43/573142 43/598079 43/5.00.	A.L. Primavesi J.P. Bailey(det.CAS) A.L.P A.L.P B.Cockburn/J.Bailey J. Redmayne	1982? p 1990 p pl. 1984 p 1985 c 1990 i 1990's p
	55b	Rutland	n. r.		K.G. Messenger	
	56.	Notts	ditch near County boundary/Leics		A.L. Primavesi	1982? p
	57.	Derbys	<pre>pond, Alderley Edge pond, Middlewood Way, Bollington ? Alsager sh. pond by canal, Hyde pond, Tapton (W?) Grove Brockwell (disused) res. Chesterfield Lake, Triangle, Long Eaton</pre> ?	43/852777 43/928768 43/78.56. 43/42938 43/401725 43/484319	D.J. Tinston G.M. Kay G.M. Kay G.M. Kay G.M. Kay M.C. Hewitt R.G. Woods)/MCH D.H. Spencer Jones	1986 p 1987 p 1990 p 1984 1990 p 1984 p
თ	58.	Cheshire	pond, Willaston marl pit, Littleton, Chester new pond, Bidston aq. nursery, Burton pond marl pit, N of Chester pond, nr Alderley Edge	33/33.77. 33/442660 33/238910 33/333756 33/405698 ?33/87	E.F. Greenwood A. Showler I. Wallace I. Wallace C. Hayes)/T.Smith/ A. Franks \J.Drage	1979 p 1986 c 1986 i? 1986? c 1988 p 1988 p
ស ស	59.	S. Lancs	garden pond, Formby excav. pond Ainsdale NNR silt in disu. quarry, nr Rochdale Mere Sands Wood, Nr Rufford scrape, Formby Pt Car Park	34/29.07. 34/302113 34/948186 ?34/46.16. 34/20	A.S. Gunn (p.c.) K. Payne D. Smith ? D. McAleavy	1971? p 1976 c 1978 p 1984? 1980+ c
	60.	N. Lancs	pond, Lowther gardens, Lytham	34/359270	J. Steeden	1984
	61.	S.E. Yorks	n. r.		F.E. Crackles	
ъ	62.	N.E. Yorks BMpond, pond	Mpond, Sheriff Hutton pond on cliff, Cayton Bay, Scarborough	44/65.66. 45/05.85.	M. Tulloh M. Robinson	1960 p 1988 p
	63.	S.W. Yorks	n. r.		W.A. Sledge	
			garden pond, York	45/60.50.	S.W. Axford	1988

65.	N.W. Yorks			
66.	Durham	<pre>pond, St Aidans College pond, Witton le Wear N.R. pond, High Wood, Low Barnston, Sunderland 45/340568 g. pond, Backworth, Newcastle on Tyne 45/</pre>	J. Turner P.R. Appleyard S. Lowe S. Lowe	1972 p 1982 p 1990 p 1990 p
67.	S. Northumb ?pond,	<pre>?pond, Gateshead Festival Gdn(N.Wildlife Tr)54/238618</pre>	M. Jeffries	1990 p pl.
68.	Cheviot	n. r.	G.A. Swan	
69.	Westmorland	pond, Dawes House, Bampton Grange 35/51	D. McClintock	1986 g
70.	Cumb	pond, Silecroft 34/12.80.	R. Jerrans	1988 p
71.	Man			
72.	Dunfr.	[pond nr Moffat, possible site 36/050018	M.Jeffries	1989 p i]
73.	Kircudb	n. r.	O.M. Stewart	24
74.	Wigtown	n. r.	A.J. Silverside	
75.	Ayrs	n. r.	B. Simpson	
76.	Renfrews			
77.	Lanarks	n. r.	P. Macpherson	
78.	Peebles	Glenhighton, Glenholm (unconfirmed report) 36/08.31.	(D.J. McCosh)	1970+ p
79.	Selkirks	n. r.	R.W.M. Corner	
80.	Roxburghs	n. r.	R. W. M. C	
81.	Berwicks	n. r.	M. Braithwaite	
82.	E. Lothian	п. г.	E.H. Jackson	

M.W. Yorks

64.

83. 84. 85. 88. 88.	Midloth W. Lothian Fife Stirlings W. Perth M. Perth	ponds, Holyrood Pk, Bawsinch Scottish Wildlife Trust Res ornamental pond(s), Edinburgh Univ. n.r. n.r. n.r.	36/282724 36/268705	M. Muscott pl. 1979 ex Norfolk M.M. Scott G.H. Ballantyne H. Stace/N. Stewart	1981 p 1980+
89. 91. 93.	E. Perth Angus Kincard S. Aberd N. Aber	n. r. n. r. n. r.		R.A.H. Smith A.H. Sommerville P.R. Marren D. Welch	. 8
	Banffs Moray BM 5 old (pe Easterness Westerness n.r. pool, Pulpit Hill,	<pre>5 old gravel pit (Rec. Gdn) Lossiemouth (pedicels 3-5 mm) n.r. n.r. t Hill, Oban (with Nitella & Chara)</pre>	38/260690	M.S. Marshall/FHD A. Slack M.A.R. & C. Kitchen	1978 c 1990
	Argyll po Dunbarton Clyde Is Kintyre S. Ebudes	pond, Dunoon(?) n.r. n.r. n.r.	26/143817	Kirby 1964 A.H. Sommerville A.G. Kenneth E. Bagnall	1964 1

J.W. Clark	C.W. Murray			J.K. Butler	J.A. Rogers	T.H. Keating		E.R. Bulland	W. Scott	
n.r.	n. r.			n. r.	п. г.	п. г.		n. r.	n. r.	
M. Ebudes	Ebudes	Ross	Ross	E. Sutherl.	W. Sutherl.	Caithn	O. Hebrides	Orkney	Shetland	
Μ.	'n.	м.	щ		Μ.	Ca	0.	Orl	She	
103.	104.	105.	106.	107.	108.	109.	110.	111.	112.	

Ø

1	2	
-		
Wev	•	
В.		
.2.		
5/7.		
15		
630		
639		
ſ		
2		
stry		
slas		
°.		
lak		
it		
ayp		
l cl		
low	8	
shal	puod	puod
01	7-41	24
F		
Down		
C		
0		
38		
H		

Footnotes

- 1 m 2 in 1982 *
- Short sturdy plants, new strain? **
 - adjacent to aquatic nursery ***
 - ****
- pond close to the River Blythe
- to be declared SSSI (I. Weston, pers. comm.) ****
 - present from 1950 or before *****
- 15 m 2 to 60 m 2 in 2 years to 1987 ******

Sites if doubtful recorded to West and South to include square.

- Launden 1961 Watsonia 5 59-63. Lousley 1961 Watsonia 5 (introduced with Pontederia from Perry's)
- Lousley 1956 London Naturalist, 36, 14-15 (pond dredged but still in abundance)
- 5.4.3.2.
- Cockerill, D. 1979 BSBI News 21 , 19 Richards, L. 1979 BSBI News 22 , 20-21 (BM note, 3-5 mm pedicels)

ve

<pre>Key t = transient p = pond p = present d = ditch sh. = g = good growth dr = dredged i = increasing n.r. = not recorded, no records a = abundant VCR = Vice County Recorder(s) g. = d = dominant SSSI = Site of Special Scientific Interest c = common r = regular summer management - drained down mw = " winter " - " " mh = " winter " - various m? = magement considered s = spreading con = controlled with herbicide, monitoring programme NGR?= sites position needs rechecking pl. = planted pond cr = controlled? by removal</pre>						
present d = good growth dr = increasing n.r. = abundant VCR = dominant VCR = dominant lost vCR = rare vcmon rare - drain rare - vario management considered - vario management considered value spreading vith herbicide, monito sites position needs rechecking planted pond controlled? by removal	Key	Ļ	H	it p	= WS	small
<pre>good growth dr = increasing n.r. = abundant VCR = dominant VCR = dominant SSSI = no longer present, lost common rare common - drain rare causing concern, could be an invi rare causing concern, could be an invi rare causing concern, could be an invi rare causing concern, could be an invi rare common sites present, lost controlled with herbicide, monito sites position needs rechecking planted pond controlled? by removal</pre>		þ	11	d =	sh. =	shallow
<pre>increasing</pre>		Ю	31	growth dr =	NR =	Nature Reserv
abundant VCR = dominant SSSI = no longer present, lost common rare causing concern, could be an invi regular summer management - drain " winter " - vario " herbicide " - vario management considered spreading controlled with herbicide, monito sites position needs rechecking planted pond controlled? by removal		ч.	8	ng n.r. =		
<pre>dominant SSSI = no longer present, lost common rare commer management - drain winter " - "" herbicide " - vario management considered spreading controlled with herbicide, monito sites position needs rechecking planted pond controlled? by removal </pre>		б	п	VCR =		garden
<pre>no longer present, lost common rare causing concern, could be an invi regular summer management - drain " winter " - drain " herbicide " - vario management considered spreading controlled with herbicide, monito sites position needs rechecking planted pond controlled? by removal</pre>		р	n	= ISSS	Interes	ť.
		н	ŧt.			
		ပ	H	common		
		Ч	B	rare		
		ပ္ပ	II	causing concern, could be an invited control site		
		ms	11	regular summer management - drained down		
соодо		МШ	U	" winter " - " "		
споидо		hm	II	=		
. с . д с		с: ш	11	management considered		
0 0 4 0		ა	II	spreading		
бидо		con	11	controlled with herbicide, monitoring programme		
		NGR	=	sites position needs rechecking		
100		pl.	n	planted pond		
		cr	П	controlled? by removal		

1.

APPENDIX III

The Characterisation of the Water Chemistry of Ponds (version to Feb 1990)

On-site characterisation of the water-chemistry of a pond directly enhances an ecological field assessment by providing immediate information to enable the water to be classified or put into context in relation to the

limits for aquatic life, potential for the growth and abundance of animals and plants ie the productivity of the water, requirements of particular groups of animals or plants, and consequences of excess or imbalance of components through human or

other activities eg elevation of plant nutrients from waste waters.

Thus more specifically:

Acidity/Alkalinity - extremes (<pH4 or >pH10) may limit the presence of

aquatic biota;

whereas

naturally acid waters (pH4-7) are characteristic of hard-rock catchments with little aquatic plant growth, low abundances of invertebrate animals and smaller or longer-lived species of fish;

alkaline waters (pH 7-10) are characteristic of soft, limestone rock catchments and may have abundant growths of plants, high abundances of invertebrates and fish. pH may increase during the day particularly when aquatic plants (algae or macrophytes) are very abundant, due to the removal of carbon dioxide or bicarbonate from the water during photosynthesis. Conductivity and carbonate

Carbon is the basic building material of plants and animals. For photosynthesis of plants, the most usable form is inorganic carbon as carbonate and bicarbonate, and these ions, in conjunction with calcium, form the major chemical components of most fresh waters. The likely productivity of a pond can therefore be assessed by measuring its dissolved (ionic) chemical content ie the conductivity of the water. Thus:

Conductivity - reflects the productivity of aquatic systems, that is, the

abundance and growth of aquatic biota by indicating, through the total dissolved (ionic) chemical content, the quantity of available inorganic carbon. However,

Care must be taken to separate fresh waters from other high conductivity waters especially salt rich waters eg coastal water bodies etc., by testing directly for sodium, or chloride ions, or by difference through determining either calcium or carbonate, calculating the calcium carbonate content and comparing this with conductivity expressed as a concentration of total salts.

Carbonate is a direct indicator of potential plant production and thus general

productivity (see conductivity above).

[Examination of sediments for the smell of hydrogen sulphide ('bad eggs') is also frequently considered a good 'observation' for high plant productivity in some areas, but may be indicator of deterioration or pollution.]

Calcium determinations are used to indicate the form in which carbonate is

present (compare the occasional sodium or magnesium dominated waters); this cation is a component of the shells of many molluscs (snails) and crustaceans (freshwater shrimps, etc.).

Plant macronutrients. The presence and correct balance of the three major

plant macronutrients, nitrate, phosphate and potassium, is needed for optimum plant growth (in addition to sufficient inorganic carbon as carbonate). Imbalance (nitrogen 10, phosphorus 1, potassium 5-10) and thus limitation of primary production may be deduced from the excess of one and the negligible concentrations of others. Artificial enrichment may be deduced from an excess of all three. A balanced closed system may have a low level of all three but may have abundant plant growth; such low levels also occur in summer when plant growth and the associated nutrient accumulations are at a maximum.

Plant micronutrients. Small quantities of iron and magnesium are amongst other

elements needed but which may be limited in availability due to particular conditions. For example, the dissolution of iron, as soluble ferrous salts from the deoxygenated iron-pan soil layer as a result of enhanced or 'lowered' water tables through drainage, may then be precipitated out as insoluble ferric salts in oxygenated waters. Iron may also be lacking in chalk-rich high-pH spring waters through coprecipitation with calcium carbonate, resulting from the loss to the atmosphere of excess carbon dioxide and the inability of the surface water to carry as much carbonate as previously obtained by dissolution of rocks by the elevated pressures of carbon dioxide in the aquifers.

<u>Silicon</u> is required for diatom growth particularly in spring and autumn but although seasonal reductions may occur at these times, redissolution is also an important process.

<u>Toxic metals</u>. Aluminium or zinc are more likely to affect the growth of biota at certain acidities (pH <5) but a full analysis of metals must be considered if unexplained imbalances between potential production and other biota exist.

The analytical precision of these characterisation tests varies from about half a unit interval with test papers is c. 20% on average, down to c. 5% for titrations in the field. This assessment procedure is not however a substitute for a representative water sample correctly and fully analysed in a laboratory within a short time of collection.

A progressive series of four stages of water characterisation are proposed which are increasingly detailed and require correspondingly more elaborate test apparatus and take more time but all of which which are compatible with other factors recorded within the National Pond Survey (NPS).

Stage I is the minimum and should always be attempted.

Water samples should represent the whole water body, and ideally, therefore, should be taken from near the centre of the pond in open water away from dense plant stands; additional samples may be required of inflows, seepages or outflows. The time of day when the sample is taken (which should be recorded) is of greater relevance with the increase in Stage of characterisation especially in relation to the dissolved oxygen measurement in Stage III but is pertinent even to the interpretation of pH in Stage I.

Stage I

pH and conductivity

Determination of pH and conductivity of the water sample can provide an estimate of the acidity and total dissolved solutes.

pH may be measured using an inexpensive dip-type meter (available from most laboratory instrument suppliers); calibrate before use and recalibrate daily

or

by test paper to within 0.5 units using non-leaching reduced- or narrow-range test papers (eg BDH 4.0-7.0, 6.5-10.0)

-conductivity can be measured using an inexpensive dip type meter or

estimated using test strips for 'total hardness'

(ie alkaline earths but, in practice, calcium plus magnesium) (eg M 10046, BDH 31540 2L, 3-30 by 5°)

(IF total hardness is greater than 30° suspect the water to be saline; see Stage III).

Water temperature measurement is advisable at the time of collection (to $0.5^{\circ}C$ by thermometer, or by electronic meter which is often combined with pH dip-type meters) but temperature is also necessary to correct conductivity

determined by meter as these vary by 2-3% for each °C difference in water temperature; the standard temperature is 25°C. Calibration of electronic meters and electrodes should be performed according to manufacturers' recommended procedures (convenient preweighed capsules of pH buffer say pH4, pH7, pH10 ready for dissolution are available). pH and conductivity measurements should be compared to the Table and if their ratio differs from those given, then further Stages of characterisation should be undertaken to define these differences.

	pH <5	5-6.5 6.	5-8 8-10	10+
Conductivity				
μ S cm-1 at	25°C			
<50	peat pools	alpine pools	÷	199
50-250		lowland		
		clay		
250-400		pools	Lowland	Check if afternoon
			chalk	sample from densely
400-1200	-		pools	vegetated pools
1200 +	Check if	saline - chlor	ide test Stage	II

Notes

Stage I. The majority of fresh waters in Britain are sufficiently similar to

allow conductivity to be a measure of total dissolved inorganic solids. (Total dissolved solids TDS, μ S is very approximately equal to 0.65 mg 1-1 but can range 0.55-0.75 for fresh water sulphate or 0.5 for strongly acidic or basic solutions) A multiplier of 0.70 is recommended for the conversion of conductivity (microSiemens cm⁻¹ corrected to 25°C) to total dissolved solids (mg 1⁻¹). Values between 0.55-0.75 have been suggested (Hem J.D. 1970 see Water Analysis Vol. I Inorganic Species part 1, chapter 4, Ed. Minear R.A. and Keith L.H. 1982, Academic Press, London), but the value towards the upper end of this range was chosen to accommodate the preponderance of carbonate rich waters in the UK (cp sulphate rich waters). This multiplier may be used in Stage III to determine the proportion of the major ions which have been identified.

'Total hardness' test strips have five bands of hardness each of 5° English hardness ie the first is 0-5° and the fifth is 20-25°, but may be estimated to half units of colour change giving 0-3°, 3-5°, 5-8° etc. The multipliers 5.7 and 14.3 can be used to give estimates of calcium plus magnesium, either as calcium to within 3 mg 1^{-1} or hardness as calcium carbonate to within 7 mg 1^{-1} .

If values are above range of meter or kit, dilutions may be made using deionised water: this can be made conveniently available in the field using water deionising packs (eg Pallintest, Wilkinson & Simpson, Gateshead).

Stage II

If conductivity 1000+

Chloride test (eg simple titration kit Aq 11106, BDH 16535 1H, 2-800 by $2 \text{ mg } 1^{-1} \text{ intervals}$

if >100 mg 1 then partly saline and if coastal, consider if pond should be included in survey, or continue Stage II below.

If conductivity 50-1200

Carbonate (hardness) test (eg simple titration kit Aq 8048, BDH 16502 1P, 0.2-80 by 0.2 mmol 1^{-1} intervals) (alkalinity = 2 x carbonate hardness).

If >0.5 mmol carbonate then

Calcium test (eg simple titration kit, Aq 11110, BDH 16542 2F, 2-800 by $2 \text{ mg } 1^{-1}$)

calculate calcium as calcium carbonate (1 mg calcium = 2.5 mg calcium carbonate) and compare to 'total hardness' in Stage I (see notes), if within 20%, accept and assume some magnesium present (or test for magnesium - Stage III).

Nitrate estimate by test strip.

(eg M 10020, BDH 31524 3X, 10-500 mg l⁻¹ by 10-250 mg l⁻¹ intervals Nitrate,

(multiply by 0.226 to convert to Nitrate Nitrogen). If <10 mg 1^{-1} accept (or test for Nitrate in Stage III).

[If Nitrite test band is positive test for Ammonia - Stage III]

Note: large quantities of plant material may give low plant macro nutrient levels in spring and summer, but these may be elevated in autumn as plant material decomposes. A relatively high level of one of nitrate, phosphate or potassium may typically indicate that one of the other macro nutrients is limiting plant growth.

Dissolved Oxygen - observe pond for fish kills, dense stands of submerged plants at/on surface, dense mats of algae with entrained bubbles or water temperature over 25°C.

If any, assume large daily oxygen changes (or test for dissolved oxygen in Stage III).

If Conductivity <250 or pH <6.5

Observe pond for light brown deposits on substrates or vegetation. If any, assume iron (or test for Iron in Stage III).

<u>Phosphate</u> test (eg two tube colour development slide - comparator method, Aq 14409, BDH special order, 10-160 by 10-30 μ g 1⁻¹).

<u>Nitrate</u> test (eg two tube colour comparison Aq 8032, BDH special order, 5-140 by 20 mg 1^{-1}) <u>if</u> >50 mg 1^{-1} NO₃ or nitrite on test strip positive, test for Ammonia (Aq 14428, BDH 16543 2H, 25-400 μ g 1^{-1}).

<u>Iron</u> test (eg colour development in test vessel, Aq 11136 or Aq 8013 + 8023, BDH 16504 1T with 16505 1V, 0.1-50 mg 1^{-1}). Total and bivalent ferric iron.

[if iron present and unexplained absence of fauna or poor plant growth - test for Aluminium or Zinc in Stage IV]

<u>Magnesium</u> test (eg two tube colour comparison method, Aq 14419, BDH special order, 4-30 mg_1^{-1}). <u>if</u> magnesium >10 mg 1 and higher than calcium test for Sulphate (eg Aq

14411, BDH special order, 25-300 mg 1^{-1}).

Dissolved Oxygen test by fixation and titration (eg Aq 11107, BDH

special order, 0.1-30 by $0.1 \text{ mg } 1^{-1}$).

Water samples should be collected either by minimising exchange or entrainment of air by slow and careful filling of sample bottle or by flow through a tube to the bottom of the sample bottle inside a larger (x3) chamber with an outlet hole on its top. If access to the water is difficult then a tethered buoyed bottle-sampler may be thrown to a suitable part of the water body; the sampler consists of an outer weighted container with two openings, from one of which a tube passes to the bottom of the sample container and allows changes of water (c. 3)from the water body.

Measure water temperature at sampling time. If <5 mg 1^{-1} in morning

or >15 mg 1^{-1} in afternoon, then potential for fish kills. Consider dawn and mid afternoon samples in summer.

Sodium and Potassium (Group 1 metals)

assume present and sufficient for plant growth if conductivity is high or assume they are present as potassium and sodium chloride and estimate

from chloride titration using meter conversion; (or send sample for analysis).

Stage IV

If low pH (<4.5) consider testing for

Aluminium (eg Zinc test (eg Aq 14412, BDH 16534 1F, 0.1-5.0 mg 1^{-1}) or send water sample (and biota) for full analysis for metals.

If conductivity >50

Silicon test, a requirement for the diatom algae (eg

All conditions

IF fish kills, low invertebrate numbers, absence of plants

consider - intermittent discharges of chlorine containing waters (eg chlorine test)

- pesticides (eg
- variable inflows of water of low oxygen or high oxygen demand
- extremes of pH
- toxic metals
- Coliform tests at 37 and 20°C

Biological Oxygen Demands 5 Day BOD (as dissolved oxygen in Stage III).

No endorsement is implied by the inclusion of specific products but merely that satisfactory results and relevant accuracies have been obtained by their use.

(Numbers refer to Merck catalogues $\Lambda q = \Lambda quamerk$, M = Merckoquant test strips, with BDH catalogue number following as, eg BDH 123.)

Table On-site characterisation of water sampled during the site surveys River Site Distance downsteam, km Channel width at bank full Channel depth at bank full Water depth Water velocity, m s⁻¹ Substatum size, cm or silt WATER CHEMISTRY pH Temperature °C Conductivity μ S cm⁻² Water colour anions Bicarbonate alkalinity meq Chloride mg 1^{-1} Sulphate mg 1^{-1} Nitrate N mg 1^{-1} Ammonia mg 1^{-1} Phosphate P μ g 1^{-1} Silica Si mg 1^{-1} Total anions mg 1^{-1} cations mg 1⁻¹ Calcium mg 1⁻¹ Magnesium Sodium (by probe) mg 1⁻¹ mg 1⁻¹ mg 1⁻¹ mg 1⁻¹ mg 1⁻¹ mg 1⁻¹ Potassium Iron total Lead ^{mg} 1⁻¹ Cadmium Zinc mg 1 mg 1⁻¹ Aluminium Total cations

```
Comments
```

APPENDIX IV

'Crassula Watch', Numbers 1, 2 and 3.

No.1

Fig1.

CRASSULA WATCH

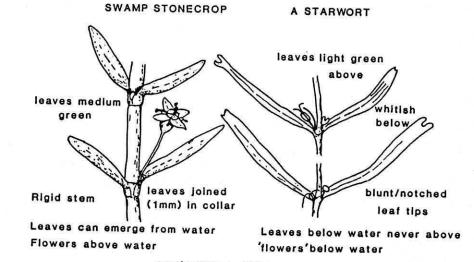
Nov.1987

CRASSULA HELMSII HAS INVADED 140 SITES AND NOW DOUBLING EVERY THREE YEARS

THE ALIEN AQUATIC CRASSULA HELMSII

CONTINUES TO EXPAND ITS DISTRIBUTION IN BRITAIN

Further occurrences of <u>C. helmsii</u> (T. Kirk) Cockayne continue to be recorded and the total number has now reached <u>c</u>. 140 sites (late 1987) with fourteen nature reserves or national parks affected to a lesser (0-10 m²) or greater (12 site occurrences up to 400 m² extent). The spread of the plant within sites appears to be greatly variable and has caused widely differing degrees of concern. The previous suggestion that extreme measures of control should be considered, i.e. the use of herbicides in nature reserves, continues to be discussed and selective trials begun; formal recommendations for the best control technique may soon be available following the probability that trials will be financially supported by NCC. Meanwhile the mechanisms of its spread and the effects on the suppression of native flora and faune, particularly amphibians, continue to be recorded (for BSBI Bulletin 1988).



<u>see slag</u> Richarda, BSBI News 1979 20-21; Vaughan, RSBI News 1978 19 10-11; Swale & Belcher, Nature in Cambridgeshire, 1982 25 61-62.

Can you help with

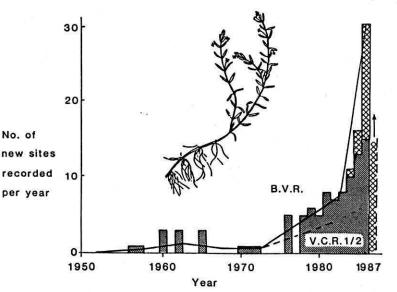
1

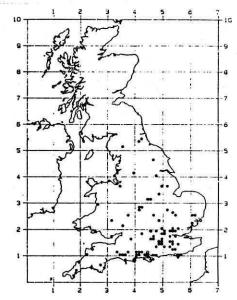
New Records? Update of distribution at known sites? Detail of floral or faunal changes (loss)? Sites for herbicide and other control trials? Personal experiences of control of the plant?

Regular updates will be sent to those participating.

F.H. DAWSON Freshwater Biological Association, River Laboratory, East Stoke, Wareham, Dorset, BH20 6BB.

0929-462314 (or evenings 09295-3325) (Postage etc refunded if requested.)





An update (cross-hatching) of the annual total of reported occurrences of Crassula <u>helmsii</u> for Britain to Nov. 87 (solid line is 5 year mean, the dashed line is first and second vice county records only).

The distribution of <u>Crassula helmsii</u> in Britain to Nov. 1987 at natural or seminatural sites.

CRASSULA UPDATES

- 1985 Variously misidentified samples arrive for confirmation; D.F. Westlake suggests <u>Crassula</u>, Max Wade supplies information; undergraduate student sought to assist in field and experimental work appointed for 6 months in 1986.
- 1986 Vice county recorders and others circulated for records; field work commences; growth experiments in tanks and flowing waters. Field survey reveals problems in fishing lakes and nature reserves (P.B.). Poster at BSBI Nov 86 with handout about rapidly increasing distribution.
- 1987 Paper prepared on results.
- FHD interviewed at FBA Open Days. Numerous articles, radio and TV interviews follow:

Australian invader threatens Britain's waterways - New Scientist Waterways may be strangled by rash squeeze - Independent Slimy green menace is slowly taking over - Reading Evening Post A threat to the pond? - Editorial, Horticulture Week Alien from the Swamp - Daily Mail; Weed threat warning - Anglers Mail Threat to Forest Ponds - Lymington Times; War of Weeds - Telegraph County under threat from the strangler - Gloucester Citizen Menace from the swamp - Guardian; The spread of Swamp Stonecrop - NERC News Hostile Aussie invader causes concern in Britain - Australian Mercury Concern over spread in Britain - will it invade North America? - Aquatic Plant News, U.S. Lakeline

- FHD Objectives for future
 - 1. Confirm the distributional status, extent of invasion and suppression of native flora and fauna
 - 2. Establish the dispersal mechanisms and vulnerability of sites at the local and regional level
 - 3. Determine the potential habitat range, genetic variation and seasonal cycle through extending the study of its biology
 - Develop effective control techniques and programmes compatible with the aims of nature conservation
 - (- full details available).

CRASSULA HELMSII THE ALIEN AQUATIC CONTINUES TO EXPAND ITS DISRIBUTION IN BRITAIN from a poster display at Annual Meeting of Botanical Society of British Isles Nov. 1987

Fig. 2 Expansion of distribution in 5 year intervals (o = current period; o = previous records)

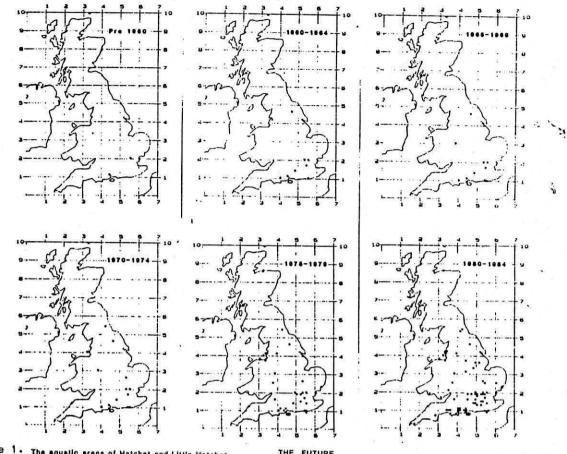




Table 1. The aquatic areas of Hatchet and Little Hatchet New Forest

1







- 1 Trials begin to select best approved herbicide for control (this is likely to be supported financially by NCC)
- 2 Organise monitor or coordinate control study sites
- 3 Monitor changes / loss of flors fauna and habitat
- 4 Request (1)new records (2) status of existing sites (s) maintain distribution record cards and (4) success of control attempts
- 5 Establish advice-point, produce recomendations for control

Should sales of C.helinsii (Tillaes recurve) be banned? Should movement of this plant be restricted? Join In CRASSULA WATCH and keep in touch

Will it grow in semi-saline conditions?

AN INITIAL STUDY ON THE DISTRIBUTION, BIOLOGY AND CONTROL OF <u>CRASSULA HELMSII</u> (based on a paper by Dawson F.H. & Warman E.A. in <u>Biological</u> <u>Conservation</u> 42, Nov. 1987) The growth form of <u>Crassula helmsii</u> in different water depths with internode frequency and leaf size indicated on stems. Scales insets indicate (a) marginal growth and (b) stand form of steeply-inclined banks of or bed, shown here at the surface.

Swamp stone crop, Crassula helmsii, a plant alien to Britain and Europe, has rapidly expanded its distribution over the last two decades. Concern has grown because several of these natural sites are in nature reserves where both common and rare native species are rapidly outcompeted by its dense monospecific stands which often continue to dominate throughout the winter months (Table 1). Its occurrence can easily be overlooked (compare e.g. Himalayan and Orange Balsams) as it resembles Sphagnum moss cover in swamps and Starworts (Callitriche spp.) in lakes (Fig. 1). Attempts at control, particularly mechanical, have had only limited success because its potential for vegetative regrowth is very high - each minute node producing at least one and sometimes two new shoots; it has even outcompeted species of Elodea, Nuphar and Phragmites. Concern was greater when it was realised that it is less demanding in its habitat requirements and as such occupies a greater habitat range than previous invasions of alien plants e.g. Elodea spp. It has so far dominated wetland areas of several acres ranging from 0.7 m above water levels, particularly in shallow seasonal ponds of acidic water, to depths of 3 m in lakes of calcareous water (Fig. 4). Plant size varies from compact stands of 0.1 m to large submerged ones of 1.3 m. Biomass is always high, ranging from 0.3 to 1.5 kg dry weight m^{-2} . It is currently confined to static waters but has been shown, experimentally, to grow in moderately fast flowing waters.

Fig. 4

The initial occurrences in britain have been sporadic but may be related to its supply for aquaria and garden ponds as an 'oxygenator-plant', because of its vigorous growth and tolerance of varied growth conditions. It is similar in appearance to <u>Crassula</u> (<u>Tillaea</u>) <u>aquatica</u>, a very rare plant remaining in only a single area in Scotland but it can be distinguished because its flower stalks are relatively long (2-8 mm).

Considering the high reproductive potential, rapid spread and the difficulty of control of this variety (?), it is currently recommended that extreme measures are used to prevent its further spread, particularly to further nature reserves, and the invasion of flowing waters.

This initial study suggests that this plant will continue to expand its distribution very rapidly and could become a major problem in aquatic situations including flowing waters and therefore requires further intensive study of its ecology, biology and control rather than its distribution but with particular regard to the development of more aggressive strains for which there is already circumstantial evidence.

The Freshwater Biological Association is a grant aided institute of the Natural Environment Research Council. The Association researches into the biology and ecology of freshwaters together with the associated chemical and physical processes. Research together with specific or general advice is available particularly on the following:

- general biology and ecophysiology of aquatic plants of rivers and lakes
- weed control, improvement of traditional and innovative techniques
- seasonal hydraulic resistance of plants of flowing waters

- investigation, data interpretation and design for problem aquatic areas

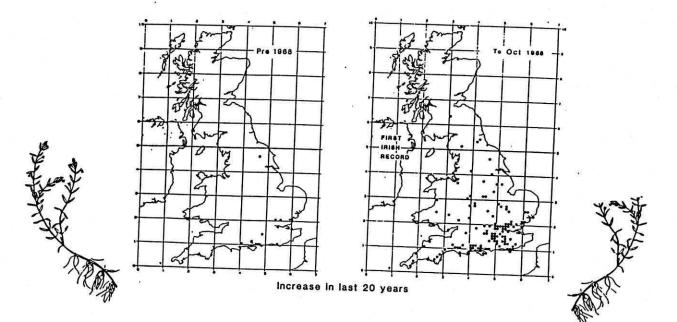
Please contact

F.H. DAWSON PhD CBiol Freshwater Biological Association, River Laboratory, East Stoke, Wareham, Dorset, BH20 6BB.

No.2 CRASSULA WATCH Nov. 1988

60 MORE SITES THIS YEAR CRASSULA <u>HELMSII</u> (Tillaea recurva)

has now invaded 200 sites/areas doubling rate for NEW sites - two years



The aggressive alien aquatic continues to expand its distribution to sites both in its existing areas and to new sites in Britain. Sites so far investigated (see inside) suggest that this plant's occurrence at sites adjacent to those at which it was initially recorded have been overlooked. A record for one site was subsequently found to have eight different independent

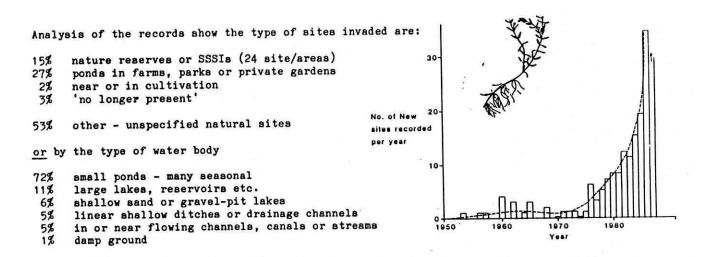
THANK YOU TO ALL THOSE WHO HAVE SENT RECORDS

1

Updates will be sent to all those participating.

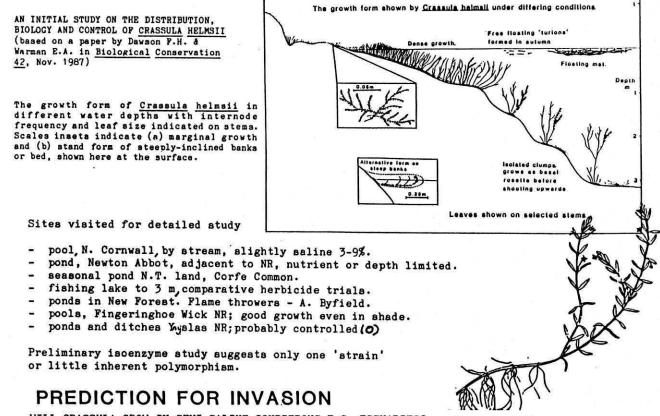
F.H. DAWSON Freshwater Biological Association, River Laboratory, East Stoke, Wareham, Dorset Tel. 0929 462314 or Fax 0929 462180 (Postage etc. refunded if requested)





IS THERE ANY EVIDENCE THAT CRASSULA WILL BECOME LESS AGGRESSIVE AND FORM PART OF THE NATIVE FLORA?

The answer so far seems to be generally NO. At sites at which this regression was thought to have occurred Crassula helmsii has again rapidly re-established its dominance.



WILL CRASSULA GROW IN SEMI-SALINE CONDITIONS E.G. ESTUARIES?

-

Preliminary tests indicate that the growth of stems of <u>Crassula</u> decreases with increasing salinity. Growth ceases at salinities of about <u>half seawater</u> but this plant can survive at higher concentrations when supported by its dead stems or on other plants. <u>Crassula</u> may also survive periodic inundation by seawater such as occurs at spring tides.

SOME ATTEMPTS AT THE CONTROL

OF THE ALIEN AQUATIC CRASSULA HELMSII

Fence x2 area

to contain released

and floating shoots

Pond margin

-USE OF FLAME THROWER

- inefficient, laborious and expensive
- HERBICIDE TRIALS

Tank Trials with Approved aquatic herbicides Field Trials

Chemical	Terrestrial	Marg	Inal	Aquatic			; U. partial contr Application time - months
	bracken	mone	- dl -	tree	aub -	Algae	J FMAMJJASOND
	dock	col	cot	floating	merged		
lerbicides							230
asulam	×						* * * *
2,4-D amine		x	×				****
dalapon		×					* * * * * *
lichlobenil					6		* * * 7
liquat				O	00	(\mathbf{x})	**********
· · alginate				0	X	C	**********
lyphosate	*	×			0		
erbutryne			ٹ	×	x	ً	* * *
hemical						199	
hydrogen per	oxide		(x)	(x)	(x)	.(x) -	

Stand of

Crassula heimsii

PRELIMINARY GUIDELINES

Small areas, < 20m²

- use shade material, 6-10 weeks Medium areas, 20-1000m²

- fence with fine mesh and treat with approved aquatic herbicide in autumn or spring

OR shade

Large areas, >1000m²

or 25% of water body - reduce Crassula bulk and

compost on-site

- treat emergent and submerged growth with Approved aquatic herbicides

reintroduce previous flora from less

affected part of water body

THE FUTURE

- 1. Guidelines for control ready next summer
- 2. Study sites continue to be monitored. Native sites to be studied in Australia (FHD, under Winston Churchill Travelling Fellowship 1988/89)
- 3. New records, status of existing sites, success of control techniques and advice, will continue to be collected or coordinated New records and site status always wanted. Should sales of <u>C. helmsli</u> (Tillaea recurva) be banned?



Methodology (a) Tank trials of submerged/emergent stands with all Approved herbicides

(b) Field trials of best herbicide over wide geographic and habitat range

(c) coordinate other attempts, synthesise results. produce guidelines

(d) maintain records assess expansion rate. identify potentially new habitats

All areas must be monitored quarterly for up to 5 years.

Control may need to be repeated up to 3 times

Herbicide control aspects are funded by The Nature Conservancy Council

Crassula helmsii is in tissueculture in Florida - 'to say (this plant) grows like a weed is a gross understatement'

THE ALIEN AQUATIC CRASSULA HELMSII CONTINUES TO EXPAND ITS DISTRIBUTION IN BRITAIN

Further occurrences of C. helmail (T. Kirk) Cockayne continue to be recorded and the total number has now reached c. 140 sites (late 1987) with 14 nature reserves affected to a lesser (0-10 metres square) or greater extent (12 site occurrences up to 400 metres square). The spread of the plant within sites appears to be greatly variable and has caused widely differing degrees of concern. The previous suggestion that extreme measures of control should be considered, i.e. the use of herbicides in nature reserves, continues to be discussed and selective trials have begun; formal recommendations for the best control technique may soon be available following the probability that trials will be financially supported by NCC. Meanwhile the mechanisms of its spread and the effects on the suppression of native flora and fauna, particularly amphibians, continue to be recorded.

Botanical Society of British Isles (BSBI) News Sept. 1988 No. 49 p. 43

SOME ATTEMPTS AT THE CONTROL OF THE ALIEN AQUATIC

CRASSULA HELMSII (T. KIRK) COCKAYNE

Various attempts to control <u>C. helmsii</u> have been studied but as even more occurrences (currently 200, November 1988, with a doubling rate of every two years) have been recorded, a specific study on control by herbicides has been initiated. Initial tank and autumn field trials of all available Approved aquatic herbicides have shown the particular resistance of emergent stands with only glyphosate producing any noticeable degree of control. The growth of submerged stands were however rapidly suppressed using diquat and diquat-alginate although buds on separated shoots started to regrow over subsequent weeks before finally dying, whereas treatment with dichlobenil required 1-2 months to become effective. The commercial chemical hydrogen peroxide was also tested at 20 and 100 g m^{-3} because the absence of toxic or long-term residues made it suitable for nature reserves; growth was unfortunately only suppressed temporarily. Field observations on other techniques such as shading material (successful) and flame throwers (laborious, expensive, and not effective), were studied and some preliminary guidelines for control of sites with differing degrees of dominance by this plant have been produced.

> Presented at the Annual Exhibition of BSBI 26th November 1988

This PLANT'S INITIAL OCCURRENCE CAN EASILY BE OVERLOOKED but it rapidly produces dense monospecific turfs over 10-100's m^2 . These suppress existing flora as the plant begins to dominate larger aquatic areas both above and below water. Any further records of suppression of flora or the possible effects on fauna especially frogs, toads or dragonflies or damselflies, would be most welcome.

The Freshwater Biological Association is a grant aided institute in the Terrestrial & Freshwater Directorate of the Natural Environment Research Council. The Association researches into the biology and ecology of freshwaters together with the associated chemical and physical processes. Research together with specific or general advice is available particularly on the following:

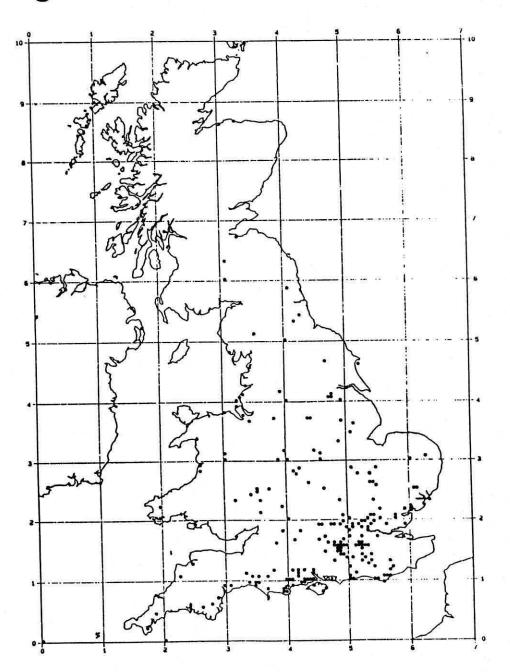
- general biology and ecophysiology of aquatic plants of rivers and lakes weed control, improvement of traditional and innovative techniques
- seasonal hydraulic resistance of plants of flowing waters

investigation, data interpretation and design for problem aquatic areas

Please contact

F.H. DAWSON PhD CBiol Freshwater Biological Association, River Laboratory, East Stoke, Wareham, Dorset, BH2O 6BB

No3 CRASSULA WATCH Nov 1990 270 sites now recorded for Crassula helmsii in Britain doubling rate for NEW sites 2 – 3 years



Australian Study Shows – Britain is in the Middle of the plant's Environmental Range

THE SPREAD OF CRASSULA HELMSII (KIRK) COCKAYNE IN BRITAIN

Davson F.H. (submitted) The apread of *Crassula helmsii* (Kirk) Cockayne in Britain. (Based on a paper given to Industrial Ecology Group BES on the biology and control of invasive plants, University of Cardiff, 20-21 September 1990)

1. Crassula helasii, an amphibious squatic plant, has invaded c270 natural sites (mid-1990) and invasion of c 1000 sites are predicted by 2000 AD.

 Preliminary morphological and isoenzyme examination indicates that this likely to be only a single strain in Britain.

3. The present distribution based mainly upon information from vice-county recorders indicates that the spread of the plant has been less from natural factors of animals than from mans activities. There have been deliberate introductions although passive distribution with other water plants, recreational and masociated activities particularly fishing and fish transfer and reintroduction of amphibians and reptiles sees to be common, albeit nearly unconfirmable, modes of spread.

4. The predicted rate of invasion is made difficult by several factors including the initial lack of information for identification, confusion with another cosmon water plant, followed by an increase in initial interest for new vice county records followed by a decline and subsequently awareness of the problem stimulated further interest.

5. The growth form and morphology of the plant in its various habitats and its competitive mechanisms together with an analysis of the type of vater bodies invaded, are discussed together with a prediction that the majority of temporary and permanent ponds and probably together with drainage channels and some streams in Britain and Northern Europe will be rapidly invaded.

NERC Institute of Freshwater Ecology River Laboratory, East Stoke, Wareham, Dorset, BH20 6BB Tel. 0929-462314, Fax. 0929-462180

Table 1. Occurrence of *Crassula helasii* in sites in Britain by (a) type of water body and (b) adjacent land use for sites, in the years to mid 1988 (190 sites) and to mid 1990 (270 sites)

Percentage occurrence

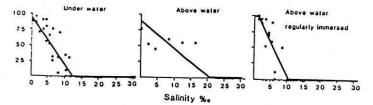
Public

(a) Occurrence by unter body

(a) Occurrence by water body	aid '88	mid '90	Access
small ponds (30% temporary or drying) tanks	⁷⁰]	62] ·	variable restricted
shallow gravel sand or clay lakes	6	7	variable
large lakes or reservoirs	11	9	open/closed
Linear watercourses near static	5	10 +	open
Linear watercourses, flowing for on bank	a) 5	4	open
dasp ground, sarsh	1	2	variable
in cultivation	2	2	closed
(b) Occurrence by adjacent land use	Percentage	occurrence	Public
	mid '88	mid '90	Access
Nature reserves, SSSIs, etc	15	16	restricted
Natural or semi natural areas	155		open
		10	

Natural or seal natural areas	100		open
Common land (& woodland)		12	open
Parks, estates, country houses, monts	128	16	restricted
Agricultural land		21	restricted
Private gardens		12	closed
Industrial, extraction of gravel, clay		11	closed
Reservoirs, large tanks		6	closed
Fish & ornssental ponds		4	variable
in cultivation	2	2	closed

Salinity tolerance of shoots, eafter 15 days eafter 37 days

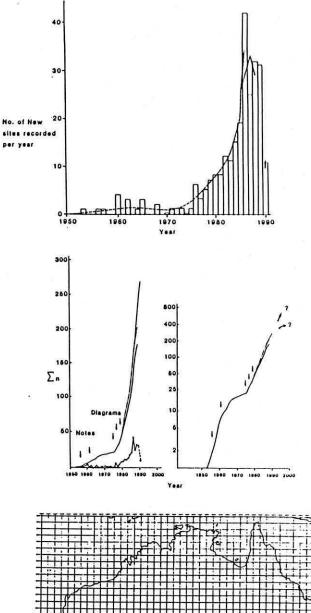


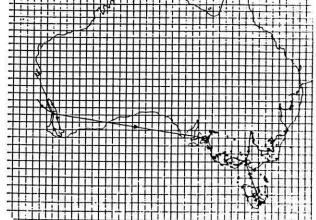
New records and site status always wanted.

Institute of Freshwater Ecology

of THANK YOU TO ALL THOSE WHO HAVE SENT RECORDS or Updates will be sent to all those participating.

atural Environment Research Council (Postage etc. refunded if requested)





The distribution and natural habitat of Crassula helmsii in Australia

Summary from Dawson F.H. (1989) Natural habitat and population control mechanism of *Crassula helmsii* (Australian Swamp Stonecrop) in Australia. Report to the Winston Churchill Memorial Trust, 33 pp.

The distribution of this plant in Australia has been confirmed as extending from the east of South Australia to the West coast, from near the south of Tasmania to a little further north in New South Wales than previously considered but not into Queensland. The distribution records for the plant in Western Australia has not been satisfactorily explained although it could have been accidentally introduced from the eastern coast as indicated by its ability to spread by seed or fragment by its distribution around saline estuaries and by experiments on the saline tolerance of its stems.

The plant has a simple basic form but still shows a variety of leaf form which vary in proportion from narrow to broad with blunt to tapering tips, and in flower colour with at least one red flowered form in contrast to the normal white. The plant size and habit varies with its environment but under optimum conditions ariel stems with support of the vegetation may be up to 0.4 m high.

The plant can grow in a variety of habitats from intermittent or drying streams and ditches, to lake margins from underwater to several meters above the water level in particular circumstances. It can tolerate reasonable degrees of interferences such as trampling by cattle, erratic river flows but not saline or hypersaline conditions unless it can become established in freshwater conditions and grow above levels of saline inundation. It is able to colonize areas rapidly e.g. following fire but does not seem to be able to withstand competition from large plants such as reeds (e.g. the situation in Britain). There are distinct associations of plants which are often found at sites where it frequently, occurs. Its habitat requirements overlap with those of Myriophyllum pendunculatum in the cooler south, east and at higher altitudes, with another emergent species of Myriophyllum in the north and probably with its close relative Crassula natans in the west.

Analysis of habitats in which this plant is found suggests initially that it prefers to grow at water level but can tolerate varying water levels of many meters in moist conditions. It cannot tolerate high velocities but will develop in channels subject to such velocities during periods when the flow is slow. It will grow near but not in sea water in estuaries. It will grow at all altitudes up to C. 1500 m in Australia; the influence of frost or snow was not determined although the plant is known to have some resistance to frost. It will tolerate a variety of water qualities from those of low conductivity to those slightly saline with a range of nutrient levels but not if very polluted.

Although many populations of C. helmsii were examined for potential biological control agents i.e. animals or micro-organisms none were actually found and indeed the main limit to growth in Australia seemed to be drying. It was reported verbally that a looper caterpillar was seen sitting upon plants in South Australia and this is being investigated. The tentative conclusion to the wide spread invasion of British wetland sites is that these sites offer near optimum environmental conditions for Crassula helmsii growth on a near continuous basis with little cessation or die back, and continued presence throughout the winter Australian sites reach the optimum condition but some do exist and closely resemble those sites colonized in Britain. Further careful examination of the data from specific areas remains to be undertaken when the area of origin of the British strain of Crassula helmsii has been resolved.

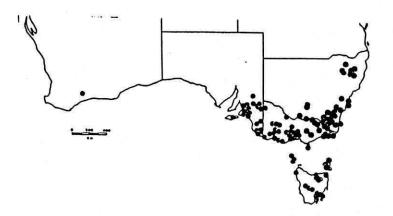


Figure 1. The distribution of <u>Crassula helmsii</u> (from Toelkan 1981)



106

lesearch Council

Proposal to The Essex Naturalists' Trust Limited 28.6.1988

Proposal for testing the efficacy of aquatic herbicides in the control of the alien aquatic *Crassula helmsii* - Australian Swamp Stonecrop in Fingeringhoe Nature Reserve

Following the recent rapid invasion by this alien aquatic of the aquatic areas of several nature reserves, there has been a consequential loss of native flora through overgrowth by its dense swards. The Freshwater Biological Association has been commissioned by the Nature Conservancy Council to investigate its control by approved aquatic herbicides and to produce guidelines for their use. A variety of sites both geographic and morphometric, are required for tests in view of the catholic nature of the growth of this plant (see Dawson & Warman 1987, Biological Conservation 42, 247-272). The trout pond area of the lake represents both the easternmost site in the U.K. and one with a dense but unrooted and floating overgrowth of this plant; there are in addition considerable underwater stands of this plant distributed throughout the lake.

Subsequent to tank trials at the River Laboratory, it is proposed to undertake comparative field trials in the trout pond area of the lake in the reserve. These trials will be conducted in accordance with good practice as set out in the current guidelines (MAFF B2078, copy with the Warden). Thus the aquatic herbicides below would be applied in duplicate during August to strips of 4 m in width and from the margins towards the middle of the pond; strips will be separated by buffer zones.

2,4-D Amine	-	a selective herbicide for dicotyledonous plants
Diquat		a non-selective contact herbicide
diquat alginate	•	as above but in a gelatinous formulation allowing
		attachment underwater
glyphosate	-	a broad spectrum herbicide

In addition a test with a commercial chemical, hydrogen peroxide, previously shown to be effective in certain conditions, would be undertaken; the particular importance of this chemical is the absence of toxic or accumulating breakdown products.

Assessments will be made 2-3 weeks, 2-3 months and during the spring following herbicide application. Subsequently, next spring it is proposed (funding permitted) to apply in a similar way the following herbicides: Dichlobenil - a broad spectrum herbicide absorbed mainly through the

roots and acting upon growing tips

Terbutryne - a broad spectrum herbicide The use of a shading material will also be demonstrated to show its role in the control of this plant in small areas of the lake; this will be primarily undertaken in response to local interest.

These field trials are undertaken firstly to determine the effectiveness of approved herbicides in a range of field conditions before, secondly, undertaking joint programmes aimed at eradicating this plant from particular aquatic areas. During this second stage the consequences of removal and the need for replanting or the effects of recolonisation and the role of the seed bank in restoring natural flora will be considered in more detail.

