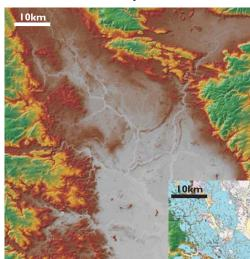
## The digital approach to understanding the Quaternary evolution of the Vale of York, UK

Anthony Cooper, Jon Ford, Simon Price, Mike Hall, Helen Burke and Holger Kessler. British Geological Survey, Kingsley Dunham Centre, Keyworth, Nottingham NG12 5GG

Location of study area with DEM outlined in red.

0km

## **Datasets and intepretation**




DEM for the Vale of York, shaded relief © NERC; NEXTMap Britain elevation data from Intermap Technologies



Field mapping and augering to map the superficial deposits in the Vale of York, UK.

25mL5km



geology dataset, many parts recently resurveyed; Devensian glacial till shown in medium blue, moraines in green, sand and gravel in pink, glacial lake deposits in pale and medium brown, alluvium and blown sand in yellow.



Detailed GSI3D borehole


interpretation and 3D model for the area around

York with York Moraine in

blue, sand and gravel in pink, glacial lake deposits in orange, sands in pale brown and alluvium in yellow. red dots, the lines of the GSI3D sections are shown in white. The BGS Single Onshore Borehole Index is available on the internet at http://www.bgs.ac.uk/geoindex/ home.html

Localities of BGS boreholds shown as

The boreholes were used to constrain the mapping and to construct cross-sections and 3D models of the superficial deposits.



lce mo

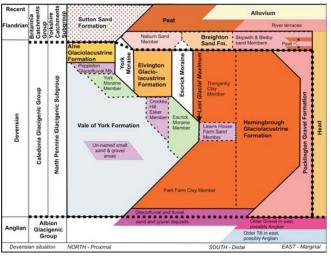
## resulted in several glacial lakes in front, between and behind the moraines. The lithostratigraphy of these superficial deposits is shown to the right and the geometrical relationships below right.

Introduction During the Devensian glaciation, the Vale of York was

glaciated with ice moving south-eastwards and ploughing into a large proglacial lake (Lake Humber) impounded by

North Sea ice blocking the Humber Gap. Laminated clays forming the Hemingbrough Glaciolacustrine Formation were deposited here. The ice then overrode the lake deposits forming a terminal moraine at Escrick which is now confirmed as the last glacial maximum limit (LGM).

The ice then wasted back forming another moraine complex at York, then others further to the north-west. Long-lived drainage routes in the ice resulted in linear esker belts and the impounding of proglacial meltwater

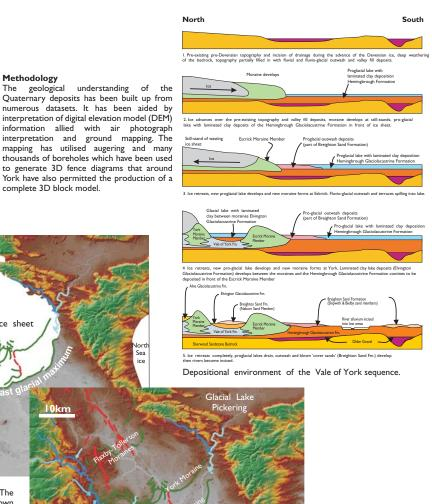


British Geological Survey

NATURAL ENVIRONMENT RESEARCH COUNCIL

/w.bgs.ac.uk

Lithostratigraphy of the Devensian glacial and pro-glacial deposits with their covering sequences in the Vale of York.



Interpretation of features (2). As the ice

Interpretation of features (2). As the ice margin retreated northwards several belts of moraine were left (green on map above) with glacial drainage forming eskers (red on map above). Three sequences of glacial lakes are preserved, in front of the Escrick Moraine (Hemingbrough Fm.), between the Escrick and York moraines (Elvington Fm.). Outwash deposits formed in the lakes are associated with some of the eskers.



Borehole cross-section interpretation of the area between York and Doncaster showing the Quaternary deposits of the Vale of York. More than 600 detailed boreholes were used to construct the sections using GSIED. This software utilises the digital elevation model, geological surface linework and borehole data to enable the geologist to construct regularly spaced intersecting fence diagrams. Mathematical interpolation between the nodes of the sections and the unit boundaries produces a solid model composed of stacked triangulated objects representing the geological units.

This work was undertaken for the Environment Agency who are thanked for permission to use the information.

© Crown copyright. All rights reserved Licence Number. 100017897 2007

## Conclusions

By combining 3D data from thousands of boreholes with detailed geological mapping and by utilising DEM interpretations we have a new understanding of the Quaternary geology of the Vale of York.

We conclude that the last glacial maximum (LGM) limit of the Devensian ice was at the Escrick Moraine. No evidence of glacial till deposits has been found in the proglacial lake deposits to the south. The survey has given new insight into the glacial and pro-glacial processes that affected this area during the Devensian glaciation.

For further information contact: Anthony Cooper, British Geological Survey, Keyworth, Nottingham, NG12 5GGTel: 0115 936 3100 e-mail:ahc@bgs.ac.uk Unless otherwise stated, BGS © NERC 2007. All rights reserved.