Gondwanide continental collision and the origin of Patagonia
R.J. Pankhurst <sup>1</sup> *, C.W. Rapela <sup>2</sup> , C.M. Fanning <sup>3</sup> , M. Márquez <sup>4</sup>
1. Visiting Research Associate, NERC Isotope Geosciences Laboratory, British Geological Survey,
Keyworth, Nottingham NG12 5GG, U.K.
2. Centro de Investigaciones Geológicas, CONICET-UNLP, Calle 1 No. 644, 1900 La Plata, Argentina
3. Research School of Earth Sciences, The Australian National University, Mills Road, Canberra, ACT 200,
Australia
4. Universidad Nacional de la Patagonia San Juan Bosco, Departamento de Geología, Kilómetro 4,
9000 Comodoro Rivadavia, Argentina.
*Corresponding author. Tel.: +44 115 9363263; fax.: +44 115 9363302.
E-Mail addresses: rjpt@nigl.nerc.ac.uk (R.J. Pankhurst), crapela@cig.museo.unlp.edu.ar (C.W. Rapela),
mark.fanning@anu.edu.au (C.M. Fanning), marcelo28marquez@yahoo.com (M. Márquez).

# 18 Abstract

19 A review of the post-Cambrian igneous, structural and metamorphic history of 20 Patagonia, largely revealed by a five-year programme of U–Pb zircon dating (32 samples), 21 geochemical and isotope analysis, results in a new Late Palaeozoic collision model as the 22 probable cause of the Gondwanide fold belts of South America and South Africa. 23 In the northeastern part of the North Patagonian Massif, Cambro-Ordovician metasediments with a Gondwana provenance are intruded by Mid Ordovician granites 24 25 analogous to those of the Famatinian arc of NW Argentina; this area is interpreted as 26 Gondwana continental crust at least from Devonian times, probably underlain by Neoproterozoic crystalline basement affected by both Pampean and Famatinian events, 27 with a Cambrian rifting episode previously identified in the basement of the Sierra de la 28 29 Ventana. In the Devonian (following collision of the Argentine Precordillera terrane to the 30 north), the site of magmatism jumped to the western and southwestern margins of the North Patagonian Massif, although as yet the tectonics of this magmatic event are poorly 31

constrained. This was followed by Early Carboniferous I-type granites representing a 32 33 subduction-related magmatic arc and mid-Carboniferous S-type granites representing 34 crustal anatexis. The disposition of these rocks implies that the North Patagonian Massif 35 was in the upper plate, with northeasterly subduction beneath Gondwana prior to the 36 collision of a southern landmass represented by the Deseado Massif and its probable 37 extension in southeastern Patagonia. This 'Deseado terrane' may have originally rifted off 38 from a similar position during the Cambrian episode. Intense metamorphism and granite emplacement in the upper plate continued into the Early Permian. Known aspects of Late 39 Palaeozoic sedimentation, metamorphism, and deformation in the Sierra de la Ventana and 40 41 adjacent Cape Fold Belt of South Africa are encompassed within this model. It is also 42 compatible with modern geophysical and palaeomagnetic data that do not support previous 43 hypotheses of southward-directed subduction and collision along the northern limit of 44 Patagonia. Subsequent Permian break-off of the subducted plate, perhaps with delamination of the lower part of the upper plate, allowed access of heat to the overlying 45 46 Gondwana margin and resulted in voluminous and widespread silicic plutonism and volcanism throughout Permian and into Triassic times. Thus the new model addresses and 47 48 attempts to explain three long-standing geological enigmas – the origin of the Gondwanide 49 fold belts, the origin of Patagonia, and the cause of widespread Permian silicic magmatism (Choiyoi province) in southern South America. Differing significantly from previous 50 models, it has new implications for the crustal structure, mineral resources, and the plant 51 52 and animal distribution in this part of Gondwana, since the southern landmass would have had an independent evolution throughout the Early Palaeozoic. 53

- 54
- 55

<sup>56</sup> *Keywords*: Patagonia; Gondwana; Sierras Australes; Cape fold belt; continental collision; U–Pb zircon.

58 1. Introduction

59 Patagonia, conventionally considered as the continental region south of the Rio Colorado (Fig. 1), has long been recognized as differing from the rest of South America in 60 61 terms of its topography, environment, flora, fauna and palaeontological record. The idea that it could have had a separate geological history (Keidel, 1925) was stimulated by the 62 63 recognition of terrane accretion processes in the early 1980s. Ramos (1984; 1986) proposed that an allochthonous (exotic) Patagonian terrane collided with cratonic South 64 65 America (supercontinental Gondwana) along the Río Colorado zone in Carboniferous 66 times. In his model, the suture (obscured by much younger sediments) formed by closure of a previously intervening ocean, due to southwest-dipping subduction beneath the North 67 68 Patagonian Massif. In more recent reviews of the tectonic evolution of Patagonia, Ramos 69 (2002, 2004) has modified this idea to include a prior Early Palaeozoic collision within the 70 Deseado Massif, also thought to result from southward-direct subduction, prior to Late 71 Palaeozoic collision of the combined landmass so formed with cratonic South America, as 72 before. In partial support of these models, Devonian-Carboniferous penetrative 73 deformation, southward-verging folds and southward-directed thrusting of supracrustal 74 rocks of the northeastern North Patagonian Massif was described by Chernikoff and 75 Caminos (1996) and elaborated in a detailed structural study by von Gosen (2003), who argued for Permian rather than Carboniferous crustal shortening, and possibly a 76 77 northeastward-directed accretionary process.

78

#### FIGURE 1 ABOUT HERE

However, geophysical data (Chernikoff and Zappettini, 2004; Kostadinoff et al.,
2005) fails to reveal any significant crustal discontinuity beneath the Río Colorado basin,
and the physiographical boundary of Patagonia has been moved south to the line of the
Huincul fault, which in its eastern part follows the Río Negro. Nevertheless, Kostadinoff et

al. (2005) interpret gravimetric anomalies as indicating a basement of probable Early
Palaeozoic age extending yet farther to the south.

85 Moreover, plate subduction and collision should result in a recognized pattern of 86 related magmatism, metamorphism and crustal melting. The original allochthonous Patagonia hypothesis suffered a set-back when it was shown that supposedly 87 88 Carboniferous granites in the North Patagonian Massif were in fact Permian to Triassic in 89 age (Pankhurst et al., 1992). All existing collision models lack supporting magmatic evidence for the postulated subduction and collision phases (i.e., subduction- and collision-90 91 related granite belts, and related metamorphism, of the right age and in the right 92 relationship to the plate model).

93 We present the results of extensive study over the past six years of the ages and 94 geochemistry of igneous and metamorphic rocks that form the pre-Mesozoic basement in 95 Patagonia, and the provenance of some pre-Permian metasedimentary rocks. It must be emphasized that these outcrops are very small (often only a few hundred metres in plan) 96 97 and sparsely distributed, due to the later extensive covering of Jurassic volcanic rocks, Cretaceous-Quaternary sedimentary basins, and Tertiary basaltic lavas. Nevertheless, the 98 99 results, when combined with existing constraints, suggest that the North Patagonian Massif 100 was already part of Gondwana in Ordovician times. In contrast, southern Patagonia seems 101 to have belonged to an allochthonous entity that collided with the North Patagonian Massif 102 in mid-Carboniferous times as a result of *north-easterly* ocean-floor subduction. The 103 implications and consequences of this model are reviewed, especially in relation the role of 104 continental collision in the formation of the Gondwana fold belts of South America, Africa 105 and West Antarctica, as well as the distribution of Early Palaeozoic faunal provinces.

106

#### 107 2. Analytical methods

108 Throughout this programme, we have dated the crystallization ages of zircon in 109 igneous and metamorphic rocks by U-Pb geochronology using SHRIMP (Sensitive High-110 Resolution Ion Microprobe) technology at The Australian National University, Canberra 111 (Williams, 1998). The relevant data, together with precise sample localities, are presented 112 as a Supplementary Appendix to this paper, and are summarised on a sketch map of 113 northern Patagonian (Fig. 2). In addition to dating metamorphic events by analysis of 114 metamorphic overgrowths, where possible, the detrital zircons in metasedimentary rocks have been dated to provide information on provenance of the protoliths. We have also 115 116 undertaken whole-rock geochemistry (Table 1) and Sr-Nd isotope analysis (Table 2) in an 117 attempt to constrain the tectonic environment of magmatism.

## 118 FIGURE 2 ABOUT HERE

119 A parallel study using conventional U–Pb zircon dating has been published recently 120 by Varela et al. (2005), in which earlier Rb–Sr and K–Ar are also reviewed (some of which 121 must now be regarded as of dubious reliability in terms of crystallization age but, as 122 pointed out by these authors, more probably relate to cooling and/or metamorphic effects). 123 As indicated by Varela et al. (2005), the main events in the evolution of Patagonia are of 124 Palaeozoic age, and metasedimentary rock units that can be ascribed to the latest 125 Precambrian are mainly restricted to the northeastern North Patagonian Massif. In view of the wide time-span covered by the Palaeozoic evolution of Patagonia, it is 126 127 convenient to present the new results and discuss them for each of the tectonic various stages that we now recognise. The time-scale used is that of Gradstein et al. (2004) 128

129 **3. Cambrian rifting** 

The oldest stable area of continental basement in southern South America is the
2000–2200 Ma Río de la Plata craton (Santos et al., 2003). The Palaeozoic sedimentary

sequence of Sierra de la Ventana (also known as the Sierras Australes de Buenos Aires) 132 133 crops out south of the proven extent of the craton, and rests on younger (Neoproterozoic) 134 crystalline basement with crustal anatectic granite at  $607 \pm 5$  Ma and I-/A-type granites at 135  $531 \pm 4$  and  $524 \pm 5$  Ma (Rapela et al., 2003). These igneous events correspond to the 136 Brasiliano/Pampean orogenic cycles of South America farther north, and may now be 137 thought of in terms of the final assembly of Gondwana (Veevers, 2005). The culminating phase of igneous activity here is represented by Late Cambrian (~510 Ma) peralkaline 138 139 rhyolites that were derived from lithospheric mantle, and may be interpreted as recording 140 extensional tectonics related to rifting of this part of the Gondwana margin. Rapela et al. 141 (2003) suggested that this rifting episode resulted in the separation of a continental 142 fragment but could not specifically identify it within the present-day Pacific margin of 143 West Antarctica, which is a collage of small crustal blocks (see Rapela et. al., 2003, figure 144 7). However, other authors agree that a Late Cambrian passive margin was established at 145 the southern edge of Gondwana (as elsewhere, with reference to present-day geographical 146 coordinates) along the span of the subsequent Gondwanide fold belt, e.g., Curtis (2001). 147 Dalziel (1997) suggested that the rifted away portion was a large plateau area attached to 148 Laurentia and that this subsequently collided much farther to the north in the Ordovician, 149 leaving behind a fragment represented by the Argentine Precordillera.

150

## 4. Ordovician magmatism

In northwest Argentina, the Early Cambrian Pampean orogenic belt lies to the west of the Rio de La Plata craton, and was partially overprinted by the Early to Mid Ordovician Famatinian magmatic arc (Pankhurst et al., 1998, 2000), with intensive deformation in the Late Ordovician. The Famatinian belt has been considered as a continental marginal arc related to subduction during the approach and collision of the Precordillera terrane.

156 However, recent geochronological and structural analysis suggests that Mesoproterozoic

'Grenvillian' rocks exposed in the Western Sierras Pampeanas may have become part of
autochthonous Gondwana much earlier, being accreted to the Río de la Plata craton during
the Pampean event (Escayola et al., 2005; Mulcahy et al. 2005; Rapela et al. 2005a). Such
a continental basement, thinned during the Late Cambrian rifting, seems a likely candidate
for the crust underlying the Sierra de la Ventana and, perhaps, the northwestern part of the
North Patagonian Massif (see below).

## 163 FIGURE 3 ABOUT HERE

164 Previous geochronological evidence has been advanced for extension of the Famatinian magmatic belt southeastwards through La Pampa province, as far as 165 166 Chadileuvú just north of the Río Colorado and on to the Arroyo Salado area (Fig. 1) in the 167 eastern part North Patagonian Massif (Tickyj et al., 1999; Varela et al., 1998). Our data 168 confirm these results and establish the precise contemporaneity of magmatism in these 169 areas, yielding indistinguishable Early Ordovician U–Pb SHRIMP ages of  $474 \pm 6$  Ma and 170  $475 \pm 5$  Ma for a (locally) early granodiorite and a late granite from Pichi Mahuida (Fig. 171 3a),  $475 \pm 6$  and  $476 \pm 4$  Ma for two granite bodies from the Arroyo Salado area, and 476 172  $\pm$  6 Ma for granite at Sierra Grande 25km to the SW (Fig. 3b). Amphibolite-grade 173 metamorphism associated with the Famatinian event in the North Patagonian Massif is 174 recorded in quartzo-feldspathic gneiss from Mina Gonzalito (Fig. 4a), where new zircon growth during amphibolite-grade metamorphism is dated at  $472 \pm 5$  Ma (Pankhurst et al., 175 176 2001, recalculated).

177 FIGURE 4 ABOUT HERE

These Ordovician granites of the North Patagonian Massif do not show signs of the deformation characteristic of the contemporaneous Famatinian granites of northwest Argentina, but since the latter is thought to be a direct result of the collision of the Precordillera terrane, this would not be expected along the entire length of the magmatic

belt, and there is no evidence for terrane collision at this time in the Patagonia region.

Geochemical and isotopic data (Tables 1, 2) show that these are equivalent to the igneous intrusions in the main part of the Famatinian belt, which are almost entirely intermediate to silicic, metaluminous, with evolved initial <sup>87</sup>Sr/<sup>86</sup>Sr ratios (0.707-0.710) and εNdt values (-2 to -6). It is possible that the magmatism throughout the belt was initiated by postcollisional lower crustal melting following the Pampean event, modified only in the northern areas by further collisional compression.

#### 189

#### 9 **5. Pre-Carboniferous sedimentation**

190 The country rocks of these granites in northeastern Patagonia consists of fine-grained 191 meta-sandstones - the El Jagüelito and Nahuel Niyeu formations (see Fig. 2). González et 192 al. (2002) argue for Cambrian deposition of the former on the basis of its relationship to 193 the granites and its trace fossil content. Detrital zircons from the El Jaguelito Formation 194 (Fig. 4a) have a youngest age peak at ~535 Ma consistent with this assignment: although 195 this is strictly constraint on the maximum possible age, the dominance of this peak 196 suggests erosion from a nearby active arc and in such cases it is commonly observed that 197 the youngest detrital zircons effectively date deposition. That for the Nahuel Niyeu 198 Formation is slightly younger at ~515 Ma (both have a very few grains with even younger 199 ages that probably reflect partial Pb-loss during Ordovician granite emplacement or 200 deformation). The older provenance of both samples is typically Gondwanan with ages of 201 550–750 Ma (Pampean and Brasiliano) and ~1000–1200 Ma ('Grenvillian'), as well as a 202 small component of older ages, including some at ~2200 Ma. These patterns could relate 203 to major provenance from the areas immediately to the north in Early to Mid Cambrian 204 times, including the Río de la Plata craton (there is a very minor input of 2200-1900 Ma 205 zircons), whereas the 'Grenvillian' component is consistent with a local basement similar 206 to the Western Sierras Pampeanas as suggested above. The zircon cores from the Mina

Gonzalito gneiss are similar, most notably in having their main provenance at 535–540 Ma (Fig. 4a), also suggesting Early Cambrian deposition and generation of the gneiss from the sandstone protolith by Famatinian-age metamorphism. Thus the metapelitic rocks of the northeastern North Patagonian Massif appear to have been originally deposited as sediments on a continental shelf at the southern margin of Gondwana.

212 Following intrusion of the Ordovician granites, the Sierra Grande sandstone-213 ironstone formation was deposited in Silurian or Early Devonian times (Limarino et al., 214 1999), one of the very few such deposits known after the Precambrian era. Its probable depositional environment was a quiescent platform on a stable passive margin, with no 215 216 volcanic input (Spalletti, 1993). The invertebrate marine fauna is of Malvinokaffric type, 217 similar to that found in the Falkland Islands. Palaeomagnetic data from this formation are 218 consistent with Permian folding, but a prior pole position consistent with stable Gondwana 219 was used to argue against it being part of a far-travelled exotic Patagonian terrane (Rapalini, 1998). A sample of ferruginous sandstone from just outside the Sierra Grande 220 221 mine has a complex detrital zircon pattern (Fig. 4a) containing all the provenance elements 222 seen in the El Jagüelito and Nahuel Niyeu formations, as well as a youngest peak at ~500 223 Ma. This suggests sediment derivation from the same source areas to the north, but after 224 the eruption of the Late Cambrian rhyolites associated with rifting. One discordant grain 225 has an apparent age of 470 Ma, but the general absence of Ordovician zircons suggests that 226 the Famatinian granites were not exposed in the Silurian/Early Devonian source areas. 227 Thus one interpretation of the NE North Patagonian Massif is that it is underlain by basement rocks that were already part of the Gondwana continent by Cambrian times, 228 perhaps thinned during the Late Cambrian rifting event, and affected by Famatinian 229 230 plutonism in the Early Ordovician, then becoming a largely passive margin until post-Early 231 Devonian times. Its essential integrity with the Gondwana margin in the Early Palaeozoic

is consistent with the observation of Kostadinoff et al. (2005) that crustal magnetic

signatures are continuous across the Huincul fault zone.

#### **6. Devonian magmatism**

## 235 FIGURE 5 ABOUT HERE

After the Ordovician, active magmatism reappeared at the western margin of the 236 North Patagonian Massif. Varela et al. (2005) have reported conventional <sup>238</sup>U-<sup>206</sup>Pb 237 zircon ages of  $419 \pm 27$  Ma (MSWD = 43) and  $390.0 \pm 4.8$  Ma (MSWD = 9) for tonalites 238 239 near San Martin de los Andes (Fig. 2), and of  $348 \pm 11$  Ma (MSWD= 63, possibly Carboniferous – see below) and  $386.6 \pm 5.4$  Ma (MSWD= 9.3) for deformed leucogranites 240 241 cutting schists about 50 km farther to the southwest. They ascribed these to a period of 242 Devonian magmatism and migmatization associated with the Chanic orogenic event 243 identified in the areas north of Patagonia (San Rafael, Precordillera and Sierras Pampeanas (Sims et al., 1998)). We have confirmed and refined the age of this magmatism in NW 244 Patagonia with U–Pb zircon SHRIMP ages of  $401 \pm 3$  Ma for the San Martin tonalite (Fig. 245 5a) and  $395 \pm 4$  Ma for an undeformed granite at Lago Lolog about 10 km farther north 246 247 (Fig. 5b). Figure 5a also illustrates ages of  $371 \pm 4$  Ma for megacrystic granite near Gastre in the southwestern North Patagonian Massif and  $394 \pm 4$  (recalculated from Pankhurst et 248 249 al., 2001) for a similar megacrystic granite at Colán Conhue 300 km southeast of Bariloche (Fig. 2) which, as suggested by Varela et al. (2005), may represent further extension of this 250 251 belt. At this stage, the lack of geochemical data for this suite precludes assignment of the 252 tectonic environment of the magmatism for the porphyritic granites, but the San Martin 253 tonalite and Lago Lolog granite have initial ENdt values of about -4 and Sm-Nd model 254 ages of ~1400 Ma (in part recalculated from Varela et al., 2005, see Table 2), consistent 255 with a Mesoproterozoic crustal component. If this belt, at least in its northwestern part, 256 represents a subduction-related arc in the west at this time, it further reinforces the

argument above that most of the North Patagonian Massif was autochthonous to

Gondwana during the Early Palaeozoic. The jump in the magmatic arc position across the North Patagonian Massif after mid-Ordovician times is presumably related in some way to the change of the regional tectonic scheme following collision of the Precordillera to the north.

262

# 7. Carboniferous subduction

## 263 FIGURE 6 ABOUT HERE

264 I-type granitoids of Carboniferous to Permian age form the core of the Coastal 265 Cordillera of Chile from 33° to 38°S where they are seen in the Cordillera de Nahuelbuta 266 (Fig. 1). Southeasterly extension of this belt and its metamorphosed envelope has been 267 suggested, as far as the Piedra Santa complex near the northwestern boundary of the North Patagonian Massif (Franzese, 1995), but no supporting geochronology or geochemistry are 268 269 available and until now it could not be traced any further. However, our results 270 demonstrate the existence of a 120 km-long belt of Early Carboniferous I-type 271 granodiorites in the eastern North Patagonian Massif, along the Cordón del Serrucho, 272 between San Carlos de Bariloche and El Maitén (41° to 42°15'S) (Fig. 2). Two samples 273 yield well-defined Early Carboniferous (~Visean) crystallization ages of  $323 \pm 3$  and  $330 \pm$ 274 4 Ma; a sample of the El Platero tonalite in the Río Chico, about 50 km to the southeast, gave a comparable age of  $329 \pm 4$  Ma (Fig. 6a). A two-point conventional  $^{238}U^{-206}Pb$ 275 276 zircon age of  $321 \pm 2$  Ma has been independently reported for a sample from the same locality as MOS-043 (Varela et al., 2005). All three samples analysed, which are 277 278 representative of continuous outcrop, are foliated metaluminous hornblende-biotite 279 granitoids with low abundances of lithophile trace elements, rare earth element (REE) 280 patterns typical of Andinotype calc-alkaline arc rocks, positive  $\varepsilon$ Ndt values (+0.1 to +2.8), and low initial <sup>87</sup>Sr/<sup>86</sup>Sr (0.7034–0.7046) indicating a long-term light-REE depleted source 281

such as the upper mantle (Table 1). Other authors have previously suggested Carboniferous
magmatism in the western areas of the North Patagonian Massif, but mostly on the basis of
imprecise Rb–Sr whole-rock errorchrons or K–Ar geochronological data (see Varela et al.

285 2005 for a summary).

TABLES 1 and 2 ABOUT HERE

#### 287 8. Carboniferous collision-related magmatism

Two previously undated granite bodies in the southwestern North Patagonian Massif 288 289 have yielded mid-Carboniferous (Serpuhkovian/Bashkirian) crystallization ages:  $314 \pm 2$ 290 Ma from Paso del Sapo and  $318 \pm 2$  Ma from Sierra de Pichiñanes (Figs 2, 6b). These are 291 both peraluminous S-type garnet-bearing leucogranites with high SiO<sub>2</sub> contents, strongly 292 depleted heavy-REE patterns, high K<sub>2</sub>O/Na<sub>2</sub>O ratios, unradiogenic ENdt values (-5.0 to -6.0 on four samples) and relatively high initial <sup>87</sup>Sr/<sup>86</sup>Sr (0.7078–0.7098) indicative of 293 294 generation by upper crustal melting (Table 2). They have multistage Sm–Nd model ages of 295 ~1500 Ma that could represent the age of their deep crustal source region. 296 These results show that in the southwestern part of the North Patagonian Massif a 297 short-lived episode of subduction was followed by crustal anatexis during the mid-298 Carboniferous. The Cordón del Serrucho runs approximately N–S (Fig. 2), but the 299 equivalence of the El Platero tonalite suggests that the arc was orientated more NW-SE, 300 and the S-type granites occur somewhat to the northeast of this trend line. Although the 301 wider distribution of I- and S-type granites in Patagonia is not clear, and the lack of 302 outcrops may unfortunately prevent further elucidation, both are typically emplaced in the 303 overriding plate above the subduction zone before and during plate collision, respectively 304 and their disposition thus strongly suggests subduction of an oceanic plate from the 305 southwest.

#### 306 9. Deformation and metamorphism

307 The folded Lower Palaeozoic sequences of Sierra de la Ventana, the Cape region of 308 South Africa, the Falkland Islands (in their pre-Jurassic position off the eastern Cape) and 309 the Ellsworth Mountains of West Antarctica, consist of predominantly continental shelf 310 deposits, commencing in the mid-Cambrian, with prominent Devonian quartzite horizons, 311 and with Early Carboniferous diamictites often interpreted as of glacial origin. In the Sierra 312 de la Ventana, deformation includes intense penetrative folding and cleavage and 313 subsequent large-scale folding about approximately E–W axes, together top-to-the-314 southwest thrusting. Prior assumptions of a Late Permian age for deformation in both the 315 Sierra de la Ventana and the Cape fold belt has been dependant on older publications of K-316 Ar data on illite and muscovite, together with the observation that the Permian strata at the 317 top of the sequences have been deformed. However, there is notably less intense 318 deformation in the Permian shales and sandstones at the top of the sequence, which were remagnetized within the fold and thrust belt, compared with the Lower Permian part of the 319 320 sequence, which records stronger pre-folding magnetization northeastwards towards the 321 foreland (Tomezzoli, 2001). Schematic cross-sections drawn by von Gosen et al. (1991) 322 also illustrate the more intense thrust deformation in the Curamalal and Ventana groups 323 below the level of an Early Permian unconformity. This was explained by proximity to the 324 inferred collision zone, but could alternatively indicate that deformation began before this 325 time but continued through the deposition of the Permian-to-Triassic Pillahuinco Group. 326 The general context of deformation is compressive, although in the Cape Fold Belt dextral transpression is important. If resulting from a continental collision to the south of this belt, 327 328 the main collision must have occurred in mid-Carboniferous times, as originally postulated by Ramos (1984; 1986), with less intense deformation continuing into the Permian. The 329 330 timing of deformation of the Palaeozoic sedimentary series in the Cape Fold Belt, Falkland

331 Islands and Ellsworth Mountains is mostly considered to be Permian in age, but this is also

332 largely based on K-Ar dating of secondary mica in folded rocks, which can only be

333 regarded as a minimum. Deformation certainly affects the Permian strata, but there is no

time constraint on when it began.

335 FIGURE 7 ABOUT HERE

336 Intense deformation following southward thrusting of the metasedimentary 337 basement in the northwest part of the North Patagonian Massif has been ascribed to the 338 Permian (von Gosen, 2003). However, the main constraint for the timing of deformation 339 here is the age of the Navarrette granodiorite which post-dates the thrust tectonics but was affected by a late stage of NW–SE compression. We present a U–Pb zircon age of  $281 \pm 3$ 340 341 Ma (15 points, MSWD= 2.3) which falls well within the Early Permian (Artinskian) and 342 requires thrust tectonics to have been completed prior to this time (Fig. 7a). In the same 343 area, Basei et al. (2002) have reported a conventional U–Pb zircon age of  $300 \pm 6$  Ma for 344 the Tardugno deformed granite, interpreted by von Gosen (2003) as a maximum age for 345 thrust tectonics.

346 Carboniferous (?) tectono-metamorphism occurred in the southern and western parts 347 of the North Patagonian Massif. Greenschist to lower amphibolite facies metamorphism 348 was attained during peak deformation, forming extensive mylonite and ultramylonite 349 ductile shear zones (Llambías et al., 2002 and references therein). As noted above, the 350 igneous rocks of the Cordon del Serrucho are strongly foliated, and are associated with 351 sheared and mylonitic schists (García-Sansegundo et al., 2005). A sample of amphibolite-352 grade paragneiss from south of El Maitén has zircon with metamorphic overgrowths 353 recording events at 330, 340 and 365 Ma, and zircon cores with a major provenance at 440 354 Ma (Fig. 4b); it probably represents continental marginal sediments into which the Carboniferous arc was emplaced. Medium-pressure, garnet-bearing metapelitic schists, 355

356 gneisses and migmatites of the Cushamen Formation at Río Chico (López de Luchi and 357 Cerredo, 1997), of which this is probably an equivalent, are intruded by leucogranites with K-Ar muscovite ages of ~280 Ma and have been proposed as higher-grade derivatives of 358 359 low-grade schistose rocks at Esquel (Fig. 2) (Duhart et al., 2002). Other possibly pre-360 Permian gneisses and migmatites are found at Río Collon Cura, where Varela et al. (2005) 361 recorded a U–Pb age of  $348 \pm 11$  Ma, see above, and at La Potranca, south of the Río 362 Chubut, where altered orthopyroxene-garnet granulites host the S-type granite POT-316 363  $(289 \pm 2 \text{ Ma}, \text{Fig. 7c}).$ 

364 In contrast, the Tepuel basin in central-east Patagonia (Fig. 2, c. 43.5°S, 70.5°W) has 365 a lower section of highly deformed but low-grade Early to mid-Carboniferous 366 metasediments, dominated by diamictites and siliciclastic rocks for which glacial, epiglacial and marine environments are documented (Limarino et al., 1999). The upper 367 section, located in the western sector of the basin, is also folded and comprises a deltaic 368 369 sequence of conglomerates, sandstones and pelites carrying abundant Early Permian flora, 370 and also includes also restricted levels with marine invertebrates (our unpublished U–Pb 371 detrital zircon data are consistent with derivation predominantly from areas containing 372 Silurian igneous rocks, such as the Deseado Massif).

373 **10. Permian magmatism** 

Permian (and Triassic) I-type magmatism is known from the La Esperanza area in the northern part of the North Patagonian Massif on the basis of Rb–Sr whole-rock dating (Pankhurst et al., 1992; Rapela et al., 1996), and recently from the western North Patagonian Massif, where Varela et al. (2005) obtained  ${}^{238}U{-}^{206}Pb$  zircon ages of  $272 \pm 2$ to  $286 \pm 13$  Ma (albeit mostly with MSWD values of 18 to 76 that must cast some doubt on the accuracy of their error estimates).

380 Our U–Pb SHRIMP results show that Early Permian granites are very extensive, in both time and space, occurring across the entire width of the massif (Figs 2, 7a). The oldest 381 382 confirmed Permian intrusions, some of which show evidence of deformation, include the 383 'Tunnel tonalite' at Rio Chico ( $295 \pm 2$  Ma, dated at  $286 \pm 13$  Ma, MSWD= 39 by Varela 384 et al. (2005)), the Laguna del Toro granodiorite near Gastre (294  $\pm$  3 Ma, previously dated 385 as Carboniferous by Rapela et al., 1992), a weathered two-mica granite from Piedra de 386 Aguila ( $290 \pm 3$  Ma), and leucogranite associated with migmatite at La Potranca, south of 387 the Río Chubut (289  $\pm$  2 Ma). These may well have been generated during continued 388 deformation. They are closely followed by the Navarrette granite ( $281 \pm 3$  Ma), and a 389 muscovite migmatite west of Mamil Choique ( $281 \pm 2$  Ma). Many of these rocks, for 390 which disparate age estimates have been previously published, belong to what has been 391 denominated the Mamil Choique or Río Chico complex, once supposedly Precambrian 392 crystalline basement. Unlike the Carboniferous I-type granitoids, these characteristically 393 contain zircon inherited from the older continental crust of Gondwana, as discrete grains or 394 cores of polyphase crystals. We have not made a systematic study of the inherited 395 components, but they typically have ages of ~320 Ma, ~460 Ma, 500-650 Ma and ~1000 396 Ma, representing the younger part of the Gondwana spectrum, with pre-Carboniferous 397 components essentially the same as in the Cambrian metasediments of the northeastern 398 North Patagonian Massif (Fig. 7a).

We have re-dated samples of the granites and associated volcanic rocks from La
Esperanza in the northern North Patagonian Massif using the U–Pb SHRIMP zircon
method (Fig. 7b). As is frequently observed, the U–Pb ages are slightly older, but
consistent with the previously published Rb–Sr ages, with a total range of 246–275 Ma.
Finally, An isolated outcrop of Permian granitoid from the southeastern North Patagonian

Massif, the Boca de la Zanja granodiorite from near Dolavon (Fig. 2), gave  $257 \pm 2$  Ma.

404

The younger age range for these rocks (mostly Mid to Late Permian) than for the western
and southern outcrops, suggest a northwesterly progression of magmatism during the
Permian.

408 The composition of these Permian granitoids is quite variable (Figs 8, 9), including 409 rocks of both metaluminous I-type and peraluminous S-type affinities (60–78% SiO<sub>2</sub>), and 410  $\epsilon$ Ndt values range from -2 (Navarrette) to -6 (Mamil Choique), and even to -10 (for the 411 Donosa granite, La Esperanza, not dated in this study, but bracketed by the Prieto and 412 Calvo granites according to field relationships), equivalent to source model ages 1200-1900 Ma. Their initial <sup>87</sup>Sr/<sup>86</sup>Sr ratios range from 0.7036 to 0.7119. Trends in the Sr-Nd 413 414 isotope diagram (Fig. 9) are distinct from that exhibited by the Ordovician granitoids and 415 the Carboniferous S-type granites; whereas the latter show a shallow trend to higher initial <sup>87</sup>Sr/<sup>86</sup>Sr ratios, which is characteristic of upper crustal involvement, the Permian data 416 417 encompass a steeper decrease in ENdt values, especially in the Mid to Late Permian 418 granites of La Esperanza, that is indicative of lower crustal components. The Permian 419 intrusions thus appear to represent a major hybrid magmatic episode involving melting 420 throughout the crustal section.

#### 421

## FIGURES 8 and 9 ABOUT HERE

422 The North Patagonian Massif is thus a major site of Permian granitoid magmatism in 423 southwest Gondwana. Emplacement began in earliest Permian times (c. 295 Ma), gradually 424 moved towards the northwest during the Mid Permian, and reached a climax after the main 425 deformation of the Sierra de la Ventana fold and thrust belt. We attribute the more 426 voluminous and widespread nature of this magmatism to major access of heat to the crust 427 following break-off of the subducted slab after a continental collision that was initiated in 428 Carboniferous times. In principle it extends as far north as the rhyolite volcanism of Lihue Calel in La Pampa province and Lopez Lecube syenite ( $258 \pm 2$  Ma, Fig. 7) near the Sierra 429

de la Ventana (Fig. 1), where the alkaline character of the magmatism reflects its intraplate 430 431 position, and continued into the Triassic (Rapela et al., 1996). These granites can be 432 identified as the most important source so far recognised for the provenance of Permo-433 Triassic detritus in Late Palaeozoic sedimentary rocks along this part of the Pacific margin 434 of Gondwana (Hervé et al., 2003).

435

## 11. Discussion: a new tectonic model

The latest information on the history of magmatism, including all new data obtained 436 437 in this study, has been integrated with the sedimentary and tectonic record of the region 438 extending from the Gondwana margin of the Sierra Ventana to southernmost Patagonia in 439 Fig. 10. In the remainder of this section we develop our interpretation of these data in 440 terms of the separate Early Palaeozoic evolution of southern Patagonia, largely represented 441 by the Deseado Massif, and its collision with Gondwana in the mid-Carboniferous.

#### FIGURE 10 ABOUT HERE 442

443 Du Toit (1937) was among the first to apply the idea of continental drift to global 444 tectonics. He recognized the essential continuity of stratigraphy and deformation in the 445 Early Palaeozoic fold belts of Sierra de la Ventana in South America and the Cape region 446 of South Africa, defining his 'Samfrau Geosyncline'. Prior to the dispersion of Gondwana 447 as separate continental fragments, these belts would have been contiguous and collinear, and presumably extended to the Early Palaeozoic sequences of the Falkland Islands and the 448 449 Ellsworth Mountains of West Antarctica. They share, at least in part, semi-continuous 450 sedimentation from Mid-Cambrian to Permian, and have several remarkable common 451 features. With the arrival of plate tectonic theory, modern explanations of these sequences 452 and their 'Gondwanide' deformation were sought, falling into two groups: those in which 453 folding was ascribed to compression in a back-arc situation over a distant north-dipping 454 subduction zone (Lock, 1980; Dalziel and Grunow, 1992; Trouw and de Wit 1999, Dalziel

et al., 2000), and those invoking continent–continent collision (Winter, 1984; Ramos,

456 1984; 1986). Cawood (2005) has proposed that this deformation represents the final stage 457 of a long-lived 'Terra Australis orogen', that began in the Neoproterozoic, was developed 458 along the entire Gondwana margin of South America, East Antarctica, and southeast 459 Australia, and that was primarily accretional in nature, although this would allow for the 460 accretion of small continental terrane fragment in certain places and at various times. Since 461 the Cape Fold Belt faces the South Atlantic ocean, there is no remaining evidence of any 462 possible colliding continental mass, but the landmass of Patagonia lies to the south of the Sierra de la Ventana. 463

464 In Figure 11, we have attempted to demonstrate a genetic connection between the 465 evidence presented above for Carboniferous-Early Permian collision in Patagonia with the 466 deformation of the Gondwanide fold belts. Continental plate reconstruction of the SW 467 margin of pre-Mesozoic Gondwana is complicated by major changes during break-up in Jurassic and Cretaceous times. These include rotation and translation of fragments such as 468 469 the Falkland Plateau (Taylor and Shaw, 1989) and southern Patagonia (Vizán et al., 2005), 470 movements on major dextral fault zones (Rapela and Pankhurst, 1992; Jacques, 2003), 471 opening of the San Jorge and Magellanes sedimentary basins during the Cretaceous 472 (Macdonald et al., 2003; Spalletti and Franzese, in press), growth of the westernmost areas by accretion of smaller terranes (Forsythe and Mpodozis, 1979), and crustal extension 473 474 during the emplacement of granitic batholiths (Rapela et al., 2005b). Nevertheless, most 475 recent models, e.g., Ghidella et al. (2002), concur with respect to placing the Deseado 476 Massif much closer to the southern tip of South Africa and the northern tip of the Antarctic Peninsula outboard of southernmost Patagonia. These factors have been incorporated as far 477 478 as possible into the schematic of Fig. 11.

479 FIGURE 11 ABOUT HERE

480 We suggest that the geological data summarised in this paper for the tectonic 481 evolution Patagonia can be best explained by mid-Carboniferous collision on the southwest 482 side of the North Patagonian Massif, resulting from ocean closure by subduction towards 483 the northeast beneath an autochthonous Gondwana that included at least the greater part of 484 the North Patagonian Massif. The only possible colliding crustal block is southern 485 Patagonia, where the main exposure of Palaeozoic basement is the Deseado Massif (Fig. 486 11), which has a history of Neoproterozoic sedimentation and metamorphism followed by 487 Silurian and Devonian granite magmatism (Pankhurst et al., 2003). The strongest doubt about such a collision being the main cause of deformation of the Gondwana fold belts is 488 489 the relatively small size of the exposed massif, but its subsurface extension to the southeast 490 is suggested by geophysical data showing the presence of an offshore basement high, the 491 Rio Chico-Dungeness Arch (Biddle et al., 1986). Even in the most recent model of 492 accretionary rather collisional orogeny (Cawood, 2005), Patagonia is recognised as differing in nature from other accreted areas of the Gondwana margin, being classified as a 493 494 'peri-Gondwana continental assemblage'. Moreover, other continental basement areas in 495 the West Antarctic collage could have been involved at this stage, viz. the Antarctic 496 Peninsula, where the west coast shows evidence of Late Palaeozoic magmatic episodes 497 superimposed on older metasedimentary rocks (Millar et al., 2002). Ultimately, even if 498 overall plate kinematic readjustments Cawood (2005) were preferred in order to explain Gondwana-wide folding, our evidence and arguments would still suggest that southern 499 500 Patagonia, perhaps together with parts of West Antarctica, was continental crust to the 501 south of the major plate boundary, so that its annexation was nevertheless an essential 502 element in the Gondwana orogeny.

The suture zone would lie beneath the Mesozoic sediments of the San Jorge basin.
The occurrence of a pre-collisional subduction-related arc and of post-collisional anatectic

granites in the southwestern part of the North Patagonian Massif also indicate that this was 505 the upper plate and that ocean floor was subducted northeastwards beneath this active 506 507 margin. The southern continental block is thus presumed to have had a passive margin, on 508 which a foreland mid-Carboniferous–Early Permian basin represented by the Tepuel Group was formed before, during and after collision. Deformation was transmitted to the 509 510 Palaeozoic sedimentary sequences of the Sierra de la Ventana, Cape region of South 511 Africa, the Falkland Islands and the Ellsworth Mountains of West Antarctica as they were 512 forced up against the back-stop of the Río de La Plata and Kaapvaal cratons, and continued into Mid Permian times. These relationships are illustrated in the schematic cross-sections 513 514 of Fig. 12.

#### 515

#### FIGURE 12 ABOUT HERE

516 It is apparent that the colliding block could have consisted largely of continental 517 crust that rifted off from the Gondwana margin in Cambrian times, and that was formerly 518 part of the Neoproterozoic precursor of Gondwana – in tectonic terms it could be described 519 as parautochthonous rather than allochthonous. This would be consistent with the 520 occurrence of Cambrian magmatism similar to that of the Sierra de la Ventana in both the 521 Cape fold belt basement and beneath the Jurassic volcanic cover of Tierra del Fuego 522 (Söllner et al., 2000; Pankhurst et al., 2003). Separation may not have been very great 523 during the Cambrian–Carboniferous interval, which would explain the very short period of 524 subduction (no more than 20 m.y.) preceding collision.

Large-scale crustal melting as a result of slab break-off was also the mechanism invoked by Mpodozis and Kay (1990) to explain the Permian Choiyoi magmatism, which resulted in voluminous rhyolitic volcanic rocks and granites in the Frontal Cordillera and the San Rafael Massif, central western Argentina, 28-35° S. These extensive volcanic sequences unconformably overlie marine and continental Carboniferous and Early Permian

deposits (Caminos and Azcuy, 1996). Mpodozis and Kay (1990) postulated collision of an 530 531 unidentified exotic terrane in the west ('Terrane-X'), immediately prior to slab break-off. 532 Geological evidence for this has never been established, although there is some evidence 533 here also for Mid Carboniferous subduction-related magmatism, e.g., the Tabaquito pluton (Llambías and Sato, 1995) which is affected by pre-Permian fragile deformation. We 534 535 suggest that an alternative to the Terrane-X hypothesis would be propagation of a 536 progressive rupture in the slab ('slap tear-off') initially induced by the relatively small-537 scale Patagonian collision proposed in this paper. Detailed chronology of the magmatism of the Choiyoi volcanism that could provide support for this idea has yet to be carried out, 538 539 but we note that the time-lag between the postulated collision at about 320 Ma and the start 540 of Permian magmatism is comparable to that of 20-30 m.y. observed in the Himalaya after 541 collision between India and Asia (Kohn and Parkinson, 2002).

542

#### 12. Consequences of the new model

543 If the southern continental block represented by the Deseado Massif (etc.) was 544 separated from SW Gondwana from Cambrian until Carboniferous times it could be 545 expected to have a different early/mid Palaeozoic crustal history and basement evolution. 546 There are already some notable distinctions (Pankhurst et al., 2003, and Fig. 10): i.e., it 547 lacks Ordovician magmatism (although it was close to a source of Ordovician granite boulders by Permian times) and instead was the site of emplacement of Silurian S-type 548 549 granites, which are also apparent in the detrital zircons of the Tepuel basin (our 550 unpublished data).

It is quite possible that Cambrian rifting south of the North Patagonian Massif occurred along a pre-existing structural weakness, and thus the deep crustal structure of Patagonia south of the San Jorge basin could differ in age and origin from that to the north beneath the North Patagonian Massif. The recent discovery of Au mineralization

associated with crust-derived Jurassic rhyolites in the Deseado Massif has not so far been 555 556 repeated in similar rhyolites that cover the North Patagonian Massif, possibly as a result of 557 its different deep geological composition. The flora and fauna developed during the 558 Palaeozoic could also have followed significantly different evolutionary paths, depending on the geographical and climatic separation of the two continental areas. The Silurian-559 560 Devonian fauna of Sierra Grande in northwestern Patagonia is of Malvinokaffric type, 561 similar to that in South Africa, the Falkland Islands and Sierra de la Ventana (Müller, 562 1964; Turner, 1980, Manceñido and Damborenea, 1984), which would be easily explained if this were part if the Gondwana margin at this time. 563 564 We conclude that mid-Carboniferous collision between continental areas represented 565 by the Deseado and North Patagonian massifs was probably responsible for initial 566 deformation of the Gondwanide fold belts, the effects of which lasted until the Mid 567 Permian. Early Permian slab-break-off resulted in voluminous granite magmatism. Further tests for this model could come from examination of the few remaining unstudied pre-568 569 Mesozoic rocks, from deep seismic evidence for the nature of the deep crust of beneath

570 the San Jorge basin, and further evaluation of the consequences of the model indicated

571 above.

## 572 Acknowledgements.

573 This research was started while RJP was employed by British Antarctic Survey. The major

574 part of the fieldwork and analytical programme was carried out with funding from

575 CONICET, Argentina (CONICET PIP 02082 ; ANCyT PICT 07-10735) to CWR, and a

576 Leverhulme Emeritus Fellowship (2002–2004) and NERC Small Research Grant (2004–

577 2007) to RJP. Among the numerous colleagues who have assisted in developing these

578 ideas, we especially acknowledge the help given by L.A. Spalletti and R.A. Livermore.

579 This paper is registered as NERC Isotope Geosciences Laboratory Publication No. 723.

# **References**

581	Basei, M.A.S., Varela, R., Sato, A.M., Siga Jr., O., Llambías, E.J., 2002. Geocronología
582	sobre rocas del Complejo Yaminué, Macizo Norpatagónico, Río Negro, Argentina.
583	In: Cingolani, C.A., Cabaleri, N., Linares. E., López de Luchi, M.G., Ostera, H.A.,
584	Panarello, H.O. (Eds.), XV Congreso Geológico Argentino, CD-ROM, Article 152,
585	6рр.
586	Biddle, K.T., Uliana, M.A., Mitchum, R.M. Jr., Fitzgerald, M.G., Wright, R.C., 1986. The
587	stratigraphical and structural evolution of the central and eastern Magallanes Basin,
588	southern South America. In: Allen, P.A., Homewood, P. (Eds.), Foreland Basins.
589	International Association of Sedimentology, Special Publications 8, 41-61.
590	Caminos, R., Azcuy, C., 1996. Fases diastróficas neopaleozoicas. In: Archangelsky, S.
591	(Ed.), El Sistema Pérmico en la República Argentina y en la República Oriental del
592	Uruguay. Academia Nacional de Ciencias, Córdoba, Argentina (ISSN 0325-2051),
593	pp. 255-265.
594	Cawood, P.A., 2005. Terra Australis orogen: Rodinia breakup and development of the
595	Pacific and Iapetus margins of Gondwana during the Neoproterozoic and Paleozoic.
596	Earth-Science Reviews, 69, 249-279.
597	Chernikoff, C.J., Caminos, R., 1996. Estructura y relaciones estratigráficas de la
598	Formación Nahuel Niyeu, Macizo Norpatagónico oriental, Provincia de Río Negro.
599	Revista de la Asociación Geológica Argentina 51, 201-212.
600	Chernikoff, C.J., Zappettini, E.O., 2004. Geophysical evidence for terrane boundaries in
601	South-Central Argentina. Gondwana Research 7, 1105-1116.
602	Curtis, M.L., 2001. Tectonic history of the Ellsworth Mountains, West Antarctica:
603	reconciling a Gondwana enigma. Geological Society of America Bulletin 113, 939-
604	958.

- Dalziel, I.W.D., 1997. Overview. Neoproterozoic–Paleozoic geography and tectonics:
  review, hypothesis, environmental speculation. Geological Society of America
  Bulletin, 109, 16-42.
- Dalziel, I.W.D., Grunow, A.M., 1992. Late Gondwanide tectonic rotations within
  Gondwanaland. Tectonics 11, 603-606.
- 610 Dalziel, I.W.D., Lawver, L.A., Murphy, J.B., 2000. Plumes, orogenesis, and

611 supercontinental fragmentation. Earth Planet. Science Letters 178, 1-11.

- du Toit, A.L., 1937. Our Wandering Continents. An hypothesis of continental drift. Oliver
- and Boyd, Edinburgh, 366 pp.
- Duhart, P., Haller, M., Hervé, F., 2002. Diamictitas como parte del protolito de las
- 615 metamorfitas de la Formación Cushamen en Río Chico, provincias de Río Negro y
- 616 Chubut, Argentina. In: Cabaleri N., Cingolani, C.A., Linares, E., López de Luchi,
- 617 M.G., Ostera, H.A., Panarello, H.O. (Eds.), Actas del XV Congreso Geológico

618 Argentino, El Calafate, CD-ROM, Article 194, 5pp.

- 619 Escayola, M., Pimentel, M., Armstrong, R.A., 2005. A Neoproterozoic back-arc basin:
- 620 SHRIMP U–Pb and Sm–Nd isotopic evidence from the Eastern Pampean Ranges,
- 621 Argentina. In: Pankhurst, R.J., Veiga, G.D. (Eds.), Gondwana 12: Geological and
- Biological Heritage of Gondwana, Abstracts, Academia Nacional de Ciencias,
- 623 Córdoba, Argentina, p.147.
- 624 Forsythe, R.D., Mpodozis, C., 1979. El archipiélago Madre de Dios, Patagonia Occidental,
- 625 Magallanes: rasgos generales de la estratigrafía y estructura del basamento pre-
- 626 Jurásico Superior. Revista Geológica de Chile 7, 13-29.
- 627 Franzese, J.R., 1995. El complejo Piedra Santa (Neuquén), Argentina): parte de un
- 628 cinturón metamórfico neopaleozoico del Gondwana suroccidental. Revista Geológica
- 629 de Chile 22, 193-202.

630	García-Sansegundo, J., Farias, P., Giacosa, R. E., Gallastegui, G., Heredia, N., 2005.
631	Structure of the North Patagonian Gondwanan basement in the Bariloche-Río
632	Chico-Pilcaniyeu area. In: Pankhurst, R.J., Veiga, G.D. (Eds.), Gondwana 12:
633	Geological and Biological Heritage of Gondwana, Abstracts, Academia Nacional de
634	Ciencias, Córdoba, Argentina, p. 165.
635	Ghidella, M.E., Yañez, G., LeBreque, J.L., 2002. Revised tectonic implications for the
636	magnetic anomalies of the western Weddell Sea. Tectonophysics 347, 65-86.
637	González. P.D., Poiré, P.G., Varela, R., 2002. Hallazgo de trazas fósiles en la Formación
638	El Jagüelito y su relación con la edad de las metasedimentitas, Macizo
639	Nordpatagónico Oriental, provincia de Río Negro. Revista de la Asociación
640	Geológica Argentina 57, 35-44.
641	Gradstein, F., Ogg, J., Smith, A., 2004. A Geologic Time Scale 2004. Cambridge
642	University Press, Cambridge, U.K., 589 pp.
643	Hervé, F., Fanning, C.M., Pankhurst, R.J., 2003. Detrital Zircon Age Patterns and
644	Provenance of the metamorphic complexes of Southern Chile. Journal of South
645	American Earth Sciences 16, 107-123.
646	Jacques, J.M., 2003. A tectonostratigraphic synthesis of the sub-Andean basins; inferences
647	on the position of South American intraplate accommodation zones and their control
648	on South Atlantic opening. Journal of the Geological Society, London 160, 703-717.
649	Keidel, J., 1925. Sobre el desarollo paleogeográfico del las grandes geológicos de la
650	Argentina. Sociedad Argentina de Estudios Geológicos GAEA, Anales 4, 251-312.
651	Kohn, M.J., Parkinson, C.D., 2002. Petrologic case for Eocene slab beak-off during the
652	Indo-Asian collision. Geology 30, 591-594.

653	Kostadinoff, J., Gregori, D.A., Raniolo, A., 2005. Configuración geofísica-geológica del
654	sector norte de la provincia de Río Negro. Revista de la Asociación Geológica
655	Argentina 60, 368-376.
656	Limarino, C.O., Massabie, A., Rosello, E., López Gamundi, O., Page, R., Jalfin, G., 1999.
657	El Paleozoico de Ventania, Patagonia e Islas Malvinas. In: Caminos, R. (Ed.),
658	Geología Argentina. Instituto de Geología y Recursos Minerales, Buenos Aires,
659	Anales 29, pp. 319-347.
660	Llambías, E.J., Sato, A.M., 1995. El batolito de Colangüil: transición entre orogénesis y
661	anorogénesis. Revista de la Asociación Geológica Argentina 50, 111-131.
662	Llambías, E.J., Varela, R., Basei, M., Sato, A.M., 2002. Deformación y metamorfismo
663	Neopaleozoico en Yaminué, Macizo Norpatagónico (40° 50´S, 67° 40´W): su
664	relación con la Fase Orogénica San Rafael y el arco de las Gondwánides. In: Cabaleri
665	N., Cingolani, C.A., Linares, E., López de Luchi, M.G., Ostera, H.A., Panarello,
666	H.O. (Eds.), Actas del XV Congreso Geológico Argentino, El Calafate, CD-ROM,
667	Article 153, 6pp.
668	Lock, B.E., 1980. Flat-plate subduction of the Cape Fold Belt of South Africa. Geology 8,
669	35-39.
670	López de Luchi, M.G., Cerredo, M.E., 1997. Paleozoic basement of the southwestern
671	corner of the North Patagonian Massif: an overview. VIII Congreso Geológico
672	Chileno, Antofagasta, Actas 3, 1674-1678.
673	Ludwig. K.R., 1999. Isoplot/Ex, a geochronological toolkit for Microsoft Excel. Berkeley
674	Geochronological Center Special Publication No. 1, version 2.31, 2455 Ridge Road,
675	Berkeley, CA 94709.

Ludwig, K.R., 2000. SQUID 1.00. A user's manual. Berkeley Geochronological Center
Special Publication, 2455 Ridge Road, Berkeley, CA 94709.

- 678 Macdonald, D., Gomez-Perez, I., Franzese, J., Spalletti, L., Lawver, L., Gahagan, L.,
- Dalziel, I., Thomas, C., Trewin, N., Hole, M., Paton, D., 2003. Mesozoic break-up of
- 680 SW Gondwana: implications for regional hydrocarbon potential of the southern
- 681 South Atlantic. Marine Petroleum Geology 20, 287-308.
- 682 Manceñido, M., Damborenea, S., 1984. Megafauna de invertebrados paleozóicos y
- 683 mesozóicos. In: Ramos, V. (Ed.), Geología y Recursos Naturales de la Provincia de
- Río Negro, IX Congreso Geológico Argentino, Bariloche, Relatorio, Asociación
  Geológica Argentina, Buenos Aires, pp. 413-466.
- 686 Millar, I.L., Pankhurst, R.J., Fanning, C.M., 2002. Basement Chronology of the Antarctic
- 687 Peninsula: recurrent magmatism and anatexis in the Palaeozoic Gondwana Margin.
- Journal of the Geological Society, London 159, 145-157.
- Mpodozis, C., Kay, S.M., 1990. Provincias magmáticas acidas y evolución tectónica de
  Gondwana: Andes Chilenos (28-31°S). Revista Geológica de Chile 17, 153-180.
- 691 Mulcahy, S.R., Roeske, S.M., McClelland, W.C., Ellis, J.R., Nomade, S., Vujovich, G.,
- 692 2005. Timing and nature of forearc deformation and trenchward migration of the
- 693 Famatina arc during accretion of the Precordillera terrane. In: Pankhurst, R.J., Veiga,
- 694 G.D. (Eds.), Gondwana 12: Geological and Biological Heritage of Gondwana,
- 695 Abstracts, Academia Nacional de Ciencias, Córdoba, Argentina, p. 262.
- 696 Müller, H. von, 1964. Zur Altersfrage der eisenerzlagerstätte Sierra Grande, Río Negro in
- Nordpatagonien Aufgrund Neuer Fossilfunde. Solderd. Geol. Rundschau, Stuttgart,
  54, 715-732.
- Pankhurst, R.J., Rapela, C.W., Caminos, R., Llambías, E.J., Párica, C., 1992. A revised age
  for the granites of the central Somuncura batholith, North Patagonian Massif. Journal
  of South American Earth Sciences 5, 321-325.

702	Pankhurst, R.J., Rapela, C.W., Saavedra, J., Baldo, E., Dahlquist, J., Pascua, I., Fanning,
703	C. M., 1998. The Famatinian magmatic arc in the southern Sierras Pampeanas. In:
704	Pankhurst, R. J., Rapela, C.W. (Eds.), The Proto-Andean Margin of Gondwana.
705	Special Publication of the Geological Society, London 142, 343-367.
706	Pankhurst, R.J., Rapela, C.W., Fanning, C.M., 2000. Age and origin of coeval TTG, I- and
707	S-type granites in the Famatinian belt of NW Argentina. Transactions of the Royal
708	Society of Edinburgh: Earth Sciences 91, 151-168.
709	Pankhurst, R.J., Rapela, C.W., Fanning, C.M., 2001. The Mina Gonzalito gneiss: Early
710	Ordovician metamorphism in northern Patagonia. Third South American Symposium
711	of Isotope Geology, Pucón, Chile, 21-24 October 2001, CD-ROM,
712	SERNAGEOMIN, Santiago, pp. 604-607.
713	Pankhurst, R.J., Rapela, C.W., Loske, W.P., Fanning, C.M., Márquez, M., 2003.
714	Chronological study of the pre-Permian basement rocks of southern Patagonia.
715	Journal of South American Earth Sciences 16, 27-44.
716	Ramos, V.A., 1984. Patagonia: ¿un continente paleozoica a la deriva? IX Congreso
717	Geológico Argentino, San Carlos de Bariloche, Actas 2, pp. 311-325.
718	Ramos, V.A., 1986. Discussion of "Tectonostratigraphy, as applied to analysis of South
719	African Phanerozoic basins" by H. de la R. Winter. Transactions of the Geological
720	Society of South Africa 89, 427-429.
721	Ramos, V.A., 2002. Evolución Tectónica. In: Haller, M.J. (Ed.), Geología y Recursos
722	Naturales de Santa Cruz. XV Congreso Geológico Argentino, El Calafate, Relatorio,
723	Asociación Geológica Argentina, Buenos Aires, pp. 365-387.
724	Ramos, V., 2004. La plataforma Patagónica yu sus relaciones con la plataforma Brasileña.
725	In: Mantesso-Neto, V., Bartorelli, A., Carneiro, C.D.R., Brito-Neves, B.B. (Eds.),

Geologia do Continente Sul-Americano: Evolução da Obra de Fernando Flàvio 726 727 Marques de Almeida, Beca, São Paolo, Brazil, pp. 371-381. 728 Rapalini, A.E., 1998. Syntectonic magnetization of the mid-Palaeozoic Sierra Grande 729 Formation: Further constraints on the tectonic evolution of Patagonia. Journal of the Geological Society, London 155, 105-114. 730 731 Rapela, C.W., Pankhurst, R.J., 1992. The granites of northern Patagonia and the Gastre 732 Fault System in relation to the break-up of Gondwana. In: Storey, B.C., Alabaster, 733 T., Pankhurst, R.J. (Eds.), Magmatism and the Causes of Continental Break-up. 734 Special Publication of the Geological Society, London 68, 209-220. 735 Rapela, C.W., Pankhurst, R.J., Harrison, S.M., 1992. Triassic "Gondwana" granites of the 736 Gastre District, North Patagonian Massif. Transactions of the Royal Society of 737 Edinburgh: Earth Sciences 83, 291-304. 738 Rapela, C.W., Pankhurst, R.J., Llambías, E.J., Labudía, C., Artabe, A., 1996. "Gondwana" magmatism of Patagonia: Inner Cordilleran calc-alkaline batholiths and bimodal 739 740 volcanic province. Third International Symposium on Andean Geodynamics, St.-741 Malo, France, Résumés étendus, ORSTOM, Paris, pp.791-794. Rapela, C.W., Pankhurst, R.J., Fanning, C.M., Grecco, L.E., 2003. Basement evolution of 742 743 the Sierra de la Ventana Fold Belt: new evidence for Cambrian continental rifting 744 along the southern margin of Gondwana. Journal of the Geological Society, London 745 160, 613-628. 746 Rapela, C.W., Fanning, C.M., Pankhurst, R.J., 2005a. The Río de La Plata craton: the 747 search for its true extent. In: Pankhurst, R.J., Veiga, G.D. (Eds.), Gondwana 12: Geological and Biological Heritage of Gondwana, Abstracts, Academia Nacional de 748 749 Ciencias, Córdoba, Argentina, p. 308.

750	Rapela, C.W., Pankhurst, R.J., Fanning, C.M., Hervé, F., 2005b. Pacific subduction coeval
751	with the Karoo mantle plume: the Early Jurassic Subcordilleran belt of northwestern
752	Patagonia. In: Vaughan, A.P.M., Leat, P.T., Pankhurst, R.J. (Eds.), Terrane Processes
753	at the Margins of Gondwana. Special Publication of the Geological Society, London
754	246, 217-240.
755	Santos, J.O., Hartmann, L.A., Bossi, J., Campal, N., Schipilov, A., Piñeiro, McNaughton,
756	N.J., 2003. Duration of the Trans-Amazonian Cycle and its correlation within South
757	America based on U-Pb SHRIMP geochronology of the La Plata craton, Uruguay.
758	International Geology Review 45, 27-48.
759	Sims, J.P, Ireland, T.R., Camacho, A., Lyons, P., Pieters, P.E. Skirrow, R.G., Stuart-Smith,
760	P.G., Miró, R., 1998. U-Pb, Th-Pb and Ar-Ar geochronology from the southern
761	Sierras Pampeanas, Argentina: implications for the Palaeozoic tectonic evolution of
762	the western Gondwana margin. In: Pankhurst, R. J., Rapela, C.W. (Eds.), The Proto-
763	Andean Margin of Gondwana. Special Publication of the Geological Society,
764	London 142, 259-281.
765	Söllner, F., Miller, H., Hervé, M., 2000. An Early Cambrian granodiorite age from the pre-
766	Andean basement of Tierra del Fuego (Chile): the missing link between South
767	America and Antarctica? Journal of South American Earth Sciences 13, 163-177.
768	Spalletti, L.A., 1993. An iron-bearing wave dominated siliciclastic shelf: facies analysis
769	and paleogeographic implications (Silurian-Lower Devonian Sierra Grande
770	Formation, southern Argentina). Geological Journal 28, 137-148.
771	Spalletti, L.A., Franzese, J., in press. Mesozoic palaeogeography and palaeoenvironmental
772	evolution of Patagonia (southern South America). In: Gasparini, Z., Coria, R.A.,
773	Salgado, L. (Eds.), Patagonian Mesozoic Reptiles. Indiana University Press.

- Taylor, G.K., Shaw, J., 1989. The Falkland Islands: new palaeomagnetic data and their
  origin as a displaced terrane from southern Africa. American Geophysical Union,
  Geophysical Monograph 50, 59-72.
- 777 Tickyj, H., Llambías, E. J., Sato, A.M., 1999. El basamento cristalino de la region sur-
- oriental de la provincial de La Pampa: extension austral del orógeno famatiniano de
- Sierras Pampeanas. XIV Congreso Geológico Argentino, Salta, Actas 1, 160-163.
- 780 Tomezzoli, R.N., 2001. Further palaeomagnetic results from the Sierras Australes fold and
- thrust belt, Argentina. Geophysical Journal International 147, 356-366.
- Trouw, R.A.J., de Wit, M.J., 1999. Relation between the Gondwanide orogen and
- contemporaneous intracratonic deformation. Journal of African Earth Sciences 28,
  203-213.
- Turner, J.C.M., 1980. Islas Malvinas. In: Segundo Simposio de Geología Regional
  Argentina, Academia Nacional de Ciencias, Córdoba, Argentina, pp. 1503-1527.
- 787 Varela, R., Basei, M.A.S., Sato, A., Siga Jr., O., Cingolani , C.A., Sato, K., 1998. Edades
- 788 isotópicas Rb/Sr y U/Pb en rocas de Mina Gonzalito y Arroyo Salado, macizo
- norpatagonico atlantico, Río Negro, Argentina. X Congreso Latinoamericano de
  Geología, Buenos Aires, Actas, 71-76.
- 791 Varela, R., Basei, M.A.S., Cingolani, C.A, Siga Jr., O., Passarelli, C.R., 2005. El
- Basamento Cristalino de los Andes norpatagónicos en Argentina: geocronología e
  interpretación tectónica. Revista Geológica de Chile, 32, 167-182.
- 794 Veevers, J.J. 2005. Edge Tectonics (trench rollback, terrane export) of Gondwanaland-
- Pangea synchronized by supercontinental heat. Gondwana Research 8, 449-456.
- Vizán, H., Somoza, R., Taylor, G., 2005. Paleomagnetic testing the behaviour of Patagonia
- during Gondwana break-up. In: Pankhurst, R.J., Veiga, G.D. (Eds.), Gondwana 12:

- Geological and Biological Heritage of Gondwana, Abstracts, Academia Nacional de
  Ciencias, Córdoba, Argentina, p. 368.
- 800 von Gosen, W., 2003. Thrust tectonics in the North Patagonian Massif (Argentina):
- implications for a Patagonian plate. Tectonics 22 (1) (2003), 1005,
- 802 doi:10.1029/2001TC901039.
- 803 von Gosen, W., Buggisch, W., Krumm, S., 1991. Metamorphism and deformation
- 804 mechanisms in the Sierras Australes fold and thrust belt (Buenos Aires Province,
  805 Argentina). Tectonophysics 185, 335-356.
- 806 Williams, I.S., 1998. U-Th-Pb Geochronology by Ion Microprobe. In: McKibben, M.A.,
- Shanks III, W.C., Ridley, W.I. (Eds.), Applications of microanalytical techniques to
  understanding mineralizing processes. Reviews of Economic Geology 7, 1-35.
- 809 Winter, H. de la R., 1984. Tectonostratigraphy, as applied to analysis of South African
- 810 Phanerozoic basins. Transactions of the Geological Society of South Africa 87, 169-
- 811 179.
- 812
- 813
- 814 Appendix. Summary of U–Pb SHRIMP zircon analyses.
- 815 Attached as Excel file for supplementary publication.

#### 816 Figure Captions

Figure 1. Sketch map of Patagonia, showing the main pre-Jurassic tectonic elements, and
the geographical relationship to the Sierra de la Ventana fold belt, as well as other
significant basement rock exposures referred to in the text. HF= Huincul fault (Chernikoff
and Zappettini, 2004).

821

822 Figure 2. Sketch map of the North Patagonian Massif, showing the pre-Cretaceous

geology, the location of analysed samples, and the results of U–Pb zircon dating presented

here (ages in Ma with 95% c.l. errors).

825

826 Figure 3. New U–Pb SHRIMP zircon-dating results for Ordovician granitoids: (a) from

827 Picchi Mahuida, Río Colorado (see Fig. 1), and (b) the northeastern North Patagonian

828 Massif (see Fig. 2). The data (not corrected for common Pb content) are displayed in Tera-

829 Wasserburg diagrams with 68.4% confidence limit error ellipses. The calculated age is the

830 weighted mean of <sup>207</sup>Pb-corrected <sup>238</sup>U-<sup>206</sup>Pb ages for the white ellipses: light grey ellipses

are for spots assumed to have suffered Pb-loss, and the dark grey ellipses are for those

thought to contain a significant inherited component; n = number of points in age

833 calculation/total number of areas analysed,  $\pm 2\sigma$  errors, MSWD = Mean Square of

834 Weighted Deviates. The derived ages of granite intrusion in these two areas are

835 indistinguishable, and fall within the range of Famatinian granitoids in northwestern

836 Argentina.

837

838 Figure 4. (a) U–Pb zircon provenance age patterns for metasedimentary samples from NE

839 Patagonia (see Fig. 2). The curves in the main diagrams are relative probability trends

840 (Ludwig, 1999) based on the preferred age derived from individual measurements, which

are also shown as inset histograms. For ages less than 1000 Ma, the <sup>238</sup>U-<sup>206</sup>Pb age is used 841 after correction for initial common Pb using the <sup>207</sup>Pb measurement; for ages of 1000 Ma 842 and more, the <sup>204</sup>Pb-corrected <sup>207</sup>Pb/<sup>206</sup>Pb age is preferred. Representative portions of the 843 cathodo-luminescence for each sample are shown on the right, with individual spot ages. 844 The Mina Gonzalito gneiss zircons have Ordovician high-grade overgrowths on complex 845 846 nuclei that have age patterns similar to the El Jagüelito Formation schist. (b) similar plots 847 and images for the El Maitén gneiss, which has zircon overgrowths formed during latest 848 Devonian to mid-Carboniferous amphibolite-grade metamorphism.

849

Figure 5. New U–Pb SHRIMP zircon-dating results for Devonian granitoids in the western
part of the North Patagonian Massif (Fig. 2). (a) Tera-Wasserburg diagrams for foliated
tonalite form San Martín de los Andes, and porphyritic granites from Cáceres (southwest
of Gastre) and Colán Conhue, details as in Fig. 3; (b) <sup>204</sup>Pb-corrected data plotted in a
Wetherill Concordia diagram for the Lago Lolog granite (since this sample contains
zircons very rich in U, the preferred age calculation is based on six concordant data points
in this diagram).

857

Figure 6. New U–Pb SHRIMP zircon-dating results for Carboniferous granitoids in the
southwestern part of the North Patagonian Massif (Fig. 2): (a) Tera-Wasserburg plots for
three granodiorite samples representing the Early Carboniferous subduction-related arc, (b)
Tera-Wasserburg diagrams for two anatectic S-type granites showing mid-Carboniferous
crystallization ages. Details as for Fig. 3.

863

Figure 7. New U–Pb SHRIMP zircon-dating results for samples representative of the

865 Permian magmatism in the North Patagonian Massif: (a) granitoid rocks with significant

inheritance from pre-existing Gondwana sources, including some at ~470 Ma, 500-600 Ma
and ~1000 Ma; PAG-257 also has inherited Carboniferous zircons, (b) the granite-rhyolite

868 complex of La Esperanza, central North Patagonian Massif. See Fig. 3 for full explanation

of details, (c) two small bodies from the southern part of the North Patagonian Massif.

870

871 Figure 8. Geochemical variation plots for the Carboniferous and Permian granitoids

analysed in this study, showing clear distinctions in petrogenesis. The Early Carboniferous

873 pre-collisional group are I-type, with lithophile-element depleted signatures and primitive

isotopic compositions, indicating a juvenile subduction-related source. The mid-

875 Carboniferous collisional granites are lithophile-element rich and isotopically evolved (S-

type), and have heavy REE depletion indicating anatexis at garnetiferous crustal depths.

877 The widespread Permian, post-collisional granites are intermediate in composition, and

878 have patterns compatible with variable hybridization of crust- and mantle-derived magmas.

879

880 Figure 9. Sr-Nd initial isotope composition plot for the Palaeozoic igneous rocks of 881 Patagonia, based on the data in Table 2. The Early Carboniferous granitoids have primitive 882 compositions largely in the long-term lithophile-element depleted quadrant, consistent with 883 a dominant mantle-derived input. All the other granitoids have evolved initial isotope 884 compositions indicating crustal contributions. Whereas the Ordovician and Carboniferous 885 S-type granites follow a shallow trend suggesting young upper crustal sources with high 886 Rb/Sr ratios, the Permian (and Triassic) granites are far more dispersed, with the steeper 887 trend for La Esperanza granites in particular indicating older, low Rb/Sr sources associated with deeper continental crust. G= Mina Gonzalito gneiss, M= El Maitén gneiss. 888

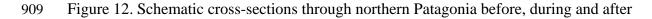
889

890

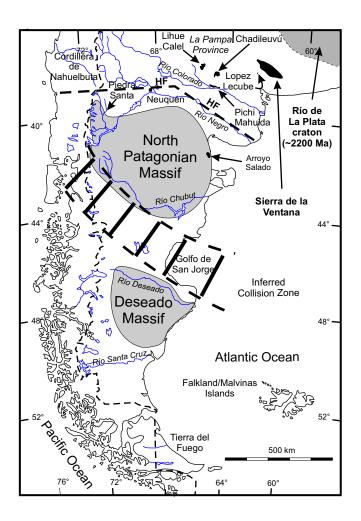
Figure 10. Space-time diagram showing the pre-Mesozoic sedimentary, tectonic and magmatic history of the main regions of Patagonia and the adjacent Gondwana margin. Crystallization ages of granitoids represented by ellipses are from the present study (errors mostly included within the size of the symbols). Diamonds represent data from Basei et al. (2002) and Varela et al. (2005), with vertical lines indicating  $2\sigma$  error bars where appropriate.

897

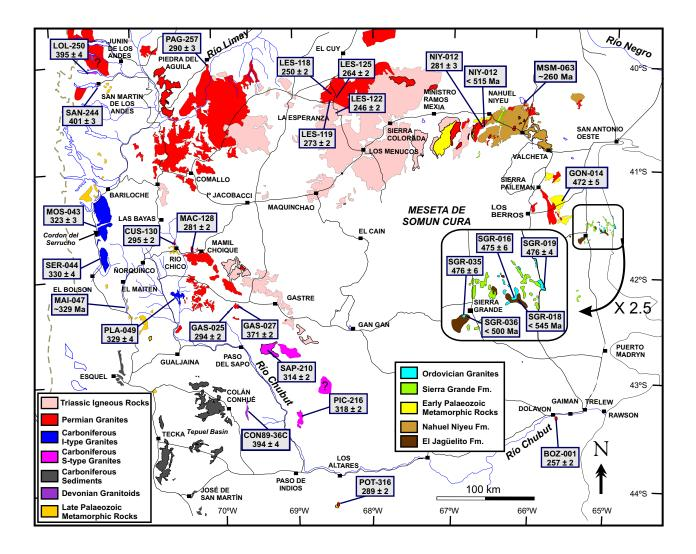
898 Figure 11 Schematic reconstruction of SW Gondwana showing Late Palaeozoic plate 899 configurations compatible with the data presented in this paper; (a) Early Carboniferous 900 subduction stage, with the North Patagonian Massif forming part of the supercontinent 901 since Ordovician (or at least Devonian) times, separated from a 'Deseado terrane' to the 902 south, the true extent of which is unknown. Coastal areas of Chile and the Antarctic 903 Peninsula consist of post-Carboniferous additions, but are shown as at the present day for 904 the purpose of easy identification. (b) Mid-Carboniferous collision stage, also showing the 905 extent of subsequent deformation on the Gondwanide fold belts and Permian granitoid 906 magmatism in the North Patagonian Massif. FI= Falkland Islands, EWM= Ellsworth-907 Whitmore mountains crustal block. 908



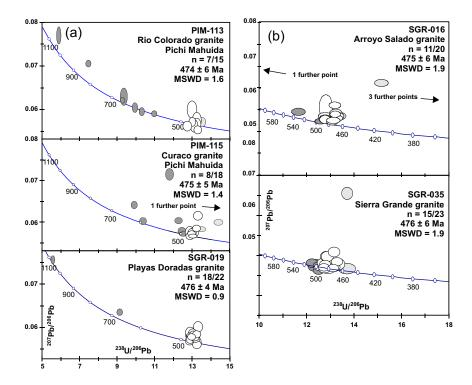
910 Carboniferous continental collision according to the model advanced in Figure 11.



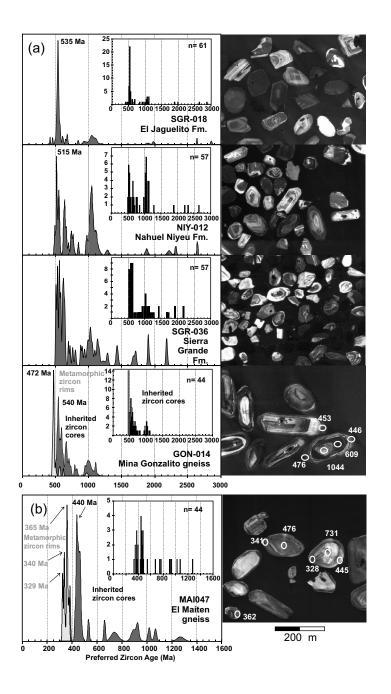
Pankhurst Fig. 1 actual size preferred (possibly column width)

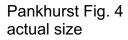


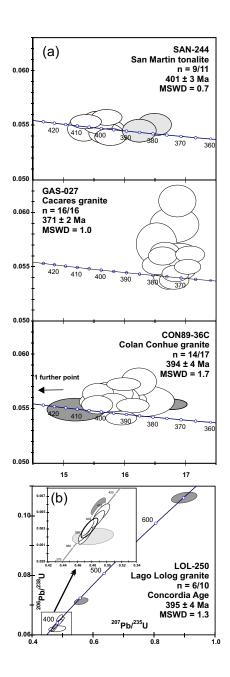
Pankhurst Fig. 2 colour print full page width, or even rotated 90 degrees for larger size.



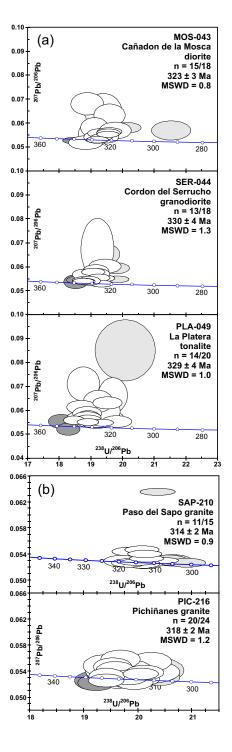
Pankhurst Fig. 3 actual size, or enlarge to page width



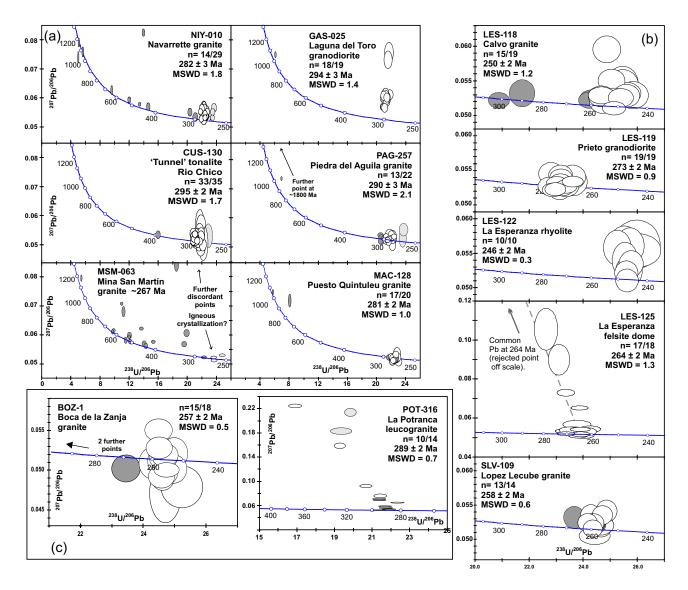




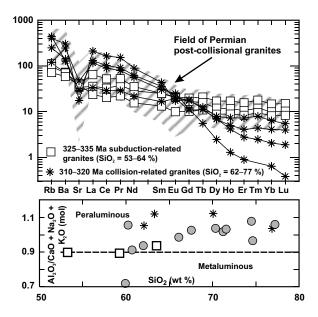
Pankhurst Fig. 5 column width



Pankhurst Fig. 6 column width



Pankhurst Fig. 7 page width



Pankhurst Fig. 8 column width